

### Proposed Denver Zoning Code Text Amendment #9 and Map Amendment #2016I-00035

Text Amendment to create new Downtown Arapahoe Square Zone Districts Map Amendment for rezoning of multiple properties from D-AS and C-MX-12 UO-1, UO-2 to D-AS-20+, D-AS-12+, C-MX-8, C-MX-5, and C-MX-3

> 05/11/16 Neighborhoods & Planning Committee

FOR CITY SERVICES VISIT CALL DenverGov.org 311



# **Sponsor & Community Partners**

- Sponsored by Albus Brooks, Council District 9
- Developed in partnership with the Arapahoe Square Task Force
  - Property & business owners
  - Developers
  - Residents/RNO representatives
  - Design professionals
  - City Council & Planning Board members

FOR CITY SERVICES VISIT | CALL DenverGov.org | 311



### Purpose

- To implement plan recommendations for a contextand form-based regulatory system in Arapahoe Square with:
  - New form-based zone districts
    - D-AS-12+
    - D-AS-20+
  - A new Design Advisory Board (DAB)
    - Note that Planning Board recommended CPD adoption of new design standards and guidelines that will inform DAB review at a public hearing on May 4
  - Zone district mapping to create height transitions



### **Overall Process**

2014	Two Task Force meetings	Dev Mat
2015	Eight Task Force Meetings + One Planning Board info item	Develop Material
02/17/2016	Draft posted to CPD website - Email notice to all RNOs & Council	Public
02/17/2016	Planning Board informational item	
02/27/2016	Presentation of public review drafts to INC-ZAP	ic Re
03/09/2016	Community Open House	Review
03/31/2016	Final Task Force meeting	
04/06/2016	Planning Board informational item	Adoption Process
04/20/2016	Planning Board public hearing on text and map amendments	
05/11/2016	City Council Neighborhoods & Planning Committee	
05/31/2016	City Council first reading	
06/27/2016	Tentative City Council Public Hearing (notice will be sent 21 days prior)	
08/23/2016	Tentative effective date of DSG + text and map amendments	



### **Public Comment Themes**

- Excitement regarding the neighborhood's potential
  - Promoting a pedestrianoriented neighborhood
  - Quality, human-scale design
  - Context-sensitive design
  - Flexible design options
  - Exploring community gathering spaces

Letters of support from Task Force Curtis Park Neighbors and Enterprise Hill RNOs



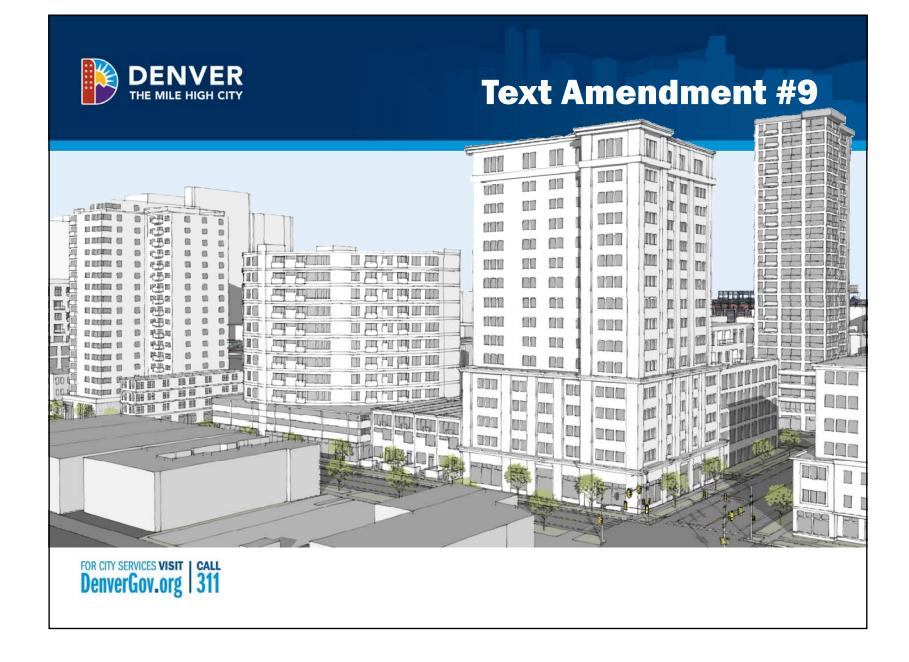




### **Public Comment Themes**

- Diversity of opinions on building height
  - Point Tower height
  - Transitions to surrounding historic districts
  - Height transition within Curtis Park
    - Note that the Task Force recommended removing a portion of this area from the proposed map amendment
- Diversity of opinions on parking requirements







### Summary of Proposed Text Amendment

- Two New Zone Districts
- Three Building Forms
  - General
  - General with Height Incentive
    - Increased height for better façade design with limited visibility of structured parking
  - Point Tower
    - Tallest height for better façade design and limited massing of tower portion of the building

Local design firms tested the feasibility of key building form standards





### Denver Zoning Code (DZC) Text Amendment Review Criteria

### 1. Consistency with Adopted Plans

- Comprehensive Plan 2000
- Blueprint Denver: A Land Use and Transportation Plan
- Downtown Area Plan (2007)
- Northeast Downtown Neighborhoods Plan (2011)
- 2. Furthers the Public Health, Safety and General Welfare
- 3. Results in Uniformity of District Regulations






FOR CITY SERVICES VISIT | CALL DenverGov.org | 311



### **Comprehensive Plan 2000**

- 2-A Ensure flexible zoning for future needs
- 2-B "Focus design standards and review efforts on new and evolving districts that are undergoing the most dramatic change"
- 2-C Target specific design concerns with "appropriate controls and incentives"
- 4-A Encourage development of vibrant urban centers and neighborhoods

The proposed text amendment is consistent with Comprehensive Plan 2000.






### Blueprint Denver (2002)

- Consider zoning changes to implement design standards that "ensure the quality of design is an asset to the surrounding neighborhood" (P. 74)
- Create new or modified zone districts where needed to facilitate appropriate uses, densities and design standards for Areas of Change (P. 130)

The proposed text amendment is consistent with Blueprint Denver.






#### Downtown Area Plan (2007)

- Redevelop Arapahoe Square into a "cutting-edge, densely populated, mixed use area that provides a range of housing types and a center for innovative business" (P. 35)
  - The "most potential for redevelopment and revitalization" in Downtown (P. 56)
- "Revise land use regulations to implement the plan" (P. 35)

The proposed text amendment is consistent with the Downtown Area Plan.

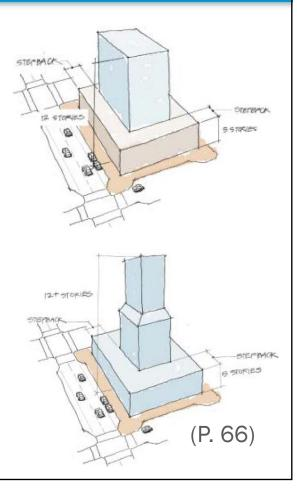


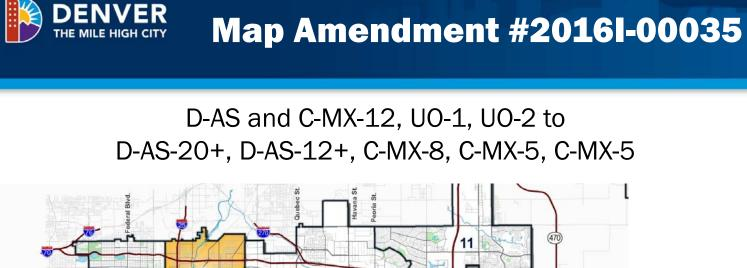


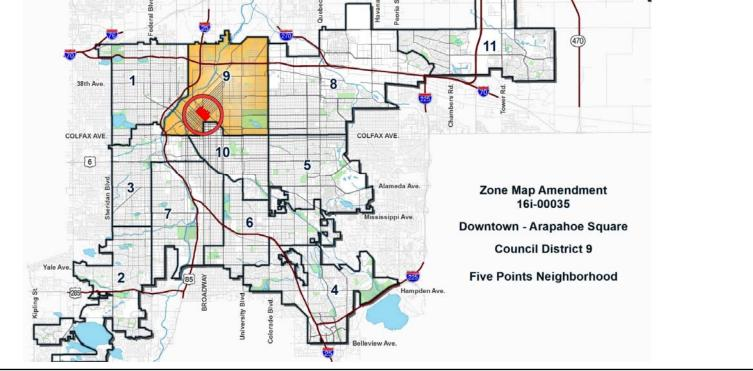
Northeast Downtown Neighborhoods Plan (2011)

- Enhance Urban Design by allowing a mix of building forms (P. 66)
- Encourage variations of building height based on form alternatives rather than use premiums (P. 67)
  - Point Towers
- Encourage buildings that add visual interest and pedestrian scale to the public realm (P. 66)
- Implement a "Datum" (upper story setback) at a maximum of 5-stories (P. 67)
- Minimize the visual impact of parking (P. 66)

The proposed text amendment is consistent with the Northeast Downtown Neighborhoods Plan.





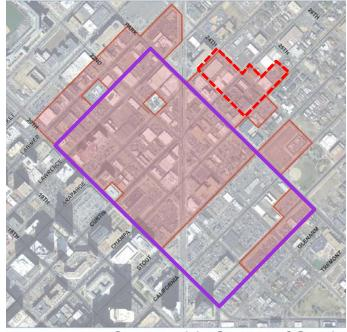




# Summary of Proposed Map Amendment

### Geographic Scope of Zoning Study

- Arapahoe Square neighborhood (purple area on map)
- Areas outside of Arapahoe Square that are currently zoned as D-AS (pink area on map)
  - Note that a portion of Curtis Park where further study is needed is not included in the proposed amendment (red dashed area on map)



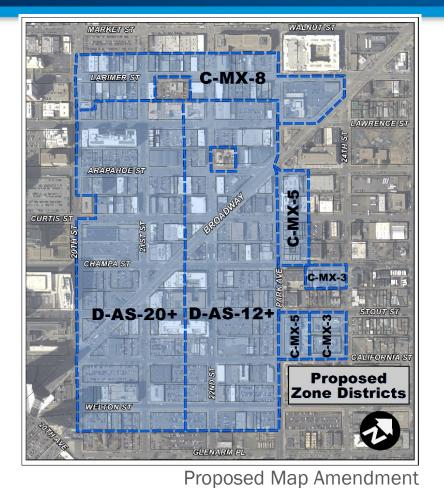
Geographic Scope of Study



# Summary of Proposed Map Amendment

### Proposed Map Amendment

- New D-AS-12+ and D-AS-20+ within Arapahoe Square
- C-MX-8 in Ballpark
- C-MX-3 and C-MX-5 in Curtis Park





### **Comprehensive Plan 2000**

- 2-F Conserve land by promoting infill development at sites where services and infrastructure are already in place
- 2-B "Focus design standards and review efforts on new and evolving districts that are undergoing the most dramatic change"
- 3-B Encourage quality infill development

# *The map amendment is consistent with Comprehensive Plan 2000.*

FOR CITY SERVICES VISIT | CALL DenverGov.org | 311

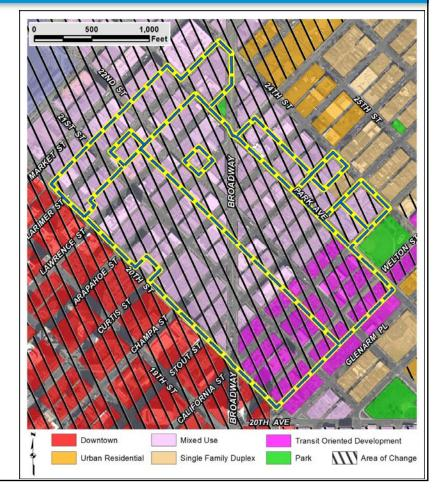


#### Blueprint Denver (2002)

- Land Use Concepts:
  - Mixed Use areas have both a sizable employment base as well as a variety of mid to high density housing options. Pedestrian access is of importance within the area.
  - Transit Oriented

<u>Development</u> areas provide housing, services, and employment opportunities for a diverse population in a configuration that facilitates pedestrian and transit access.

• Area of Change

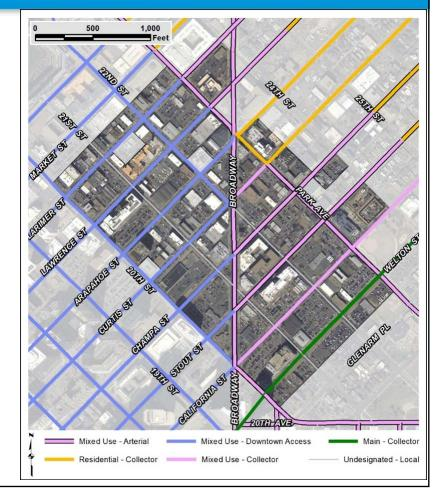




#### **Blueprint Denver (2002)**

- Street Classification:
  - Mixed Use Arterials
    - Broadway, Park Avenue,
      Champa\*, Stout\*,
      California
  - Main Collector
    - Welton St
  - Mixed Use Downtown Access
    - All other streets

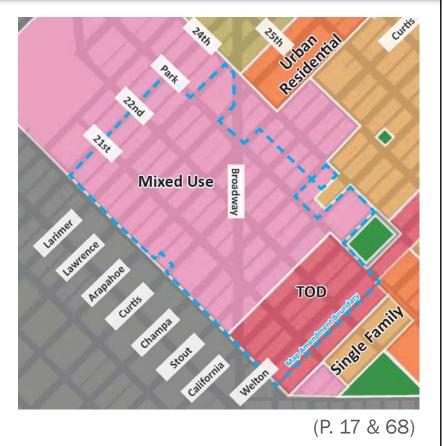
The map amendment is consistent with Blueprint Denver future land use and street classifications.





Northeast Downtown Neighborhoods Plan

- Land Use
  - Mixed Use
  - Transit Oriented
    Development



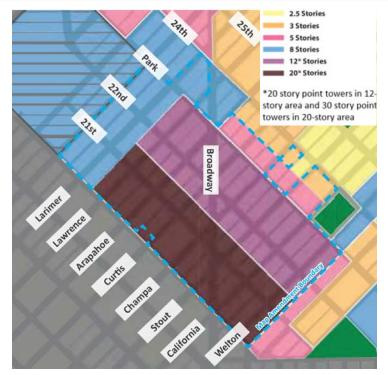




#### Northeast Downtown Neighborhoods Plan

- Create a transition from the Downtown Core to the neighborhoods
  - 20 stories closer to downtown with an additional 10 stories for Point Towers
  - 12 stories closer to Curtis park with an additional 8 stories for Point Towers
  - Outside of Arapahoe Square building heights recommendations range from 3-8 stories

Note: The Task Force requested that an area of existing D-AS zoning in Curtis Park not be included in the proposed map amendment



(P. 19 & 67)

The proposed map amendment is consistent with Northeast Downtown Neighborhoods Plan recommendations for land use and building heights.



### Planning Board Recommendations

1. At a public hearing on April 20, 2016, Planning Board unanimously recommended **approval** of Denver Zoning Code Text Amendment #9 to City Council.

2. At a public hearing on April 20, 2016, Planning Board unanimously recommended **approval** of map amendment #2016I-00035.

FOR CITY SERVICES VISIT CALL DenverGov.org 311



# **Staff Recommendations**

1. Staff recommends that the Neighborhoods and Planning Committee move Denver Zoning Code Text Amendment #9 out of committee to the full City Council, finding that the applicable review criteria have been met.

2. Staff recommends that the Neighborhoods and Planning Committee move Denver Zoning Code Map Amendment #2016I-00035 out of committee to the full City Council, finding that the applicable review criteria have been met.

FOR CITY SERVICES VISIT | CALL DenverGov.org | 311