

16161 East 40th Avenue

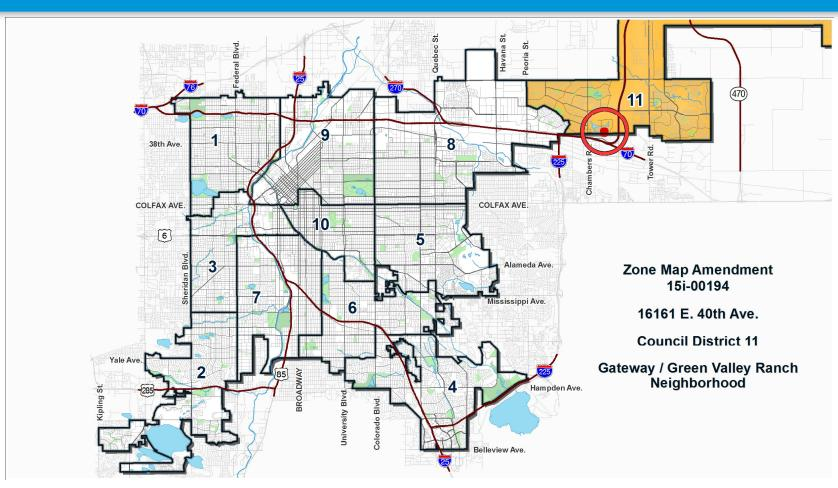
From Gateway Waivers and Conditions To S-MX-8



Neighborhoods and Planning Committee June 23, 2016



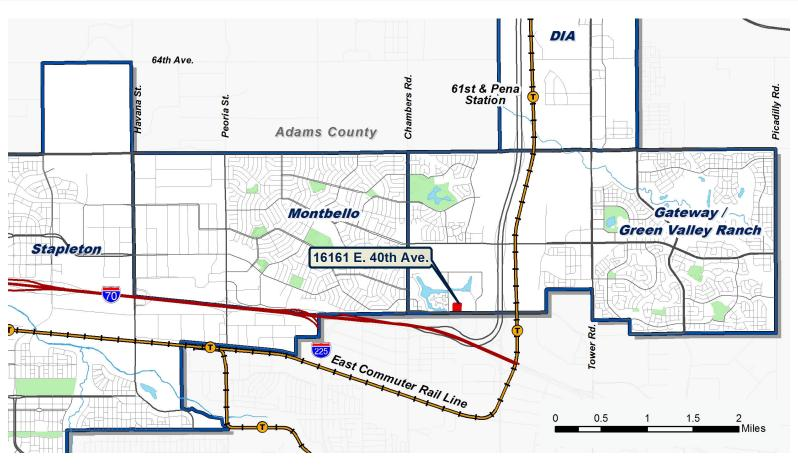
Location Gateway W/C to S-MX-8



POR CITY SERVICES VISIT | CALL | DenverGov.org | 311

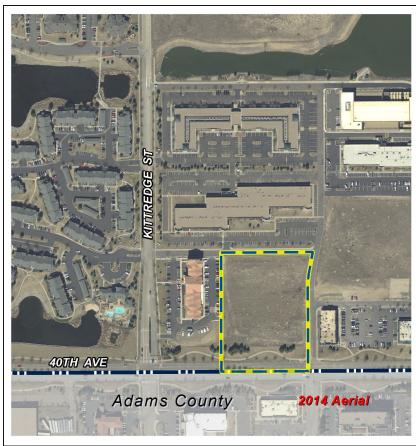


Gateway/Green Valley Ranch Statistical Neighborhood





Location



FOR CITY SERVICES VISIT | CALL DenverGov.org | 311

- Located near the intersection of E 40th Ave and N Kittredge Street
- Adams County to the south
- Located 1,000 feet from the Gateway Park Station on the East Corridor



Request



- Property:
 - One parcel; 4 acres
 - Vacant site (permitted for hotel)
- Property Owner:
 - Requesting rezoning to bring approved SDP into compliance with zoning standards to allow construction
- Rezone from Gateway W/C to S-MX-8


DenverGov.org 311

Reminder: Approval of a rezoning is not approval of a proposed specific development



Request: S-MX-8

<u>Suburban Neighborhood Context – Mixed Use–</u> <u>8</u> stories max. ht.





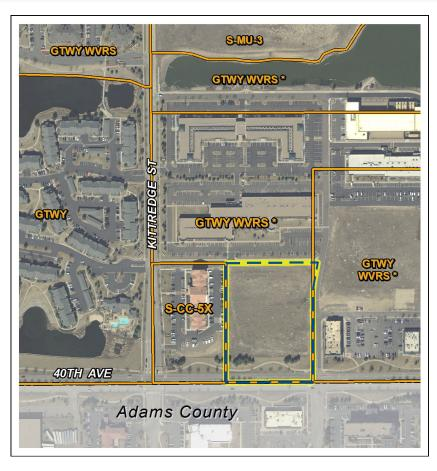


Existing Context

- Zoning
- General Development Plan
- Land Use
- Building Form/Scale



Existing Context – Zoning

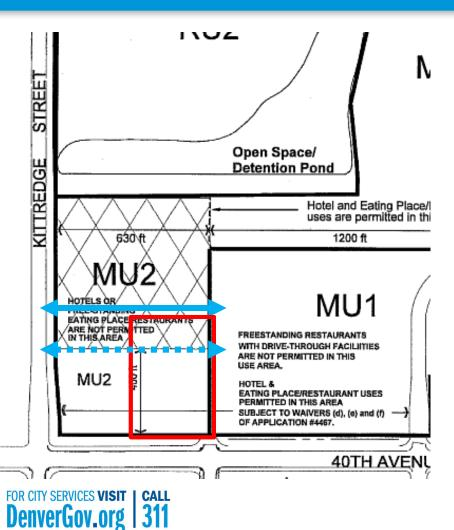


- Current Zoning:
 - Gateway with Waivers and Conditions
 - Located in Mixed Use 2
 Use Area (MU2)
 - Max FAR of 0.6 with bonuses to 1.2
 - Max height of 75 feet with planned height increases to the east

DenverGov.org 311



Existing Context – Zoning



- Issues with Current Zoning
 - Hotel constructed in area where hotels are not permitted
 - 2. Hotel and permitted restaurant do not comply with setbacks
 - 3. Hotel and permitted restaurant do not comply with location of surface parking
 - Issues also occurred at site to the west



Existing Context – Zoning



DenverGov.org | Call 311

- Gateway W/C as part of the same ordinance to the north
- Gateway to the east
- S-CC-5x to the west approved in May 2016
- Adams County to the south



Existing Context – General Development Plan

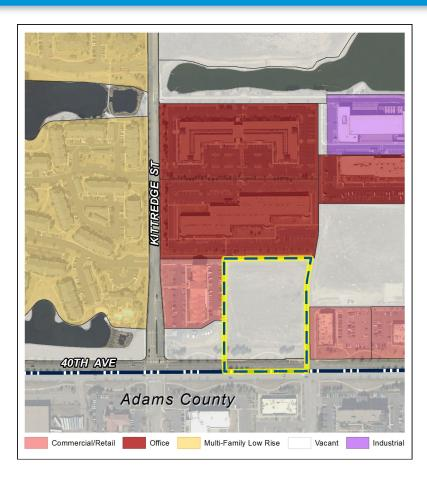
Gateway Park IV West Kittredge East GDP



- 96 acre site
- Includes use areas,
 vehicular access points,
 pedestrian circulation,
 location of roads, and
 residential densities
- GDP no longer serves a purpose for site; will be removed from applicability



Existing Context – Land Use



- Site is vacant, permitted for hotel construction
- Large office sites to the north
- Multi-family residential to the west
- Commercial to the south in Adams County





Existing Context – Building Form/Scale



POR CITY SERVICES VISIT | CALL | DenverGov.org | 311







- Registered Neighborhood Organizations notified of this Process
 - 1. Denver Neighborhood Association, Inc.
 - 2. Far Northeast Neighbors
 - 3. Inter-Neighborhood Cooperation
 - 4. Montbello 20/20
 - 5. Northern Corridor Coalition
- No public comment received





- Notice of Receipt of Application: March 17
- Notice of Planning Board Public Hearing:
 May 3
 - Registered Neighborhood Organizations
 - Notification signs posted on property
- Planning Board recommended approval on consent: May 18
- Neighborhoods and Planning Committee
- City Council



- 1. Consistency with Adopted Plans
- 2. Uniformity of District Regulations
- 3. Further Public Health, Safety and Welfare
- 4. Justifying Circumstances
- Consistency with Neighborhood Context,Zone District Purpose and Intent



Denver Zoning Code Review Criteria

- 1. Consistency with Adopted Plans
 - Comprehensive Plan 2000
 - Blueprint Denver: A Land Use and Transportation
 Plan
 - Gateway Concept Plan (1990)
- 2. Uniformity of District Regulations
- 3. Further Public Health, Safety and Welfare
- 4. Justifying Circumstances
- 5. Consistency with Neighborhood Context, Zone District Purpose and Intent

DenverGov.org | 311



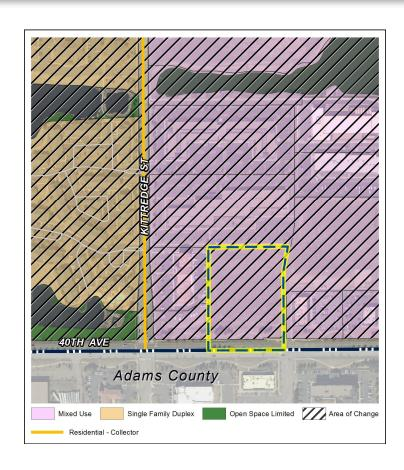
Comprehensive Plan 2000

- Opportunities
 - Mixed-use development Integration of housing, retail, services, recreation and employment uses is increasing. New development in and around Downtown and at Lowry, Stapleton, Gateway and the Platte Valley will create the potential to live near work and use alternative transportation to reach destinations conveniently (pg. 128).
- Environmental Sustainability Strategy 2-F Conserve land by: promoting infill development with Denver at sites where services and infrastructure are already in place (pg. 39)
- Land Use Strategy 3-B **Encourage quality infill development** that is consistent with the character of the surrounding neighborhood; that offers opportunities for increased density and more amenities; and that broadens the variety of compatible uses. (pg. 60)
- Mobility Strategy 4-E Continue to **promote mixed-use development**, which enables people to live near work, retail and

 FOR CITY SERVED PORT (pg. 78)

DenverGov.org | 311





PenverGov.org | Call 311

Blueprint Denver (2002)

- Land Use Concept:
 - Mixed Use
 - Sizable employment base as well as housing
 - Land uses mixed within buildings, developments, and blocks
 - Within AOC
 - Channel growth where it is beneficial
 - Gateway identified as an AOC





Blueprint Denver (2002)

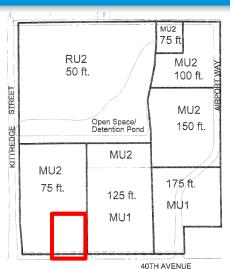
- Future Street
 Classification:
 - North Kittredge
 - Residential Collector
 - E 40th Ave
 - Undesignated
 - Arterial classification by Public Works

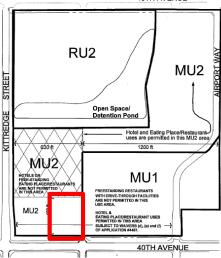
Reminder: Evaluating whether the proposed zone district is consistent with the Future Street Classification, but not to assess the traffic impacts of a specific development proposal.



Gateway Concept Plan (1990)

- Highly flexible planning areas to adapt to changing market conditions
- Activity Centers with large-scale hotel and office clustered at major interchanges
- 1999 MU2 rezoning updated land use and building heights concepts indicated recommended height transition







- 1. Consistency with Adopted Plans
 - CPD finds the rezoning is consistent with Comprehensive Plan 2000, Blueprint Denver, Gateway Concept Plan
- 2. Uniformity of District Regulations
- 3. Further Public Health, Safety and Welfare
- 4. Justifying Circumstances
- 5. Consistency with Neighborhood Context, Zone District Purpose and Intent



- 1. Consistency with Adopted Plans
- 2. Uniformity of District Regulations
- 3. Further Public Health, Safety and Welfare
- 4. Justifying Circumstances
 - The land or its surrounding environs has changed or is changing to such a degree that it is in the public interest to encourage a redevelopment of the area or to recognize the changed character of the area
 - Adopted plans recommend mixed use development and recognize evolving character
 - Mixed-use node evolved over time
 - Denver Zoning Code introduced new tools to implement plans
- 5. Consistency with Neighborhood Context, Zone District Purpose and Intent



- 1. Consistency with Adopted Plans
- 2. Uniformity of District Regulations
- 3. Further Public Health, Safety and Welfare
- 4. Justifying Circumstances
- 5. Consistency with Neighborhood Context, Zone District Purpose and Intent
 - Suburban Neighborhood Context
 - Appropriate to recognize suburban context and character of site



- 1. Consistency with Adopted Plans
- 2. Uniformity of District Regulations
- 3. Further Public Health, Safety and Welfare
- 4. Justifying Circumstances
- 5. Consistency with Neighborhood Context, Zone District Purpose and Intent
 - S-MX zone districts promote safe, active, pedestrian-scaled, diverse areas and enhance the convenience and ease of walking, shopping and public gathering within and around the city's neighborhoods
 - The building form standards of the Mixed Use Zone Districts balance the importance of street presence and provision of adequate parking through buildto requirements, Street Level activation and parking lot screening along the right-of-way.
 - S-MX-8 applies to areas served primarily by arterial streets where a building scale of 1 to 8 stories is desired



CPD Recommendation

CPD recommends Approval, based on finding all review criteria have been met

- 1. Consistency with Adopted Plans
- 2. Uniformity of District Regulations
- 3. Further Public Health, Safety and Welfare
- 4. Justifying Circumstances
- Consistency with Neighborhood Context,Zone District Purpose and Intent