COMMUNITY PLANNING & DEVELOPMENT



REZONING GUIDE

Rezoning Application for PUD Page 1 of 3

Zone Map Amendment (Rezoning) for PUD - Application

PROPERTY OWNER	INFORMATION*			PROPERTY OWNE	ER(S) REPRESENTATIVE**	
	CONTACT FOR APPLICATI	ON		CHECK IF POINT	OF CONTACT FOR APPLICATION	
Property Owner Name	See Attachment A	4		Representative Name	Fredrick D Glick	
Address				Address	1600 Wynkoop St., Suite 200	
City, State, Zip				City, State, Zip	Denver, CO 80202	
Telephone				Telephone	303-578-2041	
Email				Email	fred@innoabrd.com	
*If More Than One Property Owner: All official ment applications for a PUD District shall be initiated owners of the entire land area subject to the rezoning		by all the		representative to act or		
	thorized in writing to do so			See Attatchment		
Please attach Proof of Own of trust, or (c) Title policy o	nership acceptable to the N or commitment dated no ea	Nanager for all pro arlier than 60 days	opei 5 pri	rty owners, such as (a) A ior to application date.	ssessor's Record, (b) Warranty deed or deed	
SUBJECT PROPERTY	(INFORMATION					
Location (address and/or b	ooundary description):	3740-3850 Y	3740-3850 York St.			
Assessor's Parcel Numbers	:	02243-00-026-000; 02252-08-001-000; 02252-08-002-000, 02252-08-003-000				
Area in Acres or Square Fe	et:	212,974 sq ft				
Current Zone District(s):		U-MX-3, B-2 with Waivers				
PROPOSAL						
Proposed Zone District:		🗹 General PU[D	Detailed PUD		
Proposing SubAreas:		🗹 Yes		□ No		
Intent of PUD:		See Attachm	ient	t C		
Standard Zone District: Please list the zone district(s) on which the PUD will be based:		U-MX-3, I-N	U-MX-3, I-MX-3			
		Deviation			Why deviation is necessary	
Deviations from Standard Zone District: Please pro-		See Attach	me	ent D		
vide a list of proposed dev tion of why the deviation i	iations and an explana-					
as an attachment if necess	ary:					

Last updated: September 29, 2015

Return completed form to rezoning@denvergov.org

 FOR INFORMATION & For Office Use Only:

 CITY SERVICES
 Date

201 W. Colfax Ave., Dept. 205 Denver, CO 80202 720-865-2974 • rezoning@denvergov.org July 18, 2018 \$1000 fee pd CC



Rezoning Application for PUD Page 2 of 3

REVIEW CRITERIA	
	Consistency with Adopted Plans: The proposed official map amendment is consistent with the City's adopted plans, or the proposed rezoning is necessary to provide land for a community need that was not anticipated at the time of adoption of the City's Plan
General Review Crite- ria: The proposal must comply with all of the	Please provide an attachment describing relevant adopted plans and how proposed map amendment is consistent with those plan recommendations; or, describe how the map amendment is necessary to provide for an unanticipated community need. See Attachment E
general review criteria DZC Sec. 12.4.10.7	✓ Uniformity of District Regulations and Restrictions: The proposed official map amendment results in regulations and restrictions that are uniform for each kind of building throughout each district having the same classification and bearing the same symbol or designation on the official map, but the regulations in one district may differ from those in other districts.
	Public Health, Safety and General Welfare: The proposed official map amendment furthers the public health, safety, and general welfare of the City.
Additional Review Cri- teria for Non-Legislative Rezonings: The proposal must comply with both of the additional review criteria DZC Sec. 12.4.10.8	 Justifying Circumstances - One of the following circumstances exists: The existing zoning of the land was the result of an error. The existing zoning of the land was based on a mistake of fact. The existing zoning of the land failed to take into account the constraints on development created by the natural characteristics of the land, including, but not limited to, steep slopes, floodplain, unstable soils, and inadequate drainage. M The land or its surroundings has changed or is changing to such a degree that rezoning that it is in the public interest to encourage a redevelopment of the area to recognize the changed character of the area It is in the public interest to encourage a departure from the existing zoning through application of supplemental zoning regulations that are consistent with the intent and purpose of, and meet the specific criteria stated in, Article 9, Division 9.4 (Overlay Zone Districts), of this Code. Please provide an attachment describing the justifying circumstance. M The proposed official map amendment is consistent with the description of the applicable neighborhood context, and with the stated purpose and intent of the proposed Zone District.
Additional Review Crite- ria for Rezoning to PUD District: The proposal must comply with all of the additional review criteria DZC Sec. 12.4.10.9	 The PUD District is consistent with the intent and purpose of such districts stated in Article 9, Division 9.6 (Planned Unit Development). The PUD District and the PUD District Plan comply with all applicable standards and criteria station in Division 9.6. The development proposed on the subject property is not feasible under any other Zone Districts, and would require an unreasonable number of variances or waivers and conditions. The PUD District, the PUD District Plan establish permitted uses that are compatible with existing land uses adjacent to the subject property. The PUD District, the PUD District Plan establish permitted building forms that are compatible with adjacent existing building forms, or which are made compatible through appropriate transitions at the boundaries of the PUD District Plan (e.g., through decreases in building height; through significant distance or separation by rights-of-way, landscaping or similar features; or through innovative building design).
District: The proposal must comply with all of the additional review criteria	 The PUD District, the PUD District Plan establish permitted uses that are compatible with existing land uses adjacent to the subject property. The PUD District, the PUD District Plan establish permitted building forms that are compatible with adjacent existing building forms, or which are made compatible through appropriate transitions at the boundaries of the PUD District Plan (e.g., through decreases in building height; through significant distance or separation by



Return completed form to rezoning@denvergov.org

201 W. Colfax Ave., Dept. 205 Denver, CO 80202 720-865-2974 • rezoning@denvergov.org July 18, 2018 \$1000 fee pd CC

20181-00007



Rezoning Application for PUD Page 3 of 3

REQUIRED ATTACHMENTS Please ensure the following required attachments are submitted with this application: See Attachment F Legal Description (required to be attached as a Microsoft Word document) Proof of Ownership Document(s) See Attachment A \square Review Criteria See Attachment E **ADDITIONAL ATTACHMENTS** Please identify any additional attachments provided with this application: Written Authorization to Represent Property Owner(s) See Attachment B Deviations from Standard Zone District See Attachment D Please list any additional attachments: Attachment C: Intent of PUD Attachment G: Proposed PUD-G 20 PROPERTY OWNER OR PROPERTY OWNER(S) REPRESENTATIVE CERTIFICATION We, the undersigned represent that we are the owners of the property described opposite our names, or have the authorization to sign on behalf of the owner as evidenced by a Power of Attorney or other authorization attached, and that we do hereby request initiation of this application. I hereby certify that, to the best of my knowledge and belief, all information supplied with this application is true and accurate. understand that without such owner consent, the requested official map amendment action cannot lawfully be accomplished. Indicate the type of ownership Please sign below Property documentation **Property Address** as an indication of owner provided: (A) **Property Owner** your consent to the repre-Property Owner Name(s) Assessor's record, City, State, Zip Interest % of above certification sentative Date (B) warranty deed (please type or print the Area to Be statement (must sign written Phone or deed of trust, legibly) Rezoned in the exact same authori-(C) title policy or Email manner as title to the zation? commitment, or property is held) (YES/NO) (D) other as approved **EXAMPLE** 123 Sesame Street John Alan Smith and John Alan Smith Denver, CO 80202 Josie O. Smith 100% 01/01/12 (A) NO Josie Q. Smith (303) 555-5555 sample@sample.gov

Last updated: September 29, 2015

Return completed form to rezoning@denvergov.org



Denver, CO 80202 720-865-2974 • rezoning@denvergov.org

201 W. Colfax Ave., Dept. 205

July 18, 2018 \$1000 fee pd CC





Rezoning Application for PUD Page 3 of 3

REQUIRED ATTACHMENTS

Please ensure the following required attachments are submitted with this application:

Legal Description (required to be attached as a Microsoft Word document)

Proof of Ownership Document(s)

Review Criteria

ADDITIONAL ATTACHMENTS

Please identify any additional attachments provided with this application:

Written Authorization to Represent Property Owner(s)

Deviations from Standard Zone District

Please list any additional attachments:

PROPERTY OWNER OR PROPERTY OWNER(S) REPRESENTATIVE CERTIFICATION

We, the undersigned represent that we are the owners of the property described opposite our names, or have the authorization to sign on behalf of the owner as evidenced by a Power of Attorney or other authorization attached, and that we do hereby request initiation of this application. I hereby certify that, to the best of my knowledge and belief, all information supplied with this application is true and accurate. I understand that without such owner consent, the requested official map amendment action cannot lawfully be accomplished.

Property Owner Name(s) (please type or print legibly)	Property Address City, State, Zip Phone Email	Property Owner Interest % of the Area to Be Rezoned	Please sign below as an indication of your consent to the above certification statement (must sign in the exact same manner as title to the property is held)	Date	Indicate the type of ownership documentation provided: (A) Assessor's record, (B) warranty deed or deed of trust, (C) title policy or commitment, or (D) other as ap- proved	Property owner repre- sentative written authori- zation? (YES/NO)
EXAMPLE John Alan Smith and Josie Q. Smith	123 Sesame Street Denver, CO 80202 (303) 555-5555 sample@sample.gov	100%	John Alan Smith Jesie Q. Smith	01/01/12	(A)	NO
Inner City Health Center	3740 York Street Denver, CO 80205	1.94%	April Busleson	6/23/18	(A)	Yes
Inner Clty Health Center	3750 York Street Denver, CO 80205	2.26%	Hoig Busleson	6/23/18	(A)	Yes
Inner CIty Health Center	3758 York Street Denver, CO 80205	3.83%	King Budeson	6/23/18	(A)	Yes

Last updated: September 29, 2015



Return completed form to rezoning@denvergov.org

201 W. Colfax Ave., Dept. 205 Denver, CO 80202

720-865-2974 • rezoning@denvergov.org July 18, 2018 \$1000 fee pd CC

20181-00007

COMMUNITY PLANNING & DEVELOPMENT



REZONING GUIDE

Rezoning Application for PUD Page 3 of 3

REQUIRED ATTACHMENTS

Please ensure the following required attachments are submitted with this application:

Legal Description (required to be attached as a Microsoft Word document)

Proof of Ownership Document(s)

Review Criteria

ADDITIONAL ATTACHMENTS

Please identify any additional attachments provided with this application:

Written Authorization to Represent Property Owner(s)

Deviations from Standard Zone District

Please list any additional attachments:

PROPERTY OWNER OR PROPERTY OWNER(S) REPRESENTATIVE CERTIFICATION

We, the undersigned represent that we are the owners of the property described opposite our names, or have the authorization to sign on behalf of the owner as evidenced by a Power of Attorney or other authorization attached, and that we do hereby request initiation of this application. I hereby certify that, to the best of my knowledge and belief, all information supplied with this application is true and accurate. I understand that without such owner consent, the requested official map amendment action cannot lawfully be accomplished.

Property Owner Name(s) (please type or print legibly)	Property Address City, State, Zip Phone Email	Property Owner Interest % of the Area to Be Rezoned	Please sign below as an indication of your consent to the above certification statement (must sign in the exact same manner as title to the property is held)	Date	Indicate the type of ownership documentation provided: (A) Assessor's record, (B) warranty deed or deed of trust, (C) title policy or commitment, or (D) other as ap- proved	Property owner repre- sentative written authori- zation? (YES/NO)
EXAMPLE John Alan Smith and Josie Q. Smith	123 Sesame Street Denver, CO 80202 (303) 555-5555 sample@sample.gov	100%	John Alan Smith Jesie Q. Smith	01/01/12	(A)	NO
Inner City Health Center	3800 York Street Denver, CO 80205		Kraig Busles	06/23/18	(A)	Yes

Last updated: September 29, 2015

311 FOR INFORMATION & CITY SERVICES

Return completed form to rezoning@denvergov.org

201 W. Colfax Ave., Dept. 205 Denver, CO 80202

720-865-2974 • rezoning@denvergov.org July 18, 2018 \$1000 fee pd CC

20181-00007



COMMUNITY PLANNING & DEVELOPMENT

REZONING GUIDE

Rezoning Application for PUD Page 3 of 3

REQUIRED ATTACHMENTS

Please ensure the following required attachments are submitted with this application:

Legal Description (required to be attached as a Microsoft Word document)

Proof of Ownership Document(s)

Review Criteria

ADDITIONAL ATTACHMENTS

Please identify any additional attachments provided with this application:

□ Written Authorization to Represent Property Owner(s)

Deviations from Standard Zone District

Please list any additional attachments:

PROPERTY OWNER OR PROPERTY OWNER(S) REPRESENTATIVE CERTIFICATION

We, the undersigned represent that we are the owners of the property described opposite our names, or have the authorization to sign on behalf of the owner as evidenced by a Power of Attorney or other authorization attached, and that we do hereby request initiation of this application. I hereby certify that, to the best of my knowledge and belief, all information supplied with this application is true and accurate. I understand that without such owner consent, the requested official map amendment action cannot lawfully be accomplished.

Property Owner Name(s) (please type or print legibly)	Property Address City, State, Zip Phone Email	Property Owner Interest % of the Area to Be Rezoned	Please sign below as an indication of your consent to the above certification statement (must sign in the exact same manner as title to the property is held)	Date	Indicate the type of ownership documentation provided: (A) Assessor's record, (B) warranty deed or deed of trust, (C) title policy or commitment, or (D) other as ap- proved	Property owner repre- sentative written authori- zation? (YES/NO)
EXAMPLE John Alan Smith and Josie Q. Smith	123 Sesame Street Denver, CO 80202 (303) 555-5555 sample@sample.gov	100%	John Alan Smith Jesie O. Smith	01/01/12	(A)	NO
i.e.	A CONTRACTOR	12.002			1 H. J.	
York 38 LLC	3840 York St Denver, CO 80205	38.00% 🧹 (Tenants in Common)		<u>D</u> 6/23/18	(B)	Yes
Dahlia 2501 LLC	3840 York St Denver, CO 80205	38.00%		06/23/18	(B)	Yes

Last updated: September 29, 2015



Return completed form to rezoning@denvergov.org

01 W. Colfax Ave., Dept. 205

Denver, CO 80202

720-865-2974 • rezoning@denvergov.org



Rezoning Application for PUD Page 3 of 3

REQUIRED ATTACHMENTS

Please ensure the following required attachments are submitted with this application:

Legal Description (required to be attached as a Microsoft Word document)

Proof of Ownership Document(s)

Review Criteria

ADDITIONAL ATTACHMENTS

Please identify any additional attachments provided with this application:

Written Authorization to Represent Property Owner(s)

Deviations from Standard Zone District

Please list any additional attachments:

PROPERTY OWNER OR PROPERTY OWNER(S) REPRESENTATIVE CERTIFICATION

We, the undersigned represent that we are the owners of the property described opposite our names, or have the authorization to sign on behalf of the owner as evidenced by a Power of Attorney or other authorization attached, and that we do hereby request initiation of this application. I hereby certify that, to the best of my knowledge and belief, all information supplied with this application is true and accurate. I understand that without such owner consent, the requested official map amendment action cannot lawfully be accomplished.

Property Owner Name(s) (please type or print legibly)	Property Address City, State, Zip Phone Email	Property Owner Interest % of the Area to Be Rezoned	Please sign below as an indication of your consent to the above certification statement (must sign in the exact same manner as title to the property is held)	Date	Indicate the type of ownership documentation provided: (A) Assessor's record, (B) warranty deed or deed of trust, (C) title policy or commitment, or (D) other as ap- proved	Property owner repre- sentative written authori- zation? (YES/NO)
EXAMPLE John Alan Smith and Josie Q. Smith	123 Sesame Street Denver, CO 80202 (303) 555-5555 sample@sample.gov	100%	John Alan Smith Jesie O. Smith	01/01/12	(A)	NO
Jerrold L Glick	3840 York St Denver, CO 80205	38.00%		06/23/18	(B)	Yes
3850 York LLC	3850 York St Denver, CO 80205	12.48%		06/23/18	(B)	Yes

Last updated: September 29, 2015

Return completed form to rezoning@denvergov.org

201 W. Colfax Ave., Dept. 205

Denver, CO 80202

720-865-2974 · rezoning@denvergov.org



3740 York Street	
	Inner City Health Center
	3800 YORK ST
	DENVER , CO 80205
	720-833-5097
	KraigB@innercityhealth.org
3750 York Street	Inner City Health Center
	3800 YORK ST
	DENVER , CO 80205
	720-833-5097
	KraigB@innercityhealth.org
3758 York Street	Inner City Health Center
	3800 YORK ST
	DENVER , CO 80205
	720-833-5097
	KraigB@innercityhealth.org
3800 York Street	Inner City Health Center
	3800 YORK ST
	DENVER , CO 80205
	720-833-5097
	KraigB@innercityhealth.org
3840 York Street	York 38 LLC
5840 TOTK Street	1600 Wynkoop Street
	Suite 200
	Denver, CO 80202
	303-623-1221
	jlglick@cgllc.net
	Dahlia 2501 LLC
	1600 Wynkoop Street
	Suite 200
	Denver, CO 80202
	303-623-1221
	jlglick@cgllc.net
	Julie Concret
	Jerrold L Glick
	1600 Wynkoop Street
	Suite 200
	Denver, CO 80202
	303-623-1221
	jlglick@cgllc.net
3850 York Street	3850 York LLC
JOJU TUIK JUEEL	1600 Wynkoop Street, Suite 200
	Denver, CO 80202 303-578-2041
	fred@innoabrd.com
	neu@nnoablu.com

3740 YORK ST

	3800 YORK ST DENVER , CO 80205		
chedule Number	02252-08-003-000		
egal Description	L 6 & N1/2 OF L 7 BLK 1 CHEESMAN & MOFFA	TS ADD & L 6 &N1/2 OF L 7 BLK 1 LESSIG ADD	
Property Type	VACANT LAND		
	DENV		
Fax District	DENV		
Fax District			
Fax District nt Summary	DEINV		
nt Summary		Building Sqr. Foot:	0
nt Summary Property Descrip	tion	Building Sqr. Foot: Baths Full/Half:	0 0/0
nt Summary Property Descrip Style:	tion OTHER		

Note: Valuation zoning may be different from City's new zoning code.

Current Year			
Actual Assessed Exempt			
Land	\$61,900	\$17,950	\$0
Improvements	\$0	\$0	
Total	\$61,900	\$17,950	
Prior Year			

Actual Assessed Exempt			
Land	\$61,900	\$17,950	\$0
Improvements	\$0	\$0	
Total	\$61,900	\$17,950	

Real Estates Property Taxes for current tax year

Please click on additional information below to check for any delinquencies on this property/schedule number and for tax sale	information.
---	--------------

	Installment 1 (Feb 28 Feb 29 in Leap Years)	Installment 2 (Jun 15)	Full Payment (Due Apr 30)
Date Paid			
Original Tax Levy	\$692.28	\$692.27	\$1,384.55
Liens/Fees	\$0.00	\$0.00	\$0.00
Interest	\$27.69	\$6.92	\$27.70
Paid	\$0.00	\$0.00	\$0.00
Due	\$719.97	\$699.19	\$1,412.25

Additional Information

Additional Assessment	•	Ν	Prior Year Delinquency ()		Ν
Additional Owner(s)		N	Scheduled to be Paid by Mortgage Compa	ny 🚯	Ν
Adjustments 🚯		Ν	Sewer/Storm Drainage Liens		Ν
Local Improvement Assess	sment ()	N	Tax Lien Sale 🛛 🚯		Ν
Maintenance District 🚯		Ν	Treasurer's Deed 🚯		Ν
Pending Local Improvement	nt 🚯	Ν			
Real estate property taxes	paid for prior tax year: \$1,17	1.01			
Assessed Value for th	e current tax year				
Assessed Land	\$17,950.00		Assessed Improvements	\$0.00	

3750 YORK ST

Dwner	INNER CITY HEALTH CENTE 3800 YORK ST DENVER , CO 80205	R		
chedule Number	02252-08-002-000			
egal Description	L 5 & S 19FT OF L 4 BLK 1 LES	SIG ADD & L 5 & S 19	OFT OF L4 BLK 1 CHEESMAN & MOFFATS A	ADD
Property Type	VACANT LAND			
Fax District	DENV			
nt Summary Property Descrip	tion			
Style:		OTHER	Building Sqr. Foot:	0
Bedrooms:			Baths Full/Half:	0/0
Effective Year Bui	ilt:	0000	Basement/Finish:	0/0
		4,810	Zoned As:	U-MX-3
Lot Size:				
	zoning may be different from City's	; new zoning code.		

Actual Assessed Exempt

Land	\$72,200	\$20,940	\$0
Improvements	\$0	\$0	
Total	\$72,200	\$20,940	

Prior Year			
Actual Assessed Exempt			
Land	\$72,200	\$20,940	\$0
Improvements	\$0	\$0	
Total	\$72,200	\$20,940	
	¢12,200	\$20,010	

Real Estates Property Taxes for current tax year

Please click on additional information below to check for any delinquencies on this property/schedule number and for tax sale	information.
---	--------------

	Installment 1 (Feb 28 Feb 29 in Leap Years)	Installment 2 (Jun 15)	Full Payment (Due Apr 30)
Date Paid			
Original Tax Levy	\$807.60	\$807.59	\$1,615.19
Liens/Fees	\$0.00	\$0.00	\$0.00
Interest	\$32.30	\$8.08	\$32.30
Paid	\$0.00	\$0.00	\$0.00
Due	\$839.90	\$815.67	\$1,647.49

Additional Information

Additional Assessment ()		N	Prior Year Delinquency 0		N
Additional Owner(s)		Ν	Scheduled to be Paid by Mortgage Compa	ny 🤁	Ν
Adjustments O		Ν	Sewer/Storm Drainage Liens 0		Ν
Local Improvement Assess	nent 🚯	Ν	Tax Lien Sale 🛛		Ν
Maintenance District 🛛 🚯		Ν	Treasurer's Deed 🚯		Ν
Pending Local Improvement	: 0	Ν			
Real estate property taxes p	baid for prior tax year: \$1,45	3.98			
Assessed Value for the	current tax year				
Assessed Land	\$20,940.00		Assessed Improvements	\$0.00	
Exemption	\$0.00		Total Assessed Value	\$20,940.00	

3758 YORK ST

Owner	INNER CITY HEALTH CENTE 3800 YORK ST DENVER , CO 80205	R			
Schedule Number	02252-08-001-000				
Legal Description	L 1 TO 3 & N 6FT OF L 4 BLK 1	CHEESMAN & MOFF	ATS ADD & L 1 TO 3 & N 6FT OF L 4	BLK 1 LESSIG ADD	
Property Type	INDUSTRIAL - SPA				
Tax District	DENV				
int Summary					
Property Descript	ion				
Style:		OTHER	Building Sqr. Foot:	464	9
Bedrooms:			Baths Full/Half:	0/0	
Effective Year Buil	t:	1953	Basement/Finish:	0/0	
Lot Size:	t: zoning may be different from City's	8,160	Basement/Finish: Zoned As:	0/0 U-M	X-3
Lot Size: Note: Valuation z	zoning may be different from City's	8,160			X-3
Lot Size: Note: Valuation z Current Year Actual Assessed	zoning may be different from City's	8,160			X-3 \$0
Lot Size: Note: Valuation 2 Current Year Actual Assessed and	zoning may be different from City's	8,160	Zoned As:	U-M	
Lot Size: Note: Valuation z Current Year Actual Assessed and nprovements	zoning may be different from City's	8,160	Zoned As:	U-M \$35,500	
Lot Size: Note: Valuation z	zoning may be different from City's	8,160	Zoned As: \$122,400 \$207,700	U-M \$35,500 \$60,230	
Lot Size: Note: Valuation 2 Current Year Actual Assessed and mprovements Total	coning may be different from City's	8,160	Zoned As: \$122,400 \$207,700	U-M \$35,500 \$60,230	
Lot Size: Note: Valuation z Current Year Actual Assessed and nprovements iotal Prior Year	coning may be different from City's	8,160	Zoned As: \$122,400 \$207,700	U-M \$35,500 \$60,230	
Lot Size: Note: Valuation z Current Year Actual Assessed and nprovements otal Prior Year Actual Assessed	coning may be different from City's	8,160	Zoned As: \$122,400 \$207,700 \$330,100	U-M \$35,500 \$60,230 \$95,730	\$0

Real Estates Property Taxes for current tax year

Please click on additional information below to check for any delinquencies on this property/schedule number and for tax sale	information.
---	--------------

	Installment 1 (Feb 28 Feb 29 in Leap Years)	Installment 2 (Jun 15)	Full Payment (Due Apr 30)
Date Paid			
Original Tax Levy	\$3,692.02	\$3,692.02	\$7,384.04
Liens/Fees	\$0.00	\$0.00	\$0.00
Interest	\$147.68	\$36.92	\$147.68
Paid	\$0.00	\$0.00	\$0.00
Due	\$3,839.70	\$3,728.94	\$7,531.72

Additional Information

Additional Assessment 0		Ν	Prior Year Delinquency O	Ν
Additional Owner(s) 🚯		Ν	Scheduled to be Paid by Mortgage Company 0	Ν
Adjustments ()		Ν	Sewer/Storm Drainage Liens	Ν
Local Improvement Assessmen	t ()	Ν	Tax Lien Sale 🛛	Ν
Maintenance District 0		Ν	Treasurer's Deed 🚯	Ν
Pending Local Improvement)	Ν		
Real estate property taxes paid	for prior tax year: \$6,20	0.84		
Assessed Value for the cu	rrent tax year			
Assessed Land	\$35,500.00		Assessed Improvements \$60,230	0.00
			Total Assessed Value \$95,730	

3810 YORK ST UNIT -3850

Owner	INNER CITY HEALTH CENTE 3800 YORK ST DENVER , CO 80205-3540	R		
Schedule Number	02243-00-026-000			
Legal Description	T3 R68 S24 SW/4 & S23 SE/4 B 40FT S 226.19FT W425FT TO F		COR SE/4 TH N 576.18FT E 210FT S 200FT E	E 175FT S 150FT E
Property Type	COMMERCIAL - OFFICE BUILD	DING		
Tax District	420A			
nt Summary				
Property Descrip	tion			
Froperty Descrip				
Style:		OTHER	Building Sqr. Foot:	51851
Style: Bedrooms:		OTHER	Building Sqr. Foot: Baths Full/Half:	51851 0/0
	ilt:	OTHER 1972		
Bedrooms:	ilt:		Baths Full/Half:	0/0
Bedrooms: Effective Year Bui	ilt:	1972	Baths Full/Half: Basement/Finish:	0/0 0/0
Bedrooms: Effective Year Bui Lot Size:		1972 195,879	Baths Full/Half: Basement/Finish:	0/0 0/0
Bedrooms: Effective Year Bui Lot Size:	il t: zoning may be different from City's	1972 195,879	Baths Full/Half: Basement/Finish:	0/0 0/0
Bedrooms: Effective Year Bui Lot Size:		1972 195,879	Baths Full/Half: Basement/Finish:	0/0 0/0
Bedrooms: Effective Year Bui Lot Size:		1972 195,879	Baths Full/Half: Basement/Finish:	0/0 0/0

Actual	Assessed	Exempt
--------	----------	--------

Land	\$2,791,300	\$809,480	\$1,242,250
Improvements	\$2,332,200	\$676,340	
Total	\$5,123,500	\$1,485,820	

Prior Year			
Actual Assessed Exempt			
Land	\$2,791,300	\$809,480	\$1,242,250
Improvements	\$2,332,200	\$676,340	
Total	\$5,123,500	\$1,485,820	

Real Estates Property Taxes for current tax year

Please click on additional information below to check for any delinquencies on this property/schedule number and for tax sale informa	tion.
---	-------

	Installment 1 (Feb 28 Feb 29 in Leap Years)	Installment 2 (Jun 15)	Full Payment (Due Apr 30)
Date Paid			3/15/2018
Original Tax Levy	\$9,393.77	\$9,393.76	\$18,787.53
Liens/Fees	\$0.00	\$0.00	\$0.00
Interest	\$0.00	\$0.00	\$0.00
Paid	\$9,393.77	\$9,393.76	\$18,787.53
Due	\$0.00	\$0.00	\$0.00

Additional Information

Additional Assessment 0		Ν	Prior Year Delinquency 🚯		Ν
Additional Owner(s) 🚯		Ν	Scheduled to be Paid by Mortgage Company		Ν
Adjustments O		Ν	Sewer/Storm Drainage Liens ()		Ν
Local Improvement Assessment	0	Ν	Tax Lien Sale 🚯		Ν
Maintenance District 🛛 🤀		Ν	Treasurer's Deed 🚯		Ν
Pending Local Improvement Ø		Ν			
Real estate property taxes paid for p	prior tax year: \$17,142.8	1			
Assessed Value for the curre	nt tax year				
Assessed Land	\$809,480.00		Assessed Improvements \$6	76,340.00	



2018029489 Page: 1 of 1 D \$0.00

03/13/2018 08:42 AM City & County of Denver Electronically Recorded R \$13.00 MIS

STATEMENT OF AUTHORITY

1.	This Statement of Authority relate Inner City Health Center, a Col		
	And is executed on behalf of the	entity pursuant to the provisions of Section 38-30-172, C.R.S.	
2.	The type of entity is a:	Perintered Limited Liebility Detterrebin	

		Nonprofit Corporation Limited Liability Company General Partnership Limited Partnership		Registered Limited Liability Limited Partnership Limited Partnership Association Government or Governmental Subdivision or Agency Trust
3.	The e	entity is formed under the law of the	State	of Colorado
4.	The r	mailing address for the entity is380	0 York	Street, Denver, CO 80205
5.	other	name and position of each person wise affecting title to real property on W. Burleson as Chief Executive Offic	behalf	ized to execute instruments conveying, encumbering or of the entity is:
6.	The a as fol	authority of the foregoing person(s) to llows:	bind th	ne entity is 🖾 not limited 🗆 limited

- 7. Other matters concerning the manner in which the entity deals with interests in real property:
- 8 The Statement of Authority is executed on behalf of the entity pursuant to the provisions of Section 38-30-172, C.R.S.
- 9. This Statement of Authority amends and supersedes in all respects any prior Statement of Authority executed on behalf of the entity.

Executed on March 12, 2018.

SELLER:

Inner City Health Center, a Colorado non-profit corporation

By: Thank W. Sulum Kraig W. Burleson, Chief Executive Officer

State of	Colorado	
		} } ss
County of	Denver	

The foregoing instrument was acknowledged before me this <u>12th</u> day of <u>March</u>, 2018 by Kraig W. Burleson as Chief Executive Officer of Inner City Health Center, a Colorado non-profit corporation.

Witness my hand and official seal

CHANDRA R NAY	
Notary Public	
State of Colorado	
y Commission Expires: August 25, 2020	
110# 20004008847	

and Notary Public

X

My commission expires:

Recording Requested by:

20181-00007

Printed: 3/12/2018 1:00 PM by CN1 Escrow No.: N0016466-020-CN1

2020



2018029490 Page: 1 of 5 D \$466.90

03/13/2018 08:42 AM City & County of Denver Electronically Recorded

WD

R \$33.00

After Recording Return to: York 38 LLC Attn: Jerrold L. Glick 1600 Wynkoop Street, Suite 200 Denver, Colorado 80202

SPECIAL WARRANTY DEED

THIS SPECIAL WARRANTY DEED is dated March 12, 2018, and is made by INNER CITY HEALTH CENTER, a Colorado nonprofit corporation, the "<u>Grantor</u>," and York 38 LLC, a Colorado limited liability company ("<u>York</u>"), Dahlia 2501 LLC, a Colorado limited liability company ("<u>Dahlia</u>") and Jerrold L. Glick ("<u>Glick</u>"), collectively the "<u>Grantee</u>," whose legal address is 1600 Wynkoop Street, Suite 200, Denver, Colorado 80202.

WITNESS, that Grantor, for and in consideration of the sum of TEN DOLLARS (\$10.00) and other valuable consideration, the receipt and sufficiency of which is hereby acknowledged, hereby grants, bargains, sells, conveys and confirms an undivided 64.03% interest unto York, an undivided 30.21% interest unto Dahlia, and an undivided 5.76% interest unto Glick, as tenants in common, in all of the real property, together with any improvements thereon, located in the City and County of Denver, and State of Colorado, described as follows ("<u>Property</u>"): SEE ATTACHED EXHIBIT 1

TOGETHER with all and singular the hereditaments and appurtenances thereunto belonging, or in anywise appertaining, the reversions, remainders, rents, issues and profits thereof, and all the right, title, interest, claim and demand whatsoever of Grantor, either in law or equity, of, in and to the above bargained premises, with the hereditaments and appurtenances;

TO HAVE AND TO HOLD the said premises above bargained and described, with the appurtenances, unto Grantee forever. Grantor does covenant and agree that Grantor shall and will WARRANT THE TITLE AND DEFEND the above described premises in the quiet and peaceable possession of Grantee, against all and every person or persons claiming the whole or any part thereof, by, through or under Grantor, subject to taxes for the current year and subsequent years, and subject to those matters described on the attached Exhibit 2.

[SIGNATURE PAGE FOLLOWS]

Recording Requested by: FNTG-NCS Colorado

4440926.1

2018029490

IN WITNESS WHEREOF, Grantor has caused this instrument to be executed and acknowledged on the date set forth above.

GRANTOR:

INNER CITY HEALTH CENTER, a Colorado nonprofit corporation

By: -Printed Name: JKraig W. Burleson Title: CEO Date: 3-12-1

STATE OF <u>Colorado</u> COUNTY OF <u>Denrev</u>) ss.

The foregoing instrument was acknowledged before me this 12^{12} day of March, 2018, by Kraug W burnston, as CEO of Inner City Health Center, a Colorado nonprofit corporation.

Witness my hand and official seal.

Inden ft Notary P

DEOK My commission expires: 335

CHANDRA R NAY Notary Public State of Colorado My Commission Expires: August 25, 2020 LIC# 20004008847

Exhibit 1

(Property)

THE FOLLOWING REAL ESTATE LOCATED IN THE CITY AND COUNTY OF DENVER, COLORADO:

A PARCEL OF LAND BEING A PART OF THE SOUTHEAST ONE QUARTER OF SECTION 23 AND PART OF THE SOUTHWEST ONE-QUARTER OF SECTION 24, TOWNSHIP 3 SOUTH, RANGE 68 WEST OF THE 6TH PRINCIPAL MERIDIAN, CITY AND COUNTY OF DENVER, STATE OF COLORADO, BEING MORE PARTICULARLY DESCRIBED AS FOLLOWS:

COMMENCING AT THE NORTHWEST CORNER OF LOT 1, BLOCK 1, CHEESMAN AND MOFFAT'S ADDITION TO THE CITY OF DENVER, WHICH POINT IS ON THE SOUTH LINE OF THE SOUTHEAST ¼ OF SAID SECTION 23, 47.94 FEET WEST OF THE SOUTHEAST CORNER OF SAID SOUTHEAST ¼ AND WHICH POINT IS ALSO ON THE EAST LINE OF YORK STREET;

THENCE NORTH 00°07'00" WEST PARALLEL WITH AND 47.94 FEET WEST OF THE EAST LINE OF THE SOUTHEAST ¹/₄ OF SAID SECTION 23 AND ALONG THE EAST LINE OF YORK STREET, A DISTANCE OF 225.69 FEET TO THE TRUE POINT OF BEGINNING; THENCE NORTH 89°56'24" EAST, A DISTANCE OF 46.57 FEET;

THENCE SOUTH 75°42'55" EAST, A DISTANCE OF 46.50 FEET;

THENCE NORTH 89°56'24" EAST, A DISTANCE OF 136.23 FEET;

THENCE SOUTH 00°07'00" EAST, A DISTANCE OF 17.00 FEET;

THENCE NORTH 89°56'24" EAST, A DISTANCE OF 197.17 FEET;

THENCE NORTH 00°07'00" WEST, A DISTANCE OF 29.24 FEET;

THENCE SOUTH 89°56'24" WEST, A DISTANCE OF 40.00 FEET;

THENCE NORTH 00°07'00" WEST, A DISTANCE OF 150.00 FEET;

THENCE SOUTH 89°56'24" WEST, A DISTANCE OF 175.00 FEET;

THENCE NORTH 00°07'00" WEST, A DISTANCE OF 64.60 FEET;

THENCE SOUTH 89°56'24" WEST, A DISTANCE OF 117.15 FEET;

THENCE NORTH 00°07'00" WEST, A DISTANCE OF 19.99 FEET;

THENCE SOUTH 89°56'24" WEST, A DISTANCE OF 92.85 FEET TO THE EAST LINE OF YORK STREET;

THENCE SOUTH 00°07'00" EAST ALONG THE EAST LINE OF YORK STREET, A DISTANCE OF 235.31 FEET TO THE TRUE POINT OF BEGINNING,

CITY AND COUNTY OF DENVER,

STATE OF COLORADO.

THE DESCRIBED CONTAINS 80,929 SQ. FT. OR 1.8579 ACRES, MORE OR LESS

Exhibit 2

(Permitted Exceptions)

- 1. Water rights, claims of title to water, whether or not these matters are shown by the Public Records.
- 2. Terms, conditions, provisions, agreements and obligations contained in the Declaration of Easements recorded July 8, 1998 at Reception No. 9800108333.

NOTE: Release of Easement recorded February 16, 2001 at Reception No. 2001022403.

- 3. Reservation of right of access for remedial or corrective action by the United States of America as set forth in the Deed recorded July 8, 1998 at Reception No. 9800108329.
- 4. Covenants and agreements as contained in the Deed from the United States of America to the Denver Urban Renewal Authority recorded July 8, 1998 at Reception No. 9800108329 and in the Deed from the Denver Urban Renewal Authority to Inner City Community Development Corporation recorded July 8, 1998 at Reception No. 9800108331.
- 5. Terms, conditions and provisions of the Redevelopment Agreement as evidenced by the Memorandum recorded July 8, 1998 at Reception No. 9800108335. First Amendment recorded November 7, 2006 at Reception No. 2006178760 and Estoppel Certificate recorded November 7, 2006 at Reception No. 2006178761. Assignment, Assumption and Consent Agreement recorded December 11, 2007 at Reception No. 2007189937.
- 6. Terms, conditions, provisions, agreements and obligations specified under Easement Agreement by and between Inner-City Community Development Corporation, a Colorado nonprofit corporation and the City and County of Denver recorded April 13, 2000 at Reception Nos. 2000052524 and Reception No. 2000052525.
- 7. An easement for utilities and incidental purposes granted to Public Service Company of Colorado by the instrument recorded December 6, 2001 at Reception No. 2001207198.
- 8. Terms, conditions, provisions, agreements, easements and obligations contained in the Easement Agreement recorded January 31, 2002 at Reception No. 2002021324.
- 9. An easement for utilities and incidental purposes granted to Public Service Company of Colorado by the instrument recorded July 25, 2008 at Reception No. 2008103312.
- 10. Tenants in possession under unrecorded leases according to the rent roll dated March 9, 2018.

11. An easement for utilities and incidental purposes granted to Public Service Company of Colorado by the Electric Transmission Line Easement recorded November 16, 2017 at Reception No. 2017150661.



R \$13.00

2018029491 Page: 1 of 1

D \$0.00 AFF

STATEMENT OF AUTHORITY (§38-30-172, C.R.S.)

City & County of Denvei

Electronically Recorded

 This Statement of Authority relates to an entity¹ named York 38 LLC, a Colorado limited liability company

- 2. The type of entity is a:
 - corporation
 - ☐ nonprofit corporation
 ➢ limited liability company
 - general partnership
 - ☐ limited partnership

- registered limited liability partnership
 registered limited liability limited partnership
 limited partnership association
 government or governmental subdivision or agency
 trust
- 3. The entity is formed under the laws of **Colorado**.
- 4. The mailing address for the entity is 1600 Wynkoop Street, Suite 200, Denver, Colorado 80202.
- 5. The ⊠ name ⊠ position of each person authorized to execute instruments conveying, encumbering or otherwise affecting title to real property on behalf of the entity is Jerrold Glick, Manaaging Manager.
- 6. The authority of the foregoing person(s) to bind the entity: \Box is²not limited \boxtimes is limited as follows: as set forth in the Operating Agreement.
- 7. Other matters concerning the manner in which the entity deals with interests in real property:
- 8. This Statement of Authority is executed on behalf of the entity pursuant to the provisions of §38-30-172, C.R.S.³
- 9. The Statement of Authority amends and supercedes in all respects any and all prior dated Statements of Authority executed on behalf of the entity.

12th day of March 2018 Executed this York 38 LLC, a Colorado limited liability company By: Jerrold Glick, Managing Manager

State of Colorado

County of Denver

The foregoing instrument was acknowledged before me this 12^{T} day of M_{UU} by Jerrold Glick as Managing Manager of York 38 LLC, a Colorado limited liability company.

) ss

Witness my hand and official seal. My commission expires: 3, 12, 2019

WHEN RECORDED RETURN TO:

York 38 LLC 1600 Wynkoop Street, Suite 200 Denver, Colorado 80202 Attention: Jerrold Glick

MELANIE CASSIDY **NOTARY PUBLIC** STATE OF COLORADO NOTARY ID 19984016433 MY COMMISSION EXPIRES MARCH 12, 2019

Recording Requested by FNTG-NCS Colorado NODLUHU

Form 13759 03/2005 soa.dot

¹ This form should not be used unless the entity is capable of holding title to real property.

 ² The absence of any limitation shall be prima facie evidence that no such limitation exists.
 ³ The statement of authority must be recorded to obtain the benefits of the statute.



STATEMENT OF AUTHORITY

R \$13.00

2018029492 Page: 1 of 1

D \$0.00

AFF

(§38-30-172, C.R.S.)

03/13/2018 08:42 AM

City & County of Denver

Electronically Recorded

 This Statement of Authority relates to an entity¹ named Dahlia 2501 LLC, a Colorado limited liability company

- 2. The type of entity is a:
 - □ corporation
 - nonprofit corporation
 - ☐ limited liability company ☐ general partnership
 - ☐ limited partnership

registered limited liability partnership
 registered limited liability limited partnership
 limited partnership association

☐ government or governmental subdivision or agency ☐ trust

- 3. The entity is formed under the laws of Colorado.
- 4. The mailing address for the entity is 1600 Wynkoop Street, Suite 200, Denver, Colorado 80202.
- 5. The \boxtimes name \boxtimes position of each person authorized to execute instruments conveying, encumbering or otherwise affecting title to real property on behalf of the entity is **Jerrold Glick**, **Manager**.
- 6. The authority of the foregoing person(s) to bind the entity: \boxtimes is²not limited \square is limited as follows:
- 7. Other matters concerning the manner in which the entity deals with interests in real property:
- 8. This Statement of Authority is executed on behalf of the entity pursuant to the provisions of §38-30-172, C.R.S.³
- 9. The Statement of Authority amends and supercedes in all respects any and all prior dated Statements of Authority executed on behalf of the entity.

Executed this	1274	day of Mari	ili_	2218
				Dahlia 2501 LLC, a Colorado limited liability company
			\leq	Ry: Jerrold Gliek, Mänager
		·		
•				
State of Colorado		·)		
County of Denver	ſ) ss)	5	
The foregoing ins by Jerrold Glick	trument was a as Manager	acknowledged befor of Dahlia 2501 LL	re me th .C, a Co	is <u>12</u> th day of <u>March</u> lorado limited liability company.
Witness my hand My commission e				Melaine Cassidy

WHEN RECORDED RETURN TO:

Dahlia 2501 LLC 1600 Wynkoop Street, Suite 200 Denver, Colorado 80202 Attention: Jerrold Glick

Notary Public MELANIE CASSIDY NOTARY PUBLIC STATE OF COLORADO NOTARY ID 19984016433 MY COMMISSION EXPIRES MARCH 12, 2019

> Recording Requested by: FNTG-NCS Colorado

> > N0016466

² The absence of any limitation shall be prima facie evidence that no such limitation exists.

Form 13759 03/2005 soa.dot

¹ This form should not be used unless the entity is capable of holding title to real property.

³ The statement of authority must be recorded to obtain the benefits of the statute.

After Recording Return to: 3850 York LLC 1600 Wynkoop Street, Suite 200 Denver, Colorado 80202

SPECIAL WARRANTY DEED

THIS SPECIAL WARRANTY DEED is dated March 12, 2018, and is made by INNER CITY HEALTH CENTER, a Colorado nonprofit corporation, the "<u>Grantor</u>," and 3850 York LLC, a Colorado limited liability company, the "<u>Grantee</u>," whose legal address is 1600 Wynkoop Street, Suite 200, Denver, Colorado 80202.

WITNESS, that Grantor, for and in consideration of the sum of TEN DOLLARS (\$10.00) and other valuable consideration, the receipt and sufficiency of which is hereby acknowledged, hereby grants, bargains, sells, conveys and confirms unto Grantee, all of the real property, together with any improvements thereon, located in the City and County of Denver, and State of Colorado, described as follows ("**Property**"): SEE ATTACHED EXHIBIT 1

TOGETHER with all and singular the hereditaments and appurtenances thereunto belonging, or in anywise appertaining, the reversions, remainders, rents, issues and profits thereof, and all the right, title, interest, claim and demand whatsoever of Grantor, either in law or equity, of, in and to the above bargained premises, with the hereditaments and appurtenances;

TO HAVE AND TO HOLD the said premises above bargained and described, with the appurtenances, unto Grantee forever. Grantor does covenant and agree that Grantor shall and will WARRANT THE TITLE AND DEFEND the above described premises in the quiet and peaceable possession of Grantee, against all and every person or persons claiming the whole or any part thereof, by, through or under Grantor, subject to taxes for the current year and subsequent years, and subject to those matters described on the attached Exhibit 2.

[SIGNATURE PAGE FOLLOWS]

IN WITNESS WHEREOF, Grantor has caused this instrument to be executed and acknowledged on the date set forth above.

GRANTOR:

INNER CITY HEALTH CENTER, a Colorado nonprofit corporation

By: Printed Name: Krain W. Burleson Title: Ceo Date: 3-12-18

STATE OF <u>Colorado</u>) COUNTY OF <u>Deriver</u>) ss.

The foregoing instrument was acknowledged before me this $\underbrace{\mu}_{1}$ day of March, 2018, by $\underbrace{\mu}_{1}$ day of March, 2018, by of Inner City Health Center, a Colorado nonprofit corporation.

NDDD

Witness my hand and official seal.

ndr M Notary Public

My commission expires: \geq

	المنصيرين ويستجد مناكلة ويتبع فريت وينضبن ويستجدون
I	CHANDRA R NAY
	Notary Public
	State of Colorado
1	My Commission Expires: August 25, 2020
	LIC# 20004008847

Exhibit 1

(Property)

THE FOLLOWING REAL ESTATE LOCATED IN THE CITY AND COUNTY OF DENVER, COLORADO:

A PARCEL OF LAND BEING A PART OF THE SOUTHEAST ONE QUARTER OF SECTION 23 AND PART OF THE SOUTHWEST ONE-QUARTER OF SECTION 24, TOWNSHIP 3 SOUTH, RANGE 68 WEST OF THE 6TH PRINCIPAL MERIDIAN, CITY AND COUNTY OF DENVER, STATE OF COLORADO, BEING MORE PARTICULARLY DESCRIBED AS FOLLOWS:

COMMENCING AT THE NORTHWEST CORNER OF LOT 1, BLOCK 1, CHEESMAN AND MOFFAT'S ADDITION TO THE CITY OF DENVER, WHICH POINT IS ON THE SOUTH LINE OF THE SOUTHEAST ¼ OF SAID SECTION 23, 47.94 FEET WEST OF THE SOUTHEAST CORNER OF SAID SOUTHEAST ¼ AND WHICH POINT IS ALSO ON THE EAST LINE OF YORK STREET;

THENCE NORTH 00°07'00" WEST PARALLEL WITH AND 47.94 FEET WEST OF THE EAST LINE OF THE SOUTHEAST ¹/₄ OF SAID SECTION 23 AND ALONG THE EAST LINE OF YORK STREET, A DISTANCE OF 461.00 FEET TO THE TRUE POINT OF BEGINNING; THENCE NORTH 89°56'24" EAST, A DISTANCE OF 92.85 FEET;

THENCE SOUTH 00°07'00" EAST, A DISTANCE OF 19.99 FEET:

THENCE NORTH 89°56'24" EAST, A DISTANCE OF 117.15 FEET;

THENCE NORTH 00°07'00" WEST, A DISTANCE OF 135.40 FEET;

THENCE SOUTH 89°56'24" WEST, A DISTANCE OF 210.00 FEET TO THE EAST LINE OF YORK STREET;

THENCE SOUTH 00°07'00" EAST ALONG THE EAST LINE OF YORK STREET, A DISTANCE OF 115.41 FEET TO THE TRUE POINT OF BEGINNING,

CITY AND COUNTY OF DENVER,

STATE OF COLORADO.

THE DESCRIBED CONTAINS 26,578 SQ. FT. OR 0.6101 ACRES, MORE OR LESS

<u>Exhibit 2</u>

(Permitted Exceptions)

- 1. Water rights, claims of title to water, whether or not these matters are shown by the Public Records.
- 2. Terms, conditions, provisions, agreements and obligations contained in the Declaration of Easements recorded July 8, 1998 at Reception No. 9800108333.

NOTE: Release of Easement recorded February 16, 2001 at Reception No. 2001022403.

- 3. Reservation of right of access for remedial or corrective action by the United States of America as set forth in the Deed recorded July 8, 1998 at Reception No. 9800108329.
- 4. Covenants and agreements as contained in the Deed from the United States of America to the Denver Urban Renewal Authority recorded July 8, 1998 at Reception No. 9800108329 and in the Deed from the Denver Urban Renewal Authority to Inner City Community Development Corporation recorded July 8, 1998 at Reception No. 9800108331.
- 5. Terms, conditions and provisions of the Redevelopment Agreement as evidenced by the Memorandum recorded July 8, 1998 at Reception No. 9800108335. First Amendment recorded November 7, 2006 at Reception No. 2006178760 and Estoppel Certificate recorded November 7, 2006 at Reception No. 2006178761. Assignment, Assumption and Consent Agreement recorded December 11, 2007 at Reception No. 2007189937.
- 6. Terms, conditions, provisions, agreements and obligations specified under Easement Agreement by and between Inner-City Community Development Corporation, a Colorado nonprofit corporation and the City and County of Denver recorded April 13, 2000 at Reception Nos. 2000052524 and 2000052525.
- 7. An easement for utilities and incidental purposes granted to Public Service Company of Colorado by the instrument recorded December 6, 2001 at Reception No. 2001207198.
- 8. Terms, conditions, provisions, agreements and obligations specified under the Wireless Communication Easement and Assignment Agreement by and between Inner City Health Center d/b/a York Street Properties recorded February 5, 2010 at Reception No. 2010014022.
- 9. Tenants in possession under unrecorded leases according to the rent roll dated March 9, 2018.
- 10. An easement for utilities and incidental purposes granted to Public Service Company of Colorado by the Electric Transmission Line Easement recorded November 16, 2017 at Reception No. 2017150661.

11. Any rights, interests, or claims which may exist or arise by reason of the following matters disclosed by survey,

Project No.:17182Dated:9/11/17Last Revised:2/9/2018Prepared by:Rubino SurveyingMatters shown:a)1.5 foot encroachment of a brick building along the north property line

REAL PROPERTY TRANSFER DECLARATION (TD-1000)

Escrow No.: N0013787-020-CN1

GENERAL INFORMATION

Purpose: The Real Property Transfer Declaration provides essential information to the county assessor to help ensure fair and uniform assessments for all property for property tax purposes. Refer to 39-14-102(4), Colorado Revised Statutes (C.R.S.).

Requirements: All conveyance documents (deeds) subject to the documentary fee submitted to the county clerk and recorder for recordation must be accompanied by a Real Property Transfer Declaration. This declaration must be completed and signed by the grantor (seller) or grantee (buyer). Refer to 39-14-102(1)(a), C.R.S.

Penalty for Noncompliance: Whenever a Real Property Transfer Declaration does not accompany the deed, the clerk and recorder notifies the county assessor who will send a notice to the buyer requesting that the declaration be returned within thirty days after the notice is mailed.

If the completed Real Property Transfer Declaration is not returned to the county assessor within the 30 days of notice, the assessor may impose a penalty of \$25.00 or .025% (.00025) of the sale price, whichever is greater. This penalty may be imposed for any subsequent year that the buyer fails to submit the declaration until the property is sold. Refer to 39-14-102(1)(b), C.R.S.

Confidentiality: The assessor is required to make the Real Property Transfer Declaration available for inspection to the buyer. However, it is only available to the seller if the seller filed the declaration. Information derived from the Real Property Transfer Declaration is available to any taxpayer or any agent of such taxpayer subject to confidentiality requirements as provided by law. Refer to 39-5-121.5, C.R.S and 39-13-102(5)(c), C.R.S.

- Address and/or legal description of the real property sold: Please do not use P.O. Box numbers. 1. 3850 York Street, Denver, CO
- 2. Type of property purchased:
 Single Family Residential
 Townhome
 Condominium
 Multi-Unit Res Z Commercial 🗆 Industrial 🗆 Agricultural 🖾 Mixed Use 🗆 Vacant Land 🗆 Other
- 3. Date of Closing: March 12, 2018

Month Year Day

Date of Contract if different than date of closing: November 15, 2017

Month Day Year

- Total sale price: Including all real and personal property. 4. \$ 631,011.42
- Was any personal property included in the transaction? Personal property would include, but is not limited to, 5. carpeting, draperies, free standing appliances, equipment, inventory, furniture. If the personal property is not listed, the entire purchase price will be assumed to be for the real property as per 39-13-102, C.R.S. \square Yes \square No If yes, approximate value: \$ \square \square \square Describe \square \square \square \square \square \square \square \square \square
- 6. Did the total sale price include a trade or exchange of additional real or personal property? If yes, give the approximate value of the goods or services as of the date of closing. If yes, value: \$ Yes No

If yes, does this transaction involve a trade under IRS Code Section 1031? 🗆 Yes 🗋 No

- Was 100% interest in the real property purchased? Mark "no" if only a partial interest is being purchased. 7 PYes D No. If no, interest purchased: %
- 8. Is this a transaction among related parties? Indicate whether the buyer or seller are related. Related parties include persons within the same family, business affiliates, or affiliated corporations. Yes No
- Check any of the following that apply to the condition of the improvements at the time of purchase.
 □ New □ Excellent □ Good □ Average □ Fair □ Poor □ 9. Salvage
- If the property is financed, please complete the following.

Total amount financed: \$ 10.

11.	Type of financing: (Check all that apply) New Assumed Seller Third Party Combination; Explain
12.	Terms: Variable; Starting interest rate % Fixed; Interest rate % Length of time years Balloon Payment Yes □ No If yes, amount \$ Due date:
13.	Mark any that apply: □ Seller assisted down payments, □ Seller concessions, □ Special terms or financing If marked, please specify:

20181-00007

For pro	operties other than residential (Residential is defined as: single family detach miniums) please complete questions 14-16 if applicable. Otherwise, skip to #	ed, townhomes, apartments and 17 to complete	
14.	Did the purchase price include a franchise or license fee? If yes, franchise or license fee value \$		
15.	Did the purchase price involve an installment land contract? If yes, date of contract		
16.	If this was a vacant land sale, was an on-site inspection of the property conducted by the buyer prior to the closing? □ Yes □ No		
Remarks: Please include any additional information concerning the sale you may feel is important.			
		· · · · · · · · · · · · · · · · · · ·	
17.	Signed this <u>12th</u> day of <u>March</u> Enter the day, month, and year, have at least one of the parties to the tra address and a daytime phone number. Please designate buyer or seller.	8 nsaction sign the document, and include an	
BUYER:			
3850 York LLC, a Colorado limited liability company			
By:			
Fredri	ck Glick, Managing Member		
	Signature of Grantee (Buyer) 🗹 Or Grantor (Seller) 🗆		
18.	All future correspondence (tax bills, property valuations, etc.) regarding this property should be mailed to:		
	1600 Wynkoop Street, Suite 200	4	
	Address (mailing)	Daytime Phone	
	Denver, CO 80202		
	City, State and Zip Code		

Page 2

July 18, 2018 \$1000 fee pd CC

STATEMENT OF AUTHORITY (§38-30-172, C.R.S.)

 This Statement of Authority relates to an entity¹ named 3850 York LLC, a Colorado limited liability company

2. The type of entity is a:

- □ corporation
 - nonprofit corporation
 - ☐ limited liability company
 - ☐ general partnership ☐ limited partnership
- registered limited liability partnership
 registered limited liability limited partnership

limited partnership association

 \Box government or governmental subdivision or agency \Box trust

3. The entity is formed under the laws of Colorado.

____ day of _

- 4. The mailing address for the entity is 1600 Wynkoop Street, Suite 200, Denver, Colorado 80202.
- 5. The \boxtimes name \boxtimes position of each person authorized to execute instruments conveying, encumbering or otherwise affecting title to real property on behalf of the entity is **Fredrick Glick**, **Managing Member**.
- 6. The authority of the foregoing person(s) to bind the entity: \Box is²not limited \boxtimes is limited as follows: as set forth in the Operating Agreement.

7. Other matters concerning the manner in which the entity deals with interests in real property:

- 8. This Statement of Authority is executed on behalf of the entity pursuant to the provisions of §38-30-172, C.R.S.³
- 9. The Statement of Authority amends and supercedes in all respects any and all prior dated Statements of Authority executed on behalf of the entity.

Executed this _____

3850 York LLC, a Colorado limited liability company

0

By: Fredrick Glick, Managing Member

State of Colorado

County of Denver

) ss

Witness my hand and official seal. My commission expires: 3, 12, 2019

WHEN RECORDED RETURN TO:

3850 York LLC 1600 Wynkoop Street, Suite 200 Denver, Colorado 80202 Attention: Fredrick Glick

MELANIE CASSIDY NOTARY PUBLIC STATE OF COLORADO NOTARY ID 19984016433 MY COMMISSION EXPIRES MARCH 12, 2019

¹ This form should not be used unless the entity is capable of holding title to real property.

² The absence of any limitation shall be prima facie evidence that no such limitation exists.
 ³ The statement of authority must be recorded to obtain the benefits of the statute.

Form 13759 03/2005 soa.dot

inner (HEALTH CENTER Your Doctor. Your Dignity.

RE: Authorization to Represent Owner

June 27, 2018

Denver Community Planning and Development 201 West Colfax Denver, CO 80202

To Whom It May Concern:

Fredrick D Glick is authorized to represent Inner City Health Center in the rezoning application process for the property at 3740 York Street.

Kraig Burleson Chief Executive Officer Inner City Health Center 3800 York Street Denver, CO 80205

3800 York Street • Denver, CO 80205 Medical (303) 296-1767 • Medical Fax (303) 296-9313 | Dental (303) 296-4873 • Dental Fax (303) 382-2808 Relay 1-800-659-2656 • www.innercityhealth.org

20181-00007



Attachment B: Authorization to Represent Owner

June 23, 2018

Denver Community Planning and Development 201 West Colfax Denver, CO 80202

To Whom It May Concern:

Fredrick D Glick is authorized to represent Inner City Health Center in the rezoning application process for the property at 3750 York Street.

Kraig Burleson Chief Executive Officer Inner City Health Center 3800 York Street Denver, CO 80205

3800 York Street • Denver, CO 80205 Medical (303) 296-1767 • Medical Fax (303) 296-9313 | Dental (303) 296-4873 • Dental Fax (303) 382-2808 Relay 1-800-659-2656 • www.innercityhealth.org



Attachment B: Authorization to Represent Owner

June 23, 2018

Denver Community Planning and Development 201 West Colfax Denver, CO 80202

To Whom It May Concern:

Fredrick D Glick is authorized to represent Inner City Health Center in the rezoning application process for the property at 3758 York Street.

Kraig Burleson Chief Executive Officer Inner City Health Center 3800 York Street Denver, CO 80205

3800 York Street • Denver, CO 80205 Medical (303) 296-1767 • Medical Fax (303) 296-9313 | Dental (303) 296-4873 • Dental Fax (303) 382-2808 Relay 1-800-659-2656 • www.innercityhealth.org

mer (HEALTH CENTE Your Doctor. Your Dignity.

Attachment B: Authorization to Represent Owner

June 23, 2018

Denver Community Planning and Development 201 West Colfax Denver, CO 80202

To Whom It May Concern:

Fredrick D Glick is authorized to represent Inner City Health Center in the rezoning application process for the property at 3800 York Street.

Kraig Burleson Chief Executive Officer Inner City Health Center 3800 York Street Denver, CO 80205

3800 York Street • Denver, CO 80205 Medical (303) 296-1767 • Medical Fax (303) 296-9313 | Dental (303) 296-4873 • Dental Fax (303) 382-2808 Relay 1-800-659-2656 • www.innercityhealth.org

June 23, 2018

Denver Community Planning and Development 201 West Colfax Denver, CO 80202

To Whom It May Concern:

Fredrick D Glick is authorized to represent York 39 LLC in the rezoning application process for the property at 3840 York Street.

Jerrold L Glick Managing Manager York 38 LLC 1600 Wynkoop St, Suite 200 Denver, CO 80202

June 23, 2018

Denver Community Planning and Development 201 West Colfax Denver, CO 80202

To Whom It May Concern:

Fredrick D Glick is authorized to represent Dahlia 2501 LLC in the rezoning application process for the property at 3840 York Street.

< 5 < 1 6

Jerrold L Glick Manager Dahlia 2501 LLC 1600 Wynkoop St, Suite 200 Denver, CO 80202

June 23, 2018

Denver Community Planning and Development 201 West Colfax Denver, CO 80202

To Whom It May Concern:

Fredrick D Glick is authorized to represent me in the rezoning application process for the property at 3840 York Street.

25

Jerrold L Glick 1600 Wynkoop St, Suite 200 Denver, CO 80202

June 23, 2018

Denver Community Planning and Development 201 West Colfax Denver, CO 80202

To Whom It May Concern:

Fredrick D Glick is authorized to represent 3850 York LLC in the rezoning application process for the property at 3840 York Street.

E

Fredrick D Glick Managing Member 3850 York LLC 1600 Wynkoop St, Suite 200 Denver, CO 80202

PUD-G 20 Application Attachment C: Intent of PUD

PUD-G 20 is intended to:

- Allow mixed use development that contributes to the vibrancy of the surrounding neighborhood and facilitates a transition between mixed use and residential areas to the south and Industrial Districts to the north.
- Facilitate compatible development through the use of appropriate building form and design standards and guidelines.
- Allow for flexibility to encourage ongoing use and adaptive reuse of a complex of World War IIera Army supply depot administrative structures.
- Allow flexibility for phased redevelopment of underutilized portions of the site.

PUD-G 20 Application

Attachment D: Deviations from Standard Zone Districts

Deviation	Why Deviation is Necessary
Increased primary street transparency	To provide pedestrian-friendly building design
requirements in Subarea B (See PUD-G 20 Section	where greater setbacks are allowed to facilitate
4.2.1)	use and adaptive reuse of existing structures.
Allow parking of vehicles and water quality and	To allow flexibility for phased redevelopment of
detention/retention facilities in areas reserved	underutilized portions of the site.
for future development. (See PUD-G 20 Sections	
6.2.1.A and 6.2.2.A)	
Requirement to provide Publicly Accessible Open	To foster a "sense of place" and enhance the
Space that serves as a gateway to the adjacent	pedestrian environment.
39 th Avenue Greenway (See PUD-G 20 Section	
6.2.1.B)	
Additional Requirements for Surface Parking Lot	To enhance the pedestrian environment.
Garden Wall to include 50' of seating or pergola	
in Subarea B (See PUD-G 20 Section 6.2.2.B)	
Exception for Voluntary Demolition of Compliant	To facilitate use and adaptive reuse of existing
Structures in Subarea B (See PUD-G 20 Section	structures.
6.4.2.A)	

PUD-G 20 Application Attachment E: Review Criteria

CONSISTANCY WITH ADOPTED PLANS

The proposed map amendment is consistent with the stated objectives and strategies of the two applicable plans, Denver Comprehensive Plan 2000, Blueprint Denver and 2015 Elyria & Swansea Neighborhoods Plan.

Denver Comprehensive Plan 2000

Environmental Sustainability

Strategy 2-B Protect and improve air quality by: Reducing vehicular pollution by expanding the use of transit and other travel alternatives, supporting telecommuting and home-based employment, increasing the mix of uses within neighborhoods, and expanding the use of alternative fuels.

Rezoning of the subject property will enable development and re-development of underutilized properties, increasing the mix of uses within the neighborhood and along an enhanced transit corridor (York Street). In addition, the 39th Avenue gateway feature will help to encourage the use of the 39th Avenue Greenway as an important corridor for the use of active transportation modes to access existing commuter rail.

Strategy 2-C Conserve water and improve water quality.

Rezoning of the subject property will enable the reduction of impermeable area (not possible under the current zoning) and the creation of green stormwater infrastructure to address water quality and detention in Subarea B.

2-E Conserve raw materials by: Promoting efforts to adapt existing buildings for new uses, rather than destroying them.

The proposed modification of the Exceptions for Phased Development standards in the proposed rezoning will enable and incentivize re-development of the property and development of underutilized portions of the property without demolition of the existing historic buildings.

Strategy 4-F Introduce natural ecosystem strategies into the maintenance of our public and private lands.

The proposed rezoning will enable the use of green stormwater management strategies which the site's current zoning prevents.

Land Use

Strategy 3-B Encourage quality infill development that is consistent with the character of the surrounding neighborhood; that offers opportunities for increased density and more amenities; and that broadens the variety of compatible uses.

The proposed rezoning enables infill development on under-utilized land, which is prevented by the site's current zoning.

Strategy 3-D Identify and enhance existing focal points in neighborhoods, and encourage the development of such focal points where none exist.

The proposed rezoning requires the development of a 1500 square foot privately-owned public space which will serve as a gateway to the 39th Avenue Greenway, a planned neighborhood focal point. This feature will enhance the Greenway, making it more readily accessible and visible to residents.

Strategy 4-B Ensure that land-use policies and decisions support a variety of mobility choices, including light rail, buses, paratransit, walking and bicycling, as well as convenient access for people with disabilities.

The proposed rezoning will support the use of the 39th Avenue Greenway as an active transportation mobility corridor with access to existing commuter rail by enhancing access to the Greenway.

Mobility

Strategy 8-A Ensure safe and convenient access and accommodation of bicycle riders, pedestrians and transit riders.

The gateway feature required under the proposed rezoning will enhance safe pedestrian and bike access to the mixed-use path along the 39th Avenue Greenway.

Legacy

Strategy 9-B Integrate sufficient open space and recreational amenities, including small urban parks, into large-scale development plans.

The proposed rezoning requires the development of a small, privately-owned publicly-accessible open space.

Strategy 11-C Encourage metrowide cooperation to further develop regional trail systems, bicycle and pedestrian amenities, and transit access to parks, recreation and open space.

The proposed rezoning requires the development of privately-owned, publicly-accessible open space which is intended to function as a gateway to the 39th Avenue Greenway, creating a unique public-private collaboration to enhance access to an important new pedestrian a bicycle amenity.

Economic Activity

Strategy 5-A: Support small-scale economic development in neighborhoods using the following key strategies...Support development of neighborhood business centers that serve adjacent residential areas in existing neighborhoods and new neighborhoods within development areas.

The proposed rezoning would enable the future development of underutilized land within the site to further develop the site as a neighborhood business center.

Blueprint Denver

According to Blueprint Denver, the proposed rezoning site is located within an area of change.

As per Blueprint Denver, "The purpose of Areas of Change is to channel growth where it will be beneficial and can best improve access to jobs, housing and services with fewer and shorter auto trips. Areas of Change are parts of the city where most people agree that development or redevelopment would be beneficial."

As anticipated by Blueprint Denver, the site is "incorrectly zoned for future development." Current zoning includes a "Plat Map" which was waived in as part of the 1999 rezoning of the site. This map prevents major changes to the existing building footprints and **for any substantial development to take place a rezoning is required**.

The proposed rezoning is consistent with Blueprint Denver's plan for the site to experience future development or redevelopment.

2015 Elyria & Swansea Neighborhoods Plan

Though the site falls outside of the Elyria and Swansea neighborhoods, it was included in the 2015 Elyria & Swansea Neighborhoods Plan.

This plan also includes the site within the Areas of Change and the Plan specifies its concept land use as "mixed use" with a maximum building height of three stories.

The proposed rezoning is consistent with this plan as it provides for mixed-use and limits the height to three stories.

The designation of U-MX-3 as the base zone district for Subarea A is compatible with the plan and provides a transition between the residential districts within the Urban Neighborhood Context to the south and the industrial districts to the north, west and east. The designation of I-MX-3 as the base zone district for Subarea B is compatible with the plan and provides a transition between the industrial districts which surround it to the west, north and east and the mixed-use district envisioned for Subarea A.

The proposed rezoning is also consistent with the following Plan recommendations:

Showcase the history of Elyria and Swansea.

The proposed rezoning allows for development, redevelopment and adaptive reuse on the National Register-listed site without requiring or incentivizing the demolition of contributing structures.

Establish a strong compilation of land uses that balances the needs of residents, commerce, and industry.

The proposed rezoning would enable the development of under-utilized land on the site for a variety of uses.

Improve transition between industrial and residential uses.

The proposed rezoning is designed to improve the transition between industrial and residential uses through the use of mixed-use and industrial mixed-use base zone districts.

Introduce gateways and key vistas.

Improve pedestrian character with enhanced streetscapes.

The proposed rezoning requires the provision of a 1500 sq ft gateway feature along York Street.

Promote water quality through best practices. Increase the use of low impact development and green infrastructure.

The proposed rezoning enables the implementation of green stormwater on Subarea B.

Explore opportunities to integrate new community spaces and parks into the neighborhood.

The proposed rezoning requires the provision of 1500 sq ft of publicly-accessible open space along York Street.

Improve walking and cycling routes between parks and recreation facilities. Connect to greenspace.

The proposed rezoning requires the provision of a 1500 sq ft gateway feature along York Street to serve "as a gateway to the adjacent 39th Avenue Greenway and...[foster] a "sense of place" and enhance the pedestrian environment.

UNIFORMITY OF DISTRICT REGULATIONS AND RESTRICTIONS

The proposed rezoning would result in the uniform application of zone district building form, use, and design regulations. The proposed deviations from the standard zone districts are designed to facilitate the continued use and enlargement of existing institutional buildings without altering form and design regulations for future development.

PUBLIC HEALTH, SAFETY AND GENERAL WELFARE

The proposed rezoning furthers the public health, safety, and general welfare of the City through the implementation of the City's adopted land use plans, including Comprehensive Plan 2000, Blueprint Denver and 2015 Elyria & Swansea Neighborhoods Plan.

- The proposed zoning would allow future redevelopment and development, bringing increased residential and business density to the neighborhood.
- The proposed zoning would also enable the construction of green stormwater infrastructure to improve the quality of stormwater entering the stormwater system. Currently there is no water quality treatment of water flowing off the parking areas. The current zoning prevents this from being altered.
- The proposed zoning requires the provision of a 1500 sq ft publicly-accessible open space.

JUSTIFYING CIRCUMSTANCES

DZC 12.4.10.8.A.4

"Since the date of the approval of the existing Zone District, there has been a change to such a degree that the proposed rezoning is in the public interest. Such change may include: a. Changed or changing conditions in a particular area, or in the city generally; or, b. A City adopted plan; or c. That the City adopted the Denver Zoning Code and the property retained Former Chapter 59 zoning."

The majority of the property retained Former Chapter 59 zoning when the City adopted the Denver Zoning Code.

CONSISTANCY WITH NEIGHBORHOOD CONTEXT, AND WITH THE STATED PURPOSE AND INTENT OF THE PROPOSED ZONE DISTRICT.

The proposed rezoning of Subarea A with a base zone district of U-MX-3 for Subarea A is consistent with neighborhood context and with the stated purpose and intent of the proposed zone district. Subarea A provides a transition along the York Street arterial corridor between the residential districts within the Urban Neighborhood Context to the south and the industrial/commercial districts to the north, west and east. It contains a mixture of single-story and two-story buildings with a mixture of commercial uses.

The proposed rezoning of Subarea B with a base zone district of I-MX-3 for Subarea B is consistent with neighborhood context, and with the stated purpose and intent of the proposed zone district. Subarea B provides a transition along the York Street arterial between the industrial districts which surround it to the west, north and east and the mixed-use district envisioned for Subarea B.

ADDITIONAL REVIEW CRITERIA FOR REZONING TO PUD DISTRICT

The PUD District is consistent with the intent and purpose of such districts stated in Article 9, Division 9.6 (Planned Unit Development).

The PUD District and the PUD District Plan comply with all applicable standards and criteria station in Division 9.6.

PUD-G 20 responds to the unique and extraordinary circumstances of the 1942 Denver Army Medical Depot site. Numerous standard zone districts were explored for rezoning, but none enabled the site to be effectively developed or redeveloped. The existing zone lot is large and fronts York Street, but there is no other ROW adjacent to the site. Though the existing zoning is not a PUD, the waivers and conditions adopted as part of that zoning, specifically the "plat map" prevent redevelopment without an act of Council. The proposed PUD brings the site closer to conformance with current zoning regulations and adopted plans.

Even without the proposed required privately-owned public space, the proposed PUD provides significant public benefit. The area is called out in Blueprint Denver as a mixed-use area of change. Furthermore, the Denveright draft maps presented at the 22 February 2018 Blueprint Denver Taskforce Meeting show the area in the "Transform" category of change with a "most" planned character change score and a "least" existing diversity of choice score. Thus, further development on the property, including the diversification of use of land such development would enable, is in keeping with the goals and objectives of Denver's Comprehensive Plan.

Given the siting of the existing buildings, the build-to requirements of a standard mixed-use zone district, when coupled with the unique physical characteristics of the site (particularly the numerous underground utilities services, including high-voltage electrical, water and telecommunications infrastructure), would provide a constraint which would almost certainly make future development on the ICHC parcel (and the CrossFit land to the south) or on the 3840 parcel uneconomic without the demolition of the existing buildings. While these buildings are not Historic Structures within the definition of the DZC, they are recognized as contributing structures in National Register listing for the Medical Depot site. Perhaps more importantly, their demolition would represent a significant waste of the embodied energy contained within these buildings. Such inefficient use of land and energy would conflict with the sustainability goals of the Comprehensive Plan.

Thus, the PUD provides significant public benefit not achievable through application of a standard zone district by:

• promoting diversification of land use;

- promoting more efficient use of land and energy; and
- promoting development patterns in keeping with the goals and objectives of Denver's Comprehensive Plan.

The development proposed on the subject property is not feasible under any other Zone Districts, and would require an unreasonable number of variances or waivers and conditions.

As stated above, numerous standard zone districts were explored for rezoning, but none enabled the site to be effectively developed or redeveloped without requiring significant demolition of existing buildings. Given the siting of the existing buildings, the build-to requirements of a standard mixed-use zone district, when coupled with the unique physical characteristics of the site (particularly the numerous underground utilities services, including high-voltage electrical, water and telecommunications infrastructure), would provide a constraint which would almost certainly make future development on the ICHC parcel (and the CrossFit land to the south) or on the 3840 parcel uneconomic without the demolition of the existing buildings.

The PUD District, the PUD District Plan establish permitted uses that are compatible with existing land uses adjacent to the subject property.

The proposed permitted uses are not altered from the base standard zone districts. These districts (U-MX-3 and I-MX-3) were specifically chosen based on their compatibility with the surrounding land uses, as detailed above.

The PUD District, the PUD District Plan establish permitted building forms that are compatible with adjacent existing building forms, or which are made compatible through appropriate transitions at the boundaries of the PUD District Plan (e.g., through decreases in building height; through significant distance or separation by rights-of-way, landscaping or similar features; or through innovative building design).

The proposed PUD makes no changes to the allowed building forms from the base zone districts and are consistent with the building form plans in the 2015 Elyria & Swansea Neighborhoods Plan. In addition, the 1500 sq ft Gateway Landscaping Feature required under the PUD will substantially enhance access to and visibility of the 39th Avenue Greenway. a

Subarea A Legal Description

3840 York St

The following real estate located in the city and county of Denver, Colorado:

A parcel of land being a part of the southeast one quarter of section 23 and part of the southwest one-quarter of section 24, township 3 south, range 68 west of the 6th principal meridian, city and county of Denver, state of Colorado, being more particularly described as follows:

Commencing at the northwest corner of lot 1, block 1, Cheesman and Moffat's addition to the city of Denver, which point is on the south line of the southeast ¼ of said section 23, 47.94 feet west of the southeast corner of said southeast ¼ and which point is also on the east line of York Street;

Thence north 00"07'00" west parallel with and 47.94 feet west of the east line of the southeast ¼ of said section 23 and along the east line of York Street, a distance of 225.69 feet to the true point of beginning;

Thence north 89"56'24" east, a distance of 46.57 feet:

Thence south 75'42'55" east, a distance of 46.50 feet;

Thence north 89'56'24" east, a distance of 136.23 feet;

Thence south 00'07'00" east, a distance of 17.00 feet;

Thence north 89"56'24" east, a distance of 197.17 feet;

Thence north 00"07'00" west, a distance of 29.24 feet;

Thence south 89'56'24" west, a distance of 40.00 feet;

Thence north 00'07'00" west, a distance of 150.00 feet;

Thence south 89'56'24" west, a distance of 175.00 feet;

Thence north 00"07'00" west, a distance of 64.60 feet;

Thence south 89'56'24" west, a distance of 117.15 feet;

Thence north 00'07'00" west, a distance of 19.99 feet;

Thence south 89'56'24" west, a distance of 92.85 feet to the east line of york street;

Thence south 00'07'00" east along the east line of York Street, a distance of 235.31 feet to the true point of beginning,

City and County of Denver, State of Colorado,

The described contains 80,929 sq. Ft. Or 1.8579 acres, more or less.

Together with:

3850 York St.

The following real estate located in the city and county of Denver, Colorado:

A parcel of land being a part of the southeast one quarter of section 23 and part of the southwest

One-quarter of section 24, township 3 south, range 68 west of the 6th principal meridian, City and County of Denver, state of Colorado, being more particularly described as follows:

Commencing at the northwest corner of lot 1, block 1, Cheesman and Moffat's addition to the city of Denver, which point is on the south line of the southeast ¼ of said section 23, 47.94 feet west of the southeast corner of said Southeast ¼ and which point is also on the east line of York Street:

Thence north 00'07'00" west parallel with and 47.94 feet west of the east line of the Southeast ¼ of said section 23 and along the east line of York street, a distance of 461.00 feet to the true point of beginning: thence north 89'56'24" east, a distance of 92.85 feet;

Thence south 00'07'00" east, a distance of 19.99 feet;

Thence north 89"56'24" east, a distance of 117.15 feet;

Thence north 00"07'00" west, a distance of 135.40 feet;

Thence south 89"56'24" west, a distance of 210.00 feet to the east line of York Street;

Thence south 00'07'00" east along the east line of York Street, a distance of 115.41 feet to the true point of beginning,

City and county of Denver, State of Colorado.

The described contains 26,578 sq. Ft. Or 0.6101 acres, more or less.;

Subarea B Legal Description

A parcel of land being a part of the southeast one quarter of section 23 and part of the southwest one-quarter of section 24, township 3 south, range 68 west of the 6th principal meridian, City and County of Denver. State of Colorado, being more particularly described as follows:

Beginning at the northwest corner of lot 1, block 1, Cheesman and Moffat's Addition to the city of Denver, which point is on the south line of the southeast ¼ of said section 23, 47.94 feet west of the southeast corner of said southeast ¼ and which point is also on the east line of York street;

Thence north 00"07'00" west parallel with and 47.94 feet west of the east line of the southeast ¼ of said section 23 and along the east line of York Street, a distance of 225.69 feet;

Thence north 89"56'24" east, a distance of 46.57 feet;

Thence south 75'42'55" east, a distance of 46.50 feet;

Thence north 89"56'24" east, a distance of 136.23 feet;

Thence south 00"07'00" east, a distance of 17.00 feet;

Thence north 89"56'24" east, a distance of 197.17 feet;

Thence south 00'07'00" east, a distance of 196.22 feet to a point on the south line of the southwest ¼ of said section 24;

Thence south 89"48'42" west along the south line of the southwest ¼ of said section 24, a distance of 425.00 feet, more or less, to the point of beginning,


City and county of Denver, State of Colorado.

The described contains 88,265 sq. Ft. Or 2.0263 acres, more or less.

Together With:

Lots 1 through 6, inclusive, and the North One-half of Lot 7, Block 1, Cheesman and Moffat's Addition to the City of Denver, and Lots 1 through 6, inclusive, and the North One-half of Lot 7, Block 1, Lessig Addition, City and County of Denver, State of Colorado.

PUD-G 20



3740 through 3850 York St. 2018I-00007

8/10/18 Draft

Contents

PUD-G 20

CHAPTER 1. ES	TABLISHMENT AND INTENT	1
Section 1.1	PUD-G 20 Established.	1
Section 1.2	PUD-G 20 General Purpose	4
Section 1.3	PUD-G 20 Specific Intent	4
CHAPTER 2. NE	EIGHBORHOOD CONTEXT DESCRIPTION	5
Section 2.1	Industrial context description	5
Section 2.2	Urban context description	5
CHAPTER 3. DI	STRICTS	6
Section 3.1	I-MX-3 District	6
Section 3.2	U-MX-3 District	6
CHAPTER 4. DE	SIGN STANDARDS	7
Section 4.1	Design standards for Subarea A	7
Section 4.2	Design standards for Subarea B	7
CHAPTER 5. US	SES AND REQUIRED MINIMUM PARKING	8
CHAPTER 6. AD	DDITIONAL STANDARDS	9
Section 6.1	Article 1 of the Denver Zoning Code	9
Section 6.2	Article 9 of the Denver Zoning Code	9
Section 6.3	Article 10 of the Denver Zoning Code	9
Section 6.4	Article 11 of the Denver zoning code 1	
Section 6.5	Article 12 of the Denver Zoning Code 1	0
Section 6.6	Article 13 of the Denver Zoning Code 1	1
CHAPTER 7. RU	JLES OF INTERPRETATION	1
CHAPTER 8. VE	STED RIGHTS	1

CHAPTER 1. ESTABLISHMENT AND INTENT

SECTION 1.1 PUD-G 20 ESTABLISHED

The provisions of this PUD-G 20 apply to the land depicted on the Official Zoning Map with the label PUD-G 20, and more generally described as approximately 4.49 acres of land in Section 24, Township 3 South Range 68 West, City and County of Denver.

1.1.1 Subareas Established

The following subareas are hereby established within PUD-G 20 for the purpose of applying the zoning standards contained herein. All subareas established are shown generally on Figure 1-1 below and described legally as follows:

A. Subarea A Legal Description

3840 York St

The following real estate located in the city and county of Denver, Colorado: A parcel of land being a part of the southeast one quarter of section 23 and part of the southwest one-quarter of section 24, township 3 south, range 68 west of the 6th principal meridian, city and county of Denver, state of Colorado, being more particularly described as follows: Commencing at the northwest corner of lot 1, block 1, Cheesman and Moffat's addition to the city of Denver, which point is on the south line of the southeast ¼ of said section 23, 47.94 feet west of the southeast corner of said southeast ¼ and which point is also on the east line of York Street; Thence north 00"07'00" west parallel with and 47.94 feet west of the east line of the southeast ¼ of said section 23 and along the east line of York Street, a distance of 225.69 feet to the true point of beginning;

Thence north 89"56'24" east, a distance of 46.57 feet: Thence south 75'42'55" east, a distance of 46.50 feet; Thence north 89'56'24" east, a distance of 136.23 feet; Thence south 00'07'00" east, a distance of 17.00 feet; Thence north 89"56'24" east, a distance of 197.17 feet; Thence north 00"07'00" west, a distance of 29.24 feet; Thence south 89'56'24" west, a distance of 40.00 feet; Thence north 00'07'00" west, a distance of 150.00 feet; Thence south 89'56'24" west, a distance of 175.00 feet; Thence north 00"07'00" west, a distance of 64.60 feet; Thence south 89'56'24" west, a distance of 117.15 feet; Thence north 00'07'00" west, a distance of 19.99 feet; Thence south 89'56'24" west, a distance of 92.85 feet to the east line of york street; Thence south 00'07'00" east along the east line of York Street, a distance of 235.31 feet to the true point of beginning, City and County of Denver, State of Colorado,

The described contains 80,929 sq. Ft. Or 1.8579 acres, more or less.

Together with:

3850 York St.

The following real estate located in the city and county of Denver, Colorado: A parcel of land being a part of the southeast one quarter of section 23 and part of the southwest One-quarter of section 24, township 3 south, range 68 west of the 6th principal meridian, City and County of Denver, state of Colorado, being more particularly described as follows: Commencing at the northwest corner of lot 1, block 1, Cheesman and Moffat's addition to the city of Denver, which point is on the south line of the southeast ¹/₄ of said section 23, 47.94 feet west of the southeast corner of said Southeast ¼ and which point is also on the east line of York Street: Thence north 00'07'00" west parallel with and 47.94 feet west of the east line of the Southeast 1/4 of said section 23 and along the east line of York street, a distance of 461.00 feet to the true point of beginning: thence north 89'56'24" east, a distance of 92.85 feet; Thence south 00'07'00" east, a distance of 19.99 feet; Thence north 89"56'24" east, a distance of 117.15 feet; Thence north 00"07'00" west, a distance of 135.40 feet; Thence south 89"56'24" west, a distance of 210.00 feet to the east line of York Street; Thence south 00'07'00" east along the east line of York Street, a distance of 115.41 feet to the true point of beginning, City and county of Denver, State of Colorado.

The described contains 26,578 sq. Ft. Or 0.6101 acres, more or less.;

B. Subarea B Legal Description

A parcel of land being a part of the southeast one quarter of section 23 and part of the southwest one-quarter of section 24, township 3 south, range 68 west of the 6th principal meridian, City and County of Denver. State of Colorado, being more particularly described as follows:

Beginning at the northwest corner of lot 1, block 1, Cheesman and Moffat's Addition to the city of Denver, which point is on the south line of the southeast ¼ of said section 23, 47.94 feet west of the southeast corner of said southeast ¼ and which point is also on the east line of York street;

Thence north 00"07'00" west parallel with and 47.94 feet west of the east line of the southeast ¼ of said section 23 and along the east line of York Street, a distance of 225.69 feet;

Thence north 89"56'24" east, a distance of 46.57 feet;

Thence south 75'42'55" east, a distance of 46.50 feet;

Thence north 89"56'24" east, a distance of 136.23 feet;

Thence south 00"07'00" east, a distance of 17.00 feet;

Thence north 89"56'24" east, a distance of 197.17 feet;

Thence south 00'07'00" east, a distance of 196.22 feet to a point on the south line of the southwest ¼ of said section 24;

Thence south 89"48'42" west along the south line of the southwest ¼ of said section 24, a distance of 425.00 feet, more or less, to the point of beginning,

City and county of Denver, State of Colorado.

The described contains 88,265 sq. Ft. Or 2.0263 acres, more or less.

Together With:

Lots 1 through 6, inclusive, and the North One-half of Lot 7, Block 1, Cheesman and Moffat's Addition to the City of Denver, and Lots 1 through 6, inclusive, and the North One-half of Lot 7, Block 1, Lessig Addition, City and County of Denver, State of Colorado.

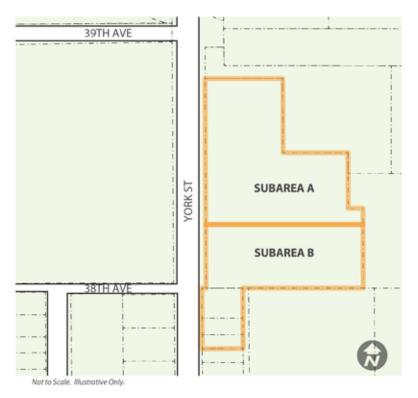


Figure 1-1. Subareas Established within PUD-G 20

SECTION 1.2 PUD-G 20 GENERAL PURPOSE

The general purpose of PUD-G 20 is to:

- 1.2.1 Facilitate continued use and adaptive reuse of existing structures on the site, and redevelopment of underutilized parts of the site that is compatible with the Industrial Neighborhood Context abutting the north part of the site and Urban Neighborhood Context to the south.
- 1.2.2 Provide flexibility in urban design in exchange for outcomes that contribute to the vibrancy of the York Street corridor, including improved surface parking screening and the significant public benefit of a gateway landscaping and pocket park feature that draws the attention of pedestrians to the access of the proposed 39th Avenue Greenway.

SECTION 1.3 PUD-G 20 SPECIFIC INTENT

More specifically, PUD-G 20 is intended to:

- 1.3.1 Allow mixed use development that contributes to the vibrancy of the surrounding neighborhood and facilitates a transition between mixed use and residential areas to the south and Industrial Districts to the north.
- 1.3.2 Facilitate compatible development through the use of appropriate building form and design standards and guidelines.
- 1.3.3 Allow for flexibility to encourage ongoing use and adaptive reuse of a complex of World War II-era Army supply depot administrative structures,
- 1.3.4 Allow flexibility for phased redevelopment of underutilized portions of the site.

CHAPTER 2. NEIGHBORHOOD CONTEXT DESCRIPTION

SECTION 2.1 INDUSTRIAL CONTEXT DESCRIPTION

All development in Subarea A of PUD-G 20 shall conform to the Denver Zoning Code Division 9.1, Section 9.1.1, Industrial Context Description, as amended from time to time, except as modified in this PUD-G 20.

SECTION 2.2 URBAN CONTEXT DESCRIPTION

All development in Subarea B of this PUD-G 20 shall conform to the Denver Zoning Code Division 5.1 Urban Neighborhood Context Description, as amended from time to time, except as modified in this PUD-G 20.

CHAPTER 3. DISTRICTS

SECTION 3.1 I-MX-3 DISTRICT

All development in Subarea A of this PUD-G 20 shall conform to the Denver Zoning Code, Section 9.1.2, Districts Established, as specifically applicable to the I-MX-3 Zone District, as amended from time to time, except as expressly modified in this PUD-G 20.

SECTION 3.2 U-MX-3 DISTRICT

All development in Subarea B of this PUD-G 20 shall conform to the Denver Zoning Code, Division 5.2, Districts, as specifically applicable to the U-MX-3 Zone District, as amended from time to time, except as expressely modified in this PUD-G 20.

CHAPTER 4. DESIGN STANDARDS

SECTION 4.1 DESIGN STANDARDS FOR SUBAREA A

All development in Subarea A of this PUD-G 20 shall conform to the Denver Zoning Code, Section 9.1.3, Design Standards, as specifically applicable to the I-MX-3 Zone District, as amended from time to time.

SECTION 4.2 DESIGN STANDARDS FOR SUBAREA B

All development in Subarea B of this PUD-G 20 shall conform to the Denver Zoning Code, Division 5.3, Design Standards as specifically applicable to the U-MX-3 Zone District, as amended from time to time, with the following modifications:

4.2.1 Primary Building Form Standards

Development in Subarea B of this PUD-G 20 shall comply with the form standards in Section 5.3.3, Primary Building Form Standards, as amended from time to time, with the exceptions and modifications set forth below.

A. Design Elements

1. Intent

To provide pedestrian-friendly building design by requiring Street Level Activation through transparency, while allowing greater setbacks from the Primary Street.

2. Standards

The following Primary Building Form Standards shall apply and shall replace the transparency requirements of any Primary Building Form used:

DESIGN ELEMENTS	Subarea B		
STREET LEVEL ACTIVATION			
	Shall comply with the Transparency, Primary		
Transparency, Primary Street (min)	Street (min) requirements as specified in Sec.		
	5.3.3.4.J, Shopfront building form		
	Allowed per alternative standards for U-MX zone		
Transparency Alternatives	district in DZC Section 5.3.6.2 Transparency		
	Alternatives		

CHAPTER 5. USES AND REQUIRED MINIMUM PARKING

5.2.1 Uses and Required Minimum Parking for Subarea A All development in Subarea A of this PUD-G 20 shall conform to the Denver Zoning Code, Section 9.1.4, Uses and Required Minimum Parking, as specifically applicable to the I-MX-3 Zone District, as amended from time to time.

5.2.2 Uses and Required Minimum Parking for Subarea B

All development in Subarea B of this PUD-G 20 shall conform to the Denver Zoning Code, Division 5.4, Uses and Required Minimum Parking, as specifically applicable to the U-MX-3 Zone District, as amended from time to time.

CHAPTER 6. ADDITIONAL STANDARDS

SECTION 6.1 ARTICLE 1 OF THE DENVER ZONING CODE

6.1.1 Applicability

Development in this PUD-G 20 shall conform to Article 1, General Provisions of the Denver Zoning Code, as amended from time to time.

SECTION 6.2 ARTICLE 9 OF THE DENVER ZONING CODE

6.2.1 Applicability

Development in this PUD-G 20 shall conform to Article 9, Special Districts of the Denver Zoning Code, as amended from time to time, with the following exceptions:

A. Amendments to Approved PUD District Plans

This PUD District Plan may be amended by subarea, platted lots, or metes and bounds parcels, as allowed in Denver Zoning Code, Section 9.6.1.4, Amendments to Approved PUD District Plans.

SECTION 6.3 ARTICLE 10 OF THE DENVER ZONING CODE

6.3.1 Applicability in Subarea A

Development in Subarea A of this PUD-G 20 shall conform to Article 10, General Design Standards, of the Denver Zoning Code as specifically applicable to the I-MX-3 Zone District and as amended from time to time, with the following exceptions:

A. Exception for Phased Development

Development in Subarea A of this PUD-G 20 shall conform to Section 10.3.3.3, Exception for Phased Development, except that parking of vehicles and water quality and detention/retention facilities, and utilities shall be permitted in the reserved area.

B. Open Space

1. Intent

To provide Publicly Accessible Open Space that draws attention to the adjacent 39th Avenue Greenway and which fosters a "sense of place" and enhances the pedestrian environment. Construction of the feature is intended to correspond with the completion of the new 39th Avenue Greenway and new 39th Avenue roadway.

2. Requirements

- a. A minimum of 1500 square feet of the total area of Subarea A, located at the northwestern corner of the property and oriented along York Street, shall be included at Site Development Plan approval as open space, for which the property owner shall execute a permanent non-exclusive easement granting access to the City and the general public, or a warranty deed acceptable to and approved by the City, or a combination of a permanent non-exclusive easement and a warranty deed.
- b. A Site Development Plan application for the required open space shall be submitted concurrently with the first zoning application for development in Subarea A. Construction of the open space shall be completed within 18 months of Site Development Plan approval;

- c. The open space shall be Publicly Accessible Open Space, as that term is defined by the Denver Zoning Code, Article 13, Division 13.3. The owner may establish, post and enforce reasonable rules for the use of the open space, including reasonable opening hours for the open space; and
- d. The open space shall include, at a minimum: 80% permeable surface, 60% live landscape material, one tree per 35' of York Street frontage to be located anywhere within the open space, 1 seating area, and a pedestrian pathway at least 3' in width.

6.3.2 Applicability in Subarea B

Development in Subarea B of this PUD-G 20 shall conform to Article 10, General Design Standards, of the Denver Zoning Code as specifically applicable to the U-MX-3 Zone District and as amended from time to time, with the following exceptions:

A. Exception for Phased Development

Development in Subarea B of this PUD-G 20 shall conform to Section 10.3.3.3, Exception for Phased Development, except that:

- 1. Parking of vehicles and water quality and detention/retention facilities, and utilities shall be permitted in the reserved area; and
- 2. The reserved area shall not be required to provide landscaping as specified in Section 10.3.3.3.D.

B. Additional Requirements for Surface Parking Lot Garden Wall

Surface Parking shall meet all requirements of Sec. 10.5.4.4, Perimeter Surface Parking Lot Landscaping Standards, as applicable to the Urban Neighborhood Context, including the required garden wall, with the following additional requirement:

- 1. The garden wall shall include at least one of the following treatments for a total of at least 50' in width, measured parallel to York Street:
 - a. Garden Wall with Covered Seating for Pedestrians which shall comply with DZC Section 13.1.5.7.E.3, and/or
 - b. Pergola which shall comply with DZC Section 13.1.5.7.E.4.

SECTION 6.4 ARTICLE 11 OF THE DENVER ZONING CODE

6.4.1 Applicability in Subarea A

Development in Subarea A of this PUD-G 20 shall conform to Article 11, Use Limitations and Definitions, as specifically applicable to the I-MX-3 Zone District, as amended from time to time.

6.4.2 Applicability in Subarea B

Development in Subarea B of this PUD-G 20 shall conform to Article 11, Use Limitations and Definitions, as specifically applicable to the U-MX-3 Zone District, as amended from time to time.

SECTION 6.5 ARTICLE 12 OF THE DENVER ZONING CODE

6.5.1 Applicability in Subarea A

Development in this PUD-G 20 shall conform to Article 12, Zoning Procedures and Enforcement, of the Denver Zoning Code, as amended from time to time, with the following exceptions:

A. Site Development Plan Review

Site development plan review shall not be required for development of a single-unit or two-unit dwelling use.

6.5.2 Applicability in Subarea B

Development in this PUD-G 20 shall conform to Article 12, Zoning Procedures and Enforcement, of the Denver Zoning Code, as amended from time to time, with the following exceptions:

A. Exception for Voluntary Demolition of Compliant Structures

A Compliant Structure may be allowed to deviate from the standards in Section 12.6.3.2, Expansions, Alterations, Englargements to Compliant Structures, in that it may be voluntarily demolished in its entirety, even if doing so would reduce the amount of the existing facade meeting the build-to requirement.

SECTION 6.6 ARTICLE 13 OF THE DENVER ZONING CODE

6.6.1 Applicability

Development in this PUD-G 20 shall conform to Article 13, Rules of Measurement and Definitions, of the Denver Zoning Code, as expressly amended from time to time, with the following exceptions:

A. Required Build-To

Development in this PUD-G 20 shall conform to Section 13.1.5.7, Required Built-To, except that, additionally, where open space meeting the requirements of 6.3.1.B of this PUD-G 20 abuts the public street right-of-way, a required Build-to shall be measured from that Permanent Nonexclusive Easement for open space rather than the zone lot line, as illustrated in the rule of measurement in Denver Zoning Code 13.1.5.7.C.1, Min/Max Range.

CHAPTER 7. RULES OF INTERPRETATION

Subject to Chapter 8 of this PUD-G 20, whenever a section of the Denver Zoning Code is referred to in this PUD-G 20, that reference shall extend and apply to the section referred to as subsequently amended, recodified, or renumbered; provided, however, if a section of the Denver Zoning Code, as subsequently amended, recodified, or renumbered conflicts with a provision of this PUD-G 20, this PUD-G 20 shall control.

CHAPTER 8. VESTED RIGHTS

This PUD-G 20 shall be established in accordance with Denver Zoning Code sections 9.6.1.2.C, Vested Rights, and 9.6.1.5, Vested Rights, and vested property rights shall be created 90 days after the effective date of the ordinance approving this PUD-G 20. The property rights vested through approval of this PUD-G 20 shall remain vested for a period of 3 years and shall include the right to commence and complete development of and the right to use the site in accordance with the intent, standards, and uses set forth in the Denver Zoning Code, as amended from time to time, except as expressly modified by this PUD-G 20.

Current B-2 waivers and conditions

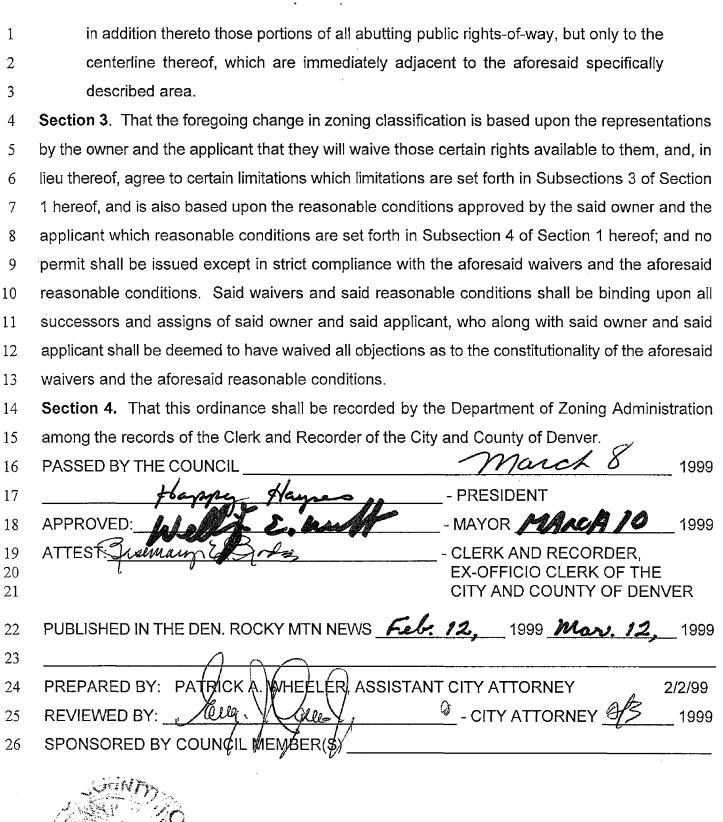
	, , .	
1	BY AUTHORITY	
2	ORDINANCE NO. <u>180</u>	COUNCIL BILL NO. 77
3	SERIES OF 1999	COMMITTEE OF REFERENCE:
4 5	9900045151 1999/03/12 09:56:35 1/ 3 ORD DENVER COUNTY CLERK AND RECORDER .00 .00 S	MP Land USE
6	<u>A BILL</u>	
7 8 9 10 11 12 13	FOR AN ORDINANCE RELATING TO ZONI CLASSIFICATION FOR A SPECIFICALLY DE LOCATED AT 3840 YORK STREET, RECITING O BY THE OWNER AND THE APPLICANT FOR T RECITING CERTAIN REASONABLE CONDITIO AND THE APPLICANT FOR THE ZONING CLA FOR A RECORDATION OF THIS ORDINANCE	SCRIBED AREA, GENERALLY CERTAIN WAIVERS PROPOSED THE ZONING CLASSIFICATION, NS APPROVED BY THE OWNER SSIFICATION AND PROVIDING
14	BE IT ENACTED BY THE COUNCIL OF THE CITY AN	ID COUNTY OF DENVER:
15	Section 1. That upon consideration of a change in the	ne zoning classification of the land area
16	hereinafter described, Council finds:	
17	1. That the land area hereinafter described is pres	sently classified as part of the R-5 District;
18	2. That the owner and the applicant propose the	at the land area hereinafter described be
19	changed to B-2 with reasonable waivers and with r	easonable conditions which they have
20	approved;	
21	3. That in their application the owner and the app	plicant have represented that if the zoning
22	classification is changed pursuant to their application,	the owner and applicant will and hereby
23	(a) waive the right to use or occupy	he land hereinafter described or to use,
24	occupy or erect thereon any str	ucture or structures designed, erected,
25	altered, used or occupied for:	
26	o auto polishing shop; or	
27	o liquor store (sale by packag	e only).
28	4. That the owner and the applicant approv	e and agree, as reasonable conditions to
29	the requested change in zoning classifications rela-	ted to the development, operation and
30	maintenance of the land area hereinafter described:	
31	(a) that site improvements including la	ndscaping and parking lot layout will be in
32	conformance with the Plat Map	as filed in the Office of the Clerk and

- 1Recorder, Ex-Officio Clerk of the City and County of Denver, on the 3rd day2of February, 1999, at Filing No. 99-073;
- 3 Section 2. That the zoning classification of the land area in the City and County of Denver
- 4 described as follows or included within the following boundaries shall be and hereby is changed
- 5 from R-5 to B-2 with certain waivers which waivers are set forth in Subsection 3 of Section 1 hereof
- 6 and with certain reasonable conditions approved by the owner and the applicant which reasonable

7 conditions are set forth in Subsection 4 of Section 1 hereof:

A parcel of land being a part of the Southeast One-quarter of Section 23 and part of the Southwest One-quarter of Section 24, Township 3 South, Range 68 West of the 6th Principal Meridian, City and County of Denver, State of Colorado, being more particularly described as follows:

Beginning at the southeast corner of the SW1/4 of said Section 24; thence S89°56'27"W along the south line of said SW1/4, a distance of 2,280.61 feet to the True Point of Beginning; thence continuing S89°56'27"W along the south line of said SW1/4, a distance of 425.00 feet to the northwest corner of Lot 1, Block 1, CHEESMAN AND MOFFAT'S ADDITION TO THE CITY OF DENVER, which point is on the south line of the SE1/4 of said Section 23, 47.94 feet west of the SE corner of said SE1/4 and which point is also on the east line of York Street; thence N00°07'00"W parallel with and 47.94 feet west of the SE1/4 of said Section 23 and along the east line of York Street, a distance of 576,18 feet; thence N89°56'24"E, a distance of 210.00 feet; thence S00°07'00"E, a distance of 200.00 feet; thence N89°56'24"E, a distance of 175.00 feet; thence S00°07'00"E, a distance of 40.00 feet; thence S00°07'00"E, a distance of 226.19 feet to the True Point of Beginning. Containing 4.497 acres, more or less.



Public Comments



8/21/18

ATTN: Sara White Planning Services Community Planning and Development 201 W. Colfax Avenue, Dept 205 Denver, CO 80202

Dear Ms. White:

I am writing on behalf of the Clayton United RNO to express our support for the proposed rezoning of 3740-3850 York St (2018I-00007) to PUD-G #20.

At our August 13, 2018, neighborhood association meeting, Fred Glick presented plans for the York property, including how proposed zoning would enable Inner City Health Center to expand the services they offer to the community, as well as enabling the removal of impermeable area to create green storm water infrastructure. He then answered all questions posed by Clayton neighbors.

Upon completion of the presentation and neighbor questions, we called for a vote to support this rezoning request. As result, neighbors voted unanimously to support the rezoning request. Note that Fred Glick abstained from voting, and there were zero opposed votes.

Clayton United Registered Neighborhood Organization unanimously supports the proposed rezoning 3740-3850 York St (2018I-00007) to PUD-G #20.

If you have additional questions, feel free to contact me.

Sincerely,

Jean

Beckah Terlouw, Vice President | Clayton United RNO Email: beckah.terlouw@gmail.com or claytonneighborhooddenver@gmail.com

CITY AND COUNTY OF DENVER, COLORADO REGISTERED NEIGHBORHOOD ORGANIZATION POSITION STATEMENT

Following a vote of the Registered Neighborhood Organization, please complete this form and email to **rezoning@denvergov.org**. You may save the form in *.pdf format if needed for future reference. Questions may be directed to planning staff at **rezoning@denvergov.org** or by telephone at 720-865-2974.

Application Number	
Location	
Registered Neighborhood Organization Name	
Registered Contact Name	
Contact Address	
Contact E-Mail Address	
Date Submitted	

As required by DRMC § 12-96, a meeting of the above-referenced Registered Neighborhood Organization

was held	on			, with		members in attendance.
With a to	a total of members voting,					
	voted to support (or to not oppose) the application;					
	voted to oppose the application; and					
	voted to abstain on the issue.					
It is there	It is therefore resolved, with a total of members voting in aggregate:					
The positi	The position of the above-referenced Registered Neighborhood Organization is that Denver City Council					
Application #						
Comments:						

Rezoning Applications may be viewed and/or downloaded for review at: www.denvergov.org/Rezoning



ATTN: Sara White Planning Services Community Planning and Development 201 W. Colfax Avenue, Dept 205 Denver, CO 80202

Parcel Nos. 02252-08-003-000, 02252-08-002-000, 0225208-001-000 and 02243-00-026-000

Dear Ms. White:

I am writing to express my enthusiastic support for the proposed rezoning of 3740 - 3800 York Street to PUD zoning as proposed in PUD-G 20 and detailed in the rezoning application submitted July 7, 2018.

The sites are owned by Inner City Health Center, a private, nonprofit safety net clinic that has served Denver since 1983. The Health Center seeks to expand its facility and capacity to deliver primary comprehensive care (medical, dental and behavioral) to individuals and families. Rezoning the properties would enable ICHC to increase the over 20,000 patient visits currently provided by a projected 40% in three years.

Mile High Ministries is partnering with a private foundation to purchase and develop the property across the street on the west side of York Street, between 37th and 38th. We propose to build approximately 80 units of affordable housing. We can't imagine a better neighbor for our work than the Inner City Health Center, who has been serving so many of the same low-income families that we serve for many years.

In addition to being a community partner, I'm also a neighbor who lives less than a mile south of the Center. Inner City is a great neighbor and an institution in our community. I'm glad to see them growing and expanding both their facilities and their capacity to serve.

Sincerely,

Jeff Johnsen, Executive Director



Parcel Nos. 02252-08-003-000, 02252-08-002-000, 0225208-001-000 and 02243-00-026-000

Wednesday, August 29th, 2018

Dear Ms. White:

After having conversations with Inner City Chief Executive Officer, Mr. Kraig Burleson, we understand that they have recently purchased the land adjacent to the alleyway and west parking lot of our school campus. It is our understanding that they would like to turn this land into a parking lot, for their clientele. Upon this dialogue, we have requested that they place a fence between this land and the alleyway to ensure student safety and to discourage students and families from cutting through a busy parking lot.

During our conversation, it is our understanding that the city would like to change the alleyway into a public access route. This presents various concerns to our school and campus safety:

- a) More traffic between York and 37th in alleyway,
- b) Less safety to our staff cars & misuse of our parking lot, with more accessibility and no chain-link fence,
- c) Less safety to our students, by creating alternative routes and blind corners in the road, for pedestrians and cars.

We are writing to express our support for the proposed rezoning of 3740 – 3800 York Street to PUD zoning as proposed in PUD-G 20 and detailed in the rezoning application submitted July 7, 2018.

The sites are owned by Inner City Health Center, a private, nonprofit safety net clinic that has served Denver since 1983. The Health Center seeks to expand its facility and capacity to deliver primary comprehensive care (medical, dental and behavioral) to individuals and families. Rezoning the properties would enable ICHC to increase the over 20,000 patient visits currently provided by a projected 40% in three years.

Additionally, as shared above, International Academy of Denver shares Inner City Health Center's serious concerns about the City's suggestion of requiring a public access route to run through the Health Center's property to connect with the alley between York and Josephine Streets at this location. As a Denver Public School, with grades PK-5 we are especially concerned about the added safety risk that this roadway may pose to our students and the hindrance it will cause for access for our teachers and suppliers.

International Academy of Denver fully supports this proposed rezoning.

Sincerely,

Then

Annalee McBee

Assistant Head of School



East 38th Avenue Properties, LLC Managed by Downtown Property Services, LLC

August 31, 2018

Ms. Sara White Planning Services Community Planning and Development 201 W. Colfax Avenue, Dept 205 Denver, Colorado 80202

Re: Letter of support for Zoning Change: 3740-3850 York St: 2018I-00007

Dear Ms. White:

As a significant neighboring property owner, I am writing to express my support for the proposed rezoning of 3740-3850 York St (2018I-00007) to PUD-G #20, as detailed in the revised application of August 13, 2018.

The proposed rezoning will enable the revitalization of the area promoting mixed use, expanded services from Inner City Health Center, enable the removal of impermeable area to create green stormwater infrastructure and integrate better with our proposed redevelopment in the future.

While there remains some access and parking easement formalization between the Inner City Health site, the Glick sites, and our site, I believe the proposed rezoning is appropriate and therefore I support this proposed rezoning.

Ari Stutz, Member E. 38th Ave. Properties, LLC

Via E-mail: Sara.White@denvergov.org

Dear Ms White:

I am writing to express my support for the proposed rezoning of 3740-3850 York St (2018I-00007) to PUD-G #20, as detailed in the application of July 18, 2018.

The proposed rezoning would enable Inner City Health Center to expand the services they offer to the community, as well as enabling the removal of impermeable area to create green stormwater infrastructure.

I fully support this proposed rezoning.

Bonie Herman Name 3441 Columbine ST Nenver, CO BODOS Address

Via E-mail: Sara.White@denvergov.org

Dear Ms White:

I am writing to express my support for the proposed rezoning of 3740-3850 York St (2018I-00007) to PUD-G #20, as detailed in the application of July 18, 2018.

The proposed rezoning would enable Inner City Health Center to expand the services they offer to the community, as well as enabling the removal of impermeable area to create green stormwater infrastructure.

I fully support this proposed rezoning.

Norman C. Lane

<u>3330 Bruce Randolph Qve</u>. <u>Denner, CO 80205</u> Address

Via E-mail: Sara.White@denvergov.org

Dear Ms White:

I am writing to express my support for the proposed rezoning of 3740-3850 York St (2018I-00007) to PUD-G #20, as detailed in the application of July 18, 2018.

The proposed rezoning would enable Inner City Health Center to expand the services they offer to the community, as well as enabling the removal of impermeable area to create green stormwater infrastructure.

I fully support this proposed rezoning.

ahTerlouw

3234 Madison S Denver,

Address

Via E-mail: Sara.White@denvergov.org

Dear Ms White:

I am writing to express my support for the proposed rezoning of 3740-3850 York St (2018I-00007) to PUD-G #20, as detailed in the application of July 18, 2018.

The proposed rezoning would enable Inner City Health Center to expand the services they offer to the community, as well as enabling the removal of impermeable area to create green stormwater infrastructure.

I fully support this proposed rezoning.

Marisa A. Murgolo Mariga

3600 N. Cook Str Denver, CO 80205 Address

Via E-mail: Sara.White@denvergov.org

Dear Ms White:

I am writing to express my support for the proposed rezoning of 3740-3850 York St (2018I-00007) to PUD-G #20, as detailed in the application of July 18, 2018.

The proposed rezoning would enable Inner City Health Center to expand the services they offer to the community, as well as enabling the removal of impermeable area to create green stormwater infrastructure.

I fully support this proposed rezoning.

Sincerely,

anielle Ongart

Name

3338 N. Columbine St. Denver, Co 80205

Via E-mail: Sara. White@denvergov.org

Dear Ms White:

I am writing to express my support for the proposed rezoning of 3740-3850 York St (2018I-00007) to PUD-G #20, as detailed in the application of July 18, 2018.

The proposed rezoning would enable Inner City Health Center to expand the services they offer to the community, as well as enabling the removal of impermeable area to create green stormwater infrastructure.

I fully support this proposed rezoning.

Sincerely,

Ellike Dugan Name

3834 GILPIN ST

DENVER LO 80205 Address

Via E-mail: Sara.White@denvergov.org

Dear Ms White:

I am writing to express my support for the proposed rezoning of 3740-3850 York St (2018I-00007) to PUD-G #20, as detailed in the application of July 18, 2018.

The proposed rezoning would enable Inner City Health Center to expand the services they offer to the community, as well as enabling the removal of impermeable area to create green stormwater infrastructure.

I fully support this proposed rezoning.

Danny Fritz Name 3627 NYorkSt Denwor CO 80205

Via E-mail: Sara. White@denvergov.org

Dear Ms White:

I am writing to express my support for the proposed rezoning of 3740-3850 York St (2018I-00007) to PUD-G #20, as detailed in the application of July 18, 2018.

The proposed rezoning would enable Inner City Health Center to expand the services they offer to the community, as well as enabling the removal of impermeable area to create green stormwater infrastructure.

I fully support this proposed rezoning.

Sandra H. Douglas Name 3725 N. Gaylord & Denver, Cu 80205 Address

Via E-mail: Sara.White@denvergov.org

Dear Ms White:

I am writing to express my support for the proposed rezoning of 3740-3850 York St (2018I-00007) to PUD-G #20, as detailed in the application of July 18, 2018.

The proposed rezoning would enable Inner City Health Center to expand the services they offer to the community, as well as enabling the removal of impermeable area to create green stormwater infrastructure.

I fully support this proposed rezoning.

Maggie Thompson Name 300 Clayton St Denver, LO 80205

Via E-mail: Sara. White@denvergov.org

Dear Ms White:

I am writing to express my support for the proposed rezoning of 3740-3850 York St (2018I-00007) to PUD-G #20, as detailed in the application of July 18, 2018.

The proposed rezoning would enable Inner City Health Center to expand the services they offer to the community, as well as enabling the removal of impermeable area to create green stormwater infrastructure.

I fully support this proposed rezoning.

IAGONERWAY

3641 DEN

Via E-mail: Sara.White@denvergov.org

Dear Ms White:

I am writing to express my support for the proposed rezoning of 3740-3850 York St (2018I-00007) to PUD-G #20, as detailed in the application of July 18, 2018.

The proposed rezoning would enable Inner City Health Center to expand the services they offer to the community, as well as enabling the removal of impermeable area to create green stormwater infrastructure.

I fully support this proposed rezoning.

Imy Calduel

3557 Adams St Denver CO 80205 Address

Via E-mail: Sara.White@denvergov.org

Dear Ms White:

I am writing to express my support for the proposed rezoning of 3740-3850 York St (2018I-00007) to PUD-G #20, as detailed in the application of July 18, 2018.

The proposed rezoning would enable Inner City Health Center to expand the services they offer to the community, as well as enabling the removal of impermeable area to create green stormwater infrastructure.

I fully support this proposed rezoning.

Sincerely,

Name GAMALIEL WHITNEY

+ Nicola JACKSON

3700 ADAMS ST

DENVER CO 80205 Address

Via E-mail: Sara.White@denvergov.org

Dear Ms White:

I am writing to express my support for the proposed rezoning of 3740-3850 York St (2018I-00007) to PUD-G #20, as detailed in the application of July 18, 2018.

The proposed rezoning would enable Inner City Health Center to expand the services they offer to the community, as well as enabling the removal of impermeable area to create green stormwater infrastructure.

I fully support this proposed rezoning.

Sincerely,

Sylvia Espinoza

3638 Gartield St

Denver, CO 80205 Address

Via E-mail: Sara.White@denvergov.org

Dear Ms White:

I am writing to express my support for the proposed rezoning of 3740-3850 York St (2018I-00007) to PUD-G #20, as detailed in the application of July 18, 2018.

The proposed rezoning would enable Inner City Health Center to expand the services they offer to the community, as well as enabling the removal of impermeable area to create green stormwater infrastructure.

I fully support this proposed rezoning.

Sincerely,

Name

Address