1901 7th Street – River Mile

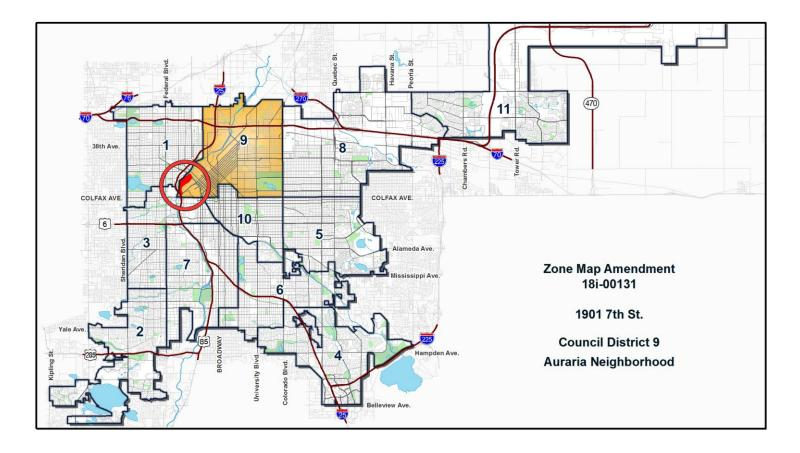
Rezoning Application #2018I-00131 from CMP-ENT to D-CPV-R, D-CPV-C (CB 18-1225)

Related River Mile Development Agreement (CR 18-1287)

City Council Hearing – December 17, 2018

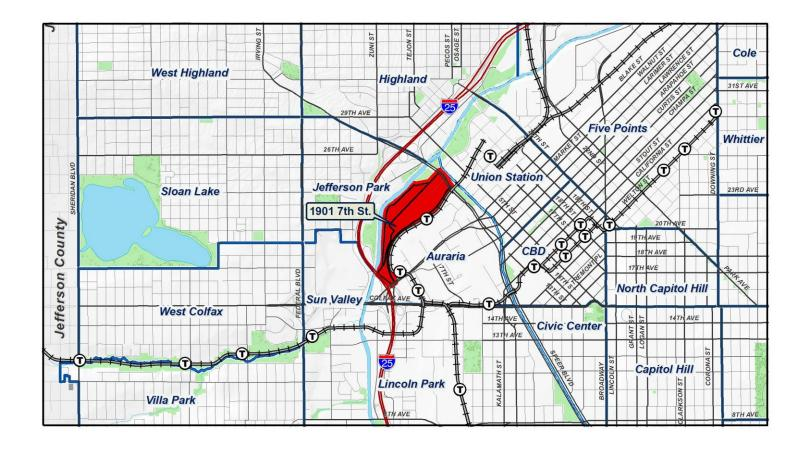


Council District 9



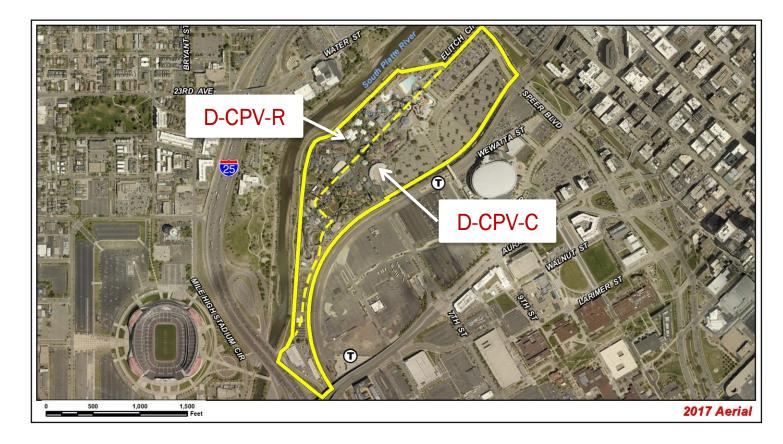


Auraria Neighborhood





Map Amendment Request: D-CPV-R, D-CPV-C



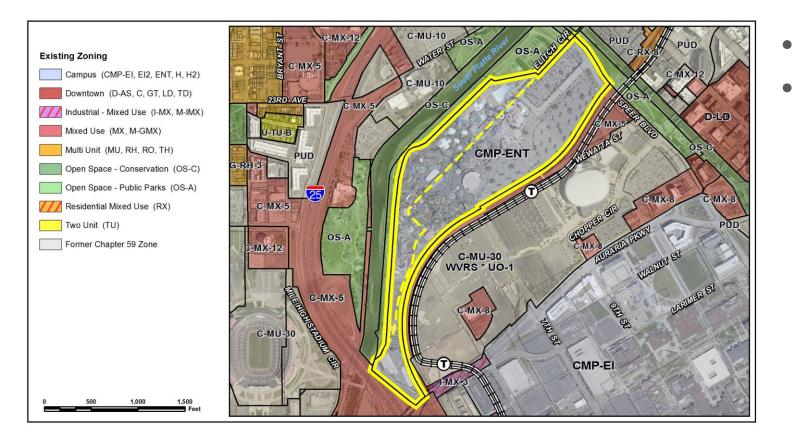
<u>D</u>owntown – <u>C</u>entral <u>P</u>latte <u>V</u>alley-Auraria – <u>R</u>iver

<u>D</u>owntown – <u>C</u>entral <u>P</u>latte <u>V</u>alley-Auraria – <u>C</u>enter

New Downtown context zone districts being established via DZC Text Amendment to implement Downtown Area Plan Amendment objectives.



Existing Context – Zoning



- Subject site: CMP-ENT
- Surrounding properties:
 - North OS-A/C, PUD,
 D-LD, C-RX-8
 - East C-MU-30 WVRS
 U0-1, C-MX-5/8
 - South C-MX-5
 - West OS-A/C, C-MU-10/30, C-MX-5/12



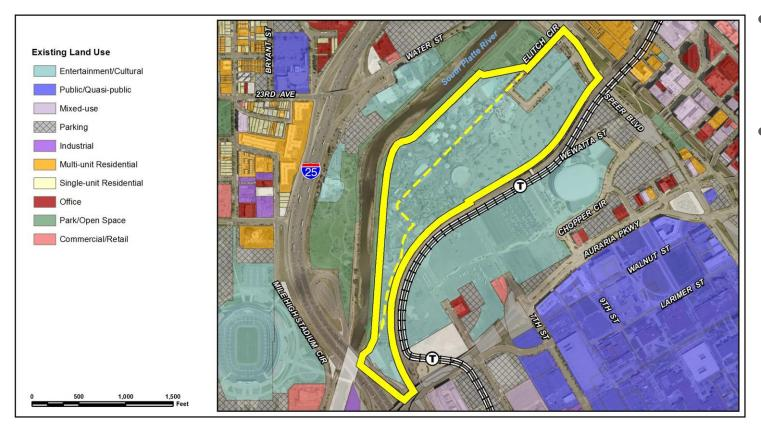
Existing Context – View Plane



- Old City Hall Mountain View Plane
- Maximum allowed height for the portion of
 the site within the View Plane is
 approximately 95 to 100 feet



Existing Context – Land Use

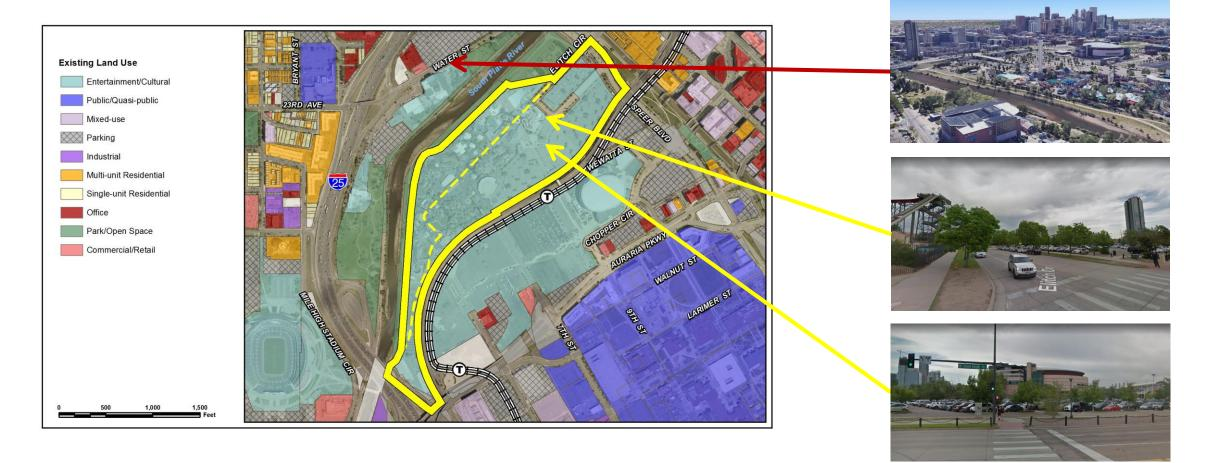


Subject site: Entertainment/ Cultural, Parking

- Surrounding properties:
 - North Mixed Use, Multi-Unit Residential
 - East Parking, Entertainment/Cultural, Public/Quasi-public
 - South Industrial, Mixed Use
 - West Park/Open Space,
 Entertainment/Cultural,
 Parking, Office




Existing Context – Building Form/Scale





Existing Context – Building Form/Scale





River Mile Development Agreement

Proposed as an alternative to a General Development Plan (GDP) process (Section 12.4.12) & Requires Council Approval Due to Vesting Component

Requires:

- Completion of an Infrastructure Master Plan to address streets, utilities, parks, etc.
- Implementation of a comprehensive Transportation Demand Management Program
- Identification and study of vehicular, pedestrian, bicycle, and transit connections necessary to support the proposed level of development
- Requirement for minimum of 12% net developable area as public park/open space, including a minimum number of specific park types, core and shell improvements for a recreation center, and parks maintenance facility
- Floodplain mitigation and river improvements process
- Environmental remediation plan for removal, reuse, and disposal of impacted material
- Vesting of specific zoning entitlements including height and FAR standards for a period of up to 20 years



River Mile Development Agreement

Affordable housing plan component addresses D-CPV zone district height incentive requirements:

- Requires 15% of housing to be provided as affordable units
- Dedication of units as affordable for min. of 40 years (City subsidized = 60 years)
- Dedication of specified percentages for AMI levels at 30%, 60%, and 80%
- Portion of units may be affordable up to 100% AMI if designated as For-Sale
- Minimum percentage to include 2 or more bedrooms
- Minimum percentage to be designated as For-Sale
- Mechanism for non-residential uses to contribute funding toward additional housing or community serving uses
- Compliance milestones to ensure housing is provided throughout project phases



Map Amendment Process

- Informational Notice: 9/10/2018
- Planning Board Notice/Property Posted: 10/1/2018
- Planning Board Public Hearing: 10/17/2018
 - **Recommended approval** by a vote of 9 in favor and 1 opposed
- Land Use, Transportation and Infrastructure Committee: 11/06/2018
- City Council Notice/Property Posted: 11/26/2018
- City Council Public Hearing: 12/17/2018
- Public comment 1 letter submitted in support



Denver Zoning Code Review Criteria

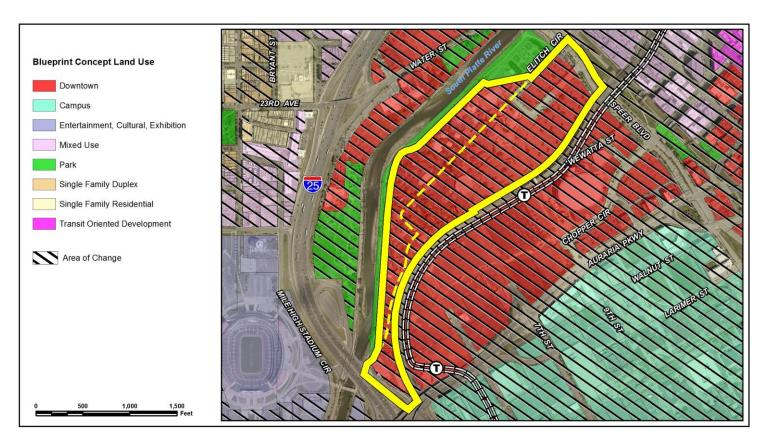
- 1. Consistency with Adopted Plans
 - Comprehensive Plan 2000
 - Blueprint Denver: A Land Use and Transportation Plan (2002)
 - Downtown Area Plan (2007)
 - Downtown Area Plan Amendment (2018)
- 2. Uniformity of District Regulations
- 3. Further Public Health, Safety and Welfare
- 4. Justifying Circumstances
- 5. Consistency with Neighborhood Context, Zone District Purpose and Intent



Comprehensive Plan 2000

- "Platte Valley is again becoming a dynamic example of both urban environmental protection and sustainable economic development."
- Land Use Strategy 3-B: Encourage quality infill development that is consistent with the character of the surrounding neighborhood; that offers opportunities for increased density and more amenities; and that broadens the variety of compatible uses. (p 60)
- Mobility Strategy 3-B: Promote transit-oriented development (TOD) as an urban design framework for urban centers and development areas. (p 77)
- Legacies Strategy 3-A: Identify areas in which increased density and new uses are desirable and can be accommodated. (p 99)





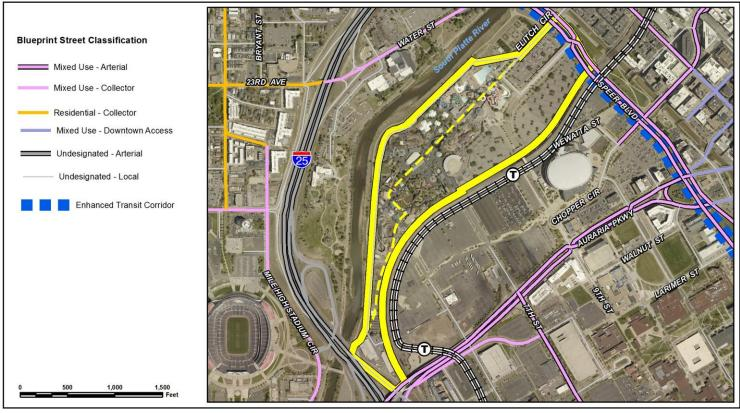
Blueprint Denver (2002)

- Land Use Concept:
 - Downtown
 - Highest intensity of uses, including government entities, employers, entertainment venues, educational facilities, restaurants, nightclubs, cultural facilities and hotels
 - Special design standards

15

Area of Change



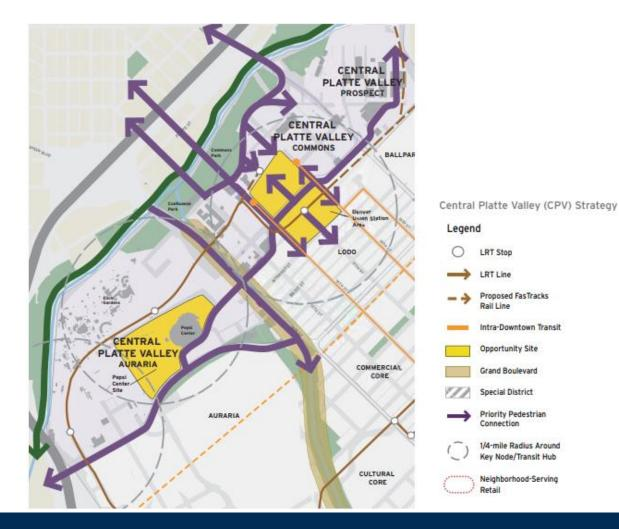


Blueprint Denver (2002)

- Future Street Classification:
 - Speer Boulevard, Auraria
 Parkway: Mixed Use Arterial
 - Emphasize a variety of travel choices
 - Designed to provide a high degree of mobility
 - Elitch Circle: Undesignated Local
 - Tailored to provide local access

Reminder: Evaluating whether the proposed zone district is consistent with the Future Street Classification, but not to assess the traffic impacts of a specific development proposal.





Downtown Area Plan (2007)

KEY RECOMMENDATIONS

Attract family-oriented development.

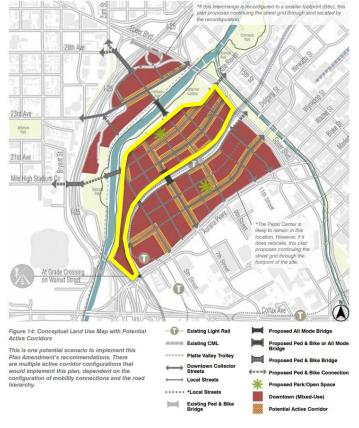
Provide additional amenities such as schools and daycare centers.

Improve pedestrian and bicycle access to open spaces along the South Platte River and Cherry Creek.

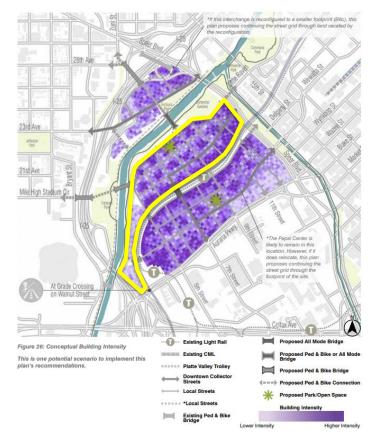
Create high quality multimodal connections between the light rail station and Denver Union Station on 16th, 17th, 18th and Wewatta streets. 17th Street Promenade will be the spine of the transit district and provide a high quality connection across the district.

CPV-Auraria – "Future opportunities to densify these areas are beginning to emerge as transit use increases and parking demand decreases."





Downtown Mixed Use Land Use Strategy



Matrix of Building Intensity Greater Near Center/CML

Downtown Area Plan Amendment (2018)

- *"calibrate allowed building height and intensity by context" with highest intensity near the light rail stations and along the CML and 7th Street, and the lowest intensity along the riverfront, Water Street, and near existing buildings (D4c, p 66)*
 - *"leverage increases in allowed building intensity to promote community benefits" (D4d, p 66)*
 - Promote high quality design through updated zoning and design standards and guidelines (D5a, p 68)



Denver Zoning Code Map Amendment Review Criteria

- 1. Consistency with Adopted Plans
 - CPD finds the rezoning is consistent with Comprehensive Plan 2000, Blueprint Denver, Downtown Area Plan, and Downtown Area Plan Amendment
- 2. Uniformity of District Regulations
 - Proposed rezoning will result in uniform application of D-CPV-R/C zone district building form, use and design regulations
- 3. Further Public Health, Safety and Welfare
 - Implements adopted plans and enables a walkable urban neighborhood in close proximity to existing and planned services and open space/recreation facilities

4. Justifying Circumstances

5. Consistency with Neighborhood Context, Zone District Purpose and Intent



Denver Zoning Code Map Amendment Review Criteria

- 1. Consistency with Adopted Plans
- 2. Uniformity of District Regulations
- 3. Further Public Health, Safety and Welfare
- 4. Justifying Circumstances
 - A City adopted plan since 2010: CPD finds this criterion is met through the adoption of the Downtown Area Plan Amendment in 2018, which provides specific plan guidance for this area that is consistent with this rezoning.
 - Changed or Changing Conditions: there has been significant development in the surrounding neighborhoods since 2010 including Union Station, Riverfront Park/Commons area, and lower Highland neighborhood.

5. Consistency with Neighborhood Context, Zone District Purpose and Intent



Denver Zoning Code Map Amendment Review Criteria

- 1. Consistency with Adopted Plans
- 2. Uniformity of District Regulations
- 3. Further Public Health, Safety and Welfare
- 4. Justifying Circumstances
- 5. Consistency with Neighborhood Context, Zone District Purpose and Intent
 - Downtown neighborhood context consists of a mix of multi-unit residential, commercial, office, civic, institutional, and entertainment uses in large buildings containing one or more uses.
 - Central Platte Valley-Auraria River districts are located within approximately 1 to 1.5 blocks of the South Platte River and encourage active uses with an emphasis on visual and physical permeability between taller, more slender buildings.
 - Central Platte Valley-Auraria Center districts are located within approximately 2 to 3 blocks of transit facilities, Consolidated Main Line, and Pepsi Center, and at the intersection of I-25/Speer. They are the most intense D-CPV zone district and represent the primary center of activity where employment, entertainment, and other higher intensity uses are located.



Staff Recommendation

CPD recommends that City Council approve map amendment application #2018I-00131 (CB 18-1225), based on finding all review criteria have been met.

- 1. Consistency with Adopted Plans
- 2. Uniformity of District Regulations
- 3. Further Public Health, Safety and Welfare
- 4. Justifying Circumstances
- 5. Consistency with Neighborhood Context, Zone District Purpose, and Intent

CPD recommends that City Council approve the related River Mile Development Agreement (CR 18-1287).

