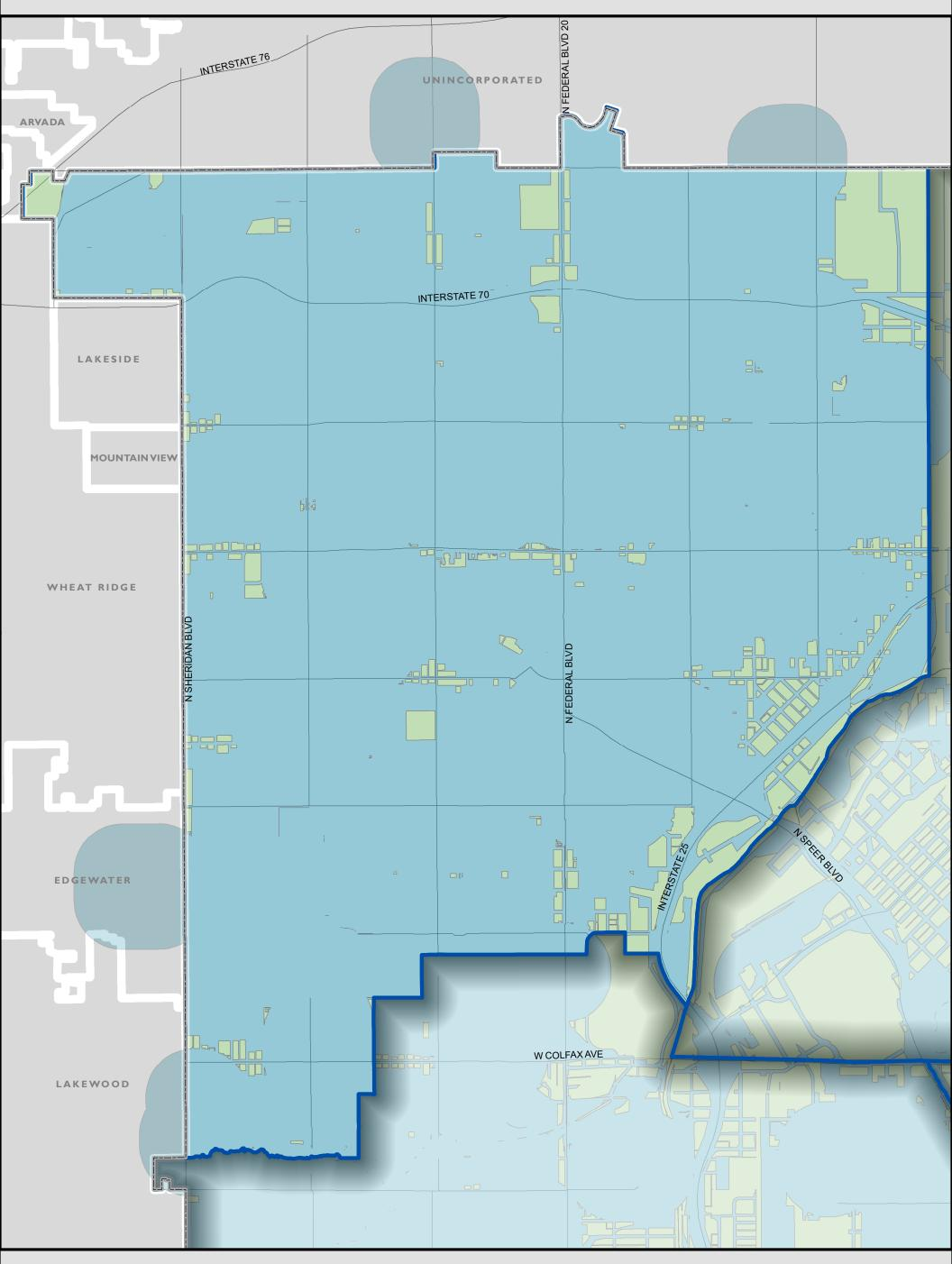
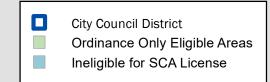
#### City Council District 1

## SCA Eligible Areas: I-300 Ordinance





I-300 OrdinanceMap Summary: Inelgible Area consists of:

-1000 ft buffer around schools

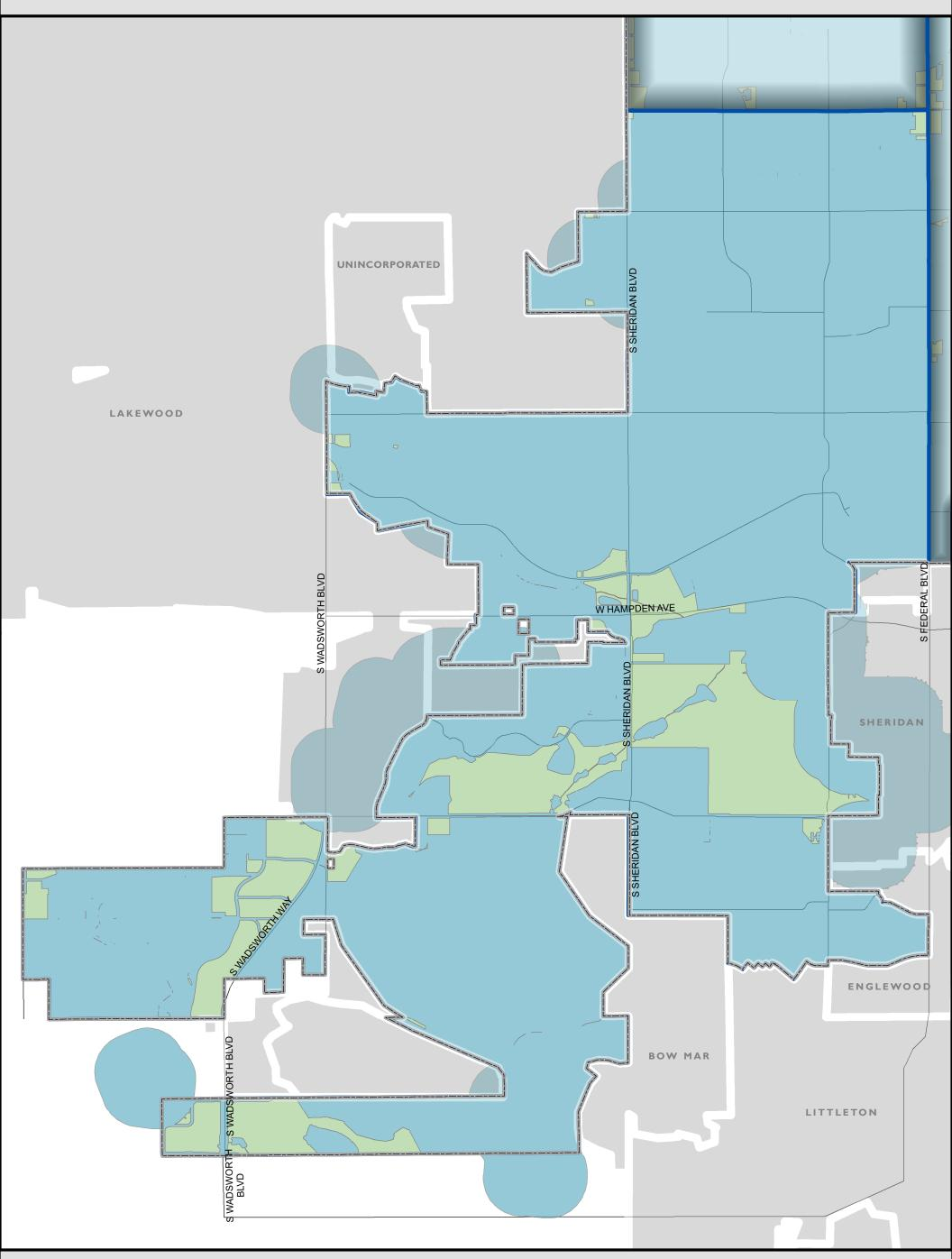
- Residential zoning;

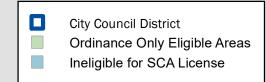
- Publicly Owned Property (City and County of Denver Parks and City Properties); - And Utilities (Xcel, Denver Water)



#### City Council District 2

## SCA Eligible Areas: I-300 Ordinance





I-300 OrdinanceMap Summary: Inelgible Area consists of:

-1000 ft buffer around schools

- Residential zoning;

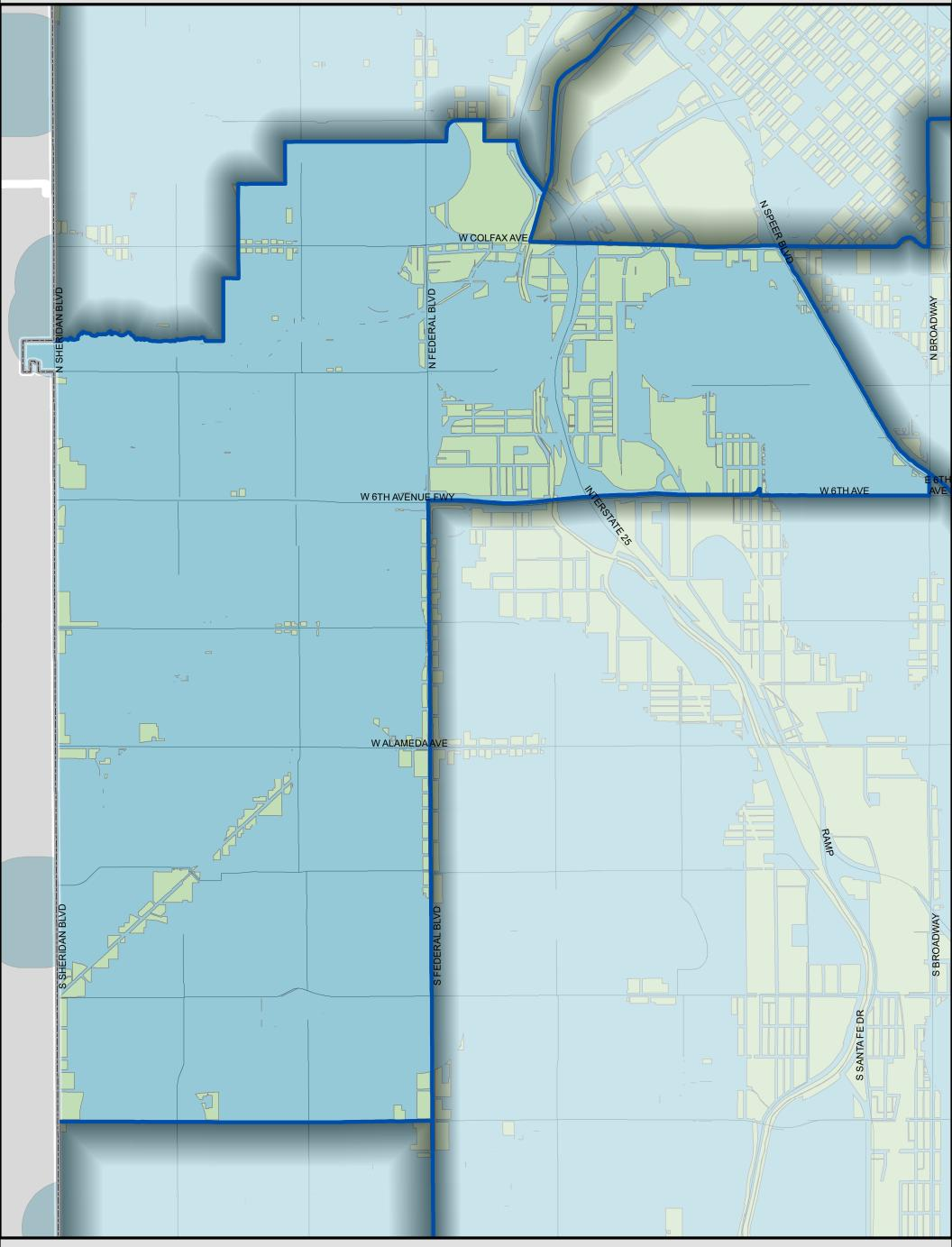
- Publicly Owned Property (City and County of Denver Parks and City Properties);

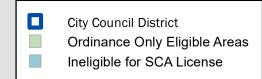
- And Utilities (Xcel, Denver Water)



**Denver City Council** Special Issues: MJ Committee City Council District 3

## SCA Eligible Areas: I-300 Ordinance





I-300 OrdinanceMap Summary: Inelgible Area consists of:

-1000 ft buffer around schools

- Residential zoning;

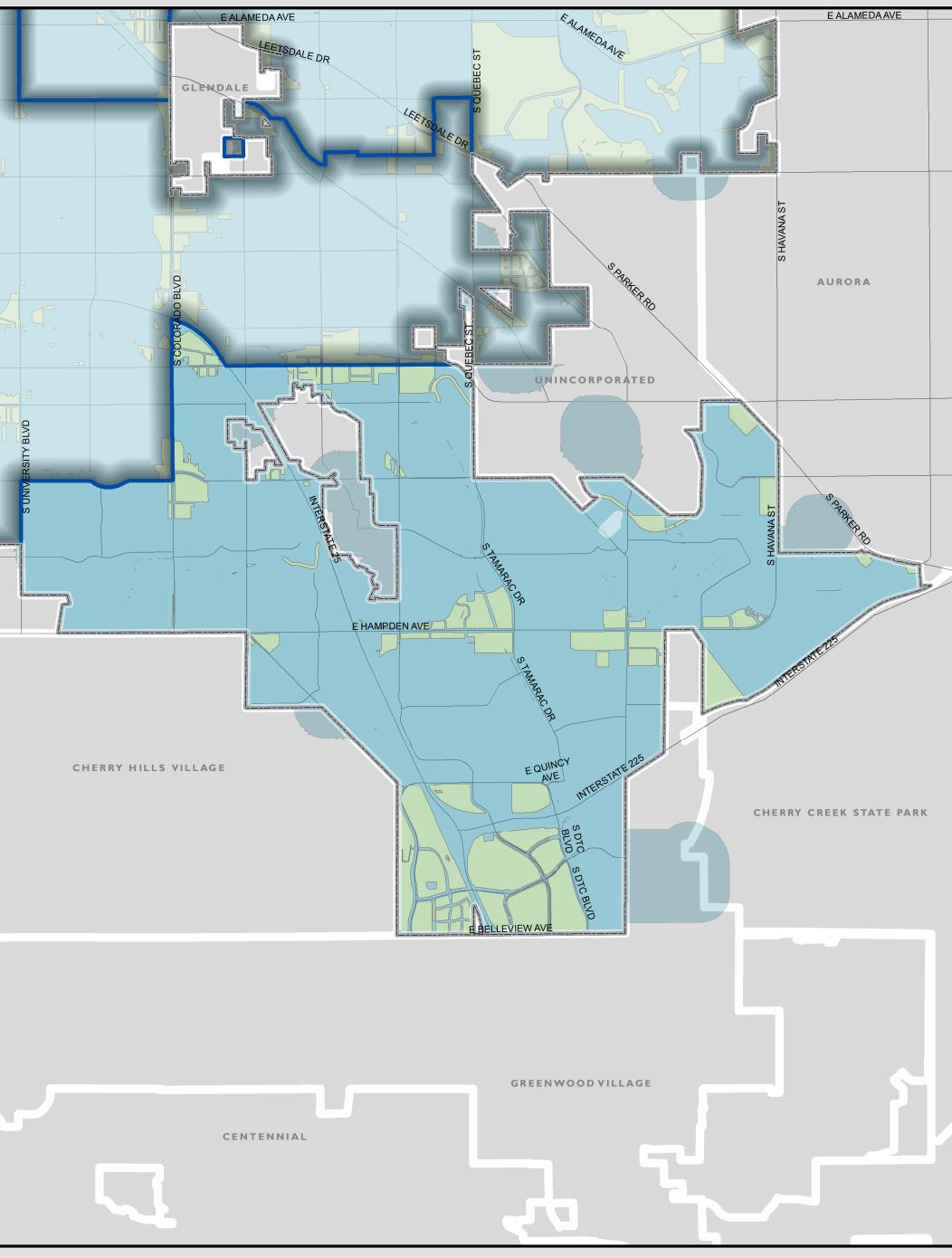
- Publicly Owned Property (City and County of Denver Parks and City Properties);

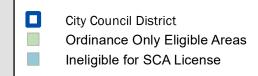
- And Utilities (Xcel, Denver Water)



### City Council District 4

## SCA Eligible Areas: I-300 Ordinance





I-300 OrdinanceMap Summary: Inelgible Area consists of: -1000 ft buffer around schools

-1000 ft buffer around se - Residential zoning;

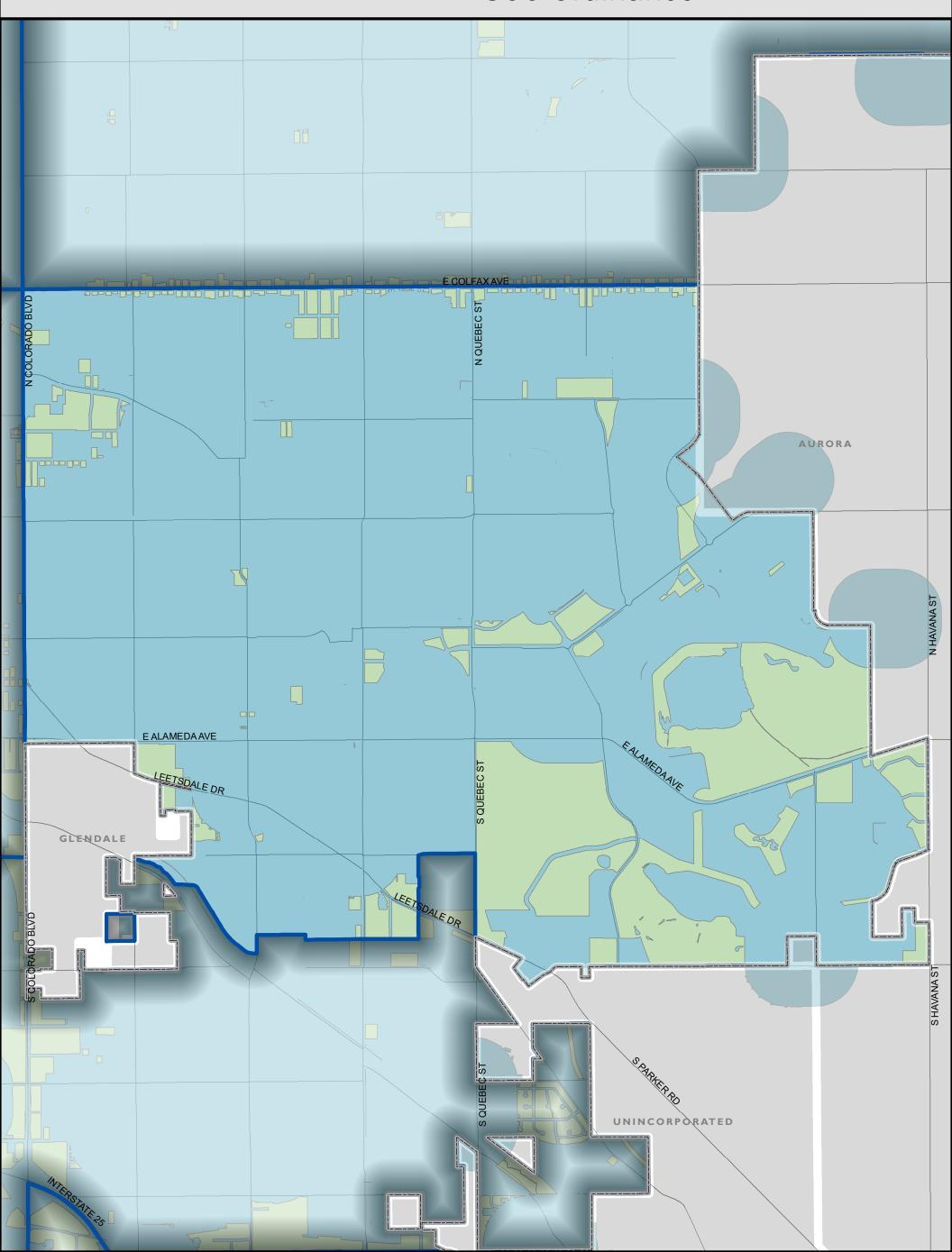
Publicly Owned Property (City and County of Denver Parks and City Properties);


- And Utilities (Xcel, Denver Water)



#### City Council District 5

## SCA Eligible Areas: I-300 Ordinance





I-300 OrdinanceMap Summary: Inelgible Area consists of:

-1000 ft buffer around schools

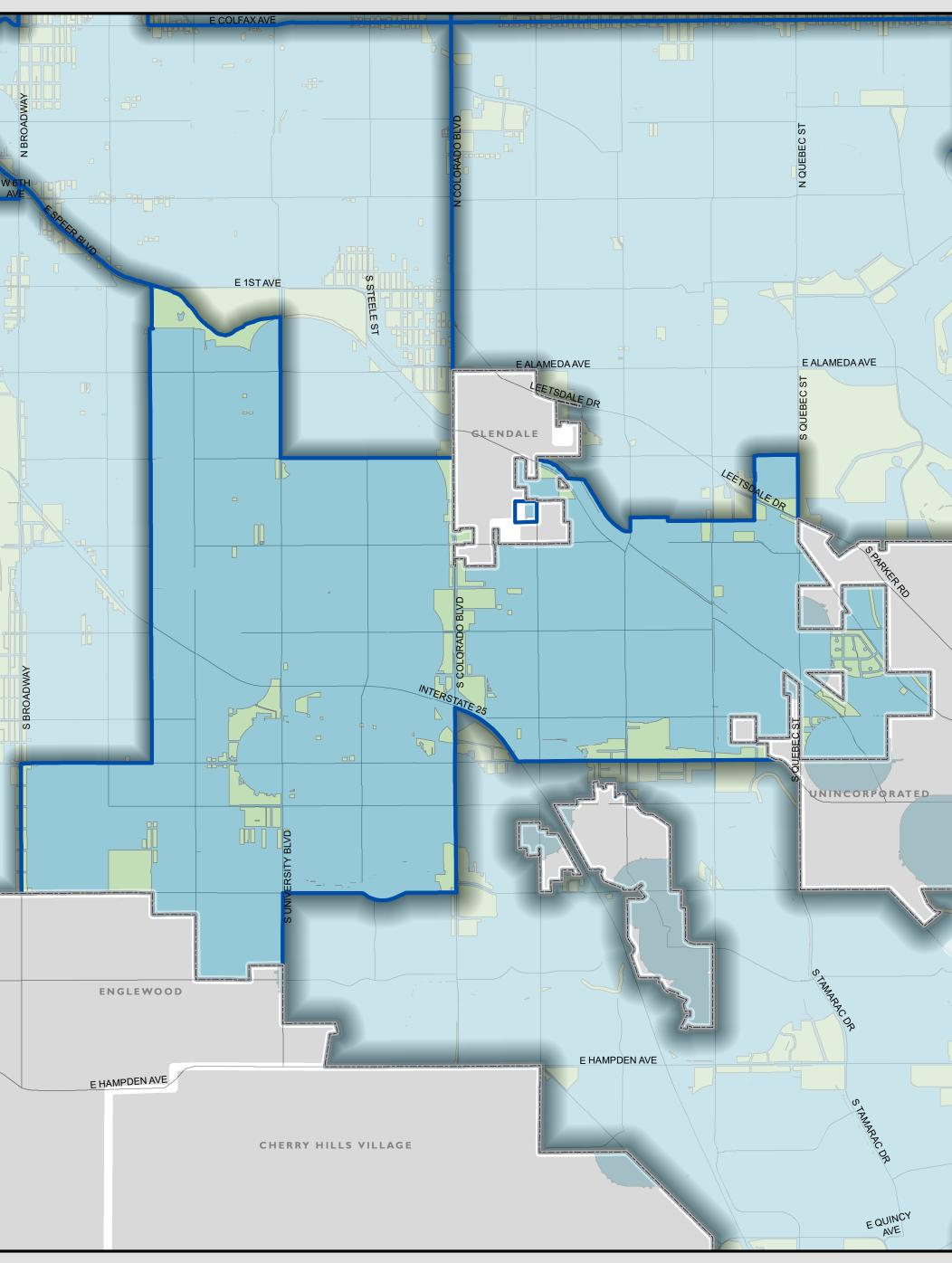
- Residential zoning; - Publicly Owned Property (City and County of Denver Parks and City

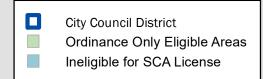
- And Utilities (Xcel, Denver Water)



#### City Council District 6

## SCA Eligible Areas: I-300 Ordinance





I-300 OrdinanceMap Summary: Inelgible Area consists of:

-1000 ft buffer around schools

- Residential zoning;

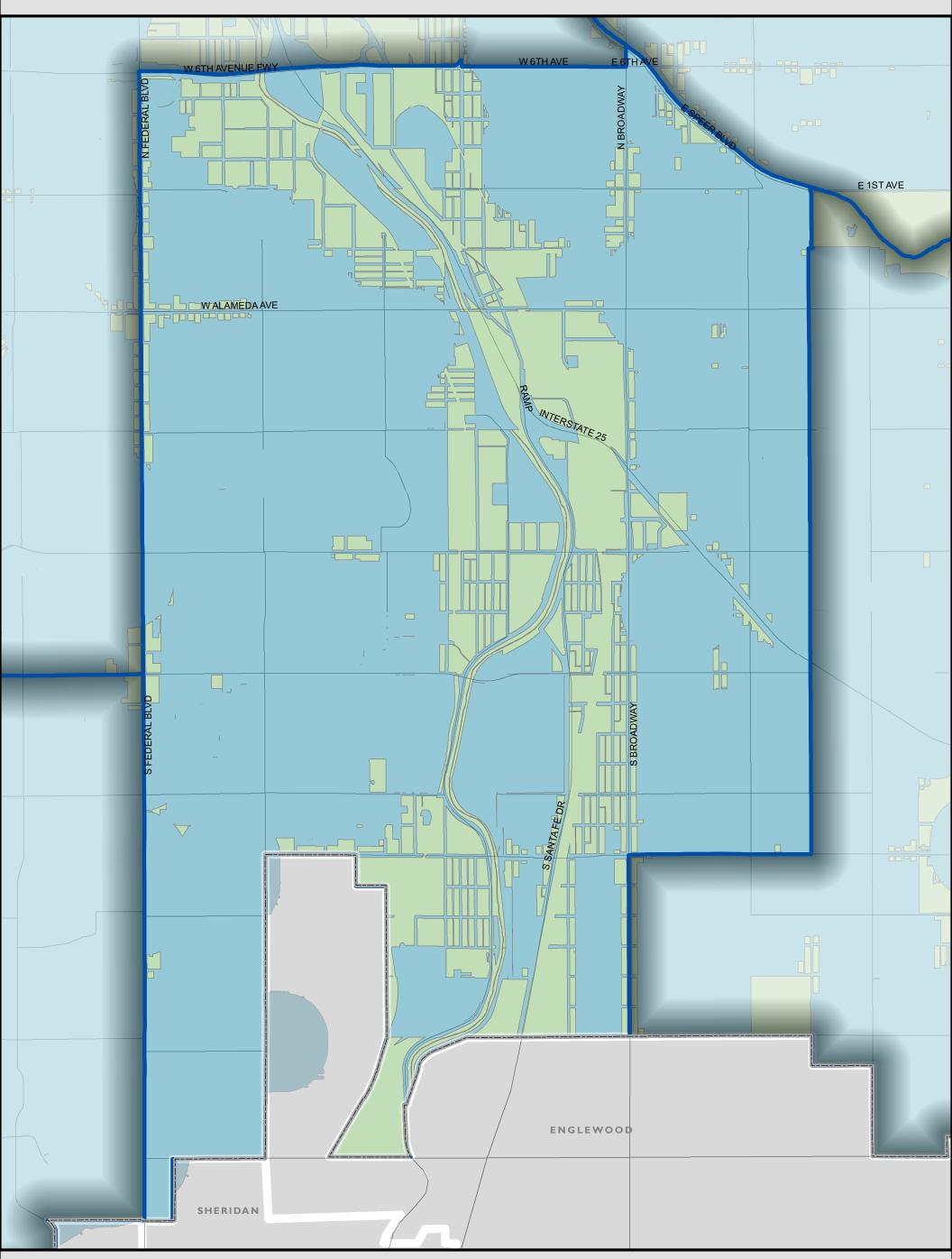
- Publicly Owned Property (City and County of Denver Parks and City Properties);

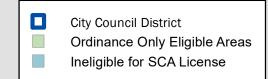
- And Utilities (Xcel, Denver Water)



#### City Council District 7

## SCA Eligible Areas: I-300 Ordinance





I-300 OrdinanceMap Summary: Inelgible Area consists of:

-1000 ft buffer around schools

- Residential zoning;

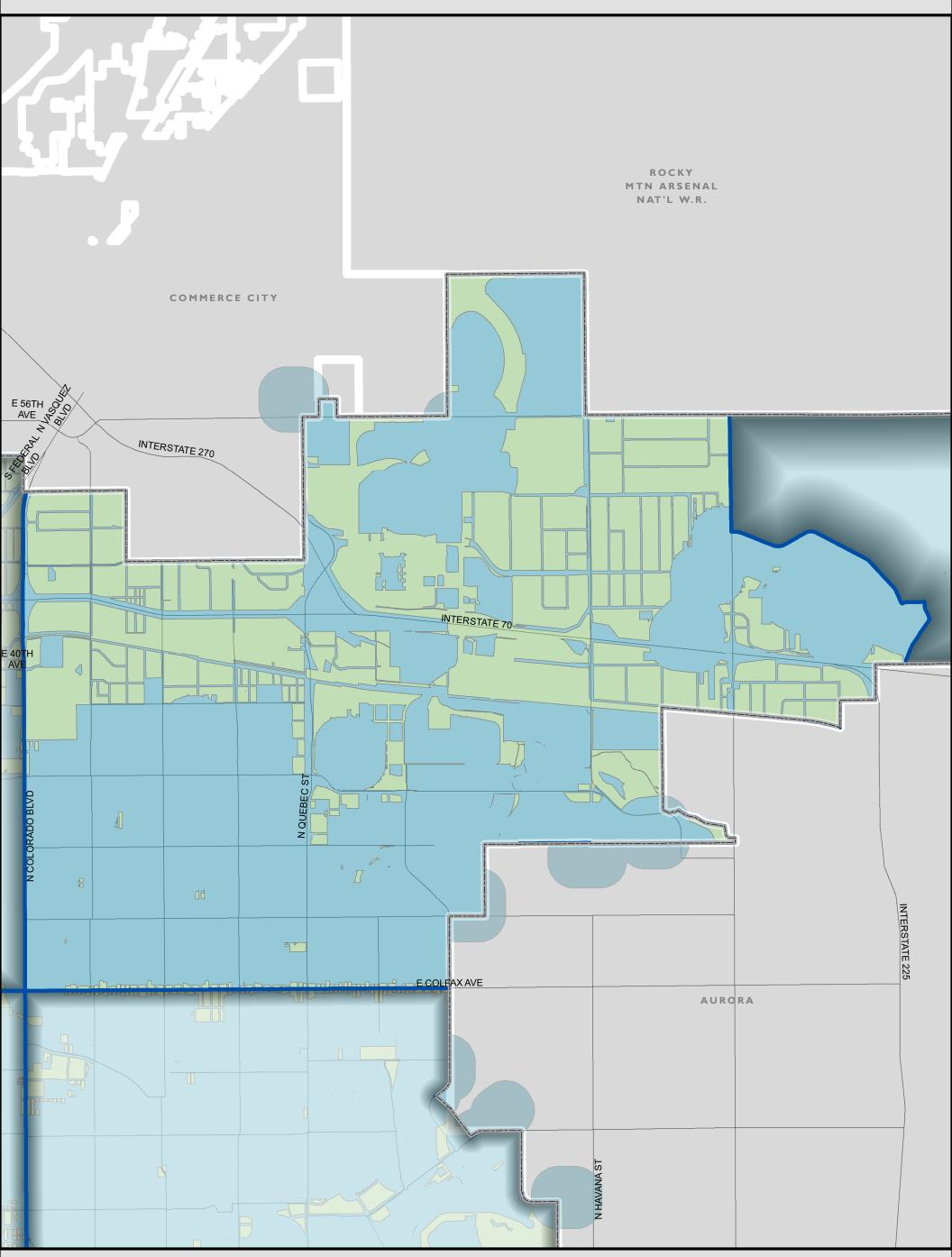
- Publicly Owned Property (City and County of Denver Parks and City Properties);

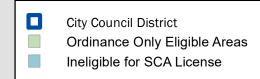
- And Utilities (Xcel, Denver Water)



Denver City Council
Special Issues: MJ Committee
City Council District 8

# SCA Eligible Areas: I-300 Ordinance





I-300 OrdinanceMap Summary: Inelgible Area consists of:

-1000 ft buffer around schools

- Residential zoning;

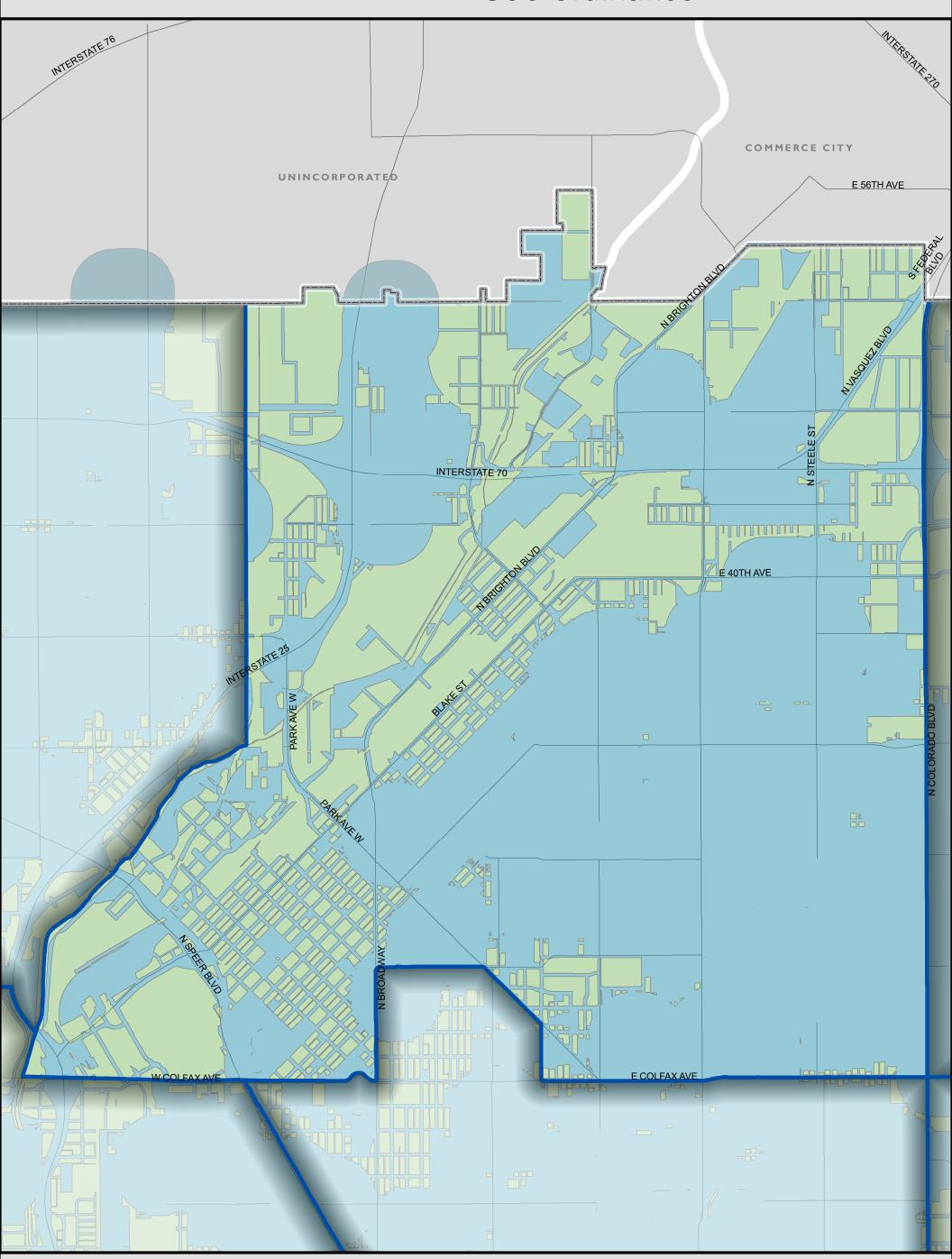
- Publicly Owned Property (City and County of Denver Parks and City Properties);

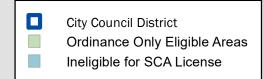
- And Utilities (Xcel, Denver Water)



**Denver City Council** Special Issues: MJ Committee City Council District 9

## SCA Eligible Areas: I-300 Ordinance





I-300 OrdinanceMap Summary: Inelgible Area consists of:

-1000 ft buffer around schools

- Residential zoning;

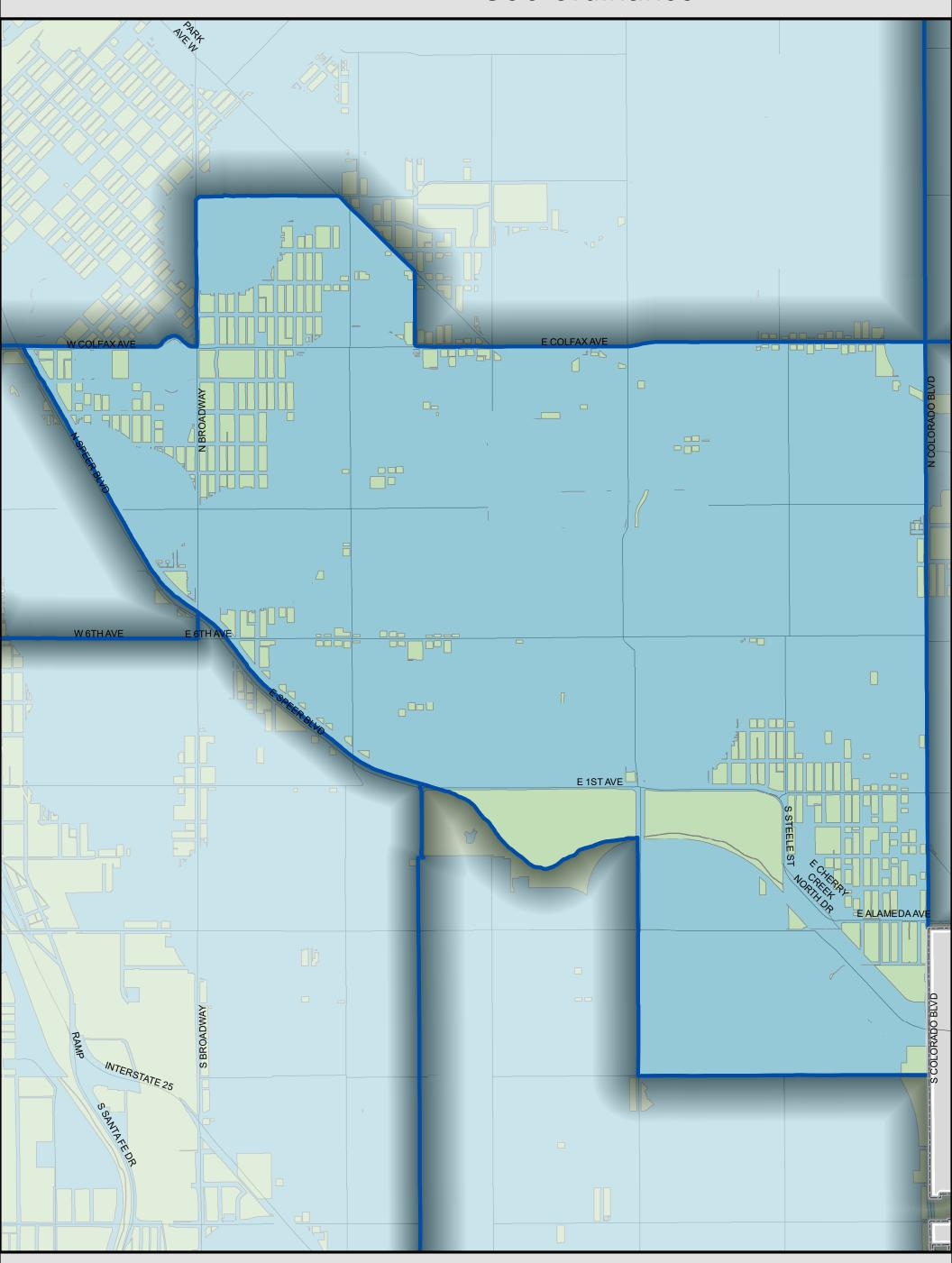
- Publicly Owned Property (City and County of Denver Parks and City Properties);

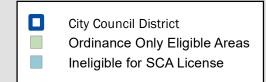
- And Utilities (Xcel, Denver Water)



#### City Council District 10

## SCA Eligible Areas: I-300 Ordinance





I-300 OrdinanceMap Summary: Inelgible Area consists of:

-1000 ft buffer around schools

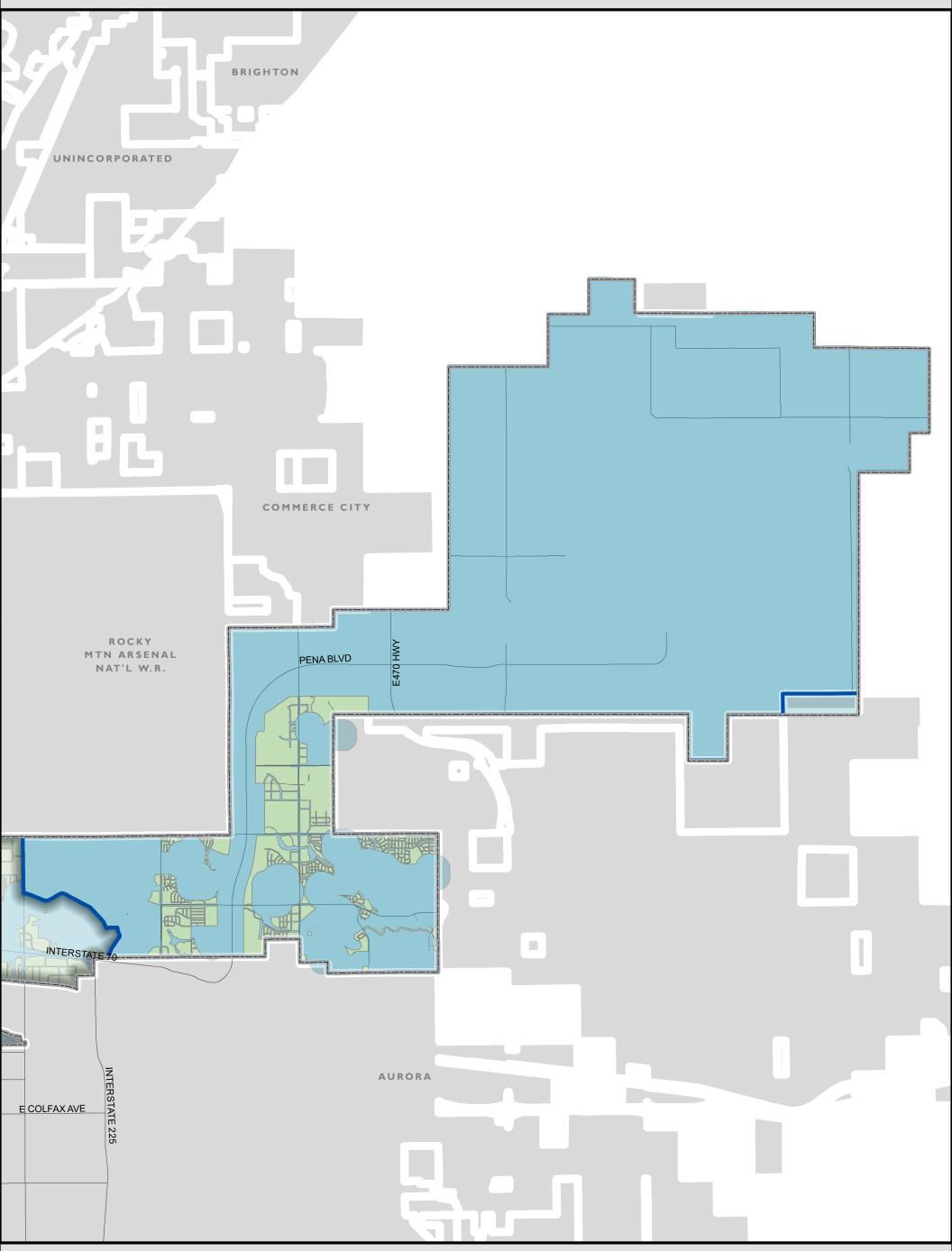
- Residential zoning;

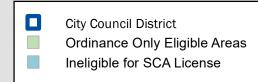
- Publicly Owned Property (City and County of Denver Parks and City - And Utilities (Xcel, Denver Water)



City Council District 11

## SCA Eligible Areas: I-300 Ordinance





I-300 OrdinanceMap Summary: Inelgible Area consists of:

-1000 ft buffer around schools

- Residential zoning;

- Publicly Owned Property (City and County of Denver Parks and City Properties);

- And Utilities (Xcel, Denver Water)

