

Department of Public Works

Engineering Regulatory & Analytics 201 W. Colfax Avenue, Dept. 507 Denver, CO 80202 720-865-3003 www.denvergov.org/pwpermits

REQUEST FOR VACATION ORDINANCE

TO: Caroline Martin, City Attorney's Office

FROM: Matt Bryner

Director, Public Works Right of Way Services

ROW #: 2018-VACA-0000015

DATE: April 22, 2019

SUBJECT: Request for an Ordinance to vacate two (2) portions of ROW on the north and south side

of the alley, respectively, bounded by W 28th Ave., N Decatur St., N Speer Blvd., and N

Clay St., without reservations.

It is requested that the above subject item be placed on the next available Mayor Council Agenda.

This office has investigated the request of Steve Ferris, dated November 20, 20108, on behalf of Shawn Bookout, David Berton, and Jeff Cohn for requesting the above requested vacation.

This matter has been inspected and has been coordinated with Asset Management; Colorado Department of Transportation [if State Highway]; Comcast; Commission for People with Disabilities; Community Planning & Development – Building Inspections, Planning and Zoning; City Councilperson; Fire Department; Metro Wastewater Reclamation District; Office of Emergency Management; Parks & Recreation; Public Works – DES - Construction Engineering, DES Engineering – Transportation & Wastewater, Survey, Public Works – Policy and Planning; Public Works – Street Maintenance; CenturyLink; Regional Transportation District; Denver Water Department; Xcel Energy, all of whom have indicated their agreement.

As a result of these investigations, hereby approved and the described area is hereby vacated and declared vacated; PROVIDED, HOWEVER, said vacation shall be subject to the following reservations:

As a result of these investigations, it has been determined that there is no objection to vacating the said area(s).

Therefore, you are requested to initiate Council action to vacate the following area:

INSERT PARCEL DESCRIPTION ROW 2018-VACA-0000015-001 HERE INSERT PARCEL DESCRIPTION ROW 2018-VACA-0000015-002 HERE

MB: VLW

cc: City Councilperson & Aides

City Council Staff – Zach Rothmier Department of Law – Bradley Beck Department of Law – Deanne Durfee Department of Law – Maureen McGuire Department of Law – Martin Plate

Public Works, Manager's Office – Alba Castro Public Works, Legislative Services – Jason Gallardo

Public Works, Solid Waste – Mike Lutz Public Works, Survey – Paul Rogalla

Public Works, Street Maintenance - Brian Roecker

ORDINANCE/RESOLUTION REQUEST

Please email requests to Jason Gallardo

at <u>Jason.Gallardo@denvergov.org</u> by **12:00pm on <u>Monday</u>**. Contact him with questions.

	Date of Request: April 22, 2019		
Please mark one: Bill Request or	Resolution Request		
1. Type of Request:			
☐ Contract/Grant Agreement ☐ Intergovernmental Agr	eement (IGA) Rezoning/Text Amendment		
□ Dedication/Vacation □ Appropriation/Supplem	ental DRMC Change		
Other:			
acceptance, contract execution, contract amendment, municipal	on the north and south side of the alley, respectively, bounded by W		
3. Requesting Agency: PW ROWS Engineering Regulatory			
4. Contact Person:	,		
Contact person with knowledge of proposed ordinance/resolution	Contact person to present item at Mayor-Council and Council		
Name: Brittany Pirtle	Name: Jason Gallardo		
Email: Brittany.pirtle@denvergov.org	Email: Jason.Gallardo@denvergov.org		
Request for an Ordinance to vacate two (2) portions of ROW 28th Ave., N Decatur St., N Speer Blvd., and N Clay St., wit 6. City Attorney assigned to this request (if applicable): Martin Plate	on the north and south side of the alley, respectively, bounded by W hout reservations.		
7. City Council District:			
Dist # 1 - Spinoza			
8. **For all contracts, fill out and submit accompanying Ke	y Contract Terms worksheet**		
To be completed by M	Mayor's Legislative Team:		
• •			
Resolution/Bill Number:	Date Entered:		

Key Contract Terms

Type of Contract: (e.g. Professional Services > \$500K; IGA/Grant Agreement, Sale or Lease of Real Property):				
Vendor/Cont	ractor Name:			
Contract con	trol number:			
Location:				
Is this a new	contract?	his an Amendment? Yes No	If yes, how many?	
Contract Ter	m/Duration (for amended contra	acts, include <u>existing</u> term dates and <u>an</u>	nended dates):	
Contract Am	ount (indicate existing amount, a	mended amount and new contract tota	al):	
	Current Contract Amount (A)	Additional Funds (B)	Total Contract Amount (A+B)	
	Current Contract Term	Added Time	New Ending Date	
Scope of work				
Was this contractor selected by competitive process? If not, why not?				
Has this cont	ractor provided these services to	the City before? Yes No		
Source of fun	ds:			
Is this contract subject to: \[\begin{array}{cccccccccccccccccccccccccccccccccccc				
WBE/MBE/DBE commitments (construction, design, Airport concession contracts):				
Who are the	subcontractors to this contract?			
	To be	e completed by Mayor's Legislative Tean	ı:	
Resolution/Bil	Bill Number: Date Entered:			

Right-of-Way Engineering Services Engineering, Regulatory & Analytics Office



VACATION EXECUTIVE SUMMARY

201 W Colfax Ave, Dept. 507 Denver, CO 80202 720-865-3003 www.denvergov.org

Project Title: 2018-VACA-0000015 28th Ave Lofts Alley Vacation at W. 28th Ave and Decatur St

Requestor's name: Steve Ferris

Description of Proposed Project: They are vacating 2 portions of the public Right of Way for the purpose of making a continuous alley from Clay St to Decatur St. In doing the vacations, they are also submitting dedications, so the full alley can become public Right of Way.

Explanation of why the public right-of-way must be utilized to accomplish the proposed project: See description above.

Width of area in feet: varies from 5' to 15'

Number of buildings abut said area: 3

The 20-day period for protests has expired, the vacating notice was posted on: March 19, 2019

Adjoining Neighbor and Registered Neighborhood Organization notification was sent on: March 19, 2019

Protests sustained by the manager of Public Works: Have been filed, and were resolved with the adjacent owners

Will land be dedicated to the City if the vacation goes through: Yes

Will an easement be placed over a vacated area, and if so explain: No

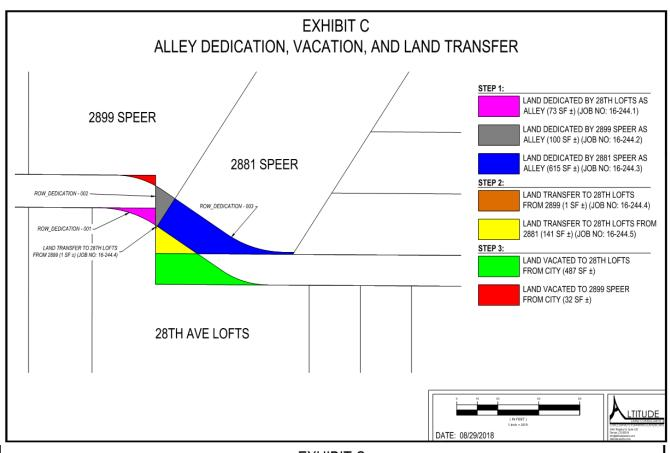
Will an easement relinquishment be submitted at a later date: No

Background: These alleys are 2 dead end alleys. The public currently drives over the public alley's and then over private property. This vacation and the dedication to come, will turn this alley into a continuous Public Right of Way alley for the public to use.

Public Notification: 1 protest was sustained with questions, but has been resolved with the protestor.

Location Map:





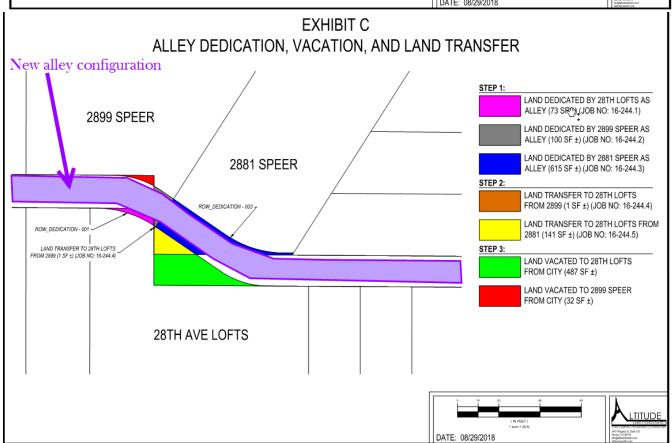


EXHIBIT A

LAND DESCRIPTION:

A PARCEL OF LAND LOCATED IN THE SOUTHEAST QUARTER OF SECTION 29, TOWNSHIP 3 SOUTH, RANGE 68 WEST OF THE 6TH PRINCIPAL MERIDIAN, BEING PART OF ALLEY RIGHT-OF-WAY, BLOCK 17, HAGER'S ADDITION TO HIGHLANDS, CITY AND COUNTY OF DENVER, STATE OF COLORADO, BEING MORE PARTICULARLY DESCRIBED AS FOLLOWS:

COMMENCING AT THE FOUND 3" ALUMINUM CAP (L.S. 23899) AT THE INTERSECTION OF WEST 28TH AVENUE AND CLAY STREET;

THENCE N43°04'45"W, A DISTANCE OF 213.03 FEET TO THE POINT OF BEGINNING;

THENCE N89°37'52"W, A DISTANCE OF 54.84 FEET;

THENCE N00°02'57"E, A DISTANCE OF 15.00 FEET;

THENCE S89°37'52"E, A DISTANCE OF 20.46 FEET;

THENCE S55°38'08"E, A DISTANCE OF 14.60 FEET;

THENCE ALONG THE ARC OF A TANGENTIAL CURVE TO THE LEFT, A DISTANCE OF 23.73 FEET, SAID ARC HAVING A CHORD BEARING OF S72°38'00"E, A CHORD LENGTH OF 23.39 FEET, A RADIUS OF 40.00 FEET, AND A CENTRAL ANGLE OF 33°59'45" TO A POINT OF TANGENCY; ALSO BEING THE POINT OF BEGINNING.

CONTAINING 487 SQUARE FEET MORE OR LESS.

BASIS OF BEARINGS IS BETWEEN THE FOUND 3" ALUMINUM CAP 4.5 FOOT OFFSET (L.S. 23899) AT THE INTERSECTION OF WEST 28TH AVENUE AND DECATUR STREET AND THE FOUND 3" ALUMINUM CAP (L.S. 23899) AT THE INTERSECTION OF WEST 28TH AVENUE AND CLAY STREET, HAVING AN ASSUMED BEARING OF N89°51'26"W.



PREPARED BY:
ALTITUDE LAND CONSULTANTS, INC
KARL W. FRANKLIN, PE-PLS-EXW
COLORADO PLS 37969

SHEET 1 OF 2

DATE: 01.03.2019 JOB NO: 16-244.6



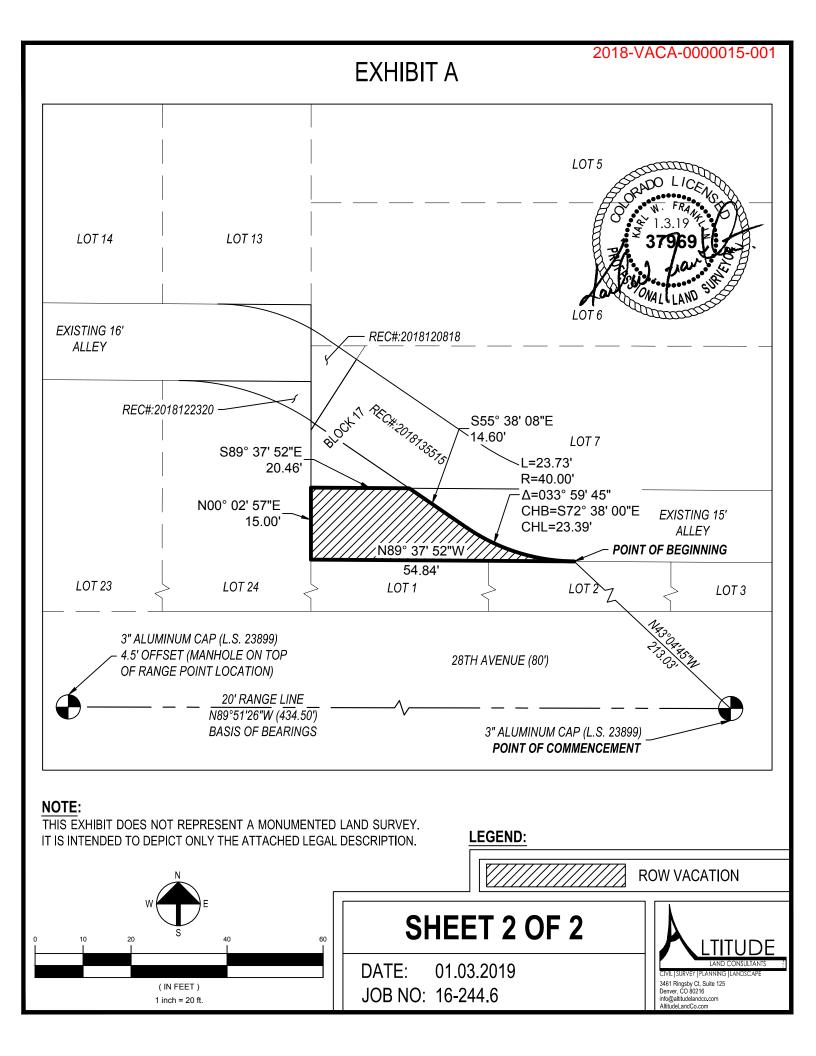


EXHIBIT A

LAND DESCRIPTION:

A PARCEL OF LAND LOCATED IN THE SOUTHEAST QUARTER OF SECTION 29, TOWNSHIP 3 SOUTH, RANGE 68 WEST OF THE 6TH PRINCIPAL MERIDIAN, BEING PART OF ALLEY RIGHT-OF-WAY, BLOCK 17, HAGER'S ADDITION TO HIGHLANDS, CITY AND COUNTY OF DENVER, STATE OF COLORADO, BEING MORE PARTICULARLY DESCRIBED AS FOLLOWS:

COMMENCING AT THE FOUND 3" ALUMINUM CAP (L.S. 23899) AT THE INTERSECTION OF WEST 28TH AVENUE AND CLAY STREET; THENCE N44°28'33"W, A DISTANCE OF 286.13 FEET TO THE POINT OF BEGINNING;

THENCE ALONG THE ARC OF A CURVE TO THE LEFT, A DISTANCE OF 20.32 FEET, SAID ARC HAVING A CHORD BEARING OF N75°01'40"W, A CHORD LENGTH OF 20.10 FEET, A RADIUS OF 40.00 FEET, AND A CENTRAL ANGLE OF 29°06'33" TO A POINT OF NON-TANGENCY; THENCE S89°34'56"E, A DISTANCE OF 19.43 FEET;

THENCE S00°02'57"W, A DISTANCE OF 5.05 FEET MORE OR LESS TO THE POINT OF BEGINNING.

CONTAINING 32 SQUARE FEET MORE OR LESS.

BASIS OF BEARINGS IS BETWEEN THE FOUND 3" ALUMINUM CAP 4.5 FOOT OFFSET (L.S. 23899) AT THE INTERSECTION OF WEST 28TH AVENUE AND DECATUR STREET AND THE FOUND 3" ALUMINUM CAP (L.S. 23899) AT THE INTERSECTION OF WEST 28TH AVENUE AND CLAY STREET, HAVING AN ASSUMED BEARING OF N89°51'26"W.



PREPARED BY:
ALTITUDE LAND CONSULTANTS, INC
KARL W. FRANKLIN, PE-PLS-EXW
COLORADO PLS 37969

SHEET 1 OF 2

DATE: 01.28.2019 JOB NO: 16-244.7



