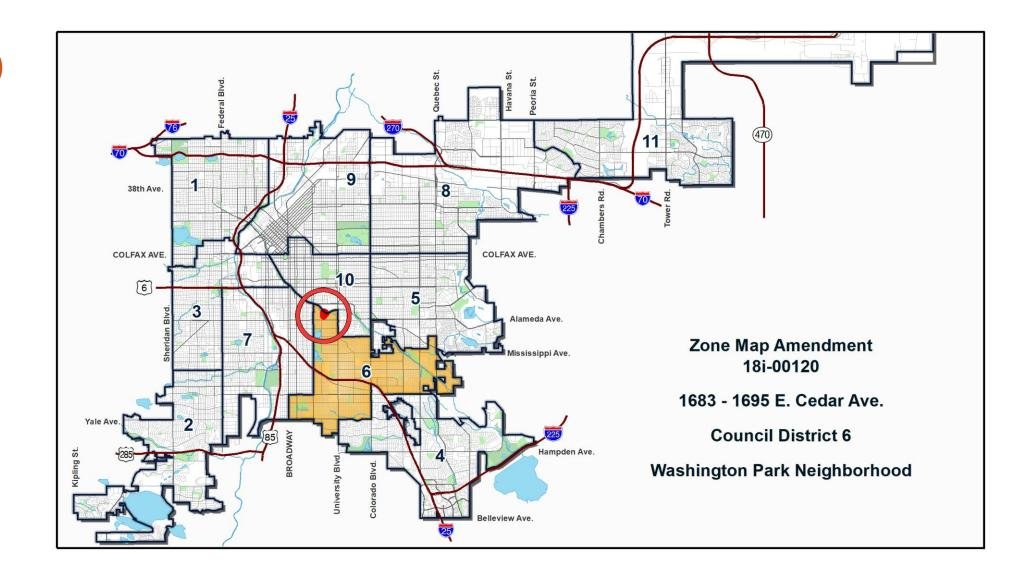
1683, 1685, 1687, 1691, 1693, 1695, & 1699 Cedar Ave.

#18I-00120: PUD-G 5 to PUD-G 22

Date: 6/10/2019

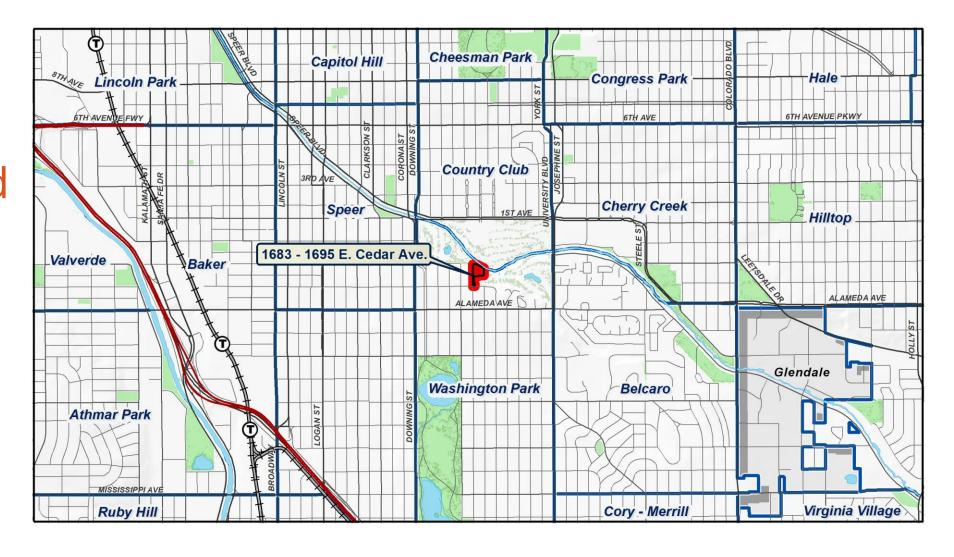


#### 1683-1699 Cedar Ave. PUD-G 5 to PUD-G 22



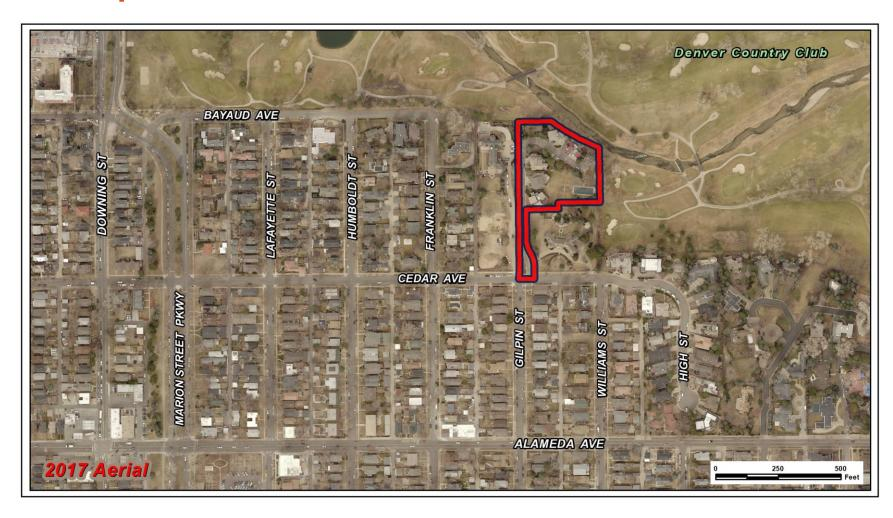


# Washington Park Neighborhood





#### Request: PUD-G 5 to PUD-G 22



#### Location

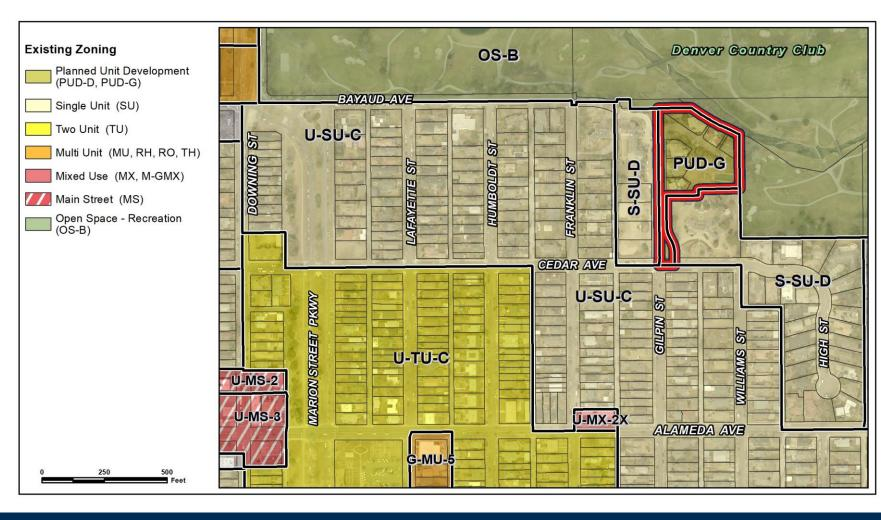
- Just south of Denver Country Club
- Access of off Cedar Ave.
- 2.45 acres
- Six single-unit houses

#### Proposal:

- Rezoning from PUD-G 5 to PUD-G 22
- Requesting rezoning to allow for expansion of the existing homes and further clarity and flexibility of the PUD

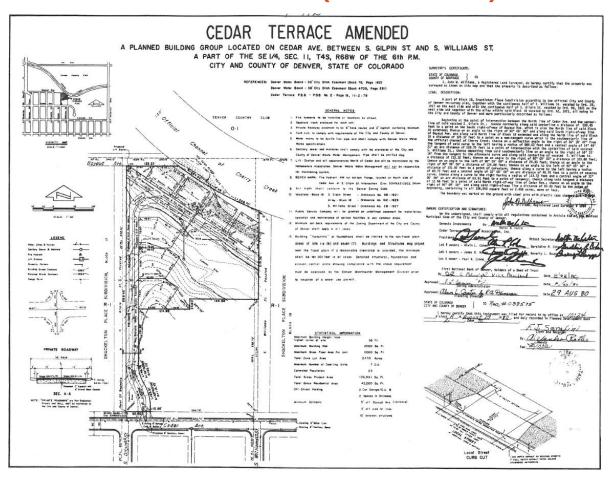


## **Existing Context: Zoning**



- Subject site:PUD-G 5
- Surrounding
   Properties: S-SU D; OS-B; U-SU-C

## PUD-G 5 (2013)



- Intended to replicate PBG unintentionally rezoned in 2010
- Allows up to 7 houses on 1 zone lot
- Based on S-SU-D
- Limits the combined "building pad" of primary and accessory structures to 2,000 SF
- Limits the floor area of structures to 6,000 SF



#### **Existing Context: Land Use**



- Subject Property:
   Residential
- North: Golf
   Course
- East: Golf Course/ Residential
- South: Residential
- West: Residential



## **Existing Context: Building Form/Scale**



#### PUD-G 22

Carries forward regulations of PUD-G 5 except:

- Removes building pad and floor area limits
- Clarifies front and rear setback designations
- Allows amendment by subarea
- Brings PUD up to current standards



#### Process

- Planning Board (April 17, 2019)
  - Unanimous recommendation of approval
  - No members of the public spoke
- Land Use, Transportation and Infrastructure Committee (April 30, 2019)
- City Council (June 10, 2019)
- Public comment
  - Letter from Washington Park East not objecting to rezoning



- 1. Consistency with Adopted Plans
- 2. Uniformity of District Regulations
- 3. Further Public Health, Safety and Welfare
- 4. Justifying Circumstances
- 5. Consistency with Neighborhood Context, Zone District Purpose and Intent



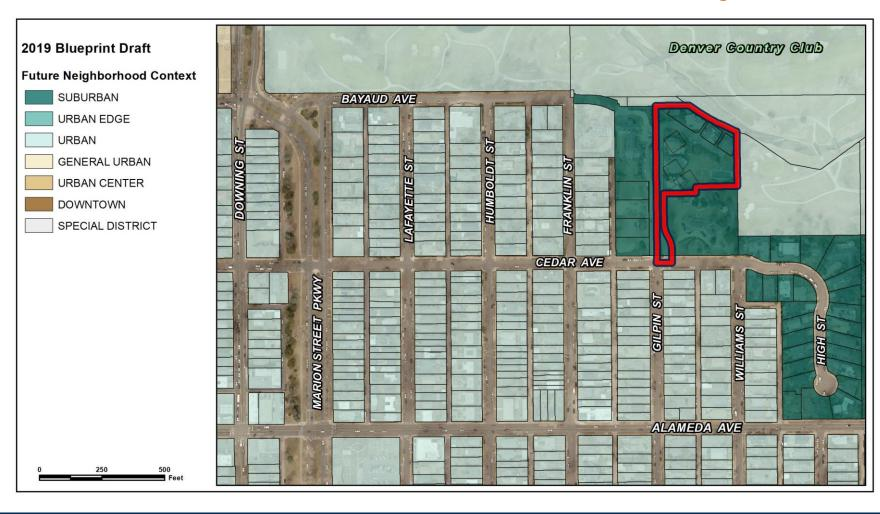
- 1. Consistency with Adopted Plans
  - Comprehensive Plan 2040
  - Blueprint Denver 2019
- 2. Uniformity of District Regulations
- 3. Further Public Health, Safety and Welfare
- 4. Justifying Circumstances
- 5. Consistency with Neighborhood Context, Zone District Purpose and Intent



#### Comprehensive Plan 2040

- Equitable, Affordable, and Inclusive Goal 2
- Strong and Authentic Neighborhoods Goal 2
- Strong and Authentic Neighborhoods Goal 3

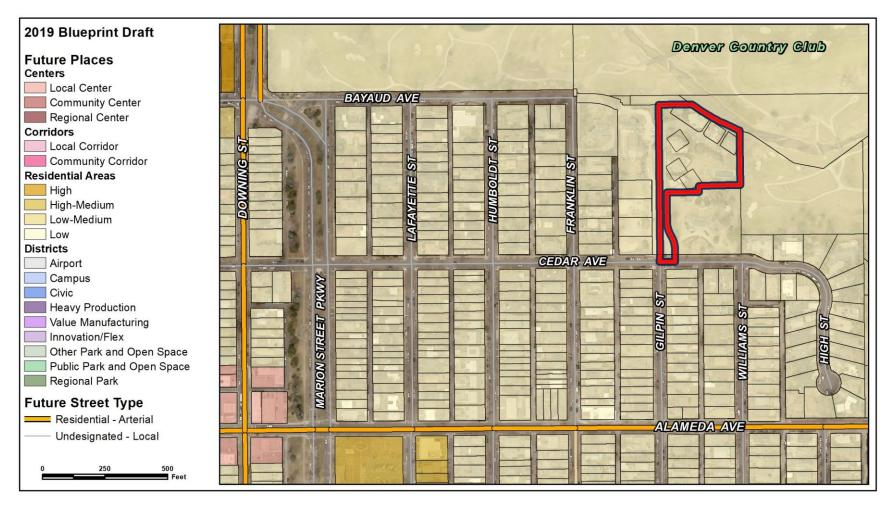




# Blueprint Denver (2019)

- Suburban Context
  - Intensity and scale
     of uses are
     dependent on the
     surrounding
     character

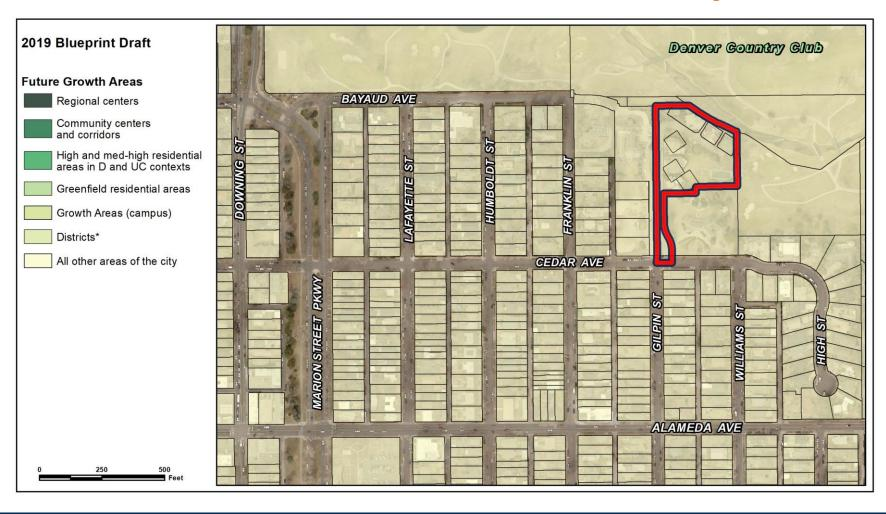




# Blueprint Denver (2019)

- Low Residential
  - Single-unit uses on larger lots
- Undesignated
   Local
  - Providing local access





# Blueprint Denver (2019)

- All other areas of the city
  - 20% of new housing
  - 10% of new jobs



- 1. Consistency with Adopted Plans
- 2. Uniformity of District Regulations
  - Request is consistent
- 3. Further Public Health, Safety and Welfare
  - Implements adopted plans, maintains character
- 4. Justifying Circumstances
  - Changed or Changing Conditions: Larger houses in the neighborhood, PUD needs to be flexible
- 5. Consistency with Neighborhood Context, Zone District Purpose and Intent
  - "Single-unit residential consists typically of the Suburban House building form"



- A. The PUD District is consistent with the intent and purpose of such districts stated in Article 9, Division 9.6 (Planned Unit Development) of the Zoning Code;
  - Will bring the PUD closer to conformance with current zoning regulations
  - Would require several variances or waivers under standard zoning
  - Provides for more efficient use of land
  - Development pattern compatible in character and design



- B. The PUD District and the PUD District Plan comply with all applicable standards and criteria stated in Division 9.6;
- C. The development proposed on the subject property is not feasible under any other zone districts, and would require an unreasonable number of variances or waivers and conditions;
- D. The PUD District and the PUD District Plan establish permitted uses that are compatible with existing land uses adjacent to the subject property; and
- E. The PUD District and the PUD District Plan establish permitted building forms that are compatible with adjacent existing building forms, or which are made compatible through appropriate transitions at the boundaries of the PUD District Plan



#### **CPD** Recommendation

- CPD recommends approval, based on finding all review criteria have been met
- 1. Consistency with Adopted Plans
- 2. Uniformity of District Regulations
- 3. Further Public Health, Safety and Welfare
- 4. Justifying Circumstances
- 5. Consistency with Neighborhood Context, Zone District Purpose and Intent

