



Office of the Executive Director 201 W Colfax Avenue Denver, CO 80202 P: 720-865-8723

# REQUEST FOR RESOLUTION TO DEDICATE PUBLIC RIGHT-OF-WAY

**TO:** Caroline Martin, City Attorney's Office

**FROM:** Matt Bryner., Director Engineer-Architect

Right-of-Way Services

**DATE:** August 22, 2019

**ROW** #: 2019-Dedication-0000104 **SCHEDULE** #: Adjacent to 0236300003000

**TITLE:** This request is to dedicate City owned land as N. Detroit St.

Located near the intersection of E. Colfax Ave. and N. Detroit St.

SUMMARY: Request for a Resolution for laying out, opening and establishing certain real property as part of the

system of thoroughfares of the municipality; i.e. as N. Detroit St.

It is requested that the above subject item be placed on the Mayor-Council Agenda for the next available date.

Therefore, you are requested to initiate Council action to dedicate a parcel of existing City owned land for public right-of-way purposes as Public Street. The land is described as follows:

### INSERT PARCEL DESCRIPTION ROW (2019-Dedication-0000104-001 & 002) HERE.

A map of the area to be dedicated is attached.

MB/BLV

c: Dept. of Real Estate, Katherine Rinehart

City Councilperson Candi CdeBaca

City Council Staff, Zach Rothmier

Environmental Services, David Erickson

Public Works, Manager's Office, Alba Castro

Public Works, Manager's Office Jason Gallardo

Public Works, Right-of-way Engineering Services, Matt Bryner

Department of Law, Maureen McGuire

Department of Law, Martin Plate

Department of Law, Deanne Durfee

Department of Law, Caroline Martin

Department of Law, Stan Lechman

Public Works Survey,

Public Works Survey, Paul Rogalla

PW Ordinance

Project file folder 2019-Dedication-0000104

# ORDINANCE/RESOLUTION REQUEST

Please email requests to Jason Gallardo

at jason.gallardo@DenverGov.org by 12:00 pm on Monday.

\*All fields must be completed.\*
Incomplete request forms will be returned to sender which may cause a delay in processing.

				Date of Request:	August 22, 2019
Please mark one:	☐ Bill Request	or	<b>⊠</b> Resolution R	Request	
1. Has your agency	submitted this request in	the last 1	2 months?		
☐ Yes	⊠ No				
If yes, please	explain:				
	cates the type of request: <b>gr</b>			of company or contractor and coution, contract amendment, mu	
	to dedicate City owned land he intersection of E. Colfan				
3. Requesting Agen Agency Division:	cy: Public Works-Right-o Survey	f-Way Ser	vices		
<ul><li>Name: Barb</li><li>Phone: 720-</li></ul>			l ordinance/resolution	n.)	
will be available f Name: Jason Phone: 720-	or first and second reading n Gallardo	g, if necess		n who will present the item at M	ayor-Council and who
6. General descript	ion/background of propo	sed ordina	ance including contr	ract scope of work if applicabl	le:
	Resolution for laying out, coality; i.e. as N. Detroit St.	opening ar	nd establishing certain	n real property as part of the sys	stem of thoroughfares
	<b>t following fields:</b> (Incomp ! – please do not leave blan		may result in a delay	in processing. If a field is not	applicable, please
a. Contrac	t Control Number: N/A				
b. Contract		E C-16	A 1 E 17th A		
c. Location d. Affected		E. Collax . #9 Candi		) <b>.</b>	
e. Benefits:		. II y Cullul	СасБаса		
	t Amount (indicate amen	ded amou	nt and new contract	t total):	
7. Is there any cont explain.	roversy surrounding this	ordinance	e? (Groups or individ	duals who may have concerns a	bout it?) Please
None.					
	То be	completed	d by Mayor's Legisla	tive Team:	
SIRE Tracking Number		-		Date Entered:	





**Project Title: 2019-Dedication-0000104** 

Description of Proposed Project: Dedicate a parcel of public right of way as N. Detroit St.

Explanation of why the public right-of-way must be utilized to accomplish the proposed project: The City and County of Denver was deeded this land to dedicate as Public Right of Way

Has a Temp MEP been issued, and if so, what work is underway: N/A

What is the known duration of an MEP: N/A

Will land be dedicated to the City if the vacation goes through :N/A

Will an easement be placed over a vacated area, and if so explain: N/A

Will an easement relinquishment be submitted at a later date: N/A

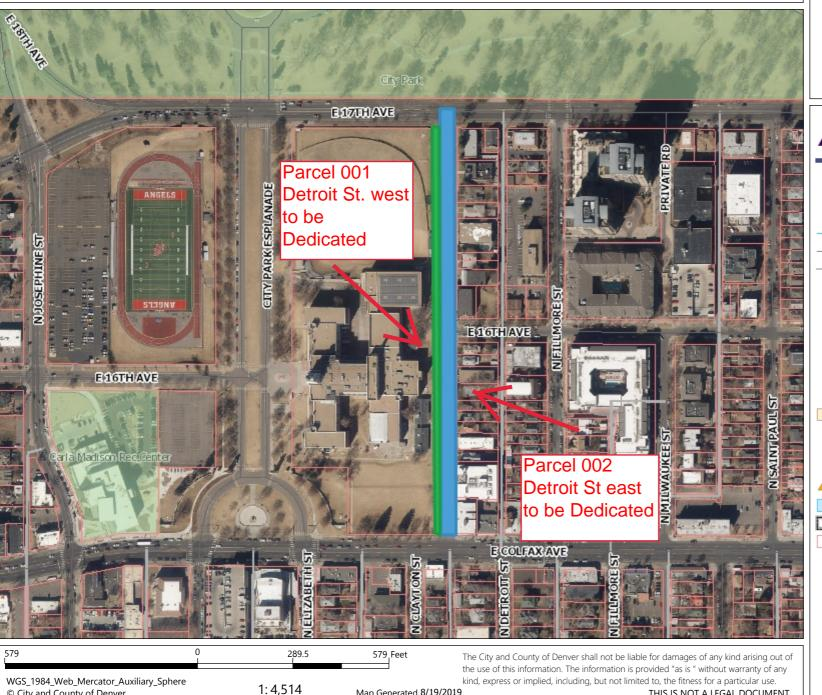
Additional information: This land was deeded to the City and County of Denver for the purpose to dedicate it as Public Right-of-Way.



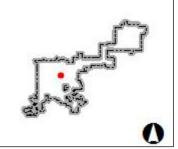


© City and County of Denver

# City and County of Denver



Map Generated 8/19/2019



## Legend

- Well Restrictions
- **Barrier Restrictions** 
  - Area Restrictions
  - Liner
  - - Sheet Pile Wall Area
- Streams
- Streets
- Alleys

#### Railroads

- Main
- Yard

- Interchange track
- Other
- Bridges

**Rail Transit Stations** 

- Existing
- Planned
- Park-N-Ride Locations
- Lakes
- County Boundary
- Parcels

THIS IS NOT A LEGAL DOCUMENT.

#### **Parks**

All Other Parks; Linear

Mountain Parks

#### LAND DESCRIPTIONS

A PARCEL OF LAND LOCATED IN THE SOUTHWEST QUARTER OF THE SOUTHWEST QUARTER OF SECTION 36, TOWNSHIP 3 SOUTH, RANGE 68 WEST OF THE 6<sup>TH</sup> PRINCIPAL MERIDIAN IN THE CITY AND COUNTY OF DENVER, COLORADO, ACQUIRED BY QUIT CLAIM DEED RECORDED MARCH 26, 1902 AT BOOK 1381, PAGE 571 IN THE CLERK AND RECORDER'S OFFICE OF COUNTY OF ARAPAHOE, STATE OF COLORADO, MORE PARTICULARLY DESCRIBED AS FOLLOWS:

BEGINNING AT A POINT ON THE NORTH LINE OF COLFAX AVENUE, WHERE THE EAST LINE OF THE SOUTHWEST ¼ OF THE SOUTHWEST ¼ OF SECTION 36 TOWNSHIP 3 SOUTH OF RANGE 68 WEST INTERSECTS THE SAME AND RUNNING THENCE NORTH ON SAID EAST LINE 1271.57 FEET TO THE NORTH LINE OF THE SOUTHWEST ¼ OF THE SOUTHWEST ¼ OF SAID SECTION;

THENCE WEST ON SAID NORTH LINE 29.43 FEET MORE OR LESS TO A POINT DISTANT 60 FEET WEST OF THE PRODUCED EAST LINE OF DETROIT STREET;

THENCE SOUTH PARALLEL WITH THE EAST LINE OF DETROIT STREET 1271.57 FEET MORE OR LESS TO THE NORTH LINE OF COLFAX AVENUE AND THENCE EAST ON THE NORTH LINE OF SAID AVENUE 29.787 FEET MORE OR LESS TO THE PLACE OF BEGINNING.

AND

### PW Legal Description No. 2019-Dedication-0000104-002

A PARCEL OF LAND LOCATED IN THE SOUTHWEST QUARTER OF THE SOUTHWEST QUARTER OF SECTION 36, TOWNSHIP 3 SOUTH, RANGE 68 WEST OF THE 6<sup>TH</sup> PRINCIPAL MERIDIAN IN THE CITY AND COUNTY OF DENVER, COLORADO, ACQUIRED BY DEED RECORDED FEBRUARY 1, 1923 AT BOOK 3507, PAGE 112 IN THE CLERK AND RECORDER'S OFFICE OF SAID CITY AND COUNTY OF DENVER, STATE OF COLORADO, MORE PARTICULARLY DESCRIBED AS FOLLOWS:

COMMENCING AT THE POINT OF INTERSECTION OF THE NORTH LINE OF COLFAX AVENUE WITH THE WEST LINE OF DETROIT STREET, BEING SIXTY (60) FEET WESTERLY OF THE SOUTHWEST CORNER OF BLOCK NUMBERED THIRTEEN (13) IN COLFAX AVENUE PARK SUBDIVISION; THENCE WEST ALONG SAID NORTH LINE OF COLFAX AVENUE TWELVE (12) FEET,

THENCE NORTH PARALLEL WITH THE EAST LINE OF DETROIT STREET TWELVE HUNDRED NINETEEN (1219) FEET MORE OR LESS TO THE SOUTH LINE OF SEVENTEENTH AVENUE;

THENCE EAST ALONG THE SOUTH LINE OF SEVENTEENTH AVENUE TWELVE (12) FEET TO A POINT SIXTY (60) FEET WEST OF THE NORTHWEST CORNER OF BLOCK NUMBERED TWELVE (12) IN COLFAX AVENUE PARK SUBDIVISION;

THENCE SOUTH TO THE PLACE OF BEGINNING.

576706

DEED

SCHOOL DIST. NO. ONE CITY & COUNTY OF DENVER

CITY & COUNTY OF DENVER

Filed for record at 9.45 A. M. Feb. 1, 1923

Charles Moewes Clerk and Recorder

THIS DEED, made this 23rd. day of October, A.D. 1922. between SCHOOL DISTRICT NO. ONE, IN THE CITY AND COUNTY OF DENVER AND STATE OF COLORADO, of the first part, and the CITY AND COUNTY OF DENVER of the second to a part.

WITNESSETH, that the said party of the first part, for and in consideration of the vacation as a public street that part of Sixteenth Avenue lying between the west line of Detroit Street and the east line of the City Park Esplanade in the City sand County of

Denver, has granted, bargained, sold and conveyed and by these presents does grant; bargain, sell, convey and confirm to the said party of the second part, its successors and assigns forever, all the following described lot or parcel of land situated in the City and County of Denver and in the State of Colorado, to-wit:

That part of the southwest quarter of the southwest quarter of section thirty-six (36) in township three (3) south, of Range Sixty-eight (68) west of the Sixth P.M. bounded and described as follows, to-wit: Commencing at the point of intersection of the north line of Colfax Avenue with the west line of Detroit Street, being sixty (60) feet westerly of the southwest corner of Block numbered thirteen (13) in Colfax Avenue Park Subdivision, thence west along said north line of Colfax Avenue twelve (12) feet, thence north parallel with the east line of Detroit Street twelve hundred mineteen (1219) feet more or less to the south line of Seventeenth Avenue, thence east along the south line of Seventeenth Avenue twelve (12) feet to a point sixty (60) feet west of the northwest corner of Block numbered twelve (12) in Colfax Avenue Park Subdivision, thence south to the place of beginning.


TOGETHER with all and singular the hereditaments and appurtenances thereunto belonging, or in anywise appertaining and all the estate, right, title, interest, claim and demand whatsoever of the said party of the first part, either in law or equity, of, in and to the above bargained premises with the hereditaments and appurtenances.

TO HAVE AND TO HOLD the said premises above bargained and described with the appurtenances to the said party of the second part, its successors and assigns forever.

IN WITHESS WHEREOF, said party of the first part has caused its corporate name to be hereto subscribed by its President and its corporate seal to be hereto affixed, attested by its Secretary, the day and year first above written.

Attest:

W. A. E. Stutt, Secretary



SCHOOL DISTPICT NO. ONE IN THE CITY AND COUNTY OF DENVER AND STATE OF COLORADO.

By L.F. Hallett,

President

STATE OF COLORADO

CITY AND COUNTY OF DENVER

SS.

I, Salome M. Lieser, a Notary Public in and for the City and County -

and W. A. E. STUTT, who are personally known to me to be the same persons whose names are subscribed to the foregoing deed as president and Secretary, respectively, of School District No. One in the City and County of Denver and State of Colorado and who are known to me to be such officers, appeared before me this day in person and acknowledged that the said L. F. Hallett, President of said School District and the said W. A. E. Stutt as Secretary thereof, and that they respectively subscribed their names thereto as president and Secretary and signed, sealed and delivered said instrument of writing as their free and voluntary act and deed and as the free and voluntary act and deed of the said School District No. One in the City and County of Denver and State of Colorado for the uses and purposes therein set forth.

Given under my hand and notarialseal this 23rd. day of October, A.D. 1922.

PUBLIC COUNTY OF DEMPER

My commission expires December 4, 1924.

Form approved
J. N. Marsh, Atty. for
City & County of Denver
By T. H. Gibson, 1st. Asst.
H. M. Munroe

Salome M. Lieser,

Notary Public .

576788

EXECUTORS' DEED

WILLIAM W. GARWOOD, et al Exrs. &c.

to

MARY A. MORGAN

Filed for record at 11.40 A.M. Feb. 1, 1923

Charles Moewes
Clerk and Recorder

THIS DEED, made this 9th day of October, A.D. 1922, by and between William W. Garwood, John H. Porter and Edward S. Irish, of the City and County of Denver, State of Colorado, as executors of the last will and testament of Charles M. Stebbins, deceased, parties of the first part, and Mary A. Morgan, of the City and County of Denver, State of Colorado, party of the second part:

WITNESSETH: That whereas, on the 16th day of June, 1904, the said Charles M. Stebbins, a resident of

the City and County of Denver, in the State of Colorado, departed this life leaving a last will and testament in which, among other things, said testator devised and bequeathed all his real and personal property wherever situate to William R. Stebbins, William W. Garwood and John H. Porter, the executors named and appointed in the said will, IN TRUST, for the purposes therein set forth, and also in said will expressly authorized and empowered the said William R. Stebbins, William W. Garwood and John H. Porter, and their successors to sell, convey and dispose of all the said property in such manner as to them would seem best to carry out the provisions of the said will; for more particular information as to the provisions of the said will, the power therein contained, reference is hereby made to the record thereof in Book 1691, page 381, of the records of the County Clerk and Recorder of the said city and County of Denver, and,

WHEREAS, On the 10th day of October, A.D. 1905, the said last will and testament was admitted to probate and record by the County Court of the City and County of Denver, having jurisdiction in the premises, and on the same day letters testamentary were issued by the said court to the said parties of the first part as

e (12)

A.D. 1922.

the first

the second : ...

part, for

blic

etween

nty of

grant;

succes-

situated

tion

of

rteen

Colfax

Street

een**th** 

et to

of the

t Street.

line of

Y AND

w or appur-

interest.

s forever.

with the

reto

צידית די

County

frust his hers and lying and being in g in the Northwest ixty eight (68) Thest eginning at a froint East Six Hundred one (1). Thence from (7388) feet to a stone. 1) feet to a stone. stone. Thence North et on the North line nce South 89045". place of beginning. bung intended to and Theriff to andrea Together with an arly described in ight of way over a g at the S. W. corner nning along said extenances thereunto rsions, remainder right, title, interest. either in law or taments and appur

and described, with and assigns forever his heirs, executors ith the said party realing and deveyed as of good, arv, in fee simple, ain, sell and convey free and clear from and incumbrances es in the quiet and nd assigns, against ole or any part thereever Defend hereinto set his Printed }

d for said County

in the State aforesaid, do hereby certify Joseph Manro hersonally known to me as the fierson whose name is subscribed to the annexed Deed, appeared before me this day in herson and acknowledged that he signed, sealed and delivered the said instrument of writing as his free and voluntary act for the uses and furefioses therein set forth.

Shuther certify that my commission expires afril 2"1902

Given under my hand and Notarial Seal. this 26" day of March a. D. 1902

[Notarial]

Seal

Notary Public

Denit Colaim Deed

State of Colorado

year of our Rord one thousand nine hundred and two between the

State of Colorado, by James B. Orman Governor of said State.

City of Denver

Giled for record at

massioners of said State. frarty of the first frart, and the City

310 P. M. Mich 26 1902 of Denver, a municipal corporation in the Country of anapaloe

Julius aichele

and State of Colorado, frarty of the second frart has made.

Whereas, The said farty of the second frart has made.

having the control of the land held by the State of Colorado, for a Deed to a certain strip of land hereinafter described, to be used and maintained by the said party

of the second hart as a public highway: and Whereas. The said Board of Land Commissioners has granted such

lands for such furthose;

and Whereas. The said James 13. Orman. Governor, and the said John
Joyce, Register as aforesaid, are authorized, in such case, whom the granting of said John James for, such furthose, to execute and deliver on the hart of the State of Colorado.

lands for such furthose to execute and deliver on the hart of the State of Colorado. frarty of the first fart, firsher deed, conveying such lands, when so granted;

Now Therefore, These resents Witnesseth, That the said harty of the first hart, for and in consideration of the premises aforesaid, and the further consideration of one dollar to the said frarty of the first hart in hand haid by the said party of the second part, the receipt whereof is hereby acknowledged, has granted, released and conveyed, and by these presents does grant remise release and convey unto the said party of the second part and its successors the following described hieres and tracts of land, so long as the same may be used as a furbic highway intrate in the bounty of mafrahoe and State of Colorado, to wit:

Beginning for the same at a point on the north line of Colfax avenue. where the east line of the S. H. "14 of the S. H"4 of Section 36 Township 3 south of Range 68 west intersects the same and running thence north on said east line 1271.57 feel to the north line of the S. H. "14 of said section; thence west on said north line 29.43 feet more or less to a point distant 60 feel west of the produced east line of Detroit street; thence south parallel with the east line of Detroit street 1271.57 feel more or less to the north line of Colfax avenue and thence east on the north line of said avenue 29.787 feet more or less to the place of beginning. Containing 55/100 of an acre more or less.

Said above described fremises to be used by the said party of the second part

did r is the

> virtu and Doll acki nuto

Sub

ing

of 18. aver tenth nun five ( alon more

and

eleve

and hrop said hart of, in

app

gethe

adm

hart Kate and did execu

gran

has.