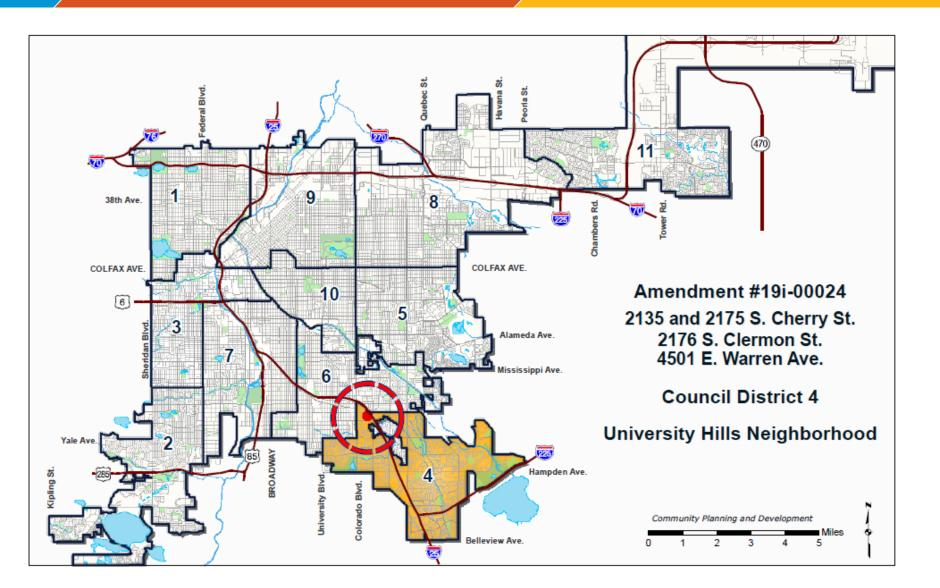
2135 & 2175 S. Cherry St., 2176 S. Clermont St., and 4501 Warren Ave. #19I-00024: G-MU-3 & PUD 277 to C-MX-5

Date: 10/8/2019



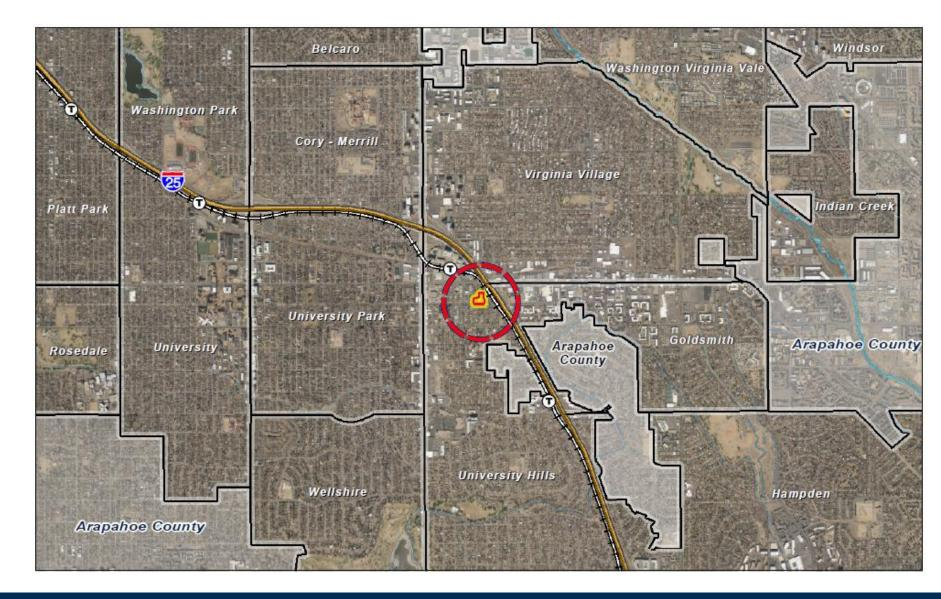
CONNECT WITH US 311 | POCKETGOV | DENVERGOV.ORG | DENVER 8 TV

2135 & 2175 S. Cherry St., 2176 S. Clermont St., and 4501 Warren Ave. G-MU-3 & PUD 277 to C-MX-5





University Hills Neighborhood





Request: C-MX-5 to C-MX-8



Location

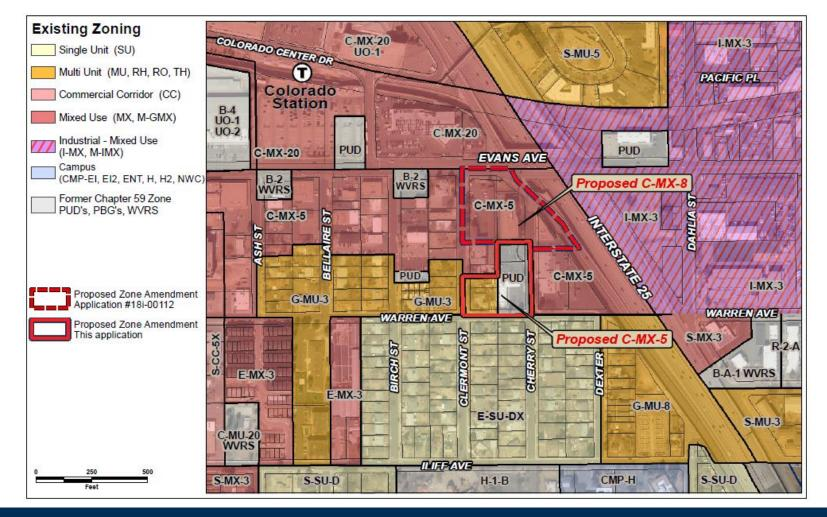
- Southwest corner of I-25 and Evans Ave.
- Just south of Colorado Station
- 1.28 acres
- Two houses and an office building

Proposal:

- Rezoning from G-MU-3 & PUD 277 to C-MX-5
- Requesting rezoning to redevelop the site



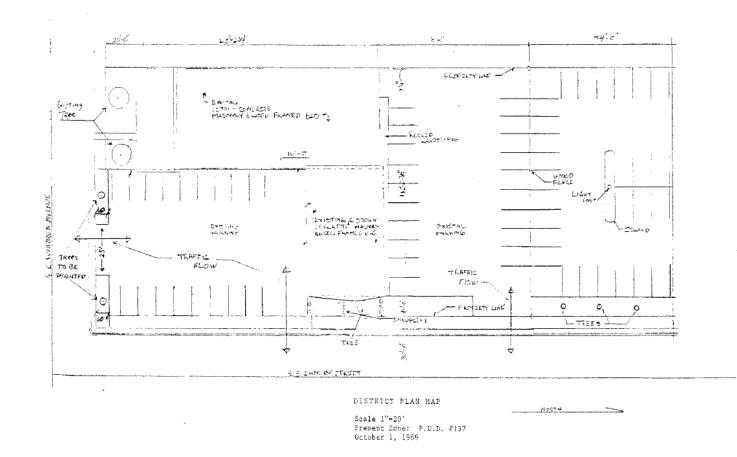
Existing Context: Zoning



- Subject site:
 G-MU-3 &
 PUD 277
- Surrounding Properties: C-MX-5, G-MU-3, E-SU-Dx



Existing Context: PUD 277



- Allows office, repair, rental, and storage of machines and computers
- Allows existing 2-story office building

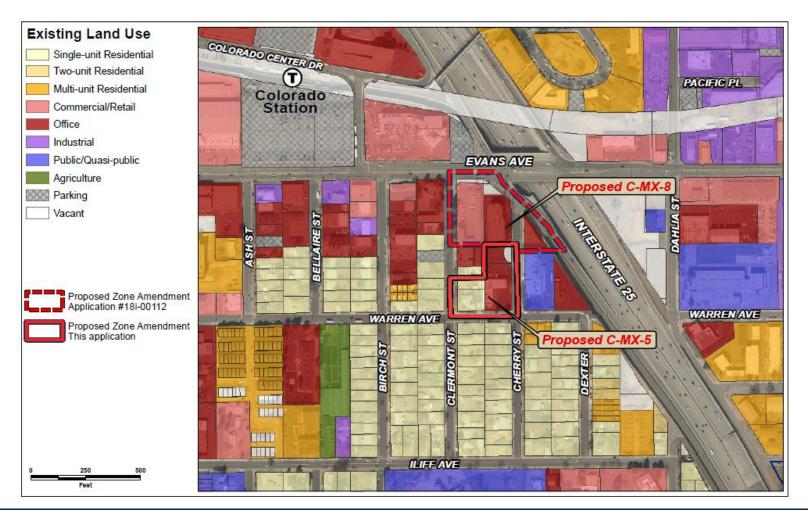


Colorado Station GDP

- Approved in 2008
- Secondary GDP Area, Development Area 1
- "Residential transition area between the intensive office development and lower-density uses south of E. Warren Ave."
- Building heights of 1-4 stories
- Mixture of housing types
- New open space if land assembly and redevelopment allows
- Does not specifically allocate use, height, or density

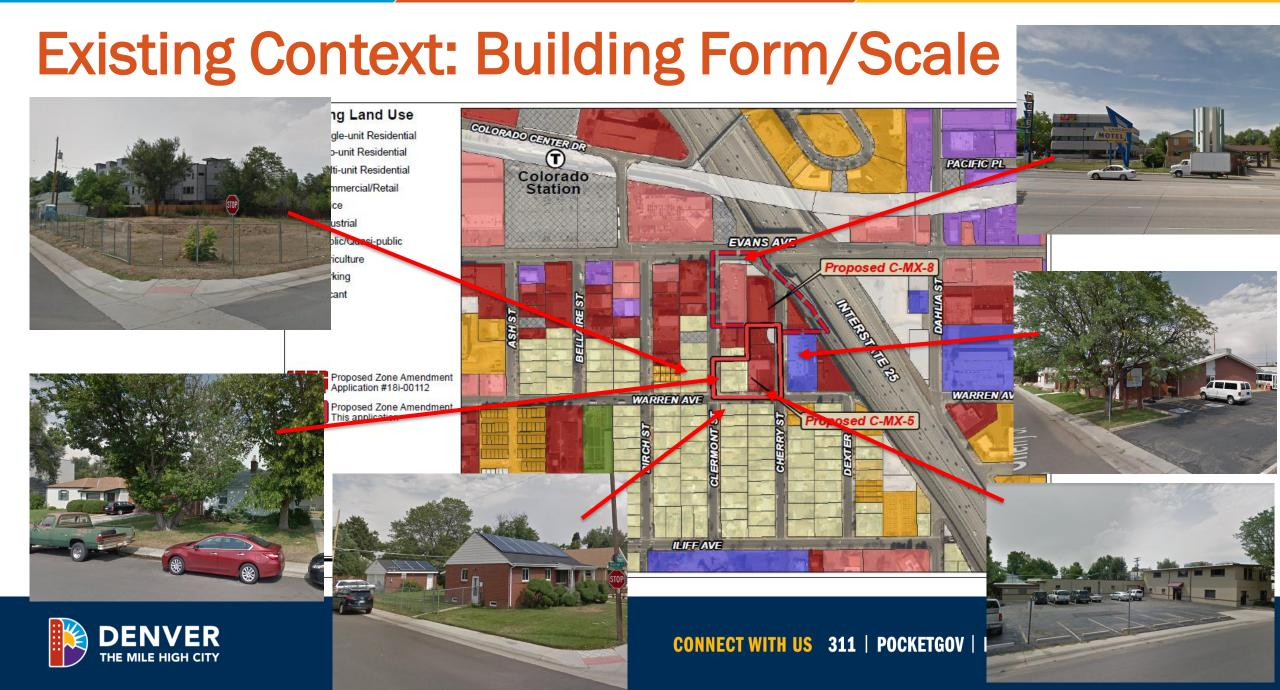


Existing Context: Land Use



- Subject Property: Office/Residential
- North: Office, Residential
- East: Church
- South: Residential
- West: Office, Residential





Development Agreement

- Affordable Housing
 - Minimum of 10% of all units at or below 80% AMI for 99 years
 - Minimum of 25% of affordable units will be 2 bedroom
 - Units will be built in first phase of development
- Publicly Accessible Private Open Space
 - Minimum 30,000 SF, with 20,000 SF compact and contiguous
 - Applicant to own and maintain with open space easement
- Streetscape
 - Detached sidewalks with tree lawn



Process

- Planning Board (September 18, 2019)
 - 10-0 vote for recommendation of approval
 - -2 members of the public spoke
- Land Use, Transportation and Infrastructure Committee (October 8, 2019)
- City Council (Tentative: November 18, 2019)
- Public comment
 - Letter of conditional support from University Hills North Community



Review Criteria

- Denver Zoning Code Review Criteria
 - 1. Consistency with Adopted Plans
 - 2. Uniformity of District Regulations
 - 3. Further Public Health, Safety and Welfare
 - 4. Justifying Circumstances
 - 5. Consistency with Neighborhood Context, Zone District Purpose and Intent



Review Criteria

Denver Zoning Code Review Criteria

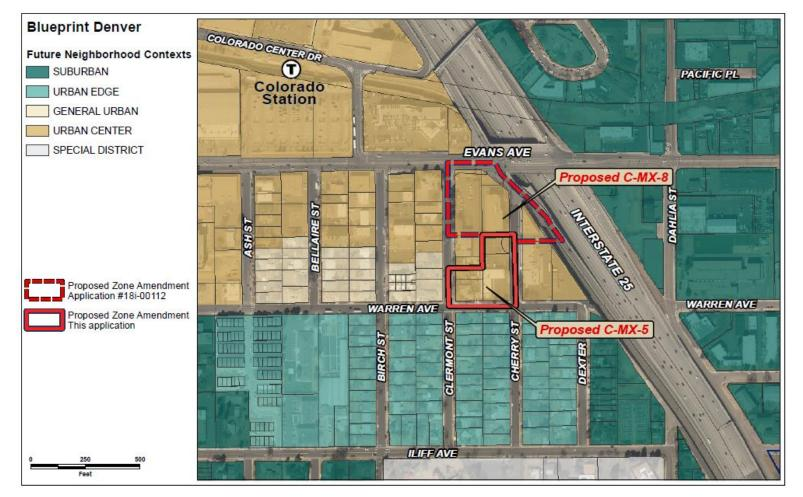
- 1. Consistency with Adopted Plans
 - Comprehensive Plan 2040
 - Blueprint Denver 2019
 - Colorado Station General Development Plan
 - Housing an Inclusive Denver
- 2. Uniformity of District Regulations
- 3. Further Public Health, Safety and Welfare
- 4. Justifying Circumstances
- 5. Consistency with Neighborhood Context, Zone District Purpose and Intent



Comprehensive Plan 2040

- Equitable, Affordable, and Inclusive Goal 1, Strategy A
- Equitable, Affordable, and Inclusive Goal 2, Strategy D
- Equitable, Affordable, and Inclusive Goal 3, Strategy B
- Strong and Authentic Neighborhoods Goal 1, Strategy A
- Strong and Authentic Neighborhoods Goal 1, Strategy D
- Connected, Safe, and Accessible Places Goal 8, Strategy B
- Environmentally Resilient Goal 8, Strategy A
- Environmentally Resilient Goal 8, Strategy B
- Environmentally Resilient Goal 8, Strategy C
- Healthy and Active Goal 2, Strategy C

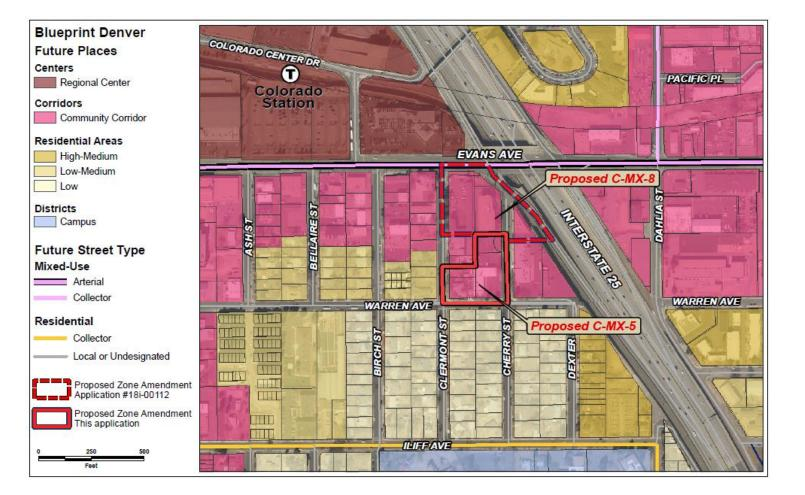




Blueprint Denver (2019)

- Urban Center Context
 - High intensity residential and significant employment areas
 - Development typically contains a substantial mix of uses, with good street activation and connectivity

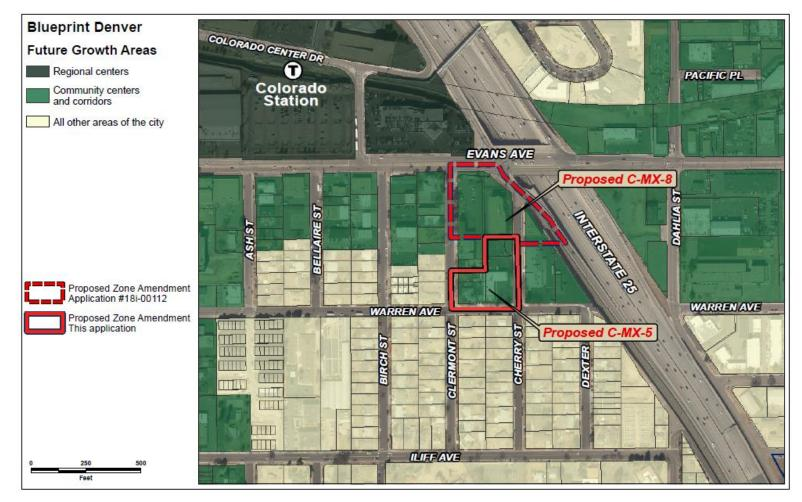




Blueprint Denver (2019)

- Community Corridor
 - Typically provides a mix of office, commercial and residential uses
 - Heights are generally up to 8 stories
- Undesignated Local
 - Providing local access





Blueprint Denver (2019)

- Community Corridors
 and Centers
 - 25% of new housing

17

- 20% of new jobs



Blueprint Denver (2019)

- Strategies
 - Land Use and Built Form: General Policy 1, Strategy A
 - Land Use and Built Form: General Policy 2, Strategy C
 - Land Use and Built Form: General Policy 3, Strategy A
 - Quality of Life Infrastructure Policy 2, Strategy B



Colorado Station GDP

- Approved in 2008
- Secondary GDP Area, Development Area 1
- "Residential transition area between the intensive office development and lower-density uses south of E. Warren Ave."
- Building heights of 1-4 stories
- Mixture of housing types
- New open space if land assembly and redevelopment allows
- Does not specifically allocate use, height, or density



Housing an Inclusive Denver

- Create and preserve strong and opportunity-rich neighborhoods with diverse housing options that are accessible and affordable to all Denver residents
 - "Promote development of new affordable, mixed-income and mixed-use rental housing"



Review Criteria

- 1. Consistency with Adopted Plans
- 2. Uniformity of District Regulations
 - Request is consistent
- 3. Further Public Health, Safety and Welfare
 - Implements adopted plans, promotes physical activity
- 4. Justifying Circumstances
 - Changed or Changing Conditions: Changing character in the area, retains Former Chapter 59 zoning
- 5. Consistency with Neighborhood Context, Zone District Purpose and Intent
 - "Applies to areas or intersections served primarily by collector or arterial streets where a building scale of 1 to 5 stories is desired"



CPD Recommendation

- <u>CPD recommends approval, based on finding all</u> <u>review criteria have been met</u>
- 1. Consistency with Adopted Plans
- 2. Uniformity of District Regulations
- 3. Further Public Health, Safety and Welfare
- 4. Justifying Circumstances
- 5. Consistency with Neighborhood Context, Zone District Purpose and Intent

