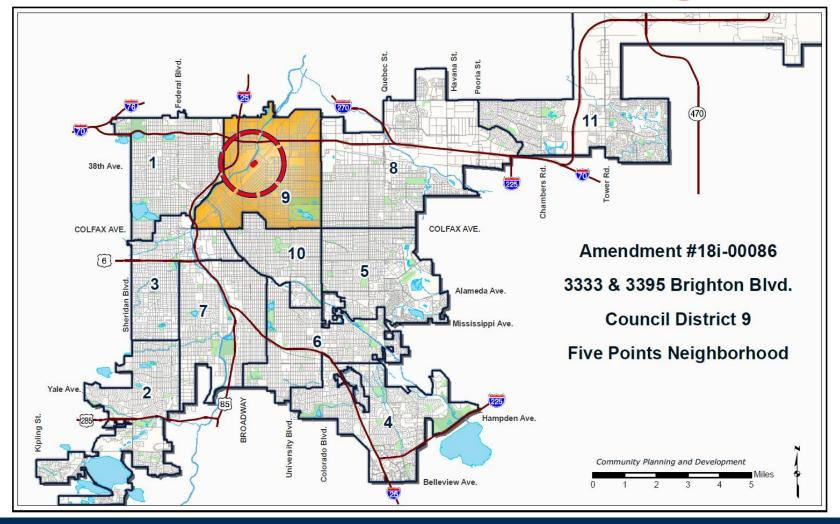
3333 & 3395 Brighton Blvd

Request: PUD-G#7, UO-2 to C-MX-8, IO-1, DO-7 and C-MX-8, IO-1, DO-7 with waivers

Date: 11/4/2019



Council District 9, Five Points Neighborhood





Request: C-MX-8, IO-1, DO-7 and C-MX-8, IO-1, DO-7 with waivers



Location:

- Approx. 4.7 acres
- Industrial/Vacant

Proposal:

 Rezoning to C-MX-8 with overlays to allow additional height as an incentive in exchange for commitments to benefits including affordable housing and improved design



Request: C-MX-8, IO-1, DO-7 and C-MX-8, IO-1, DO-7 with waivers



Location:

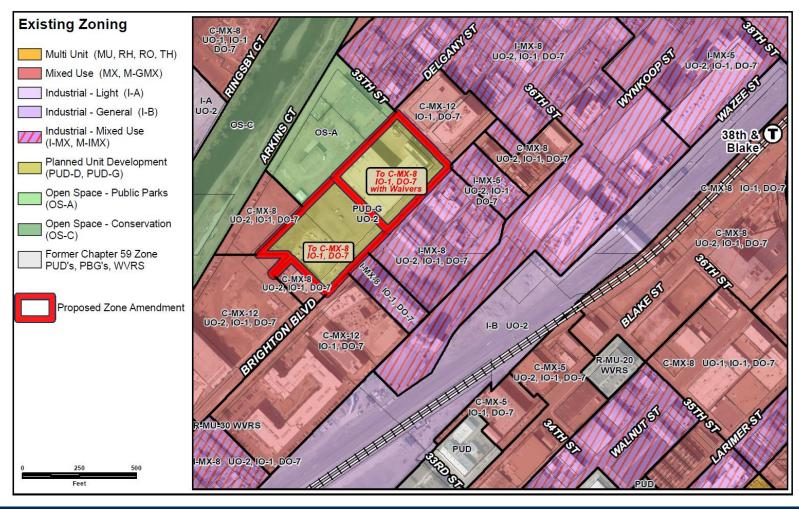
- Approx. 4.7 acres
- Industrial/Vacant

Proposal:

 Rezoning to C-MX-8 with overlays to allow for the redevelopment of southern portion of the site



Existing Zoning



Current zoning: PUD-G#7, UO-2

2017 Legislative rezoning added incentive and design overlays to all properties in the area that did not have custom zoning



Existing Zoning

CHAPTER 1. ESTABLISHMENT AND INTENT

SECTION 1.1 PUD-G 7 ESTABLISHED

The provisions of this PUD-G 7 apply to the land depicted on the Official Zoning Map with the label PUD-G 7, which is approximately a 5-acre property located within a portion of the southeast ¼ of Section 22, Township 3 south, Range 69 west of the 6th P.M. The PUD-G 7 is a single area with no subareas established.

SECTION 1.2 PUD-G 7 GENERAL PURPOSE

The general purpose of PUD-G 7 is to allow for an expanded mix of uses in a building form that contributes to the planned vision for the River North neighborhood and the Brighton Boulevard corridor.

SECTION 1.3 PUD-G 7 SPECIFIC INTENT

PUD-G 7 is intended to:

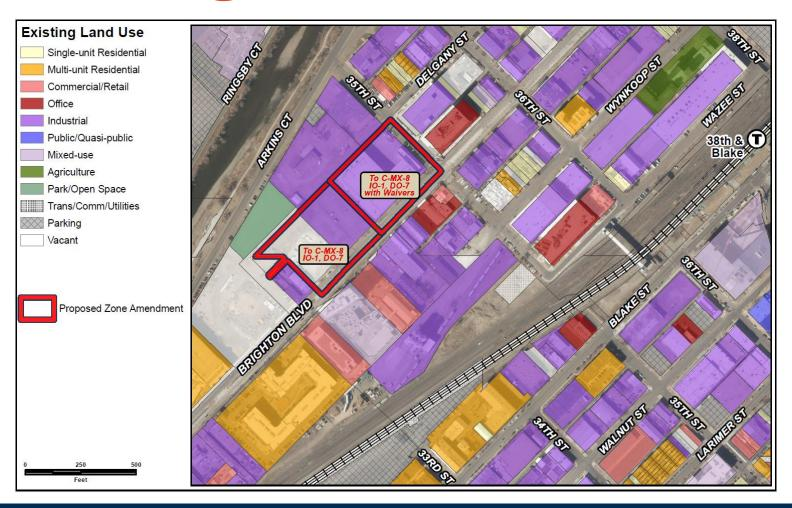
- 1.3.1 Allow I-MX-8 zone district uses with a modification of limitations on brewing, malt beverage, wines, brandy, distilled and blended spirits manufacturing uses.
- 1.3.2 Utilize the Urban Center Neighborhood Context and the C-MX-8 Zone District building form standards.
- 1.3.3 Establish additional building form standards to anticipate planned infrastructure improvements surrounding the PUD-G 7 site, such as a future park space along the South Platte River, Arkins Court street realignment, storm water improvements and reconfiguration of Brighton Boulevard.

SECTION 5.1 USES

- 5.1.1 Primary, accessory and temporary uses allowed in this PUD-G 7 shall be those same uses allowed in the I-MX-8 Zone District, as stated in the Denver Zoning Code, Section 9.1.4, Uses and Required Minimum Parking, as amended from time to time, with the addition of the following primary uses, which shall be allowed:
 - A. Manufacturing, Fabrication & Assembly, Heavy, but limited to the following specific use subtypes only as defined in the Denver Zoning Code, Article 11, Division 11.12, Use Definitions:
 - 1. SIC Code 2082 "Malt beverage manufacturing of over sixty thousand (60,000) barrels per year,"
 - 2. SIC Code 2084 "Wines, brandy and brandy spirits," and
 - SIC Code 2085 "Distilled and blended liquors."
 - B. The specific Manufacturing, Fabrication and Assembly, Heavy, uses listed in subsection 5.1.1.A. above are allowed subject to the following limitations and review procedure:
 - The uses must be established, operated and maintained within a completely enclosed structure, except that the following closed equipment used directly in the manufacture of malt beverages shall be considered completely enclosed structures and not outdoor storage subject to section 6.2.4 of this PUD-G 7 District:
 - a. tanks for conditioning, brightening, CO_2 , and/or fermentation
 - b. grain silos, and
 - c. similar closed equipment.
 - 2. Malted barley shall not be produced on site.
 - The uses are allowed only if reviewed and approved according to the zoning permit process requirements stated in Denver Zoning Code, Section 12.4.1, Zoning Permit Review.



Existing Land Use

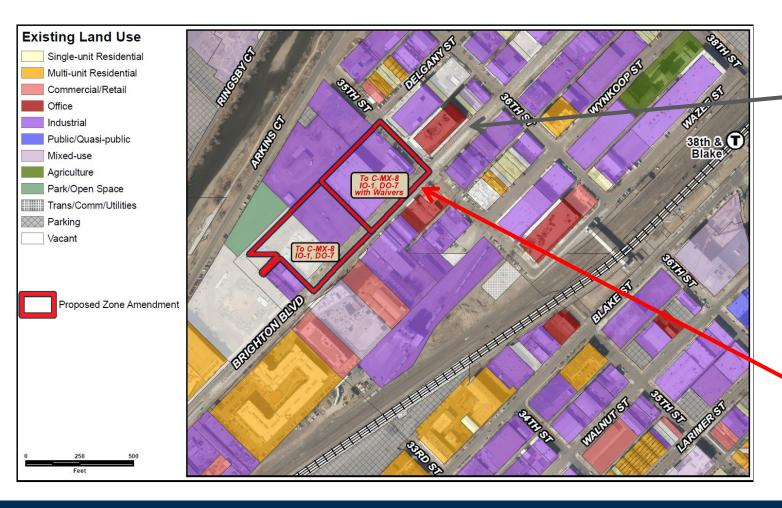


Current land uses:
Warehouse for industrial uses and vacant


Adjacent land uses: industrial, office, commercial/retail, park/open space, mixed-use



Existing Context - Building Form/Scale









Requested Zone Districts

Urban Center MiXed Use 8 Stories

Building Heights: 8 stories, 110'

Build To Requirements:

Primary Street: 70% of buildings between 0'-15'

Side Street: None

Transparency Requirements

Primary Street: 40% ground level

Side Street: 25% ground level

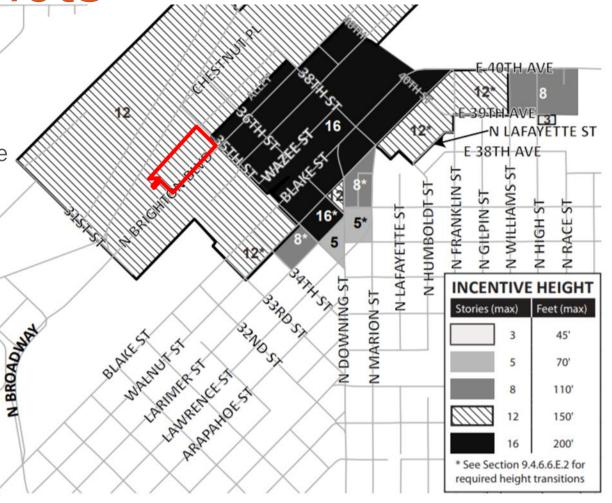
Street Level Active Use Requirements



Requested Zone Districts

Incentive Overlay 1

Requires affordable housing and other community benefits when buildings exceed base heights. The maximum incentive height for the subject property is 12 stories or 150'.





Requested Zone Districts

River North Design Overlay 7

- 16-foot minimum street level height
- 50% transparency along primary streets (compared to 40% in the C-MX zone districts) and
- 40% transparency along side streets (compared to 25% in the C-MX zone districts); and
- For lots over 18,750 square feet in area or wider than 150 feet, 70% of all street level building frontages on Primary Streets must be occupied by street level nonresidential active uses. DZC Section 9.4.5.11.F.3 of the DO-7 overlay district defines street level nonresidential active uses by prohibiting several uses including all types of residential, Light Automobile Services, Mini-Storage Facilities, and Light Wholesale Trade or Storage.



Proposed Waivers

Waivers are used as a bridge to a future text amendment

- The proposed waivers allow for manufacturing uses, with limitations, and limited outdoor storage in an urban center mixed-use zone district
- Blueprint Denver Policy 4, Strategy B Evaluate commercial mixed-use zone district to expand the allowance for hand-crafted manufacturing and maker spaces where compatible
- Waivers can be used to implement Blueprint goals on this site before CPD evaluates all commercial mixed-use districts and authors a text amendment to the Denver Zoning Code



Process

- Informational Notice: 11/21/2018
- Revised Application: 7/29/2019
- Planning Board Notice: 8/19/2019
- Planning Board Public Hearing: 9/4/2019 (voted 6-0 in favor)
- LUTI Committee: 9/24/2019
- City Council Public Hearing: 11/4/2019



Process

- Public Comment
 - As of present, 9 letters have been received

- RiNO Arts District RNO letter of support
- Business owners two letters of support
- Property owners six letters of support



- 1. Consistency with Adopted Plans
- 2. Uniformity of District Regulations
- 3. Further Public Health, Safety and Welfare
- 4. Justifying Circumstances
- 5. Consistency with Neighborhood Context, Zone District Purpose and Intent




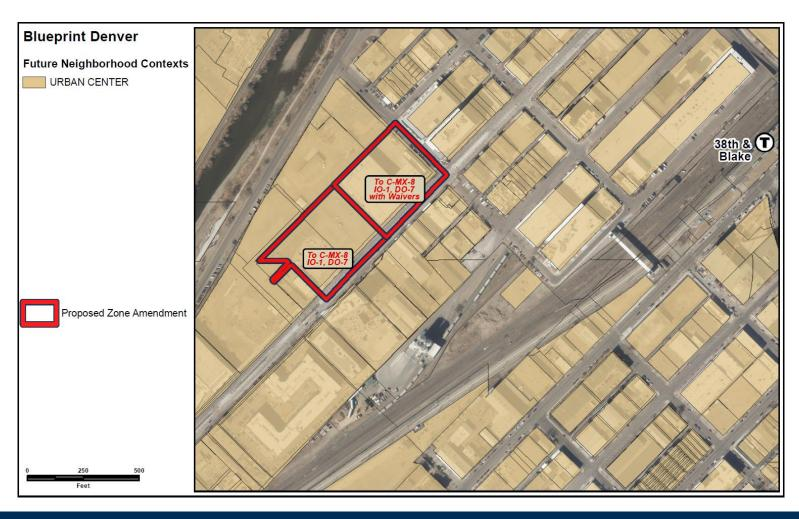
- 1. Consistency with Adopted Plans
 - Comprehensive Plan 2040
 - Blueprint Denver
 - Housing an Inclusive Denver
 - River North Area Plan
 - 38th & Blake Station Area Plan
 - Elyria & Swansea Neighborhoods Plan
 - 38th & Blake Station Area Height Amendments
- 2. Uniformity of District Regulations
- 3. Further Public Health, Safety and Welfare
- 4. Justifying Circumstances
- 5. Consistency with Neighborhood Context, Zone District Purpose and Intent



Comprehensive Plan 2040

- Equitable, Affordable and Inclusive Goal 1, Strategy A Increase development of housing units close to transit and mixed-use developments (p. 28).
- Equitable, Affordable and Inclusive Goal 2 Strategy A Create a greater mix of housing options in every neighborhood for all individuals and families (p. 28).
- Strong and Authentic Neighborhoods Goal 1, Strategy A Build a network of well connected, vibrant, mixed-use centers and corridors (p. 34).
- Strong and Authentic Neighborhoods Goal 1, Strategy B Ensure neighborhoods offer a mix of housing types and services for a diverse population (p. 34).
- Strong and Authentic Neighborhoods Goal 1, Strategy D Encourage quality infill development that is consistent with the surrounding neighborhoods and offers opportunities for increased amenities (p. 34).
- Environmentally Resilient Goal 8, Strategy A Promote infill development where infrastructure and services are already in place (p.54).
- Environmentally Resilient Goal 8, Strategy B Encourage mixed-use communities where residents can live, work and play in their own neighborhoods (p. 54).
- Environmentally Resilient Goal 8, Strategy C Focus growth by transit stations and along high- and medium-capacity transit corridors (p. 54).





- Urban CenterNeighborhood Context
 - High intensity
 residential and
 significant
 employment areas
 - Development typically contains a substantial mix of uses, with good street activation and connectivity





Community Corridor Future Place

- A mix of office, commercial and residential uses
- Wide customer draw both of residents from surrounding neighborhoods and from other parts of the city
- Buildings have a distinctly linear pattern along the street

Street types

- 35th Street: Undesignated local
- Brighton Boulevard : Mixeduse arterial

Reminder: Evaluating whether the proposed zone district is consistent with the Future Street Classification, but not to assess the traffic impacts of a specific development proposal.





Growth Area Strategy: Community centers and corridors

- 25% of new housing
- 20% of new employment

Most growth is guided to regional centers, community centers and corridors, select districts and high and medium-high intensity residential areas. Other areas of the city are still expected to see some growth, however more limited.



06

Increase the development of affordable housing and mixed-income housing, particularly in areas near transit, services and amenities.

........

GOALS: 1, 2, 3

Denver needs more affordable housing to serve residents across the full spectrum of housing need, from moderate-income homeowners to those without a home. Although Housing an Inclusive Denver provides many recommendations to achieve this, there are land use tools to make the development of affordable housing easier or more attractive.

- A. Incentivize affordable housing through zoning, especially in regional centers, community centers and community corridors adjacent to transit. This could include a process—informed by community input—to create citywide height bonuses in the zoning code, where additional height is allowed in exchange for income restricted units. Incentives for affordable housing are particularly important for areas that score high in Vulnerability to Displacement and score low in Housing Diversity.
- B. Implement additional parking reductions for projects that provide income-restricted affordable units.
- C. Implement other incentives for affordable housing, such as lower building permit fees for projects that commit to a certain percentage of income-restricted units onsite.
- D. Continue to advocate for changes to state law that remove barriers to access affordable housing options.

04

Ensure an active and pedestrianfriendly environment that provides a true mixed-use character in centers and corridors.

GOALS: 5, 6, 7, 8

Pedestrian-friendly places rely on vibrant streets with active street-level uses. The zoning code added street-level active use requirements to most mixed-use zone districts in 2015. Those requirements prohibit a limited set of uses, such as parking and mini-storage, for a portion of the street level frontage. For some corridors and centers, stronger requirements for truly "active" uses may be desirable.

- A. Require strong street-level active use standards for local centers and corridors. This may include a prohibition on residential units for a portion of the street level building. Given the intent of these small-scale places to provide services embedded in the neighborhood, it is important for them to provide more than residential uses.
- B. Study and implement stronger street-level active use requirement for community and regional centers and community corridors. Tools could include regulations on floor-to-floor heights for the first story to facilitate conversion to commercial uses and reconsideration of appropriate street-level uses.
- C. In downtown and urban center contexts, consider extending active use and transparency requirements above the street level to additional street-facing stories to create a more active street frontage.





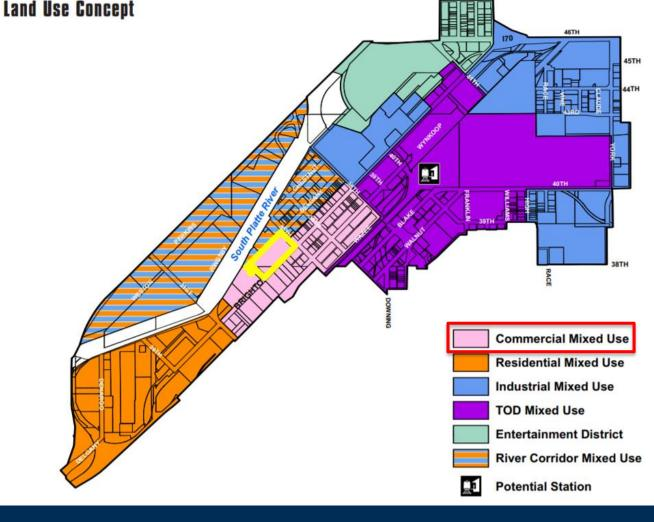
Consistency with Plans: Housing an Inclusive Denver

Legislative and Regulatory Priorities, Recommendation 2: "Expand and strengthen land use regulations for affordable and mixed-income housing (p. 47).

Affordable and Workforce Rental Housing, Recommendation 5: "Promote development of new affordable, mixed-income and mixed-use housing" (p. 13)

The proposed map amendment to C-MX-8, IO-1, DO-7 and C-MX-8, IO-1, DO-7 with waivers is consistent with these *Housing an Inclusive Denver* recommendations because **it promotes mixed-use and mixed-income housing** at this location through the inclusion of incentives and heightened design standards.





River North Plan (2003)

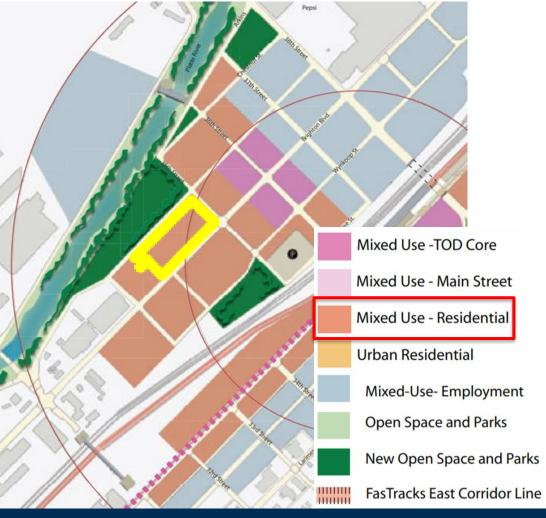
- Key elements of the plan concept include the following
 - Rezoning portions of the area to mixed-use
 - Create a variety of housing options including affordable housing
- Commercial Mixed Use
 - New heavy industrial uses are discouraged





Elyria & Swansea Neighborhoods Plan (2015)

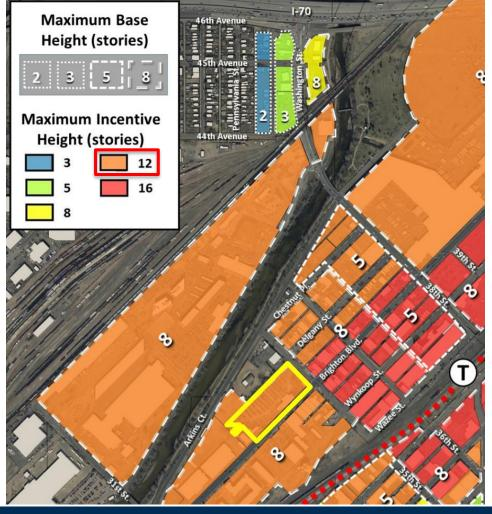
- Vision
 - Mixed-use development near 38th and Blake should include higher density housing, services and employment opportunities
- Enhanced Regulatory Tools
 - Safe and convenient access to transit along pedestrian activated streets
 - Discussion and collaboration with the community and neighborhood associations to consider taller heights nearest the station



38th & Blake Station Area Plan (2009)

- Vision
 - Increase the population of residents living near transit through adaptive reuse or construction of new buildings along Brighton Boulevard
- Building Heights
 - Specific building heights were modified by the 38th and Blake Height Amendments
 - Maximum buildings heights at the subject site should be higher than building heights on the other side of the railroad tracks





38th & Blake Station Area Height Amendments (2016)

- Vision
 - Make clear the vision for building height
 - Respond to changing conditions and public investment
 - Support appropriate and desired growth patterns, including building form standards and mixed-income housing
- Building Heights
 - Base height of 8-stories with a maximum incentive height of 12 stories



- 1. Consistency with Adopted Plans
- 2. Uniformity of District Regulations
- 3. Further Public Health, Safety and Welfare
 - Implementation of adopted plans
 - Facilitate increased housing density and a mix of uses adjacent to transit
- 4. Justifying Circumstances
- 5. Consistency with Neighborhood Context, Zone District Purpose and Intent



- 1. Consistency with Adopted Plans
- 2. Uniformity of District Regulations
- 3. Further Public Health, Safety and Welfare
- 4. Justifying Circumstances
 - Changed or changing conditions
 - Nearby development and redevelopment
 - A City adopted plan
 - 38th & Blake Station Area Height Amendments
- 5. Consistency with Neighborhood Context, Zone District Purpose and Intent



- 1. Consistency with Adopted Plans
- 2. Uniformity of District Regulations
- 3. Further Public Health, Safety and Welfare
- 4. Justifying Circumstances
- 5. Consistency with Neighborhood Context, Zone District Purpose and Intent



CPD Recommendation

- <u>CPD recommends approval based on finding all review criteria have been met</u>
- 1. Consistency with Adopted Plans
- 2. Uniformity of District Regulations
- 3. Further Public Health, Safety and Welfare
- 4. Justifying Circumstances
- 5. Consistency with Neighborhood Context, Zone District Purpose and Intent

