

Air Monitoring & Modeling in Denver

Environmental Quality Division
City & County of Denver
Denver dept. of Public Health & Environment
Nov 2019







- Denver air monitoring locations
- Special projects and grants
- Emissions forecast
- Long term air monitoring trends
- Love My Air Denver

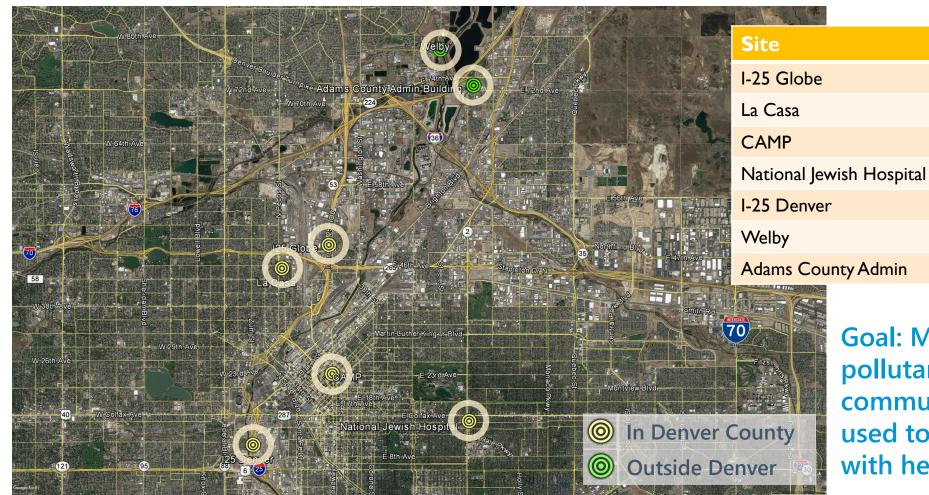




State Monitoring (CDPHE)

EPA funded





Goal: Monitoring of criteria air pollutants in the local community. These monitors are used to determine compliance with health based standards.

Pollutant

 PM_{25}

NO, NO₂, PM₁₀, PM₂₅

CO, NO, NO₂, NO₄ O₃, PM₁₀, PM₂₅

CO, NO, NO₂, O₃, PM₁₀, PM₂₅

CO, NO, NO₂, PM₁₀, PM_{2.5}

CO, NO, NO₂, O₃, PM₁₀

PM Coarse, PM₁₀, PM₂₅





Swansea Air Monitoring Station (SAMS)



FHWA/CDOT Grant



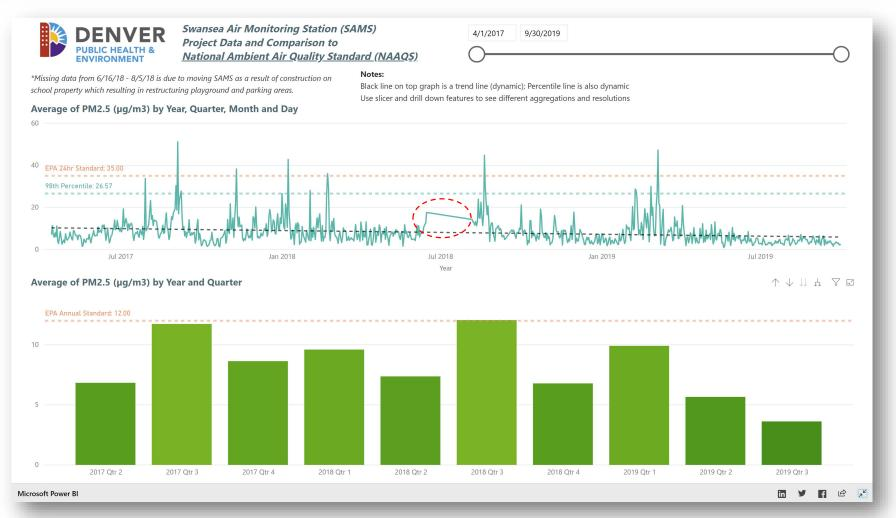
- Goal: Develop a better understanding of ongoing cumulative air quality impacts associated with major highway construction
- Measured Pollutants:
 - CO, NOx, PM_{2.5}, PM₁₀, Black Carbon, VOC's
 - Frequency: Hourly for criteria pollutants
- Collaborators:
 - DDPHE
 - Colorado Department of Transportation
 - Colorado Department of Public Health and Environment
- Schedule:
 - Start: April 1, 2017
 - End: 1 year after end of construction





SAMS Data Summary (fine particulate)





- Expected seasonal variations
- Values below NAAQS
- High 24 hr values align with region wide events and not isolated to Swansea
- High PM episodes are usually in the winter.
- Low wildfire season in 2019 is evident.
- Jul 2018 site was shut down and moved during school construction





Air Monitoring & Modeling in Denver - Nov 2019 Page 5 https://app.powerbigov.us/view?r=eyJrljoiNmE0 NWU4OTctZTRhMS00OGJkLWJIY2EtYTcwY TdmYTllYzEwliwidCl6ljM5Yzg3YWlzLTY2MTl tNDJjMC05NjlwLWE2OTZkMTJkZjgwMyJ9

Near Highway Air Toxics Gradient Study



EPA Grant

- Goal: Determine gradients of air toxics concentrations from highway emissions
- Measured Pollutants:
 - CO, NO₂, PM_{2.5}, Black Carbon, VOC's, Air Toxics (formaldehyde, acetaldehyde, acrolein, benzene, 1,3-butadiene)
 - Frequency: Hourly to 24-hr averages
- Collaborators:
 - DDPHE
 - Colorado Department of Public Health and Environment
- Schedule:
 - Three 4-6 week intensive Fall 2017 Fall 2018
 - Continuous monitoring at SAMS throughout







Near Highway Air Toxics Gradient Findings



- Air pollutant concentrations 30-40% above local background levels when downwind of highway (within 500 feet).
- Over all wind directions, the concentrations were ~10-15% higher over the course of about four months of measurements.
- Similar findings in other cities/studies, though Denver gradients were not as sharp



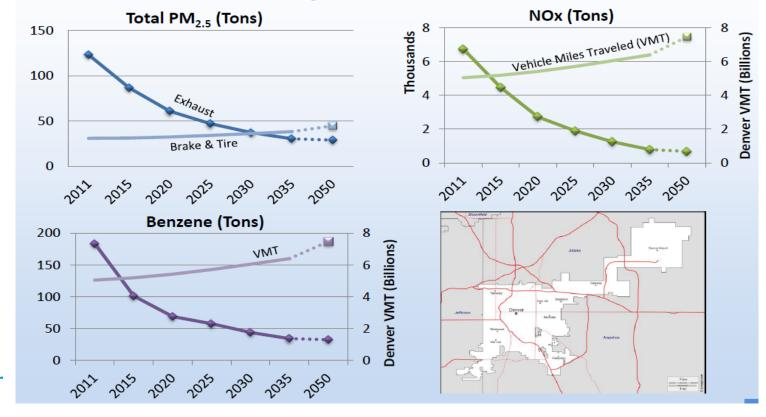
DDPHE Air Emissions Modeling Project



DDPHE Driven Effort

- Goal: Forecast future changes in air pollutants due to increased traffic
- Modeled Pollutants:
 - CO, NO₂, PM_{2.5}, Black Carbon, Benzene
 - Denver County (summer day): 2011, 2015, 2020, 2025, 2030, 2035, 2050
 - Forecast future pollutant loads
- Schedule:
 - Last updated in 2019
 - With ongoing further refinement for entire Denver region

Denver County Annual Emissions



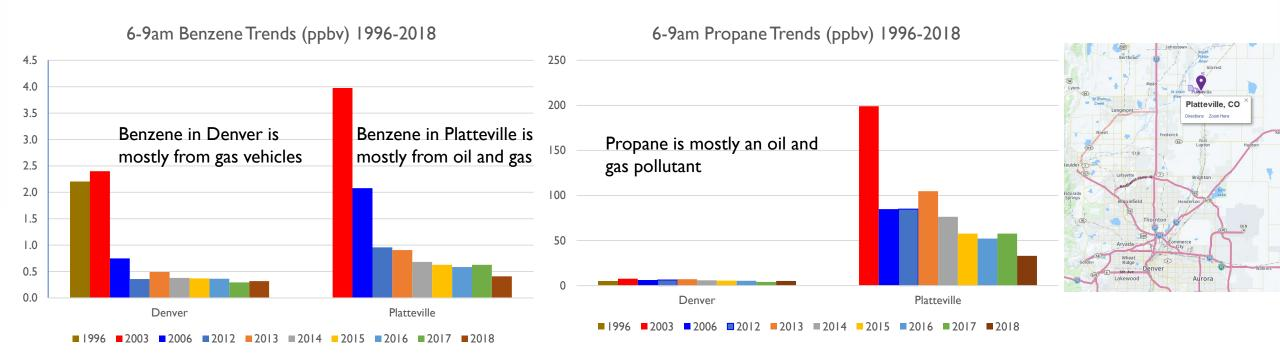






Do Modeled/Forecast Trends Match Reality?



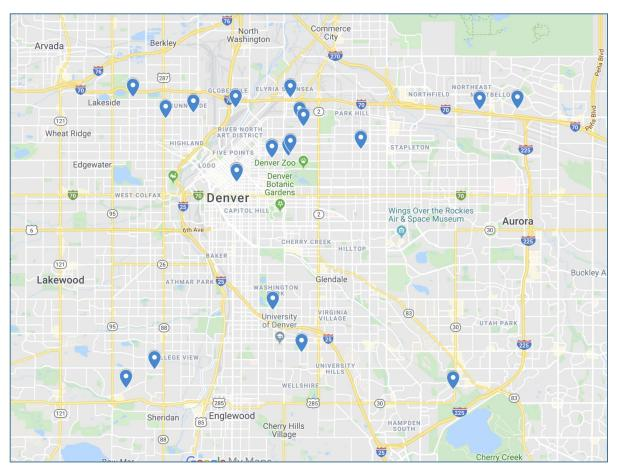






Love My Air

Bloomberg Mayors Challenge Grant



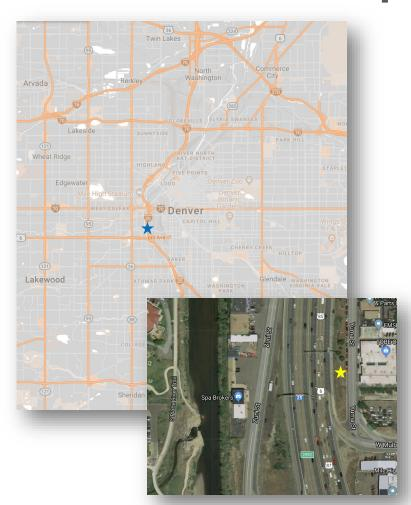
- Goal: Reduce long term health and economic impacts of air pollution on Denver's youth
- Measured Pollutants:
 - PM_{2.5}
- Collaborators:
 - Denver Public Schools, regional, state, and federal air agencies, university researchers, local advocacy groups
- Status:
 - Currently 10 schools with 12 more for 2019-20 school year
 - Interventions, programming, and curriculum in final stages of implementation



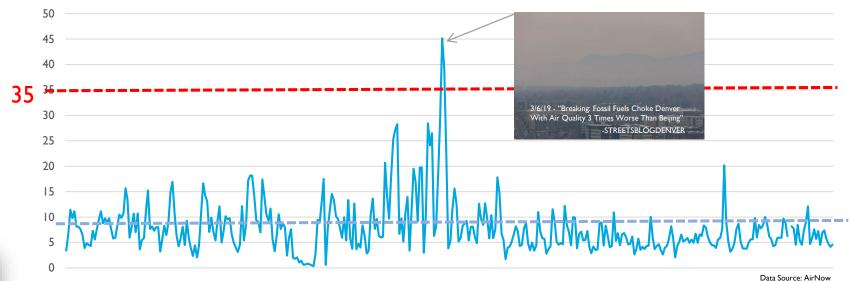


What kinds of patterns can we expect









_				
8.	_	12	month	avg

2012 <u>78 FR 3085</u> 15-Jan-13	Primary	PM2.5	Annual	12.0 μg/m3	Annual arithmetic mean, averaged over 3 years 2, 7
2012 <u>78 FR 3085</u> 15-Jan-13	Secondary	PM2.5	Annual	15.0 μg/m3	Annual arithmetic mean, averaged over 3 years 2, 7
2012 <u>78 FR 3085</u> 15-Jan-13	Primary and Secondary	PM2.5	24 hour	35 μg/m3	98th percentile, averaged over 3 years 6





Love My Air - Menu of Options



- Customized programming
- Developed with teachers & nurses
- Behavior-change programs
- Air quality in STEM curriculum

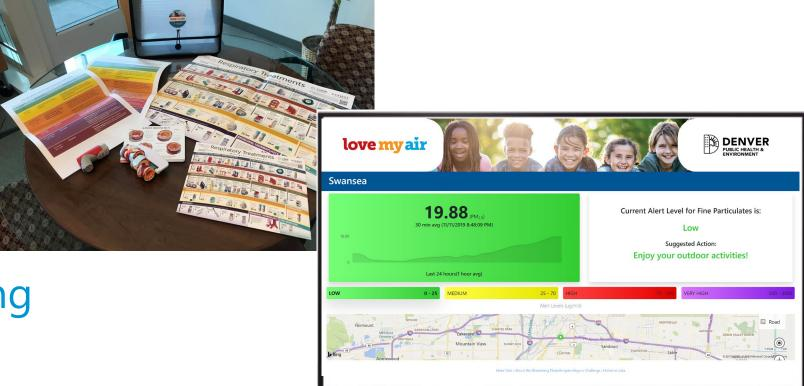






Foundational Programming

- AQ Sensor
- Dashboard
- Staff Training
- Engagement Toolkit
- Nurse Asthma Training and Toolkit







Intervention Programming



- Indoor Day Activity Plan
- Safe Routes to School Program
- Anti-Idling Campaigns and Signage
- Low Emissions Events











Innovative community engagement

- Sensor artwork
- Custom anti-idling signage
- Engaging program identity
- Storytelling
 - Pictures
 - Videos
 - Newsletters



















- DDPHE has been a national leader to understand and reduce air pollution
- Over \$2M dollars in grants
- Balance of federal, state, and local policies; active in all areas
- Love My Air Denver is focused on fine particulate matter at schools; asthma focus
- DDPHE is a leader when it comes to new low cost air sensors; consulting with other local govts

