1634 Xenia Street

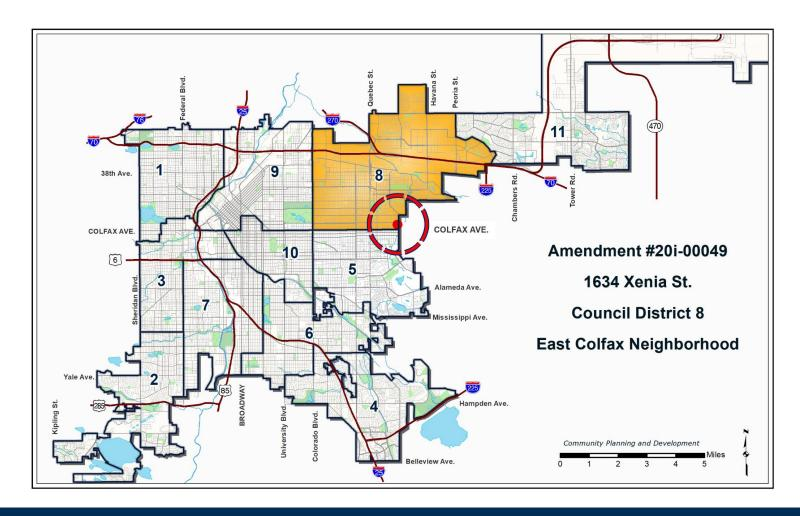
Pre-Application Request: E-SU-Dx to E-SU-D1x

City Council: 11/30/2020

Case Manager: Fran Penafiel

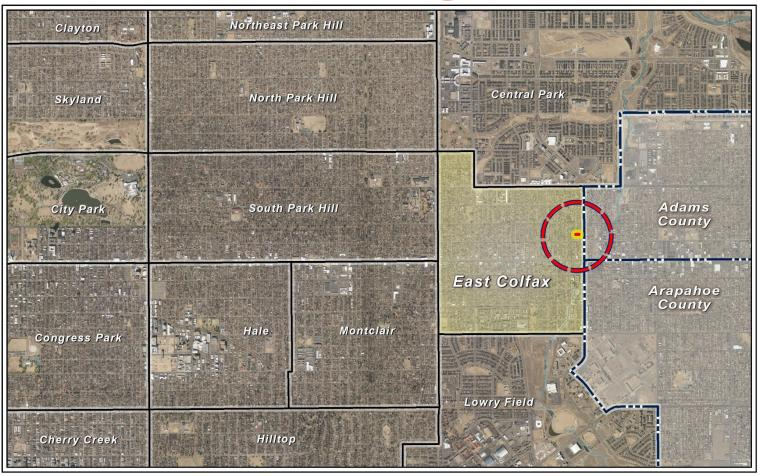


Council District 8



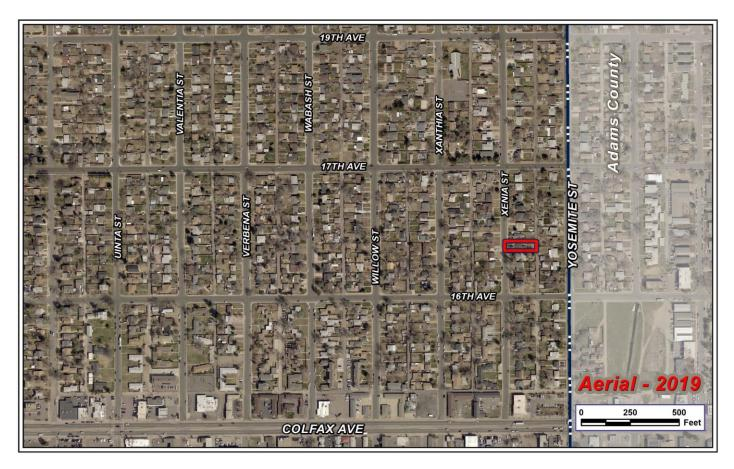


East Colfax Neighborhood





Request: E-SU-D1x



Location

- Approx. 6,250 square feet or 0.15 acres
- Single-unit residential

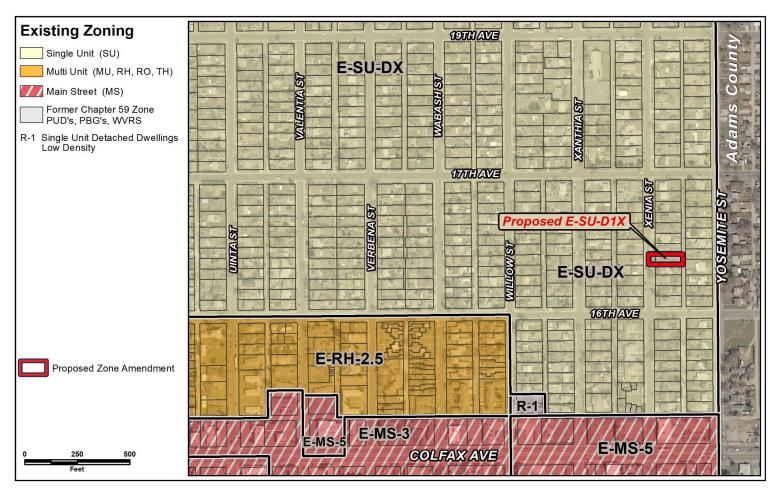
Proposal

Rezoning from E-SU-Dx to E-SU-D1x

- Allows the suburban house, urban house and detached accessory dwelling unit building forms
- Max. building height 30-35 feet, 24 feet for ADU
- Min. lot size of 6,000 ft²



Existing Zoning



- Current Zoning: E-SU-Dx
- Surrounding Zoning: E-SU-Dx E-RH-2.5 E-MS-5



Existing Land Use



Land Use: Single-Unit Residential

Surrounding Land Uses:

- Single-Unit Residential
- Two-Unit Residential
- Multi-Unit Residential
- Public/quasi public
- Mixed-use
- Commercial/Retail





Process

- Informational Notice: 07/21/2020
- Planning Board Notice: 09/14/2020
- Planning Board Public Hearing: 09/30/2020 (recommended approval)
- LUTI Committee: 10/20/20
- City Council Public Hearing: 11/30/20
- Public Comment
 - As of present, no comments have been received from the public or RNO



- 1. Consistency with Adopted Plans
- 2. Uniformity of District Regulations
- 3. Further Public Health, Safety and Welfare
- 4. Justifying Circumstances
- 5. Consistency with Neighborhood Context, Zone District Purpose and Intent



- 1. Consistency with Adopted Plans
 - Comprehensive Plan 2040
 - Blueprint Denver: A Land Use and Transportation Plan (2019)
 - Housing an Inclusive Denver (2018)
- 2. Uniformity of District Regulations
- 3. Further Public Health, Safety and Welfare
- 4. Justifying Circumstances
- 5. Consistency with Neighborhood Context, Zone District Purpose and Intent



Consistency with Adopted Plans: Comprehensive Plan 2040

Strong

• Strong and Authentic Neighborhoods: Goal 1, Strategy B.: Ensure neighborhoods offer a mix of housing types and services for a diverse population (p. 34).

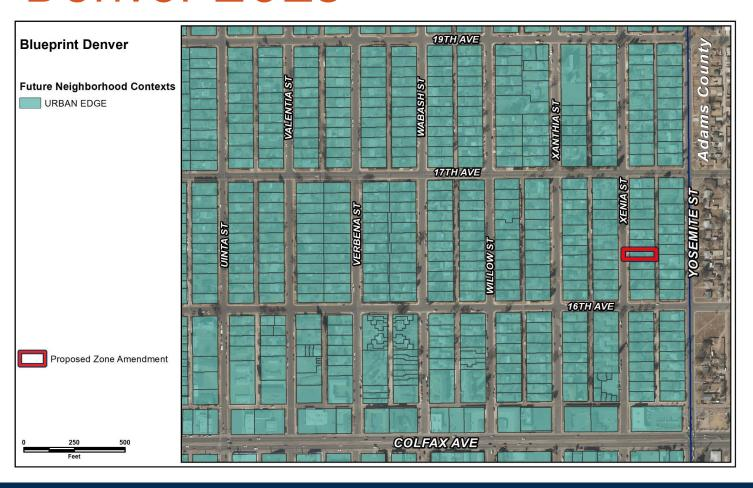


Climate

 Environmentally Resilient: Goal 8, Strategy A – Promote infill development where infrastructure and services are already in place (p. 54).



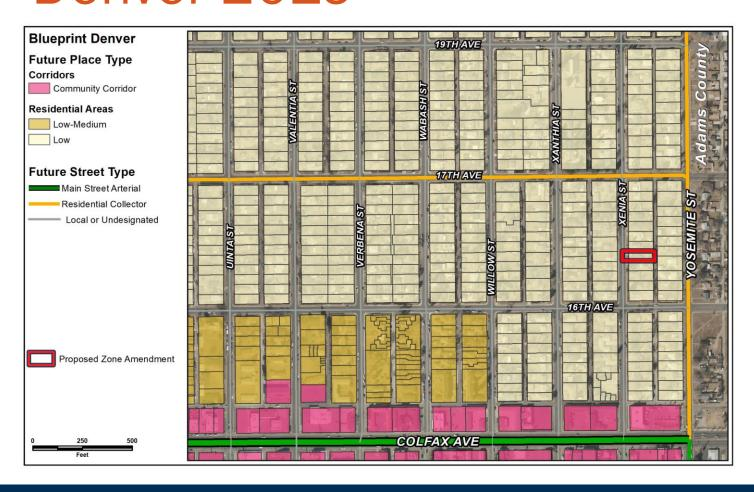




Urban Edge

- Predominately residential
- Homes are typically lowscale single- and two-unit residential with some small scale multi-unit residential.
- Offers good walkability with short, predictable blocks.





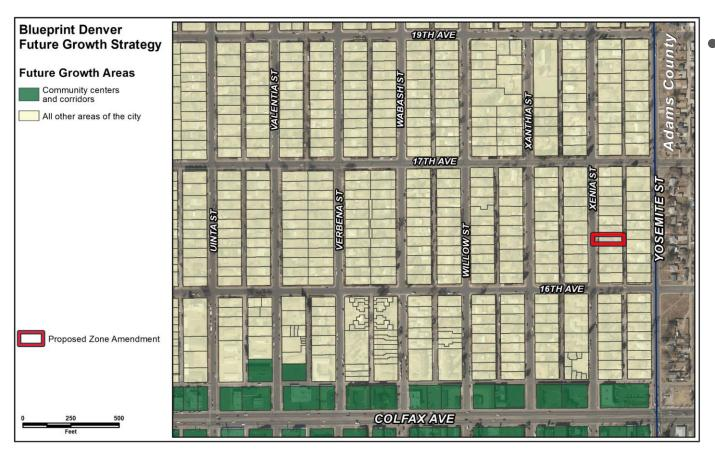
Low Residential

- Predominantly single- and two-unit uses
- Accessory dwelling units are appropriate

Future Street Type

Xenia Street: Local Street





- Growth Areas Strategy: All other areas of the city
 - 10% jobs by 2040
 - 20% housing by 2040

Land Use and Built Form- Housing Policy 4: Diversity housing choice through the expansion of accessory dwelling units throughout all residential areas.

Strategy E: A citywide approach to enable ADUs is preferred. Until a holistic approach is in place, individual rezoning to enable ADUs in all residential areas, especially where proximate to transit, are appropriate. Unless there is a neighborhood plan supporting ADUs, rezonings should be small in area in order to minimize impact to the surrounding residential area.

Land Use and Built Form – Housing Policy 5: Remove barriers to constructing accessory dwelling units and create context-sensitive form standards." (p. 84).



Consistency with Adopted Plans: East Area Plan

The East Area Plan designates the subject property Urban Edge future neighborhood context and Low Residential Single Unit future place, the definitions of which are consistent with Blueprint Denver described above. The recommended maximum building height for the property is 2.5 stories.

 Low Residential - these areas are predominantly single- and two-unit uses. Accessory dwelling units are appropriate and should be thoughtfully integrated throughout.

The plan also includes several relevant recommendations, including Policy L6: "Ensure East area neighborhoods are inclusive places by thoughtfully integrating compatibly-designed missing middle housing and accessory dwelling units (ADUs) in appropriate locations" (p. 39 of the plan).

The proposed E-SU-D1x zone district would allow for the development of an accessory dwelling unit and that is consistent with the Urban Edge future neighborhood context and Low Residential future place, as described above. The proposed rezoning would contribute to the preservation of the neighborhood's existing character while allowing compatible new construction and uses, consistent with the recommendations of the East Area Plan.



Consistency with Adopted Plans: Housing an Inclusive Denver

 Legislative and Regulatory Priorities, Recommendation 2: "Expand and strengthen land-use regulations for affordable and mixed-income housing. Through Blueprint Denver and supplemental implementation actions such as zoning modifications, the City should support land-use regulations that incentivize affordable and mixed-use housing, including expanding the development of accessory dwelling units."

• The proposed map amendment to E-SU-D1x is consistent with these *Housing* an *Inclusive Denver* recommendations because **it will expand the availability** and allow the development of an accessory dwelling unit at this location.



- 1. Consistency with Adopted Plans
- 2. Uniformity of District Regulations
- Proposed rezoning will result in uniform application of zone district building form, use and design regulations
- 3. Further Public Health, Safety and Welfare
- Implements adopted plans
- Provides an additional housing unit that is compatibly integrated into the surrounding neighborhood
- 4. Justifying Circumstances
- 5. Consistency with Neighborhood Context, Zone District Purpose and Intent



- 1. Consistency with Adopted Plans
- 2. Uniformity of District Regulations
- 3. Further Public Health, Safety and Welfare
- 4. Justifying Circumstances
 - A city adopted plan
- 5. Consistency with Neighborhood Context, Zone District Purpose and Intent



Review Criteria Denver Zoning Code Review Criteria

- 1. Consistency with Adopted Plans
 - Comprehensive Plan 2000
 - Blueprint Denver: A Land Use and Transportation Plan (2002)
 - Small Area Plans
 - Others, as applicable: e.g., General Development Plan
- 2. Uniformity of District Regulations
- 3. Further Public Health, Safety and Welfare
- 4. Justifying Circumstances
- 5. Consistency with Neighborhood Context, Zone District Purpose and Intent



CPD Recommendation

- <u>CPD recommends approval, based on finding all</u> <u>review criteria have been met</u>
- 1. Consistency with Adopted Plans
- 2. Uniformity of District Regulations
- 3. Further Public Health, Safety and Welfare
- 4. Justifying Circumstances
- 5. Consistency with Neighborhood Context, Zone District Purpose and Intent

