Denver Parks & Recreation

Proposed Park Designations 12th Round – Fall 2020



CONNECT WITH US 311 | POCKETGOV | DENVERGOV.ORG | DENVER 8 TV

Park System History

- Park System had it's origin in 1858 with the cities of Auraria, Denver City and Highland at the confluence of the South Platte River and Cherry Creek
- First park was Curtis Park in1868
- First Park Board was created in 1893
- The Park Board directed the management and development of the park system until about 1904
- Under Mayor Speer, a charter amendment in 1904 was adopted that created the Department of "Improvements and Parks"
- In 1910 the Mountain Park System was established
- In 1956 the Department of Parks and Recreation was created.
- Parcels that were acquired, developed or treated as a park at this time (1956) became designated under this charter amendment
- Subsequent park designations are accomplished through the City Council ordinance process



Designation Considerations

- Supports a master plan (City Park)
- Has historical, cultural, ecological, or educational significance (Civic Center, Cheesman)
- Preservation of key visual corridors or scenic vistas (Cranmer)
- Park facilities have been or are planned to be constructed (Arkins Park and Cole-Clayton Greenway)
- Area infrastructure / utilities are not in a state of flux that may impact or change the park (Hampden Heights Park)
- There are no title / ownership issues that cast a cloud on the City's title or right to possession of the park (Kennedy Complex, DEN Open Space)
- No pending or anticipated plans for making/expanding non-park uses within the park.



Park Designation Status

- Beginning of 2013 Approximately 68% of Parks were already designated
- 1st Round April 2013 Approximately 180 acres became designated Approximately 72% of system designated as parkland
- 2nd Round January 2014 Approximately 275 acres became designated Approximately 78% of system designated as parkland
- 3rd Round April 2014 Approximately 164 acres became designated Approximately 82% of system designated as parkland
- 4th and 5th Rounds November 2014 Approximately 42 acres became designated Approximately 84% of system designated as parkland



Park Designation Status

6th Round – Fall 2015 Approximately 88 acres became designated Approximately 85% of system designated as parkland

• 7th Round – Spring 2016

Approximately 5.9 acres became designated Approximately 78% of system will be designated as parkland Percentage decreased due to the addition of more than 450 acres to the park system in 2015.

- Red Rocks Park Addition Summer 2016 Approximately 98 acres added to Red Rocks became designated This will completed the designation of the Mountain Park System
- 8th Round Fall 2016

Approximately 180 acres became designated Approximately 81% of the system will be designated as parkland



Urban Park Designation Status

- 9th Round Spring 2017 Approximately 65 acres became designated Approximately 82% of system designated as parkland
- 10th Round Fall 2017 Approximately 3.6 acres became designated

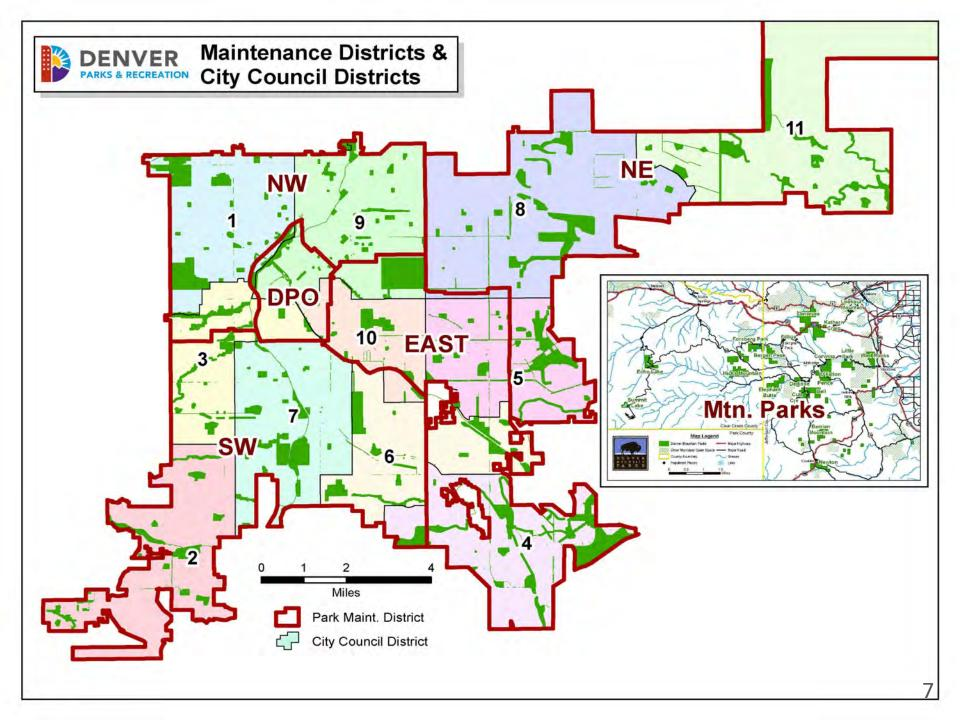
Approximately 82% of system designated as parkland

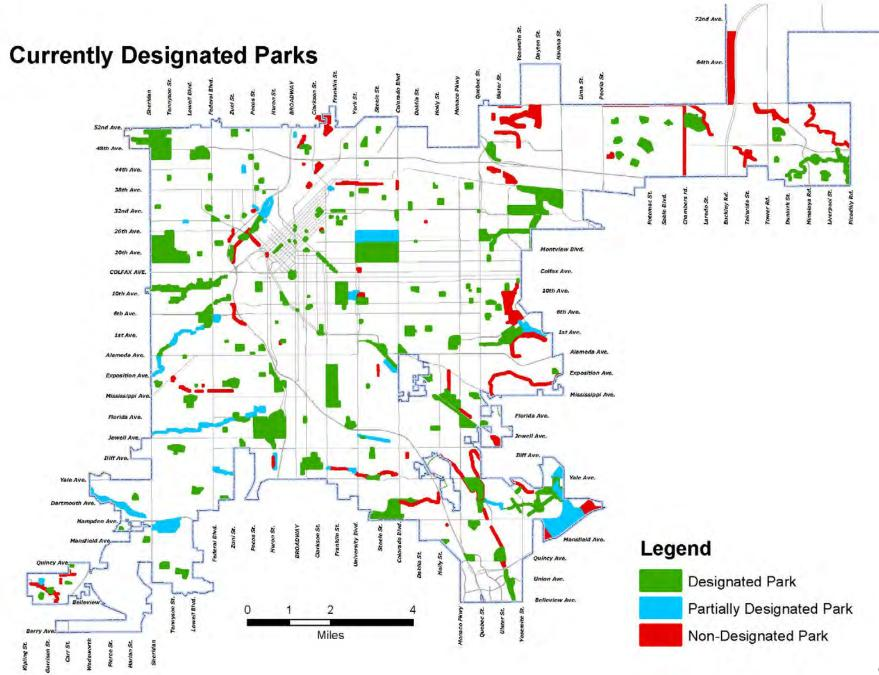
• 11th Round – Winter 2018 Approximately 75 acres became designated Approximately 84% of system designated as parkland

• 12th Round – Fall 2020

Approximately 99 acres will become designated Approximately 82% of system designated as parkland Added over 100 acres to the system in 2019/2020 – 39th Ave Greenway, Platte Farm OS, Westwood Rec Center Site, Cherry Creek OS, Northfield Athletic Complex, U-Hills Acquisition







Park Designations

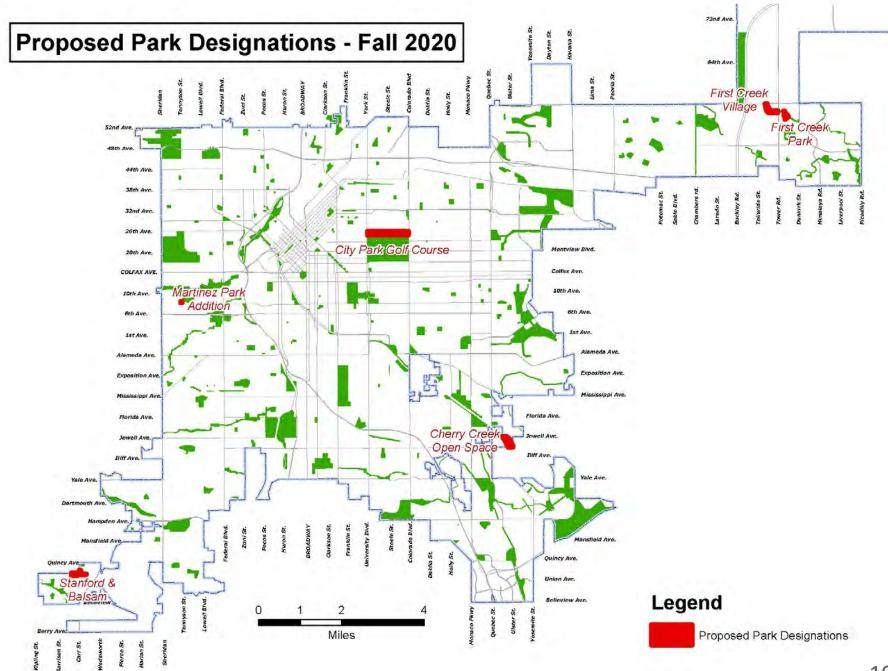
Proposed Designations - Round 12 - Fall 2020

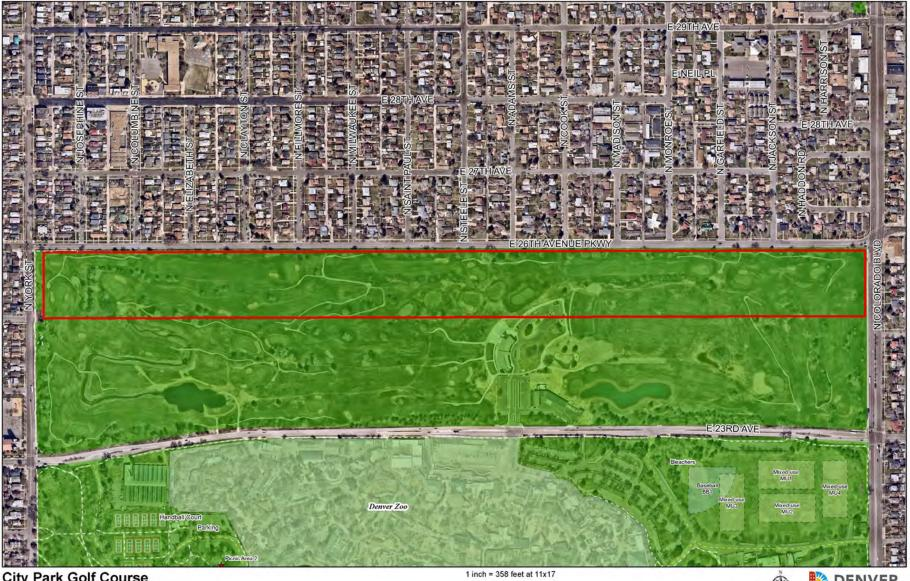
| LOCATION NAME | PARK TYPE | GIS ACRES | MAINT DIST | COUNCIL DIST |
|-------------------------|--------------|-----------|------------|--------------|
| City Park Golf Course | Golf | 49.7 | E | 9 |
| Stanford & Balsam Park | Open Space | 10.1 | SW | 2 |
| Martinez Park Addition | Neighborhood | 0.5 | NW | 3 |
| First Creek Park | Neighborhood | 6.2 | NE | 11 |
| First Creek Village | Linear | 13.8 | NE | 11 |
| Cherry Creek Open Space | Open Space | 18.9 | E | 6 |

Total Acres: 99.2

- Designation of parkland from 1956 to 2012 56 year time span: approximately 600 acres
- Designation of parkland from 2013 to 2020 7 year time span: approximately 1200 acres, twice as much as the prior 56 years.
- Park and Open Space acreage added to the Denver Parks system from 2013 to 2020: approximately 740 acres







City Park Golf Course Aerial Imagery - 2020 1 inch = 358 feet at 11x17 100 Map Scale In Feet





Aerial Imagery - 2020

Map Scale In Feet



Martinez Park Addition Aerial Imagery - 2020

100 Map Scale In Feet



First Creek Park Aerial Imagery - 2020 1 inch = 150 feet at 11x17 100 Map Scale In Feet





Aerial Imagery - 2020



Cherry Creek Open Space Aerial Imagery - 2020

1 inch = 200 feet at 11x17 100 Map Scale In Feet

æ

Questions / Comments













