Community Planning and Development

Planning Services



201 W. Colfax Ave., Dept. 205
Denver, CO 80202
p: 720.865.2915
f: 720.865.3052
www.denvergov.org/CPD

TO: Denver City Council

FROM: Jason Morrison, AICP, Senior City Planner

DATE: January 14th, 2021

RE: Official Zoning Map Amendment #2018I-00182

Staff Report and Recommendation

Based on the criteria for review in the Denver Zoning Code, Staff recommends approval for Application #2018I-00182.

Request for Rezoning

Address: Multiple properties along Hampden Avenue
Neighborhood/Council District: Hampden and Hampden South Neighborhoods /

Council District 4

RNOs: Inter neighborhood Cooperation (INC) Area of Property: 7,162,291 square feet or 164.42 acres

Current Zoning: S-MX-5 UO-1 UO-2, B-A-3 with waivers, R-MU-30, S-MX-3,

S-MX-5, B-1, B-3 with waivers, B-3, S-MX-2, P-1 with

waivers, B-2, PUD 173, PUD 198, and S-CC-3X $\,$

Proposed Zoning: S-MX-5A UO-1 UO-2, S-MX-3A, S-MX-5A Property Owner(s): Multiple, see legislative proposal attachment

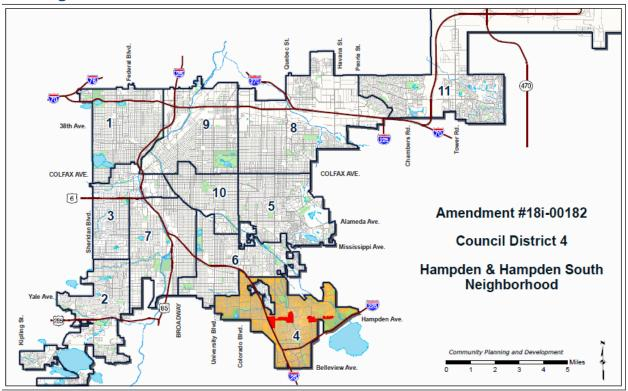
Application Sponsor: Councilmember Kendra Black

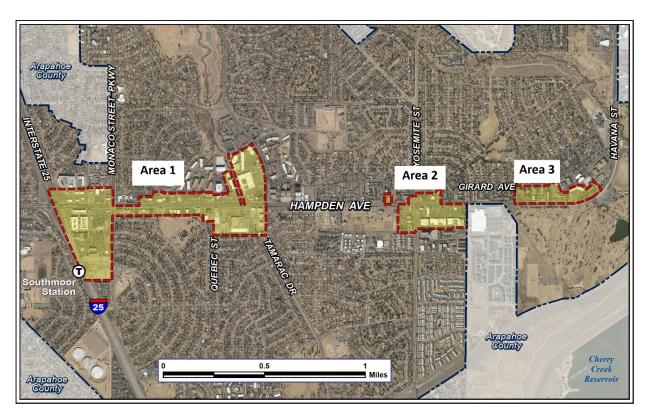
Summary of Rezoning Request

- The proposed rezoning includes many of the properties in Former Chapter 59 and commercial zone districts along East Hampden Avenue in the Hampden and Hampden South neighborhoods. This includes approximately 164 acres north and south of East Hampden Avenue from Interstate 25 to Havana Street.
- The properties included in the rezoning are mostly commercial, office, and retail uses with some multi-unit residential.
- Councilmember Black is requesting to rezone these properties to S-MX-3A and S-MX-5A, which will lead to improved design outcomes with decreased setbacks and greater build-to requirements.



Existing Context





The subject properties are located along East Hampden Avenue in the Hampden and Hampden South neighborhoods between Interstate 25 and Havana Street. The East Hampden Avenue corridor is characterized by mostly commercial uses and transitions to both multi-unit and single-unit residential uses north and south of the commercial corridor. The block patterns are generally curvilinear without alley access. The E, F, and H light rail lines serve the Southmoor RTD Transit Station at Interstate 25 and East Hampden Avenue. Additionally, Bus Routes 105 and 35 service along Hampden Avenue with 15-minute and one-hour headways, respectively.

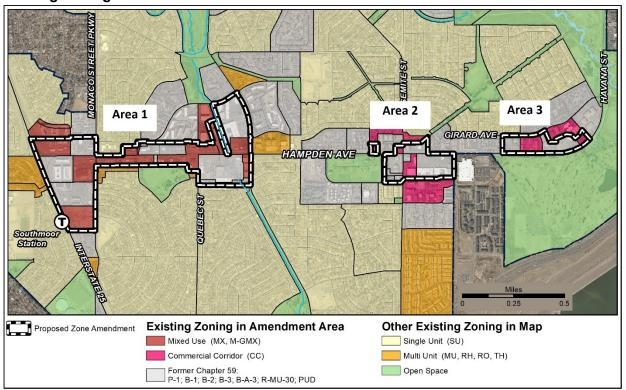
A table summarizing the existing context proximate to the subject sites is attached at the end of this report (see Attachment 2 Existing Context Table – Subject Properties and Attachment 3 Existing Context Table – Surrounding Properties).

1. Large Development Review

This rezoning application was reviewed by the Development Review Committee (DRC) to determine if the proposal would be subject to the Large Development Plan (LDR) process outlined in Section 12.4.12 of the Denver Zoning Code (DZC) and require the creation of a Large Development Framework (LDF).

After review, it was determined that the project would not be subject to LDR review because there is no specific development concept for this legislative map amendment proposal, no adopted plan recommends use of the LDR process for this proposal, and no infrastructure network or system improvements are anticipated at this time.

2. Existing Zoning



Area 1:

- S-MX-5, UO-1, UO-2: This is a mixed-use district in the Suburban neighborhood context
 that is "intended to promote safe, active, pedestrian-scaled, diverse areas" while
 contributing positively to surrounding residential neighborhoods (DZC 3.2.4.1). The SMX-5 district allows the Shopfront building form and the Drive Thru Services and Drive
 Thru Restaurant building forms on certain lots. A maximum of 5 stories or 70 feet is
 permitted for the Shopfront building form and 3 stories or 45 feet for the Drive Thru
 building forms.
- R-MU-30: R-MU-30 is a high-density residential district in the Former Chapter 59 zoning code typically found in the center of the city or near activity centers such as near light rail stations. The properties in the R-MU-30 district area also in a Planning Building Group (PBG). The PBG has a gross floor area of 60,200 square feet and a floor area ratio of 1:1.
- B-3: B-3 is a shopping center district in the Former Chapter 59 zoning code which accommodates uses that satisfy household and personal needs of the surrounding residential areas. It has standards comparable to the residential neighborhoods it serves. The area zoned B-3 along South Monaco Street Parkway is in a Planned Building Group that allows for a floor area ratio of .2896:1, a maximum height of 43 feet, 908 parking spaces, and landscaping. The B-3 area along East Hampden Boulevard between South Oneida Street and South Poplar Street is also a part of the PBG which includes specific parking and landscaping for the structures on site. The third B-2 site in area one

- is in the Tiffany Plaza PBG, near the southwest section East Hampden Boulevard and South Tamarac Drive, which includes 215,183 square feet of gross floor area, 1,084 parking spaces, and 1-story buildings.
- S-MX-3: S-MX-3 is a mixed-use district in the Suburban neighborhood context that is "intended to promote safe, active, pedestrian-scaled, diverse areas" while contributing positively to surrounding residential neighborhoods (DZC 3.2.4.1). The S-MX-3 district allows the Shopfront, Drive Thru Services, and Drive Thru Restaurant building forms. However, the Drive Thru building forms would not be permitted on this site because it's located within a ¼ mile of a transit station.
- B-A-3 with Waivers: This district is an Arterial General Business District in the Former
 Chapter 59 zoning code designed to accommodate uses oriented toward the automobile
 and residents of surrounding neighborhoods. Upon rezoning, the property owner
 waived the right to establish a truck rental service or motor bike rental service as
 accessory to a gas filling station and all trailer rental service, construct a structure above
 35 feet, and all signs shall be in accordance with City and County of Denver Ordinances
 and not revolve, flash, or scintillate.
- S-MX-2: S-MX-2 is a mixed-use district in the Suburban neighborhood context that is
 "intended to promote safe, active, pedestrian-scaled, diverse areas" while contributing
 positively to surrounding residential neighborhoods (DZC 3.2.4.1). The S-MX-2 zone
 district allows the Drive Thru Services, Drive Thru Restaurant, General, and Shopfront
 building forms. A maximum 2 stories or 30 feet is permitted for all permitted primary
 building forms.
- B-1: The B-1 district is a limited office district in the Former Chapter 59 zoning code that provides for services related to dental and medical care for the surrounding residential areas. The first B-1 zoned site is located near East Girard Avenue and South Oneida Street, and it is part of the PBG along East Hampden Avenue between South Oneida Street and South Poplar Street which includes specific parking and landscaping for the structures on the site. The second property within the B-1 district with a PBG is on South Tamarac Drive and allows for 16,820 square feet of gross floor area for two buildings with 35 parking spaces.
- B-3 with Waivers: This district is a shopping center district which accommodates uses that satisfy household and personal needs of the surrounding residential areas. It has standards comparable to the residential neighborhoods it serves. Upon rezoning to B-3, the applicant waived the right to establish uses permitted in the B-3 district except for bank, beauty shop, barber shop, child care center, church, clinic, computer data processing center, dwelling unit, health studio, hearing aid store, laboratory, library, office, optician, savings and loan association, school, and telephone exchange.
- P-1 with Waivers: P-1 is a district in the Former Chapter 59 zoning code that allows offstreet parking, and it requires buffers between the parking use and any residential neighborhood. The waivers include waiving the right to construct any structure or structures and to have noise levels in excess of 112 decibels.
- UO-1: The UO-1 overlay is a use overlay district that allows for adult business uses. All adult business uses must comply with spacing requirements in DZC Section 9.4.4.6.

Area 2:

- S-CC-3x: The S-CC-3x district "applies primarily to auto-oriented arterial street corridors where a building scale of 1 to 3 stories is desired with less intense uses than S-CC-3" (DZC 3.2.3.2.B.). This district allows the Drive Thru Services, Drive Thru Restaurant, and General building forms which do not include build-to requirements and allow parking between the building and the street. A maximum of 3 stories or 45 feet in height is permitted for all of the primary building forms. For more information on the S-CC-3x district see Article 3 of the Denver Zoning Code.
- B-2: B-2 is a Neighborhood Business District in the Former Chapter 59 zoning code that
 is typically small in size and completely surrounded by residential districts. It provides
 retail and personal services that satisfy the daily needs of the neighboring residential
 areas. The PBG located at the southwest corner of East Hampden Avenue and South
 Yosemite Street allows 24,792 square feet of gross floor area with 338 spaces of
 associated parking. A second PBG is located at the northeast corner of East Hampden
 Avenue and South Yosemite Street shows development for two of the four parcels.
 There is a total gross floor area of 10,775 square feet with 83 parking spaces for the two
 parcels that have been developed.
- B-3: This district is a shopping center district in the Former Chapter 59 zoning code and typically larger than the neighborhood business district. The parcel within in the B-3 district is part of a PBG that allows a total floor area of 1,824 square feet, a maximum height of 15 feet, and 12 parking spaces.
- PUD 173: This PUD allows uses permitted in the B-2 district with the addition of an eight-bay self-service car wash. PUD 173 allows the car wash to be a maximum height of 1 story or 18 feet.
- PUD 198: This PUD allows for uses permitted in the B-2 district and a self-service gas station with a food mart and car wash. The maximum height is one story or 19 feet.

Area 3:

- S-CC-3x: The S-CC-3x district "applies primarily to auto-oriented arterial street corridors where a building scale of 1 to 3 stories is desired with less intense uses than S-CC-3" (DZC 3.2.3.2.B.). This district allows the Drive Thru Services, Drive Thru Restaurant, and General building forms which do not include build-to requirements and allow parking between the building and the street. A maximum of 3 stories or 45 feet in height is permitted for all the primary building forms. For more information on the S-CC-3x district see Article 3 of the Denver Zoning Code.
- B-3: B-3 is a shopping center district in the Former Chapter 59 zoning code and typically larger than the neighborhood business district. A PBG covers a portion of the B-3 area and allows for a gross floor area of 40,296 square feet with a floor area ratio of 1:4.2 and 201 parking spaces.
- B-3 with Waivers: This district is a shopping center district in the Former Chapter 59
 zoning code and typically larger than the neighborhood business district. The rezoning
 applicant waived the right to use the site for any use except for the following: eating
 place, floral shop, collection and distribution station for laundry or dry cleaner, hobby
 supply store, office, barber shop, or beauty shop.

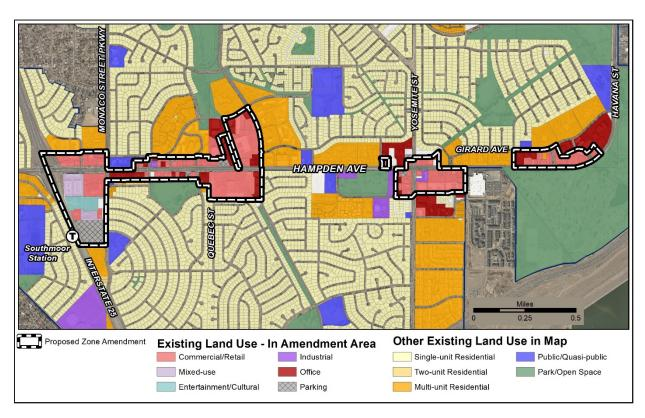
3. View Planes

The Southmoor Park View Plane is applicable to the western-most properties included in the rezoning. The intent of this view plane is to preserve the view of the Rocky Mountains (west of the subject sites) from Southmoor Park (east of the applicable sites) and "no part of any structure within the view plane may exceed an elevation of 5,548 feet above mean sea level plus two feet for each 100 feet that said part of structure is horizontally distant from the reference point" (DRMC Sec. 10-62.5.b). Therefore, the sites within this view plane are subject to maximum height restrictions ranging from 12 feet to 42 feet. However, this view plane does allow for exceptions in allowable height. Any district zoned for business may be built to a height of 42 feet above the natural grade (DRMC Sec. 10-52-5.d.1). Additionally, any current structure that does not comply with the view plane height restrictions may be replaced with its current height and use. The proposed zone districts within the view plane are S-MX-3A and S-MX-5A and have a maximum height of 45 feet and 70 feet, respectively and allow for business uses. The height restrictions in the Southmoor Park View Plane could impact potential development along this portion of the Hamden corridor.

4. Parkway

Monaco Street Parkway is a designated parkway with a 25-foot building setback on both sides of the street. No fences, surface parking, or structures are allowed within the parkway setback.

5. Existing Land Use Map



6. Existing Building Form and Scale (Images obtained from Google Maps)



View facing north on East Hampden Avenue between South Monaco Parkway and South Oneida Street (rezoning to S-MX-3A).



View facing south on East Hampden Avenue between South Yosemite Street and South Boston Street (rezoning to S-MX-5A).



View facing north from East Hampden Avenue between South Dayton Street and South Florence Street (rezoning to S-MX-5A).



View facing south from East Ithaca Place directly south of Area 1 in the subject rezoning.



View facing west on South Dayton Street directly adjacent to Area 2 in the subject rezoning.



View facing south on East Hampden Avenue directly couth of Area 3 in the subject rezoning.

Proposed Zoning

Both proposed zone districts, S-MX-3A and S-MX-5A, are mixed-use districts allowing the General and Shopfront building forms. The minimum primary street setback is 0', and parking is not permitted between the primary street and the building. S-MX-3A and S-MX-5A require a build-to percentage of 60% for the General building form and 75% for the Shopfront building form within a range 0'-20' for the General form and 0'-5' for the Shopfront form. A variety of uses are permitted including residential and commercial. For additional detail of the requested zone district, see DZC Article 3.

Additionally, where applicable, the UO-1 and UO-2 zone districts will be retained as part of this legislative rezoning. The UO-1 overlay is a use overlay district that allows for adult business uses. All adult business uses must comply with DZC spacing requirements in DZC Section 9.4.4.6. The UO-2 overlay district is designated as the Billboard Use Overlay District and allows for "outdoor general advertising devise" signs, also known as "billboards." These advertising devices must comply with the sign standards and limitations in Division 10, DZC Section 10.10.21 and include limitations on minimum separation and distance requirements.

The primary building forms allowed in the existing zone district and the proposed zone district are summarized in an attached table (see Attachments 4, 5, and 6 Primary Building Form Standards in Existing and Proposed Zone Districts Tables for Areas 1, 2, and 3, respectively).

Summary of City Agency Referral Comments

As part of the DZC review process, the rezoning application is referred to potentially affected city agencies and departments for comment. A summary of agency referral responses follows:

Assessor: Approved – No Response

Asset Management: Approved – No Comments

Denver Public Schools: Approved – No Response

Department of Public Health and Environment: Approved – See Comments Below

- 1. EQ concurs with the request and is not aware of environmental concerns on this site that should be considered for this rezoning.
- 2. General Notes: Most of Colorado is high risk for radon, a naturally occurring radioactive gas. Due to concern for potential radon gas intrusion into buildings, DDPHE suggests installation of a radon mitigation system in structures planned for human occupation or frequent use. It may be more cost effective to install a radon system during new construction rather than after construction is complete.
- 3. If renovating or demolishing existing structures, there may be a concern of disturbing regulated materials that contain asbestos or lead-based paint. Materials containing asbestos or lead-based paint should be managed in accordance with applicable federal, state and local regulations.

- 4. The Denver Air Pollution Control Ordinance (Chapter 4- Denver Revised Municipal Code) specifies that contractors shall take reasonable measures to prevent particulate matter from becoming airborne and to prevent the visible discharge of fugitive particulate emissions beyond the property on which the emissions originate. The measures taken must always be effective in the control of fugitive particulate emissions on the site, including periods of inactivity such as evenings, weekends, and holidays.
- 5. Denver's Noise Ordinance (Chapter 36–Noise Control, Denver Revised Municipal Code) identifies allowable levels of noise. Properties undergoing Re-Zoning may change the acoustic environment but must maintain compliance with the Noise Ordinance. Compliance with the Noise Ordinance is based on the status of the receptor property (for example, adjacent Residential receptors), and not the status of the noise-generating property. Violations of the Noise Ordinance commonly result from, but are not limited to, the operation or improper placement of HV/AC units, generators, and loading docks. Construction noise is exempted from the Noise Ordinance during the following hours, 7am–9pm (Mon–Fri) and 8am–5pm (Sat & Sun). Variances for nighttime work are allowed, but the variance approval process requires 2 to 3 months. For variance requests or questions related to the Noise Ordinance, please contact Paul Riedesel, Denver Environmental Health (720-865-5410).

Denver Parks and Recreation: Approved – No Comments

Public Works – R.O.W.- City Surveyor: Approved – No Comments

Development Services – Project Coordination: Approved – No Response

Development Services - Fire Protection: Approved – No Response

Development Services – Transportation: Approved – No Response

Development Services- Wastewater: Approved – No Response

Public Review Process

Date

CPD informational notice of receipt of the rezoning application to all affected members of City Council, registered neighborhood organizations, and property owners:	5/18/2020
Property legally posted for a period of 15 days and CPD written notice of the Planning Board public hearing sent to all affected members of City Council, registered neighborhood organizations, and property owners:	11/3/2020

Denver Planning Board voted unanimously to recommend approval:	11/18/2020
CPD written notice of the Land Use, Transportation and Infrastructure Committee meeting sent to all affected members of City Council and registered neighborhood organizations, at least ten working days before the meeting:	11/27/2020
Land Use, Transportation and Infrastructure Committee of the City Council moved the bill forward:	12/8/2020
Property legally posted for a period of 21 days and CPD notice of the City Council public hearing sent to all affected members of City Council and registered neighborhood organizations:	12/28/2020
City Council Public Hearing:	1/19/2021

- **Registered Neighborhood Organizations (RNOs):** To date, staff has received no comment letters from Registered Neighborhood Organizations.
- Other Public Comment: To date, staff has received no other public comment letters.

Criteria for Review / Staff Evaluation

1. Consistency with Adopted Plans

City Council may approve a legislative map amendment if the proposed rezoning complies with the specified criteria found in Denver Zoning Code Section 12.4.10.7, "the proposed official map amendment is consistent with the City's adopted plans, or the proposed rezoning is necessary to provide land for a community need that was not anticipated at the time of the adoption of the City's plan."

DZC Section 12.4.10.7

- 1. Consistency with Adopted Plans
- 2. Uniformity of District Regulations and Restrictions
- 3. Public Health, Safety and General Welfare

The following adopted plans currently apply to this property:

- Denver Comprehensive Plan 2040
- Blueprint Denver (2019)

Comprehensive Plan 2040

The proposed legislative rezoning is consistent with many of the adopted *Denver Comprehensive Plan 2040* goals and strategies. The following goals apply from the Equitable, Affordable and Inclusive vision element:

• Equitable, Affordable and Inclusive Goal 1, – Ensure all Denver residents have safe, convenient and affordable access to basic services and a variety of amenities (p. 28).

• Equitable, Affordable and Inclusive Goal 7, Strategy B – Prioritize infrastructure improvements that allow for residents of all abilities to access and live in any neighborhood (p.30).

The proposed map amendment will further the *Comprehensive Plan 2040's* Equitable, Affordable and Inclusive Goal to ensure all Denver residents have safe, convenient and affordable access to basic services and a variety of amenities. The S-MX-3A and S-MX-5A zone districts allow for a variety of uses including public services, cultural, commercial, and residential uses. The list of permitted uses will provide basic services and amenities to the residents in the surrounding neighborhoods. In addition, the design standards in the proposed districts will promote greater walkability and accessibility to the uses established along the East Hampden Avenue corridor. The rezoning is, therefore, consistent with the above strategy in the Equitable, Affordable and Inclusive vision element.

The following goals and strategies apply from the Strong and Authentic Neighborhoods vision element:

- Strong and Authentic Neighborhoods Goal 1, Strategy A Build a network of well-connected, vibrant, mixed-use centers and corridors (p.34)
- Strong and Authentic Neighborhoods Goal 1, Strategy C Ensure neighborhoods are safe, accessible and well-connected for all modes (p.34)
- Strong and Authentic Neighborhoods Goal 2, Strategy C Create people-oriented places that embrace community character with thoughtful transitions, aspirational design and an engaging public realm (p. 34).
- Strong and Authentic Neighborhoods Goal 2, Strategy D Use urban design to contribute to economic viability, public health, safety, environmental well-being, neighborhood culture, and quality of life (p. 34).

This proposed rezoning to S-MX-3A and S-MX-5A is consistent with the abovementioned Strong and Authentic Neighborhoods goals to create people-oriented places that embrace community character with thoughtful transitions, aspirational design and an engaging public realm. The proposed zone districts design standards for transparency, active use, reduced visibility of parking and building entrance locations enable the creation of an active and human-scaled experience at the street level. The application is consistent with the strategies in the Strong and Authentic Neighborhoods vision element.

Similarly, the proposed legislative rezoning meets the following strategies in the Environmentally Resilient vision element:

- Environmentally Resilient Goal 8, Strategy A Promote infill development where infrastructure and services are already in place (p.54).
- Environmentally Resilient Goal 8, Strategy C Focus growth by transit stations and along highand medium- capacity transit corridors (p. 54).

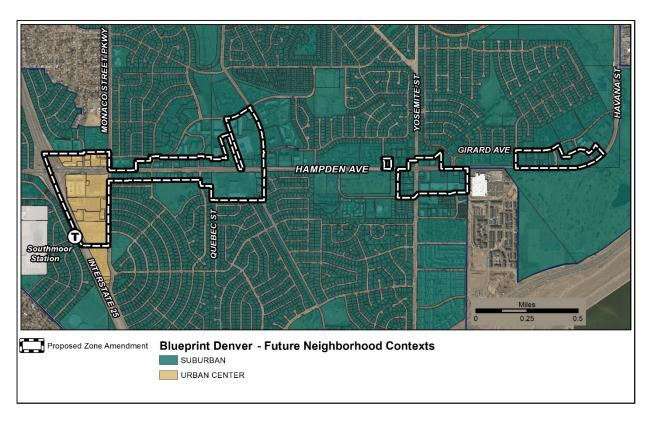
Moreover, the proposed legislative rezoning will promote high quality mixed-use development at infill locations where infrastructure is already in place. Portions of the requested rezoning areas currently have Former Chapter 59 zone districts and by rezoning out of Former Chapter 59 to the S-MX-3A and S-MX-5A zone districts, the city is enabling mixed-use development with better design standards and a variety of uses which allow for residents to "live, work and play" in the same area, which reduces resource consumption. Additionally, the proposed legislative rezoning to S-MX-3A and S-MX-5A is

consistent with *Comprehensive Plan 2040's* strategy of focusing growth near transit stations and along high and medium-capacity transit corridors. The subject area contains the Southmoor RTD Station Area, as well as Hampden Avenue from Interstate 25 west to Galena Street which is designated as a transit priority street-speed and reliability corridor. These transit priority areas "benefit from investments, such as transit-priority signals, which make transit faster and more reliable in mixed traffic lanes" (*Blueprint Denver*, p. 176). The S-MX-3A and S-MX-5A zone districts feature transit-supportive uses and more pedestrian-friendly design standards, promoting infill, growth and activation in and around the Southmoor RTD Station Area and the East Hampden Avenue corridor.

Blueprint Denver

Blueprint Denver is Denver's citywide, long range, land use and transportation plan, adopted by City Council in 2019 as a supplement to Comprehensive Plan 2040. The area of the proposed rezoning is predominantly identified as a Community Corridor in the Suburban Context, which are described as pedestrian-oriented, transit-supported community destinations where the plan recommends focusing growth over the next 20 years. The proposed rezoning will promote development that supports the complete neighborhood and transportation network vision in Blueprint Denver, including neighborhood context, place, street type and growth guidance.

Blueprint Denver Future Neighborhood Context



The proposed legislative rezoning area is predominantly within the Suburban neighborhood context. Blueprint Denver describes the Suburban neighborhood context as areas that, "represent(s) the most

varied development in Denver's neighborhoods. Homes in this context are largely single unit but can also include higher intensity residential. Commercial development is focused along main corridors and centers bordering residential areas. Although this context is more auto-oriented than others, there should still be quality multimodal connectivity. The aspiration of the suburban context in Denver is different than traditional suburban development of the past. Especially compared to other parts of the metro area, Denver's suburban areas are still more urban in nature and suburban places should reflect that" (p. 189).

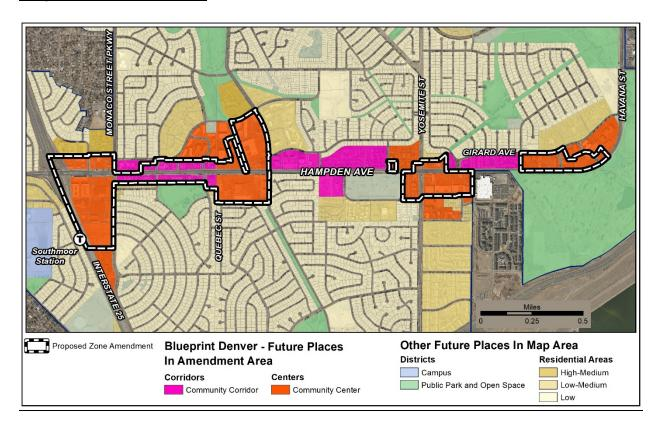
The request to rezone the subject areas to the S-MX-3A and S-MX-5A districts will implement the aspirational vision of the suburban context in that the proposed districts are more urban in nature and the design standards support a vibrant, walkable area. The proposed rezoning is consistent with the overall intent of the neighborhood contexts map and the plan.

Additionally, it should be noted that the westernmost portion of the proposed legislative rezoning area is shown in *Blueprint Denver* to be within the Urban Center neighborhood context primarily due to its proximity to the Southmoor light-rail station adjacent to Interstate 25. *Blueprint Denver* describes the Urban Center neighborhood context as "dense and vibrant areas that support residents and visitors. This context contains high intensity residential and significant employment areas. Development typically contains a high mix of uses, with good street activation and connectivity. Residents living in this context are well served by high-capacity transit and have access to ample amenities and entertainment options" (p. 251).

The request of this legislative rezoning is to rezone the entirety of the area into the suburban context. *Blueprint Denver* offers the following guidance for such request stating, "when a new zone district is proposed for a site, the neighborhood contexts map and description should be used to guide which zone districts are appropriate. The mapping of neighborhood context is at the citywide scale, so the boundaries of the contexts may be interpreted with limited flexibility if the request furthers the goals of Blueprint Denver and is consistent with the overall intent of the neighborhood contexts map" (p. 66).

The request to rezone the Southmoor station area to a Suburban neighborhood context where the context is mapped as Urban Center is consistent with the intent of the plan as the district still allows for a broad mix of uses and allowable building forms that contribute to a high level of street activation. The proposed S-MX-3A and S-MX-5A districts will implement a vibrant, walkable area as envisioned with the Urban Center future context. The proposed rezoning is consistent with the overall intent of the neighborhood contexts map and *Blueprint Denver*.

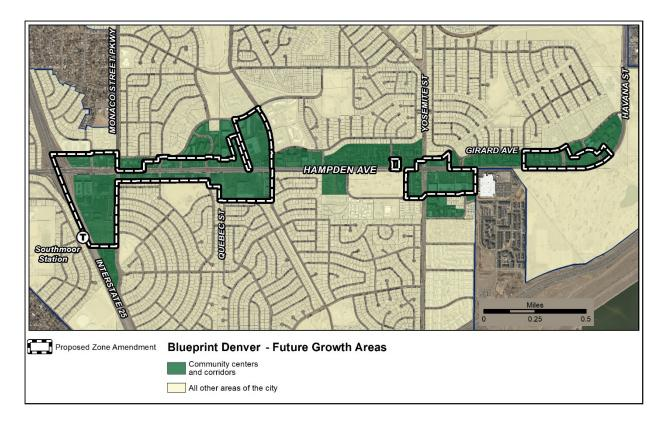
Blueprint Denver Future Places



The proposed rezoning area is designated as a mixture of Community Center and Community Corridor in the Suburban Context, and the western portion between Interstate 25 and South Monaco Street (Southmoor Station area adjacent to Interstate 25) as a Community Center within the Urban Center context. *Blueprint Denver* describes the Urban Center context as a having development that "typically contains a substantial mix of uses, which good street activation and connectivity. Residents living in this context are well served by high-capacity transit and access to ample amenities and entertainment options" (p. 252). *Blueprint Denver* describes a Suburban Community Center as, "[having] an active street level presence and provide a mix of uses...heights are generally up to 5 stories" (p.194). Community Corridors are described where "buildings have a distinctly linear orientation but may provide an opportunity for infill in large setbacks that area result of historic suburban development. Heights are generally up to 5 stories" (p.196).

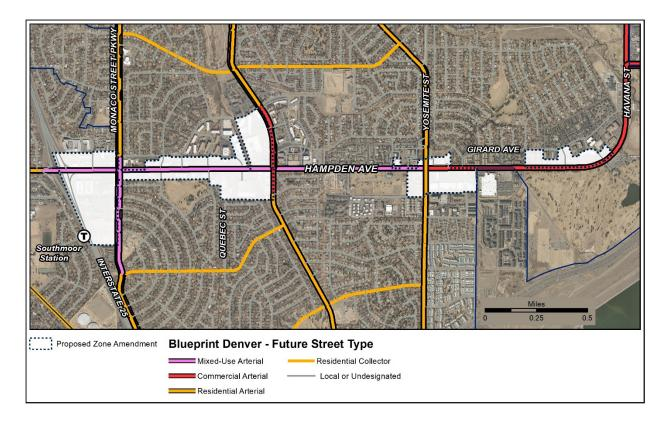
The proposed S-MX-3A and S-MX-5A districts are consistent with the height guidance as well as the Community Center and Corridor Future Places description because they allow for a variety of office, commercial and residential uses with design standards that require buildings to be placed closer to the street thus enabling an active street level presence.

Growth Strategy



Blueprint Denver's growth strategy map is a version of the future places map, showing the aspiration for distributing future growth in Denver (p. 51). The subject properties are part of the "Community Centers and Corridors" growth area. These areas anticipate 20% of new employment growth and 25% of new housing growth in the city by 2040 (p. 51). Community Centers and Corridors are "where underutilized infill redevelopment sites can be repurposed" (p. 48-49). The proposed map amendment to S-MX-3A and S-MX-5A will focus pedestrian-oriented, mixed-use growth to an area where it has been determined to be most appropriate. Therefore, the requested zone districts are consistent with the Blueprint Denver Growth Strategy.

Future Street Types



In *Blueprint Denver*, street types work together with the future place to evaluate the appropriateness of the intensity of the adjacent development (p. 67). East Hampden Avenue (from Interstate 25 moving east to Yosemite Street) and South Monaco Street are classified as Mixed-Use Arterials. Arterial streets are designed for the highest amount of through movement and the lowest degree of property access. Streets designated as "mixed-use" provide a "varied mix of uses including retail, office, residential and restaurants. Buildings are pedestrian-oriented, typically multi-story, usually with high building coverage with a shallow front setback" (p. 159).

East Hampden Avenue (from Yosemite moving east to Havana Street), Tamarac Drive, and Havana Street are designated as Commercial Arterials. According to *Blueprint Denver*, "commercial streets typically contain commercial uses including shopping centers, auto services and offices. Buildings are often set back with on-site parking" (p. 159).

Yosemite Street is designated as a Residential Arterial, which contemplates "primarily residential uses, but may also include schools, civic uses, parks, small retail nodes and other similar uses. Buildings on residential streets usually have a modest setback. The depth of the setback varies by neighborhood context" (p. 160).

The proposed S-MX-3A and S-MX-5A zone districts are consistent with the Future Street Types designation as they allow for a variety of commercial and some residential uses and the sites are generally served by arterial and collector streets.

Other Applicable Blueprint Denver Policy Recommendations and Strategies

Blueprint Denver provides recommendations related to properties that retained zoning from the Former Chapter 59 zoning code.

• Land Use & Built Form General, Policy 3, Strategy A – "Rezone properties from the Former Chapter 59 zoning code so that the entire city is covered by the DZC, including continuing to incentivize owners to come out of the old code" (p. 73).

The proposed legislative rezoning encompasses properties with former Chapter 59 zoning that will be rezoned to S-MX-3A or S-MX-5A, which are standard zone districts in the Denver Zone Code and are consistent with *Blueprint Denver*.

Blueprint Denver encourages legislative rezonings as a vehicle to implement the Plan's goals.

• Land Use & Built Form General, Policy 11, Strategy A – "Prioritize larger-scale, legislative rezonings over site-by-site rezonings to implement plan recommendations and to achieve citywide goals, including equity goals" (p. 79).

This legislative rezoning will implement *Blueprint Denver's* design goals for Suburban areas on a larger-scale consistent with this strategy.

Additionally, *Blueprint Denver* encourages better design outcomes for suburban and urban edge contexts:

• Land Use & Built Form Design Quality & Preservation, Policy 5 – "Create design outcomes in suburban and urban edge contexts that promote active, pedestrian-friendly places" (p. 103).

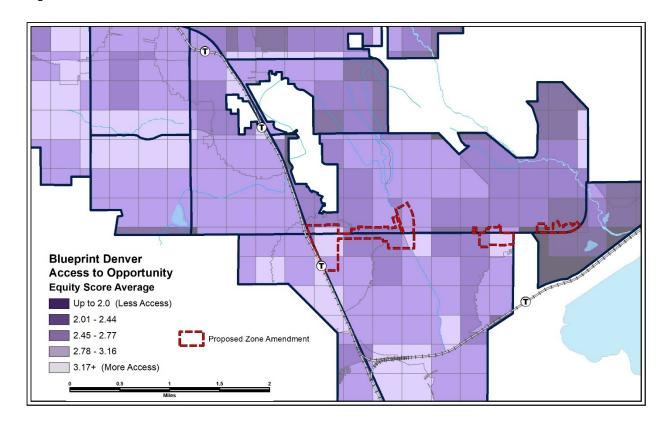
The proposed zone districts, S-MX-3A and S-MX-5A, have setbacks and build-to requirements that require buildings to be closer to the street and do not allow parking between the primary street and the building. This will help create pedestrian-friendly places along East Hampden Avenue and within the Suburban neighborhood context.

Equity Concepts

Blueprint Denver contains three equity concepts to help guide change to benefit Denver residents and visitors. Each equity concept has associated measurements to help inform considerations for large-scale city-led map amendments along with other implementation actions.

Access to Opportunity

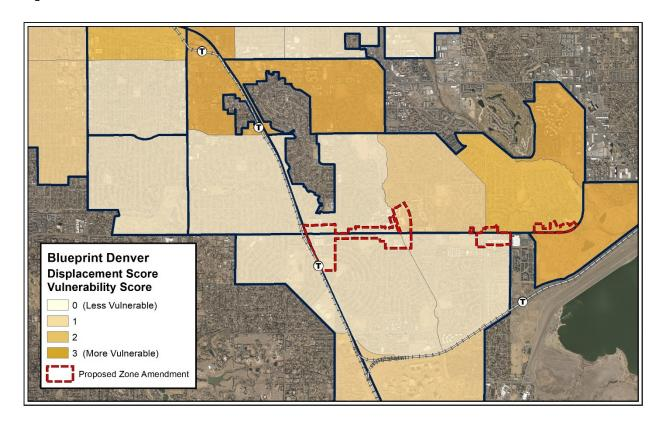
The basis for measuring access to opportunity is a composite of the neighborhood equity index developed by Denver's Department of Public Health and Environment, proximity to high-capacity and frequent transit, and access to centers and corridors. Access to opportunity helps us to consider if we are making progress towards achieving the vision for complete neighborhoods across the city.



Overall, the subject sites have an average score for the Access to Opportunity concept ranging from two to four out of a total of five possible points. The proposed S-MX-3A and S-MX-5A zone districts are mixed-use, pedestrian-oriented districts that help improve the area's walkability through enhanced building siting standards. Therefore, the proposed rezoning will not only encourage walkability in the area, but it will increase and strengthen equitable access to several goods and services along East Hampden Avenue. It's important to note that although this legislative rezoning may not create direct impacts that result in an improvement of these indicators, enhancement of built form standards will promote better health outcomes and facilitate improved redevelopment outcomes.

Vulnerability to Displacement

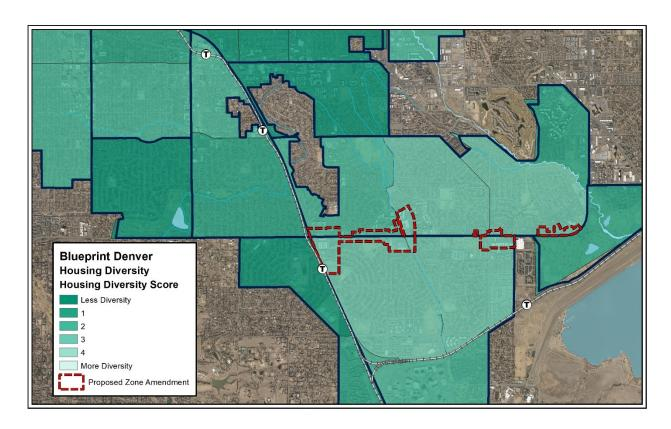
The basis for measuring vulnerability to displacement is the vulnerability to displacement index developed by the Denver Economic Development and Opportunity office. This combines data from median household income, percentage of people who rent housing, and percent of population with less than a college degree. This concept is used to stabilize "residents and businesses who are vulnerable to involuntary displacement due to increasing property values and rents" (p. 30).



Most of the properties included in the legislative rezoning application score a zero or a one out of a total of three possible points, making the area not vulnerable or slightly vulnerable to involuntary displacement. Only two of the census tracts scored a two out of three making those areas "somewhat vulnerable to displacement". These areas are the segment of the rezoning north of East Hampden Ave, between South Dayton Street and just west of South Galena Street. This area is more vulnerable to displacement because it has a larger percentage of residents with less than a college degree, as well as a lower median household income compared to Denver as a whole. Rezoning the subject properties to S-MX-3A and S-MX-5A is not anticipated to increase a resident's vulnerability to involuntary displacement along the East Hampden Avenue corridor because it is targeted at rezoning existing commercial properties to allow for better design outcomes and pedestrian accessibility. Generally, the proposed rezoning will not increase height entitlement for these properties and as such, is not anticipated to significantly increase property values. Therefore, the rezoning will maintain the existing metrics, especially for the most vulnerable parts of the corridor as mentioned above. Staff finds that this rezoning application will not have a negative impact on this measurement and that no housing or business will be displaced as a result.

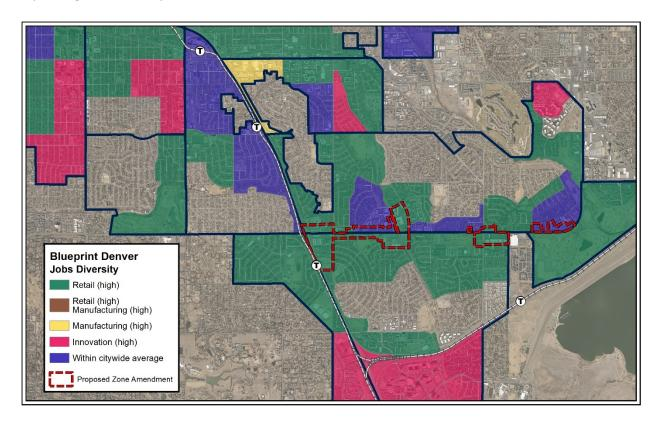
Expanding Housing and Jobs Diversity

As a *Blueprint Denver* Equity Concept, housing diversity refers to an area being able to offer residents a variety of housing options to accommodate households of different ages, sizes and incomes. The housing diversity map combines census tract-level data measuring the percentage of middle-density housing (housing with 2-19 units), home size diversity, ownership vs. rental, housing costs and the number of income-restricted units.



On a scale from zero to five (with five being the most diverse), most census tracts included in the legislative rezoning scored a three which equates to "somewhat diverse". The proposed rezoning to S-MX-3A and S-MX-5A is targeted for existing commercial properties along East Hampden Avenue, and it should not change the existing metrics because it is meant to improve design outcomes and pedestrian infrastructure along the East Hampden Avenue corridor. However, the metrics associated with housing diversity could improve if redevelopment were to occur and include residential development. Multi-unit residential uses are permitted in the S-MX-3A and S-MX-5A districts and could improve the diversity of renters-to-owners, for example. Staff finds that this rezoning application will not have a negative impact on housing diversity.

Expanding Jobs Diversity



Access to a range of quality jobs enables people of different incomes and education levels to find employment and wealth building opportunities. To measure jobs diversity, the city looks at the number of jobs available and how the variety of these jobs compares to the variety of jobs citywide.

Generally, the subject properties along East Hampden Avenue are dissimilar to the city's overall job mix as there is more of an emphasis here on retail (shown in green). One exception would be the northwest corner of East Hampden Avenue and South Yosemite Street, as well as the properties located north of East Hampden Avenue and east of South Dayton Street. These areas have a job mix that is similar to the city's overall job mix (purple on map). While it is expected that some areas of the city will have more jobs than others or more prevalent job types, such as retail, patterns of predominant job types suggest that these areas may benefit from other job types so that residents in that area have additional options if there is a slowdown in retail sales. The S-MX-3A and S-MX-5A allow for a variety of commercial uses such as office, which could promote more innovation jobs and strengthen the overall job mix of the area. Staff finds that, on balance, this rezoning application will have a positive impact on the area's jobs diversity.

2. Uniformity of District Regulations and Restrictions

The proposed official map amendment results in regulations and restrictions that are uniform for each kind of building throughout each district having the same classification and bearing the same symbol or designation on the official map, but the regulations in one district may differ from those in other districts (DZC 12.4.10.7.B).

The proposed map amendment would rezone all properties within the defined area currently zoned S-MX-3, S-MX-5, and Former Chapter 59 to either S-MX-3A or S-MX-5A and would thus result in uniform regulations across the area with regards to the individual zone district. No waivers or conditions are requested.

3. Public Health, Safety and General Welfare

The proposed legislative rezoning furthers the public health, safety and general welfare of the City (DZC 12.4.10.7.C).

The City of Denver has adopted multiple plans in the interest of public health, safety and the general welfare including *Comprehensive Plan 2040* and *Blueprint Denver*. As described in detail above, the legislative rezoning furthers the goals, policies and strategies in these City plans, and through implementation furthers the health, safety and welfare of the City. Moreover, bringing the properties with Former Chapter 59 zoning into the Denver Zoning Code furthers the general welfare of the city and implements *Blueprint Denver's* goals to "Rezone properties from the Former Chapter 59 zoning code so that the entire city is covered by the DZC" (p. 73). The proposed zone districts will apply current, form-based zoning code standards, ensuring quality development appropriate for the surrounding neighborhoods.

In addition to furthering the public health and safety by implementing the City's adopted plans, the proposed rezoning furthers the general public health, safety and welfare of Denver residents, land owners and businesses by implementing zone districts that contain enhanced design standards that reinforce the desired character of the East Hampden Avenue corridor and encourage better built form outcomes fostering a more pedestrian-oriented character.

Attachments

- 1. Application
- 2. Existing Context Table Subject Properties
- 3. Existing Context Table Surrounding Properties
- 4. Primary Building Form Standards in Existing and Proposed Zone Districts Table Area 1
- 5. Primary Building Form Standards in Existing and Proposed Zone Districts Table Area 2
- 6. Primary Building Form Standards in Existing and Proposed Zone Districts Table Area 3



REZONING GUIDE

Proposal Page 1 of 2

Zone Map Amendment (Rezoning) - Legislative Rezoning Proposal

PROPERTY OWNER	INFORMATION	REPRESENTATIVE	*							
Property Owner Name	See Attached			Representative Name	Councilmember Kendra Black					
Address	See Attached			Address	8540 S. Poplar St., Suite 1000					
City, State, Zip				City, State, Zip	Denver, CO 80237					
Telephone				Telephone	(720)- 337-4444					
Email				Email	Kendra.Black@denvergov.org					
SUBJECT PROPERTY	/ INFORMATION									
Location (address and/or b	ooundary description):	See at	ttad	ched						
Assessor's Parcel Numbers	:	See atta	ee attached							
Area in Acres or Square Fe	et:	160.78 ac	160.78 acres							
Current Zone Districts:			MX-5 UO-1, UO-2, S-MX-5, S-MX-3, B-3, B-3 with waivers, R-MU-30, S-MX-2, B-1, -1 waivers, B-2, S-CC-3X, PUD 173, PUD 198							
PROPOSAL										
Proposed Zone Districts:		S-MX-3A, S	(-3A, S-MX-5A, S-MX-5 UO-1, UO-2							
REVIEW CRITERIA										
General Review Criteria: The proposal must comply with all of the general review criteria DZC Sec. 12.4.10.13	plans, Please provide an attachment a those plan recommendations; o munity need. Uniformity of District Reg tions and restrictions that sification and bearing the may differ from those in c	escribing re r, describe h ulations an are uniforr same syml other distric								
	Public Health, Safety and safety, and general welfar			re: The proposed official	map amendment furthers the public health,					

Last updated: June 20, 2014

Return completed form to rezoning@denvergov.org



City and County of Denver

3540 S. Poplar St., Suite 100 Denver, CO 80237 p: 720.337.4444 kendra.black@denvergov.org

April, 2020

Courtney Levingston
Senior City Planner
Community Planning & Development
City & County of Denver

Delivered via email

Dear Courtney,

Thank you for your time and efforts working on the rezoning for East Hampden Avenue in my southeast Denver council district. I have long advocated for improvements on Hampden that will improve the walkability, aesthetics, scale and development in the area. This proposed rezoning is just one step in those efforts.

Hampden Avenue, as you know, is an automobile-oriented state highway. It functions well for cars moving east and west but is inhospitable for pedestrians, cyclists and people using assistive devices. Most of the development along Hampden is late 20th century retail and office with much of the land used for parking. Parking lots, in fact, dominate the landscape. Residential neighborhoods that include multi-family as well as suburban single unit homes are adjacent to the commercial development yet the area remains mostly unwalkable. Because of the automobile-focused land-use, most people drive short distances rather than walk.

The Southmoor Light Rail Station is part of the area proposed for the rezoning. The station itself has around 800 parking spots. Additionally, there are another 1,500 or so parking spots in the adjacent retail center which includes a movie theater, dentist office, motel, Chili's and a 1960s strip mall anchored by a King Soopers and gas station. Shoppers and transit users mostly drive and park their cars.

My District 4 team and I have engaged in multiple efforts with community members to learn and discuss what they'd like to see in the Southmoor Station area. Overwhelming residents agree that they'd like to see new walkable mixed-use development that activates the area. They also strongly conveyed that they don't want tall buildings like what they see at the nearby Belleview Station. A Southmoor view plane ordinance does restrict building heights. So, despite the fact that a variety of zone districts in the area currently allow for taller buildings, the view plane prevents them. Because of the view plane, the community's desire to limit height, and consistency with the overall proposal, S-MX-5A is appropriate here.

In addition to community engagement around the Southmoor station area, we've also worked with Public Works (now DOTI) to engage residents in a Hampden Corridor Study. Based on community input, the Study made a number of recommendations including making the corridor more walkable and safer.

Some of the recommendations have been implemented including construction of medians and crosswalks.

In addition to the multiple Hampden and Southmoor community meetings held in 2016-2018, further outreach was done in 2019 specific to this rezoning proposal including:

- Mailed notifications to all property owners and businesses
- Hampden Rezoning "station" at District 4 October 2019 Town Hall staffed by CPD
- Distribution of informational fliers at libraries and Eisenhower Recreation Center
- Emailed notifications to all area HOAs and RNOs of the proposal and invitation to November
 2019 Hampden Rezoning community meeting
- My attendance at neighborhood meetings including Southmoor Park East, Southmoor Park West, Southmoor Business Association, Hutchinson Hills & Willow Point and Hampden Heights
- Extensive social media outreach and invitation to November 2019 Hampden Rezoning community meeting
- Extensive notification via monthly District 4 e-newsletter about the proposal and invitation to November 2019 Hampden Rezoning community meeting

This rezoning request is the result of community input to make Hampden and the Southmoor Station area more walkable and safer, and to help guide future development to be more aesthetically-pleasing and more human-scaled. The S-MX-5A and S-MX-3A districts will activate the street by requiring street-facing front doors, transparency, design standards and parking in the back.

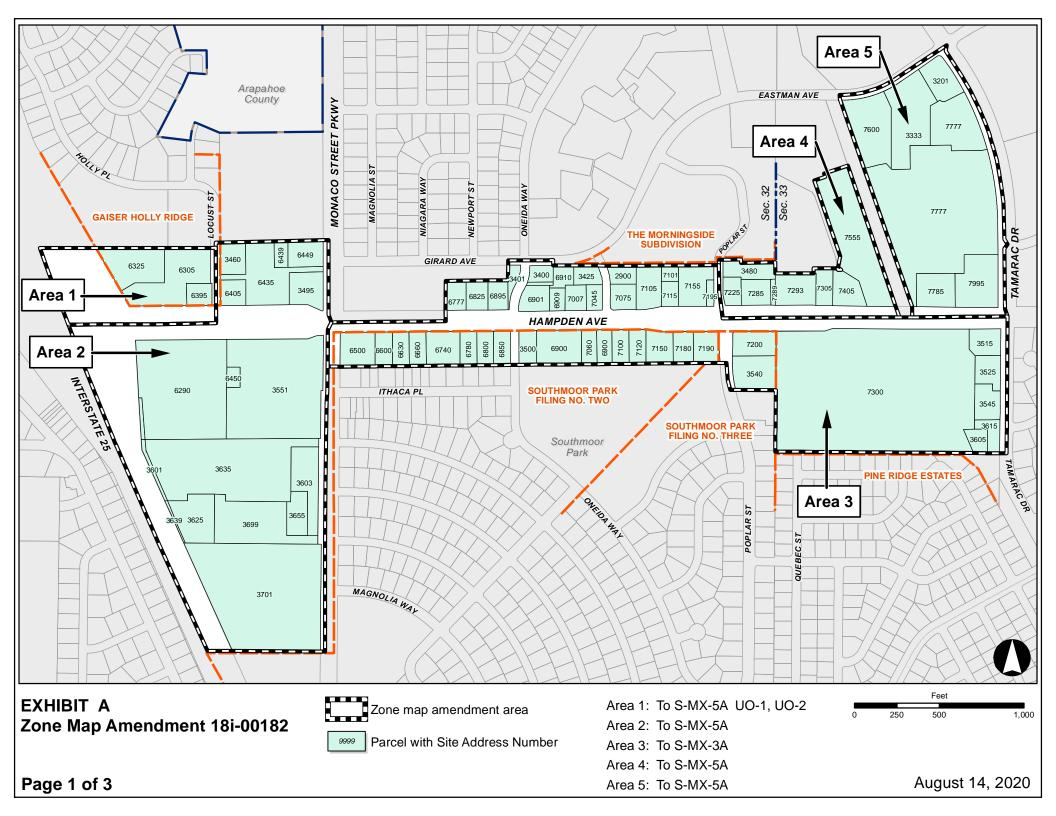
While the proposal is not a significant change, it does create uniformity and will result in improved future development and multimodal opportunities. To date, I have not heard any concerns or opposition to this request.

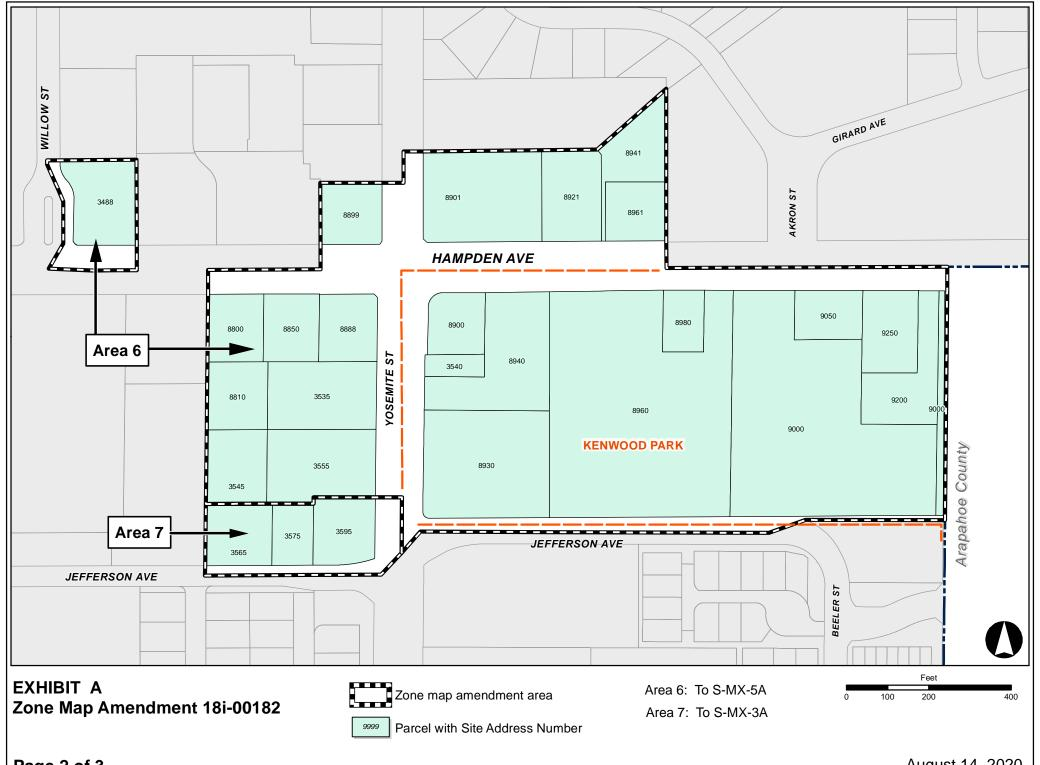
Thank you, again, Courtney. Please let me know if there is anything I can do it assist in moving this forward.

Sincerely,

Councilwoman – District 4

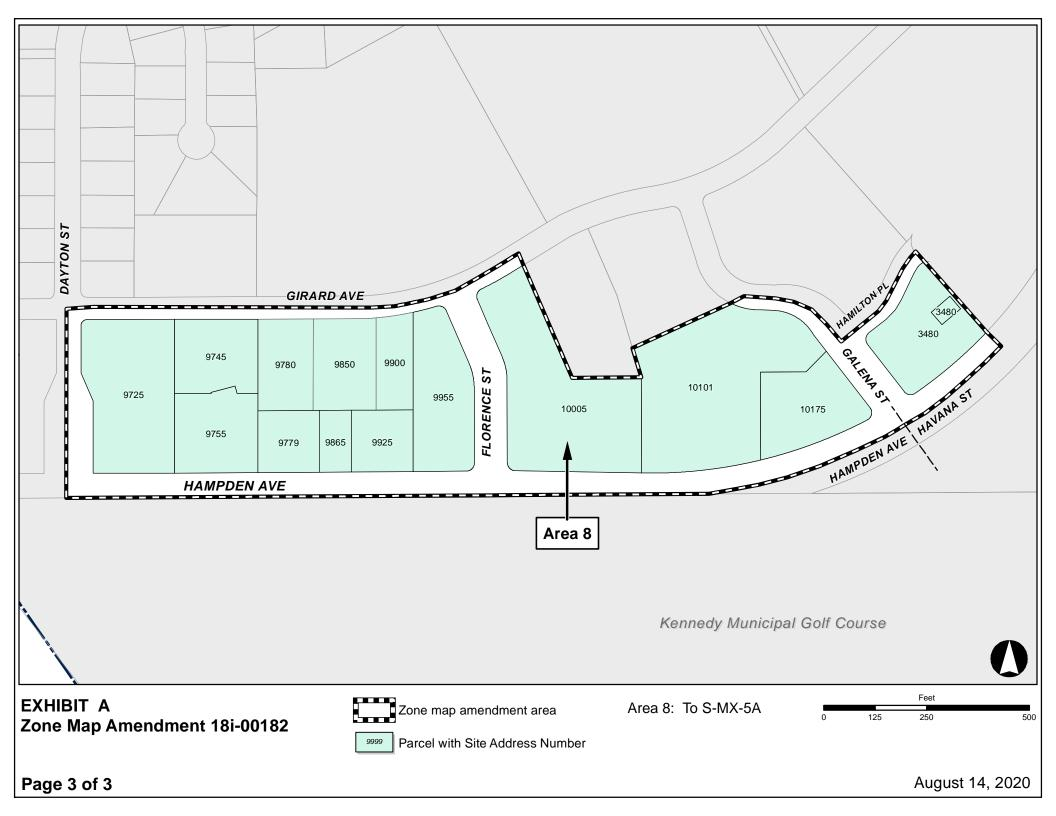
Denver City Council





Page 2 of 3

August 14, 2020



						a:.						Proposed
			Owner	Owner	67	Site		6		Current Zone	Exhibit	Zone
Owner Name	Owner Address	Owner City	State	Zip	Site Address	Number		Street	Use	District	Area	District
REDSTONE TAMARAC	7535 E HAMPDEN	D = 1 11 / E D		80231-	7600 5 5467744414145	7600	L	5 A C T A A A A	055105 01 00	D 0	_	
PLAZA III LLC	AVE STE 110	DENVER	СО	4840	7600 E EASTMAN AVE	7600	E	EASTMAN	OFFICE BLDG	B-3	5	S-MX-5A
3480 SOUTH GALENA	390 UNION BLVD			80228-								1
LLC	STE 540	LAKEWOOD	СО	1557	3480 S GALENA ST	3480	S	GALENA	SHOPPETTE	S-CC-3X	8	S-MX-5A
3480 SOUTH GALENA	390 UNION BLVD			80228-	3480 S GALENA ST							ĺ
LLC	STE 540	LAKEWOOD	CO	1557	APPRX	3480	S	GALENA	SHOPPETTE	S-CC-3X	8	S-MX-5A
BLUE SKY REAL ESTATE				80231-					CARWASH			1
LLC	WAY	DENVER	CO	3476	6910 E GIRARD AVE	6910	E	GIRARD	SMALL-COIN	B-3	3	S-MX-3A
RICE,RICHARD D &	9780 E GIRARD			80231-								1
THERESA L	AVE	DENVER	CO	5080	9780 E GIRARD AVE	9780	E	GIRARD	OFFICE BLDG	S-CC-3X	8	S-MX-5A
	9249 S	HIGHLANDS		80129-					APT MID-RISE>9			ĺ
PIDI PROPERTIES LLC	BROADWAY # 200-	RANCH	CO	5690	9850 E GIRARD AVE	9850	Е	GIRARD	UNT,1-9STY	S-CC-3X	8	S-MX-5A
DENVER VOLUNTEERS									APT LOW-			1
OF AMERICA LIVING				22314-					RISE>9UNT,			1
CENTER INC	1660 DUKE ST	ALEXANDRIA	VA	3473	9900 E GIRARD AVE	9900	Е	GIRARD	WALK-UP	S-CC-3X	8	S-MX-5A
DEPARTMENT OF												
TRANSPORTATION	4201 E ARKANSAS			80222-	6200 E HAMPDEN AVE							1
STATE OF COLORADO	AVE	DENVER	со	3406	MISC	6200	Ε	HAMPDEN	VCNT LAND	R-MU-30	2	S-MX-5A
WINDSOR AT THE	125 HIGH ST STE			02110-	6290 E HAMPDEN AVE -				RETAIL			
DISTRICT LLC	2700	BOSTON	MA	2704	6410	6290	Е	HAMPDEN	W/RESID	R-MU-30	2	S-MX-5A
	5750 DTC PKWY	GREENWOOD		80111-						S-MX-5 UO-1,		S-MX-5A
SAHP LLC	STE 130	VILLAGE	со	5482	6305 E HAMPDEN AVE	6305	E	HAMPDEN	SHOPPETTE	UO-2	1	UO-1, UO-2
	1350 LAKESHORE			75019-					FRANCHISE	S-MX-5 UO-1,		S-MX-5A
J&N DENVER III LLC	DR STE 160	COPPELL	TX	5167	6325 E HAMPDEN AVE	6325	E	HAMPDEN	REST	UO-2	1	UO-1, UO-2
		GREENWOOD		80111-					FRANCHISE	S-MX-5 UO-1,		S-MX-5A
6395 LLC	5330 S FULTON CT	VILLAGE	со	3666	6395 E HAMPDEN AVE	6395	E	HAMPDEN	REST	UO-2	1	UO-1, UO-2
HENRICOLL LLC		DENVER	CO	80202-	6405 E HAMPDEN AVE	6405	E	HAMPDEN	FINANCIAL	B-A-3	2	S-MX-5A
	10 RYE RIDGE PLZ			10573-						B-A-3		
PAJIS CO-DE LLC	STE 200	RYE BROOK	NY	2828	6435 E HAMPDEN AVE	6435	E	HAMPDEN	MINI-DISCOUNT		2	S-MX-5A
PETERSON,GLENN D	3000 S GAYLORD	DENVER	CO	80210-		6439	E	HAMPDEN	RESTAURANT	B-A-3	2	S-MX-5A
PARK HAMPDEN	5995	GREENWOOD	-	80111-	6449 E HAMPDEN AVE -	0.00		TI, AVII BER	11231710101111	B-A-3	_	3 14174 374
PARTNERSHIP	GREENWOOD	VILLAGE	со	4710	6491	6449	E	HAMPDEN	RETAIL, MULTI	WAIVERS	2	S-MX-5A
SOUTHMOOR CENTER	6444 E HAMPDEN	VILLAGE	-	80222-	0-771	0773	-	HAIVII DEIV	SHOPPING	VVAIVENS		2 IVIA JA
CO	AVE STE 350	DENVER	со	7673	6450 E HAMPDEN AVE	6450	E	HAMPDEN	CENTER BLDG	S-MX-5	2	S-MX-5A
CITYWIDE BANK	1301 CENTRAL	DUBUQUE	IA	52001-	6500 E HAMPDEN AVE	6500	E	HAMPDEN	OFFICE BLDG	S-IVIX-5 S-MX-3	3	S-IVIX-3A S-MX-3A
		DOBOQUE	iA.	80224-	0300 L HAWIPDEN AVE	0300	L	HAIVIPUEN	OFFICE BLUG	2-IVIV-2	3	2-IVIV-2H
6620 E HAMPDEN AVE		DENIVED	CO.		CCOO E HANADDEN AVE	6600	-	LIANADDEN	OFFICE BLDC	C MV 2	2	C NAV 2A
LLC OPTIMA	AVE STE 200	DENVER	CO	3045	6600 E HAMPDEN AVE	6600	E	HAMPDEN	OFFICE BLDG	S-MX-3	3	S-MX-3A
	26 DOVAL AND 55	GREENWOOD	60	80111-	CC20 E HANABBEN AVE	6626	L		055165 51 56	C NAV 2	_	C NAV CO
MANAGEMENT LLC	26 ROYAL ANN DR	VILLAGE	CO	1408	6630 E HAMPDEN AVE	6630	E	HAMPDEN	OFFICE BLDG	S-MX-3	3	S-MX-3A

												Proposed
			Owner	Owner		Site				Current Zone	Exhibit	Zone
Owner Name	Owner Address	Owner City	State	Zip	Site Address	Number		Street	Use	District	Area	District
ODEON		GREENWOOD		80111-								
MANAGEMENT LLC	26 ROYAL ANN DR	VILLAGE	СО	1408	6660 E HAMPDEN AVE	6660	Ε	HAMPDEN	OFFICE BLDG	S-MX-3	3	S-MX-3A
BEVANS,LESTER W	6475 E ORCHARD	GREENWOOD		80111-								
FAMILY TRUST	RD	VILLAGE	СО	1557	6740 E HAMPDEN AVE	6740	Ε	HAMPDEN	OFFICE BLDG	S-MX-3	3	S-MX-3A
MCCANN,JAMES P	100 W LIBERTY ST			89501-								
IRREVOCABLE TRUST II	FL 10TH	RENO	NV	1989	6777 E HAMPDEN AVE	6777	Е	HAMPDEN	MEDICAL BLDG	S-MX-2	3	S-MX-3A
70 SQ FT LLC	2332 S JASMINE	DENVER	CO	80222-	6780 E HAMPDEN AVE	6780	E	HAMPDEN	OFFICE BLDG	S-MX-3	3	S-MX-3A
WIRTH HAMPDEN LLC	6800 E HAMPDEN	DENVER	CO	80224-	6800 E HAMPDEN AVE	6800	Е	HAMPDEN	OFFICE BLDG	S-MX-3	3	S-MX-3A
L SQUARED	3991 S ELKHART			80014-								
PROPERTIES LLC	ST	AURORA	со	4112	6825 E HAMPDEN AVE	6825	Е	HAMPDEN	MEDICAL BLDG	S-MX-2	3	S-MX-3A
SOUTHMOUR	6850 E HAMPDEN			80224-								
PROPFESSIONAL BLDG	AVE	DENVER	со	3024	6850 E HAMPDEN AVE	6850	Е	HAMPDEN	MEDICAL BLDG	S-MX-3	3	S-MX-3A
PESTER PLACE LLC	4734 S CLAYTON	ENGLEWOOD	CO	80113-	6895 E HAMPDEN AVE	6895	Е	HAMPDEN	OFFICE BLDG	S-MX-2	3	S-MX-3A
PORTERCARE	9100 E MINERAL			80112-						S-MX-3 and B-		
ADVENTIST HEALTH	CIR	CENTENNIAL	со	3401	6900 E HAMPDEN AVE	6900	Е	HAMPDEN	MEDICAL BLDG	3 WAIVERS	3	S-MX-3A
	7090 E HAMPDEN			80224-								
SOUTH LIGHT LLC	AVE STE D	DENVER	со	3022	6900 E HAMPDEN AVE	6900	Е	HAMPDEN	MEDICAL BLDG	S-MX-3	3	S-MX-3A
		CHERRY HILLS		80113-								
AKRIDGE,C A LTD II	1375 E TUFTS AVE	VILLAGE	со	5901	6901 E HAMPDEN AVE	6901	Е	HAMPDEN	AUTO SERVICE	B-3	3	S-MX-3A
WAXMAN FAMILY	7045 E	_		80224-								
ENTERPRISES LLC	EXPOSITION AVE	DENVER	со	1513	6909 E HAMPDEN AVE	6909	Е	HAMPDEN	RETAIL, MULTI	B-3	3	S-MX-3A
PAI CHUEN REALTY LLC		DENVER	СО	80224-	7007 E HAMPDEN AVE	7007	Е	HAMPDEN	OFFICE BLDG	B-3	3	S-MX-3A
ERICKSON OIL	600 HAMILTON ST			18101-								
PRODUCTS INC	STE 500	ALLENTOWN	PA	2130	7045 E HAMPDEN AVE	7045	Е	HAMPDEN	GAS STATION	B-3	3	S-MX-3A
MCDONALDS CORP				80222-					FRANCHISE			
005/0030	PO BOX 22334	DENVER	со	0334	7075 E HAMPDEN AVE	7075	Е	HAMPDEN	REST	B-3	3	S-MX-3A
PROPERTIES OF	7120 E HAMPDEN			80224-								
HEALING LLC	AVE UNIT B	DENVER	со	3049	7100 E HAMPDEN AVE	7100	Е	HAMPDEN	OFFICE BLDG	S-MX-3	3	S-MX-3A
DANIBEL LLC		DENVER	СО	80224-	7101 E HAMPDEN AVE	7101	Е	HAMPDEN	MISC IMPS-TIE	B-3	3	S-MX-3A
DANIBEL LLC	7105 E HAMPDEN	DENVER	СО	80224-	7105 E HAMPDEN AVE	7105	Е	HAMPDEN	RESTAURANT	B-3	3	S-MX-3A
HOWROYD FAMILY	327 W			91204-								
TRUST	BROADWAY	GLENDALE	CA	1301	7115 E HAMPDEN AVE	7115	E	HAMPDEN	RETAIL, MULTI	B-3	3	S-MX-3A
PARKSIDE	_				-				, -	-		
PROFESSIONAL				80210-	7120 E HAMPDEN AVE				MEDICAL			
PROPERTIES LLLP	1443 S YORK ST	DENVER	со	2410	# 101	7120	E	HAMPDEN	CONDO	S-MX-3	3	S-MX-3A
PROPERTIES OF	7120 E HAMPDEN			80224-	7120 E HAMPDEN AVE				MEDICAL		i i	
HEALING LLC	AVE # 102	DENVER	со	3048	# 102	7120	E	HAMPDEN	CONDO	S-MX-3	3	S-MX-3A
HICKOX,STEVEN W	2680 HAWK	CASTLE ROCK	CO	80104-	7150 E HAMPDEN AVE	7150	E	HAMPDEN	OFFICE BLDG	S-MX-3	3	S-MX-3A
JMCEK LLC		DENVER	CO	80224-	7155 E HAMPDEN AVE	7155	E	HAMPDEN	FRANCHISE	B-3	3	S-MX-3A
NLD HOLDINGS LLC	PO BOX 901	DEERFIELD	IL	60015-	7180 E HAMPDEN AVE	7180	E	HAMPDEN	MISC IMPS-TIE	S-MX-3	3	S-MX-3A

												Proposed
			Owner	Owner		Site				Current Zone	Exhibit	Zone
Owner Name	Owner Address	Owner City	State	Zip	Site Address	Number		Street	Use	District	Area	District
	104 WILMOT RD	DEERFIELD	IL	60015-	7190 E HAMPDEN AVE	7190	E	HAMPDEN	MINI-DISCOUNT	S-MX-3	3	S-MX-3A
RISLEY, ARTHUR E &	4958											
ALICE M REVOCABLE	DIAMONDBACK			80465-								
TRUST	RD	MORRISON	CO	9661	7195 E HAMPDEN AVE	7195	E	HAMPDEN	RETAIL, SINGLE	B-3	3	S-MX-3A
APS&E LLC	50 S STEELE ST #	DENVER	CO	80209-	7200 E HAMPDEN AVE	7200	E	HAMPDEN	OFFICE BLDG	S-MX-3	3	S-MX-3A
BARRON PROPERTY	2367 S			80228-								
HOLDINGS LLC	YOUNGFIELD WAY	LAKEWOOD	CO	4970	7225 E HAMPDEN AVE	7225	E	HAMPDEN	RETAIL, MULTI	S-MX-3	4	S-MX-5A
SUNCOR ENERGY	717 17TH ST STE			80202-								
SALES INC	2900	DENVER	СО	3324	7285 E HAMPDEN AVE	7285	Е	HAMPDEN	GAS STATION	S-MX-3	4	S-MX-5A
	2191 S PLATTE			80223-								
GMC 7289 LLC	RIVER DR	DENVER	со	4015	7289 E HAMPDEN AVE	7289	Е	HAMPDEN	RETAIL, SINGLE	S-MX-3	4	S-MX-5A
JPMORGAN CHASE	1111 POLARIS			43240-					FINANCIAL			
CHASE BANK NA	PKWY	COLUMBUS	ОН	2031	7293 E HAMPDEN AVE	7293	E	HAMPDEN	BLDG	S-MX-3	4	S-MX-5A
AMCAP TIFFANY LLC	333 LUDLOW ST	STAMFORD	СТ	06902-	7300 E HAMPDEN AVE	7300	Е	HAMPDEN	SHOPPING	B-3 and P-1	3	S-MX-3A
	4105 SORRENTO			92121-					MISC. SITE			
TAMARAC PLAZA LLC	VALLEY BLVD	SAN DIEGO	CA	1441	7305 E HAMPDEN AVE	7305	Е	HAMPDEN	IMPROVEMENT	S-MX-3	4	S-MX-5A
	4105 SORRENTO			92121-					MISC. SITE			
TAMARAC PLAZA LLC	VALLEY BLVD	SAN DIEGO	CA	1441	7405 E HAMPDEN AVE	7405	E	HAMPDEN	IMPROVEMENT	S-MX-3	4	S-MX-5A
	7535 E HAMPDEN			80231-					-			
	AVE STE 110	DENVER	со	4840	7555 E HAMPDEN AVE	7555	E	HAMPDEN	OFFICE BLDG	S-MX-5	4	S-MX-5A
TAMARAC SHOPPING	12411 VENTURA			91604-					FRANCHISE	-		
	BLVD	STUDIO CITY	CA	2407	7777 E HAMPDEN AVE	7777	E	HAMPDEN	REST	B-3	5	S-MX-5A
	1000 NICOLLET	MINNEAPOLIS		55403-	7777 E HAMPDEN AVE	7777	E	HAMPDEN	SHOPPING	B-3	5	S-MX-5A
	12411 VENTURA			91604-					FRANCHISE			
CTR 17 A LLC	BLVD	STUDIO CITY	CA	2407	7785 E HAMPDEN AVE	7785	E	HAMPDEN	REST	S-MX-5	5	S-MX-5A
	12411 VENTURA	0.02.0 0	0	91604-	7700 2 1171111 22117112	7700	-			5 N. K. S		
	BLVD	STUDIO CITY	CA	2407	7995 E HAMPDEN AVE	7995	E	HAMPDEN	OFFICE BLDG	S-MX-5	5	S-MX-5A
	9173 W CAPRI	LITTLETON	CO	80123-	8800 E HAMPDEN AVE	8800	E	HAMPDEN	RESTAURANT	B-2	6	S-MX-5A
PANAHI INVESTMENTS			-	92009-	0000 2 1 111 1111 1 2 1 1 1 1 1 1		-					
	SEQUOIA	CARLSBAD	CA	8467	8810 E HAMPDEN AVE	8810	E	HAMPDEN	OFFICE BLDG	B-2	6	S-MX-5A
	6200 OAK TREE	INDEPENDENC	C, t	44131-	COTO E TIXAVA BEATAGE	0010	-	TIV WATER	MISC IMPS-TIE	<u> </u>		3 1111/1 37 1
	BLVD STE 250	E	ОН	6943	8850 E HAMPDEN AVE	8850	E	HAMPDEN	BACK	B-2	6	S-MX-5A
	6200 OAK TREE	INDEPENDENC	011	44131-	COSO E TIVAVA BETTY TVE	0030	_	TITATION DELIC	FRANCHISE	<u> </u>		3 14174 374
BAILEY COMPANY LLLP		E	ОН	6943	8888 E HAMPDEN AVE	8888	E	HAMPDEN	REST	B-2	6	S-MX-5A
SCHOEN HAMPDEN	0 200	=	J	80442-	2230 2 52147142	3000	l –			_ _		3/1
	PO BOX 385	FRASER	со	0385	8899 E HAMPDEN AVE	8899	E	HAMPDEN	GAS STATION	S-CC-3X	6	S-MX-5A
	1391 ELK VIEW RD		co	80118-	8900 E HAMPDEN AVE	8900	E	HAMPDEN	GAS STATION	B-3	6	S-MX-5A
FIRSTBANK OF TECH	TOOT LEK VIEW KD	D WINDI ON	-	80215-	0300 E HAIVIF DEIV AVE	3300	_	HAIVII DEIN	FINANCIAL	5 5	5	O IVIA DA
	PO BOX 150097	LAKEWOOD	со	0097	8901 E HAMPDEN AVE	8901	E	HAMPDEN	BLDG	B-2	6	S-MX-5A
		ENGLEWOOD	CO	80111-	8921 E HAMPDEN AVE	8921	E	HAMPDEN	RESTAURANT	B-2	6	S-MX-5A

												Proposed
			Owner	Owner		Site				Current Zone	Exhibit	Zone
Owner Name	Owner Address	Owner City	State	Zip	Site Address	Number		Street	Use	District	Area	District
CUBESMART LP	PO BOX 320099	ALEXANDRIA	VA	22320-	8930 E HAMPDEN AVE	8930	E	HAMPDEN	MINI-STORAGE	S-CC-3X	6	S-MX-5A
SFP-E LLC	PO BOX 5350	BEND	OR	97708-	8940 E HAMPDEN AVE	8940	E	HAMPDEN	AUTO SERVICE	S-CC-3X	6	S-MX-5A
4 THE KIDS				80237-					KENNELS-			
PROPERTIES LLC	3633 S XENIA ST	DENVER	со	1654	8941 E HAMPDEN AVE	8941	Е	HAMPDEN	MEDIUM	B-2	6	S-MX-5A
8960 EAST HAMPDEN	8933 E UNION	GREENWOOD		80111-	8960 E HAMPDEN AVE -				SHOPPING			
LLC	AVE STE 216	VILLAGE	СО	1357	8998	8960	Е	HAMPDEN	CENTER BLDG	B-3	6	S-MX-5A
KAMM PROPERTIES	8921 E HAMPDEN	DENVER	СО	80231-	8961 E HAMPDEN AVE	8961	Е	HAMPDEN	VCNT LAND	B-2	6	S-MX-5A
NORWEST BANK												
DENVER N/K/A WELLS				92018-					SHOPPING			
FARGO BANK	PO BOX 2609	CARLSBAD	CA	2609	8980 E HAMPDEN AVE	8980	Ε	HAMPDEN	CENTER BLDG	B-3	6	S-MX-5A
2012 MIDWEST	2250 S			94954-	9000 E HAMPDEN AVE				SHOPPING			
PROPERTIES LLC	MCDOWELL	PETALUMA	CA	5659	APPRX	9000	Е	HAMPDEN	CENTER BLDG	B-3	6	S-MX-5A
TRAMMELL CROW	2250 S											
DENVER	MCDOWELL			94954-	9000 E HAMPDEN AVE							
DEVELOPMENT INC	BOULEVARD EXT	PETALUMA	CA	5659	APPRX	9000	E	HAMPDEN	VCNT LAND	B-3	6	S-MX-5A
	5555 S KING		-	80123-					FRANCHISE			
PECOS 88 LLC	CREST WAY	LITTLETON	со	1580	9050 E HAMPDEN AVE	9050	Е	HAMPDEN	REST	B-3	6	S-MX-5A
HAMPDEN CENTER LLC		DENVER	СО	80231-	9200 E HAMPDEN AVE	9200	E	HAMPDEN	SHOPPING	B-3	6	S-MX-5A
PLATINUM DENTAL	9250 E HAMPDEN		-	80231-								
GROUP LLC	AVE	DENVER	со	5413	9250 E HAMPDEN AVE	9250	E	HAMPDEN	MEDICAL BLDG	B-3	6	S-MX-5A
0.100. 110	8821 E HAMPDEN		-	80231-	3230 2 117 1111 32117 112	5255	-					
AI3 PROPERTIES LLC	AVE STE 202	DENVER	со	4951	9725 E HAMPDEN AVE	9725	E	HAMPDEN	OFFICE BLDG	B-3 WAIVERS	8	S-MX-5A
7.10 1 1101 2111120 220	8821 E HAMPDEN			80231-	372321171111	37.23	_		011102 222 0	2 0 117 117 2110		
AI3 PROPERTIES LLC	AVE STE 202	DENVER	со	4951	9745 E HAMPDEN AVE	9745	E	HAMPDEN	OFFICE BLDG	B-3 WAIVERS	8	S-MX-5A
YAK AND YETI				.552	37.13 2.13 11.11 22.17 11.2	37.13	_		001.010	2 0 117 11 2 110		
RESTAURANT & EVENT	8685 SHERIDAN			80003-								
CENTER INC	BLVD	ARVADA	со	1439	9755 E HAMPDEN AVE	9755	E	HAMPDEN	RESTAURANT	B-3 WAIVERS	8	S-MX-5A
COLUMBINE LEASING	9779 E HAMPDEN	DENVER	СО	80231-	9779 E HAMPDEN AVE	9779	E	HAMPDEN	AUTO DEALER	S-CC-3X	8	S-MX-5A
	4950 S YOSEMITE	GREENWOOD		80111-	3773 2 107 1111 22117112	37.13	_		FRANCHISE	0 00 07.		
MELINDA LLC	ST # F2-313	VILLAGE	со	1349	9865 E HAMPDEN AVE	9865	E	HAMPDEN	REST	S-CC-3X	8	S-MX-5A
MELINDA LLC	PO BOX 371445	DENVER	CO	80237-	9925 E HAMPDEN AVE	9925	E	HAMPDEN	FRANCHISE	S-CC-3X	8	S-MX-5A
HAMPDEN AVENUE	9955 E HAMPDEN			80231-	JJJJ E III IIVII DEIVIVE	3323				2 22 37	Ť	5 1717. 57.
BLUES LLC	AVE # 1	DENVER	со	4903	9955 E HAMPDEN AVE	9955	E	HAMPDEN	SHOPPETTE	S-CC-3X	8	S-MX-5A
22323220	6565 S DAYTON ST		-	80111-	JUDGE TIME DELATIVE	3333	Ħ		5.10112112	5 55 57	ř	- 1717. 37.
HUI LLC	STE 3000	VILLAGE	со	6249	10005 E HAMPDEN AVE	10005	E	HAMPDEN	SHOPPETTE	B-3	8	S-MX-5A
1101 220	10200 E GIRARD	V.LL/.OL		80231-	10000 E III IIVII DEIN AVE	10000	_	III WIII DEN	5.1511 - 111		 	5 1717(5/1
CHUNG,WAN	AVE STE C357	DENVER	со	5514	10101 E HAMPDEN AVE	10101	E	HAMPDEN	SHOPPETTE	B-3	8	S-MX-5A
SAMS PROPERTY	AVE SIE COSA	DEINVEIN		80226-	TOTOT E HAIVIE DEIN AVE	10101	F	HAIVII DEIN	SHOTTETTE	5 5		J IVIN JA
MANAGEMENT LLC	678 S DUDLEY ST	LAKEWOOD	со	3052	10175 E HAMPDEN AVE	10175	E	HAMPDEN	RESTAURANT	B-3	8	S-MX-5A
IVIANAGEIVIENT LLC	0/03 DODLET 31	LAKEWOOD	CU	3032	TOTAS E LIVINIADEM VAE	101/2	C	HAIVIPUEN	UL3 I AUKAINI	כ-ם	0	2-IVIV-2H

												Proposed
			Owner	Owner		Site				Current Zone	Exhibit	Zone
Owner Name	Owner Address	Owner City	State	Zip	Site Address	Number		Street	Use	District	Area	District
PARK HAMPDEN	425 S CHERRY ST			80246-						B-A-3		
PARTNERS LLC	STE 201	DENVER	СО	1229	3460 S LOCUST ST	3460	S	LOCUST	RESTAURANT	WAIVERS	2	S-MX-5A
3495 CGS LLC	50 GLENMOOR	ENGLEWOOD	CO	80113-	3495 S MONACO	3495	S	MONACO	GAS STATION	B-A-3	2	S-MX-5A
SOUTHMOOR CENTER	6444 E HAMPDEN			80222-	3551 S MONACO			MONACO	SHOPPING			
CO	AVE STE 350	DENVER	СО	7673	STREET PKWY	3551	S	STREET	CENTER BLDG	S-MX-5	2	S-MX-5A
DEPARTMENT OF												
TRANSPORTATION	4201 E ARKANSAS			80222-	3601 S MONACO			MONACO				
STATE OF COLORADO	AVE	DENVER	СО	3406	STREET PKWY MISC	3601	S	STREET	VCNT LAND	B-3	2	S-MX-5A
HAMCO				80211-	3603 S MONACO			MONACO				
DEVELOPMENT CO LLC	2405 BRYANT ST	DENVER	СО	4815	STREET PKWY	3603	S	STREET	VCNT LAND	B-3	2	S-MX-5A
	545 MOUNTAIN	EMERALD		94062-	3625 S MONACO			MONACO	FRANCHISE			
HANLEY FAMILY TRUST	VIEW WAY	HILLS	CA	3929	STREET PKWY	3625	S	STREET	REST	B-3	2	S-MX-5A
REALTY INCOME	11995 EL CAMINO			92130-	3635 S MONACO			MONACO				
PROPERTIES 18 LLC	REAL STE 101	SAN DIEGO	CA	2539	STREET PKWY	3635	S	STREET	THEATER LARGE	B-3	2	S-MX-5A
DEPARTMENT OF	4201 E ARKANSAS			80222-	3639 S MONACO			MONACO				
TRANSPORTATION	AVE	DENVER	со	3406	STREET PKWY	3639	S	STREET	VCNT LAND	B-3	2	S-MX-5A
HARGREAVES, JOHN R	9273 E HARVARD	DENVER	СО	80231-	3655 S MONACO	3655	S	MONACO	MEDICAL BLDG	B-3	2	S-MX-5A
DENVER SE PROPERTY	40 W 57TH ST FL				3699 S MONACO			MONACO	MIXED USE-			
LLC	29TH	NEW YORK	NY	10019	STREET PKWY	3699	S	STREET	HOTEL/RESD	B-3	2	S-MX-5A
REGIONAL									MISC. SITE			
TRANSPORTATION				80202-	3701 S MONACO			MONACO	IMPROVEMENT			
DISTRICT	1600 BLAKE ST	DENVER	со	1324	STREET PKWY APPRX	3701	S	STREET	S	S-MX-3	2	S-MX-5A
MCDONALDS				80222-					MISC IMPS-TIE			
CORPORATION	PO BOX 22334	DENVER	со	0334	2900 S OLEANDER CT	2900	S	OLEANDER	ВАСК	B-3	3	S-MX-3A
OLEANDER SQUARE	3290 S ESPANA	AURORA	СО	80013-	3425 S OLEANDER CT	3425	S	OLEANDER	RETAIL, MULTI	B-3	3	S-MX-3A
3400 S ONEIDA WAY	3400 S ONEIDA			80224-					·			
LLC	WAY STE 101	DENVER	со	2852	3400 S ONEIDA WAY	3400	S	ONEIDA	OFFICE BLDG	B-1	3	S-MX-3A
	8390 E CRESCENT	GREENWOOD		80111-					MISC. SITE			
RUSSELL SYNDICATE	PKWY STE 100	VILLAGE	со	2812	3400 S ONEIDA WAY	3400	S	ONEIDA	IMPROVEMENT	B-3	3	S-MX-3A
ROBERTSON,STEPHEN	3401 S ONEIDA			80224-								
A	WAY STE A	DENVER	со	2847	3401 S ONEIDA WAY	3401	S	ONEIDA	MEDICAL BLDG	S-MX-3	3	S-MX-3A
UMB BANK	1010 GRAND	KANSAS CITY	МО	64106-	3500 S ONEIDA WAY	3500	S	ONEIDA	FINANCIAL	S-MX-3	3	S-MX-3A
3480 SOUTH POPLAR				80237-					CARWASH			
ASSOCIATES LTD	PO BOX 371345	DENVER	со	5345	3480 S POPLAR ST	3480	S	POPLAR	MEDIUM-LINE	S-MX-3	4	S-MX-5A
-	2150 W 29TH AVE		<u> </u>	80211-	-						<u> </u>	
FREEHEEL PROPERTIES		DENVER	со	3864	3540 S POPLAR ST	3540	S	POPLAR	OFFICE BLDG	S-MX-3	3	S-MX-3A
JFST LLC	3201 S TAMARAC	DENVER	СО	80231-	3201 S TAMARAC DR	3201	S	TAMARAC	OFFICE BLDG	B-3	5	S-MX-5A
TAMARAC SHOPPING	12411 VENTURA			91604-		† · · ·						
CTR 17 A LLC	BLVD	STUDIO CITY	CA	2407	3333 S TAMARAC DR	3333	s	TAMARAC	SHOPPETTE	B-3	5	S-MX-5A
CVS 10831 CO LLC	1 CVS DR	WOONSOCKET		02895-	3515 S TAMARAC DR	3515	S	TAMARAC	OFFICE BLDG	S-MX-3	3	S-MX-3A

_			Owner	Owner		Site		_		Current Zone	Exhibit	
Owner Name	Owner Address	Owner City	State	Zip	Site Address	Number		Street	Use	District	Area	District
CVS 10831 CO LLC	1 CVS DR	WOONSOCKET	RI	02895-	3525 S TAMARAC DR -	3525	S	TAMARAC	OFFICE BLDG	S-MX-3	3	S-MX-3A
CVS 10831 CO LLC	1 CVS DR	WOONSOCKET	RI	02895-	3545 S TAMARAC DR	3545	S	TAMARAC	OFFICE BLDG	S-MX-3	3	S-MX-3A
EAST WARREN AVE LLC	PO BOX 370145	DENVER	CO	80237-	3605 S TAMARAC DR	3605	S	TAMARAC	OFFICE BLDG	B-1	3	S-MX-3A
	3615 S TAMARAC			80237-								
ABINITIO LLC	DR STE 200	DENVER	СО	1400	3615 S TAMARAC DR	3615	S	TAMARAC	OFFICE BLDG	B-1	3	S-MX-3A
BINK'M COMPANY LLC	17404 W 53RD DR	GOLDEN	СО	80403-	3488 S WILLOW ST	3488	S	WILLOW	MEDICAL BLDG	S-CC-3X	6	S-MX-5A
G & T ENTERPRISES	3535 S YOSEMITE	DENVER	СО	80237-	3535 S YOSEMITE ST	3535	S	YOSEMITE	RESTAURANT	B-2	6	S-MX-5A
CUBESMART LP	PO BOX 320099	ALEXANDRIA	VA	22320-	3540 S YOSEMITE ST	3540	S	YOSEMITE	MISC IMPS-TIE	S-CC-3X	6	S-MX-5A
H & T LAND LLC	80 WILLOWLEAF	LITTLETON	CO	80127-	3545 S YOSEMITE ST	3545	S	YOSEMITE	CARWASH	PUD	6	S-MX-5A
WENDEN LLC	3555 S YOSEMITE	DENVER	СО	80237-	3555 S YOSEMITE ST	3555	S	YOSEMITE	RETAIL, SINGLE	B-2	6	S-MX-5A
E & A PROPERTIES LLC	3565 S YOSEMITE	DENVER	СО	80237-	3565 S YOSEMITE ST	3565	S	YOSEMITE	OFFICE BLDG	B-2	7	S-MX-3A
LPC YOSEMITE LLC	496 S BROADWAY	DENVER	CO	80209-	3575 S YOSEMITE ST	3575	S	YOSEMITE	RESTAURANT	B-2	7	S-MX-3A
CIRCLE K STORES INC	PO BOX 52085	PHOENIX	AZ	85072-	3595 S YOSEMITE ST	3595	S	YOSEMITE	GAS STATION	PUD	7	S-MX-3A

Zone Map Amendment 18i-00182 Legal Description

See Exhibit A

Area 1:

That the zoning classification of the area in the City and County of Denver described as follows or included within the following boundaries shall be and hereby is changed from S-MX-5 UO-1, UO-2 to S-MX-5A UO-1, UO-2

GAISER HOLLY RIDGE 2ND FILING

Approximately the southerly 340' of Tract D

Including these parcels in their entirety:

0632307053000 6305 E HAMPDEN AVE 0632307052000 6325 E HAMPDEN AVE 0632307035000 6395 E HAMPDEN AVE

Area 2:

That the zoning classification of the area in the City and County of Denver described as follows or included within the following boundaries shall be and hereby is changed from B-A-3 Waivers, B-3, R-MU-30, S-MX-3, and S-MX-5 to S-MX-5A

Approximately the southerly 473.1' of Section 32, Township 4 South, Range 67 West between the East line of South Locust Street and the West line of South Monaco Street Parkway

The area bounded by:

On the North: The South line of East Hampden Avenue

On the South: The North line of Block 10, SOUTHMOOR PARK FILING NO. TWO

On the East: The West line of South Monaco Street Parkway

On the West: The East line of Interstate 25

Including these parcels in their entirety:

0705200046000	6200 E HAMPDEN AVE MISC Owned by CDOT for I-25
0705200047000	6290 E HAMPDEN AVE -6410
0632300010000	6405 E HAMPDEN AVE
0632300016000	6435 E HAMPDEN AVE
0632300020000	6439 E HAMPDEN AVE -6445
0632300019000	6449 E HAMPDEN AVE -6491
0705200026000	6450 E HAMPDEN AVE
0632300008000	3460 S LOCUST ST
0632300021000	3495 S MONACO STREET PKWY
0705200053000	3551 S MONACO STREET PKWY
0705200050000	3601 S MONACO STREET PKWY MISC Owned by CDOT for I-25
0705200045000	3603 S MONACO STREET PKWY
0705200049000	3625 S MONACO STREET PKWY
0705200051000	3635 S MONACO STREET PKWY

0705200048000	3639 S MONACO	STREET PKWY	Owned by	CDOT for I-25

0705200041000 3655 S MONACO STREET PKWY 0705200043000 3699 S MONACO STREET PKWY

0705200004000 3701 S MONACO STREET PKWY APPRX

Area 3:

That the zoning classification of the area in the City and County of Denver described as follows or included within the following boundaries shall be and hereby is changed from B-1, B-3 Waivers, B-3, S-MX-2, S-MX-3, and P-1 Waivers to S-MX-3A

SOUTHMOOR PARK FILING NO. TWO

Block 1, Lots 1 to 10 Block 2, Lots 1 to 12

SOUTHMOOR PARK FILING NO. THREE

Block 1, Lot 11 except the southerly 91.09'

The area bounded by:

On the North: The South line of East Hampden Avenue

On the South: The North line of the PINE RIDGE ESTATES, and said North line extended easterly to the

west line of South Tamarac Drive.

On the East: The West line of South Tamarac Drive

On the West: The East line of SOUTHMOOR PARK FILING NO. THREE

The area commencing at a point on the North line of East Hampden Avenue approximately 599' east of the east line of South Monaco Street Parkway; thence north approximately 175' to a point; thence east approximately 375' to a point; thence north to the south line of East Girard Avenue; thence east along the south line of East Girard Avenue to the west line of South Oneida Way; thence south along the west line of South Oneida Way to the north line of East Hampden Avenue; thence west along the north line of East Hampden Avenue to the point of beginning.

The area bounded by:

On the North: The south line of East Girard Avenue and the south line of The Morningside Subdivision.

On the South: The North line of East Hampden Avenue

On the East: The West line of South Poplar Street On the West: The east line of South Oneida Way.

Including these parcels in their entirety:

0632400075000	6910 E GIRARD AVE
0705102035000	6500 E HAMPDEN AVE
0705102028000	6600 E HAMPDEN AVE
0705102029000	6630 E HAMPDEN AVE
0705102005000	6660 E HAMPDEN AVE
0705102030000	6740 E HAMPDEN AVE

6777 E HAMPDEN AVE
6780 E HAMPDEN AVE
6800 E HAMPDEN AVE
6825 E HAMPDEN AVE
6850 E HAMPDEN AVE
6895 E HAMPDEN AVE
6900 E HAMPDEN AVE
6900 E HAMPDEN AVE
6901 E HAMPDEN AVE
6909 E HAMPDEN AVE
7007 E HAMPDEN AVE
7045 E HAMPDEN AVE
7060 E HAMPDEN AVE
7075 E HAMPDEN AVE
7100 E HAMPDEN AVE
7101 E HAMPDEN AVE
7105 E HAMPDEN AVE
7115 E HAMPDEN AVE
7120 E HAMPDEN AVE MASTR
7150 E HAMPDEN AVE
7155 E HAMPDEN AVE
7180 E HAMPDEN AVE
7190 E HAMPDEN AVE
7195 E HAMPDEN AVE
7200 E HAMPDEN AVE
7300 E HAMPDEN AVE
2900 S OLEANDER CT
3425 S OLEANDER CT
3400 S ONEIDA WAY
3400 S ONEIDA WAY
3401 S ONEIDA WAY
3500 S ONEIDA WAY
3540 S POPLAR ST
3515 S TAMARAC DR
3525 S TAMARAC DR -3535
3545 S TAMARAC DR

3605 S TAMARAC DR

3615 S TAMARAC DR

0704200032000

0704200033000

Area 4:

That the zoning classification of the area in the City and County of Denver described as follows or included within the following boundaries shall be and hereby is changed from S-MX-3, and S-MX-5 to S-MX-5A

The area commencing at a point at the intersection of the East line of South Poplar Street and the South line of **THE MORNINGSIDE SUBDIVISION**; thence easterly along the south line of **THE MORNINGSIDE SUBDIVISION** to the east line of Section 32, Township 4 South, Range 67 West; thence southerly along the east line of Section 32 approximately 62.51' to a point; thence east approximately 239.95' to a point; thence south to the north line of East Hampden Avenue; thence west along the North line of East Hampden Avenue to the east line of South Poplar Street; thence north along the east line of South Poplar Street to the point of beginning.

The areas in Reception #2014133889 recorded 11/3/2014 described as Parcel 3, Parcel 4, and Parcel 5.

Including these parcels in their entirety:

0632400050000	7225 E HAMPDEN AVE
0632400010000	7285 E HAMPDEN AVE
0632400083000	7289 E HAMPDEN AVE
0633300052000	7293 E HAMPDEN AVE
0633300084000	7305 E HAMPDEN AVE
0633300085000	7405 E HAMPDEN AVE
0633300101000	7555 E HAMPDEN AVE
0632400097000	3480 S POPLAR ST

Area 5:

That the zoning classification of the area in the City and County of Denver described as follows or included within the following boundaries shall be and hereby is changed from B-3, and S-MX-5 to S-MX-5A

The area bounded by:

On the North: The south line of East Eastman Avenue
On the South: The north line of East Hampden Avenue
On the East: The west line of South Tamarac Drive
On the West: The east line of Goldsmith Gulch

Including these parcels in their entirety:

0633300091000	7600 E EASTMAN AVE
0633300106000	7777 E HAMPDEN AVE
0633300107000	7777 E HAMPDEN AVE
0633300104000	7785 E HAMPDEN AVE
0633300105000	7995 E HAMPDEN AVE
0633300083000	3201 S TAMARAC DR
0633300071000	3333 S TAMARAC DR

Area 6:

That the zoning classification of the area in the City and County of Denver described as follows or included within the following boundaries shall be and hereby is changed from

B-2, B-3, PUD #173, and S-CC-3X to S-MX-5A

The area bounded by:

On the North: A line approximately 213.27' north of the north line of East Hampden Avenue from the east line of South Willow Street extended easterly to the west line of the **BEAUMONT AT BRIDGE CREEK**

SUBDIVISION FILING NO. 1

On the South: The north line of East Hampden Avenue

On the East: The west line of BEAUMONT AT BRIDGE CREEK SUBDIVISION FILING NO. 1

On the West: The east line of South Willow Drive

The area commencing at the intersection of the west line of South Yosemite Street and the north line of East Hampden Avenue; thence northerly along the west line of South Yosemite Street approximately 150' to a point; thence west at right angles approximately 150' to a point; thence southerly at right angles to a point on the north line of East Hampden Avenue; thence east along the north line of East Hampden Avenue to the point of beginning.

The area commencing at the intersection of the east line of South Yosemite Street and the north line of East Hampden Avenue; thence northerly along the east line of South Yosemite Street approximately 221.97' to a point; thence east at right angles approximately 422.42' to a point; thence northeasterly to a point approximately 368.96' north of the north line of East Hampden Avenue and approximately 590' east of the east line of South Yosemite Street; thence southerly to the North Line of East Hampden Avenue; thence west along the north line of East Hampden Avenue to the point of beginning.

The area commencing at the intersection of the west line of South Yosemite Street and the south line of East Hampden Avenue; thence west along the south line of East Hampden Avenue approximately 412' to a point; thence south approximately 510.07' to a point; thence east approximately 262' to a point; thence north approximately 15' to a point; thence east approximately 150' to a point on the West line of South Yosemite Street; thence north along the West line of South Yosemite Street approximately 495.07' to the point of beginning.

The area bounded by:

On the North: The south line of East Hampden Avenue On the South: The south line of the KENWOOD PARK On the East: The City and County of Denver boundary On the West: The east line of South Yosemite Street

Including these parcels in their entirety:

• ,	•
0704100029000	8800 E HAMPDEN AVE
0704100035000	8810 E HAMPDEN AVE
0704100028000	8850 E HAMPDEN AVE
0704100081000	8888 E HAMPDEN AVE
0633400010000	8899 E HAMPDEN AVE
0703200031000	8900 E HAMPDEN AVE
0634300201000	8901 E HAMPDEN AVE
0634300203000	8921 E HAMPDEN AVE
0703200036000	8930 E HAMPDEN AVE
0703200037000	8940 E HAMPDEN AVE
0634300204000	8941 E HAMPDEN AVE
0703200023000	8960 E HAMPDEN AVE -8998
0634300205000	8961 E HAMPDEN AVE

0703200022000	8980 E HAMPDEN AVE
0703200033000	9000 E HAMPDEN AVE APPRX
0703200015000	9000 E HAMPDEN AVE APPRX
0703200011000	9050 E HAMPDEN AVE
0703200032000	9200 E HAMPDEN AVE
0703200018000	9250 E HAMPDEN AVE
0633400053000	3488 S WILLOW ST
0704100033000	3535 S YOSEMITE ST
0703200038000	3540 S YOSEMITE ST
0704100040000	3545 S YOSEMITE ST
0704100039000	3555 S YOSEMITE ST

Area 7:

That the zoning classification of the area in the City and County of Denver described as follows or included within the following boundaries shall be and hereby is changed from B-2, and PUD #198 to S-MX-3A

The area commencing at a point on the west line of South Yosemite Street approximately 495' south of the south line of East Hampden Avenue; thence south along the west line of South Yosemite Street to a point on the north line of East Jefferson Avenue; thence west along the north line of East Jefferson Avenue approximately 412' to a point; thence north approximately 150' to a point; thence east approximately 262' to a point; thence north approximately 15' to a point; thence east approximately 150' to the point of beginning.

Including these parcels in their entirety:

0704100031000 3565 S YOSEMITE ST 0704100024000 3575 S YOSEMITE ST 0704100056000 3595 S YOSEMITE ST

Area 8:

That the zoning classification of the area in the City and County of Denver described as follows or included within the following boundaries shall be and hereby is changed from B-3, B-3 Waivers, and S-CC-3X to S-MX-5A

The area commencing at the intersection of the east line of South Dayton Street and the south line of East Girard Avenue; thence east along the south line of East Girard Avenue to the west line of South Florence Street; thence southerly along the west line of South Florence Street to the north line of East Hampden Avenue; thence west along the north line of East Hampden Avenue to the east line of South Dayton Street; thence north along the east line of South Dayton Street to the point of beginning.

The area commencing at the intersection of the east line of South Florence Street and the south line of East Girard Avenue; thence east along the south line of East Girard Avenue approximately 136'; thence S22°34'28"E approximately 299.10'; thence S89°51'00"E approximately 173.74'; thence N16°00'54"W approximately 82.7'; thence N66°55'20"E approximately 256.37' to the west line of South Galena Street; thence southerly along the west line of South Galena Street to the northerly line of East

Hampden Avenue; thence westerly along the north line of East Hampden Avenue to the east line of South Florence Street; thence north along the east line of South Florence Street to the point of beginning.

The area commencing at the intersection of the south line of East Hamilton Place and the east line of South Galena Street; thence easterly along the south line of East Hamilton Place approximately 248' to a point; thence southeasterly to a point on the north line of South Havana Street approximately 255' east of the east line of South Galena Street; thence westerly along the North line of South Havana Street to the east line of South Galena Street; thence northerly along the east line of South Galena Street to the point of beginning.

Including these parcels in their entirety:

0634500066000	3480 S GALENA ST APPRX
0634500065000	3480 S GALENA ST
0634500033000	9780 E GIRARD AVE
0634500041000	9850 E GIRARD AVE
0634500040000	9900 E GIRARD AVE
0634300198000	9725 E HAMPDEN AVE
0634300199000	9745 E HAMPDEN AVE
0634300200000	9755 E HAMPDEN AVE
0634500057000	9779 E HAMPDEN AVE
0634500027000	9865 E HAMPDEN AVE
0634500010000	9925 E HAMPDEN AVE
0634500029000	9955 E HAMPDEN AVE
0634500064000	10005 E HAMPDEN AVE
0634500062000	10101 E HAMPDEN AVE
0634500061000	10175 E HAMPDEN AVE

In addition thereto those portions of all abutting public rights-of-way, but only to the centerline thereof, which are immediately adjacent to the aforesaid specifically described area.

Rezoning Application #2018I-00182 Southmoor/Hampden Legislative Rezoning August 18, 2020

The City Council may approve a legislative map amendment if the proposed rezoning complies with specified criteria.

A. Consistency with Adopted Plans

The proposed official map amendment is consistent with the City's adopted plans, or the proposed rezoning is necessary to provide land for a community need that was not anticipated at the time of the adoption of the City's plan (DZC 12.4.10.7).

There are two adopted plans that apply to the subject area:

- Comprehensive Plan 2040
- Blueprint Denver (2019)

Comprehensive Plan 2040

The proposed legislative rezoning is consistent with many of the goals and strategies within the *Comprehensive Plan 2040.* More specifically, it furthers the following equity, community design, and climate related strategies:

- Equitable, Affordable and Inclusive Goal 1 Ensure all Denver residents have safe, convenient and affordable access to basic services and a variety of amenities (p. 28).
- Strong and Authentic Neighborhoods Goal 2, Strategy C Create people-oriented places that embrace community character with thoughtful transitions, aspirational design and an engaging public realm (p. 34).
- Environmentally Resilient Goal 8, Strategy A Promote infill development where infrastructure and services are already in place (p.54).
- Environmentally Resilient Goal 8, Strategy C Focus growth by transit stations and along high- and medium- capacity transit corridors (p. 54).

The proposed map amendment will further the *Comprehensive Plan 2040's* Equitable, Affordable and Inclusive Goal to ensure all Denver residents have safe, convenient and affordable access to basic services and a variety of amenities. The S-MX-3A and S-MX-5A allow for a variety of uses including public services, cultural, commercial, and residential. The list of permitted uses will provide basic services and amenities to the residents in the surrounding neighborhoods. In addition, the design standards in the proposed districts will promote greater walkability and accessibility to the uses established along the E. Hampden Ave. corridor.

Additionally, this proposed rezoning to S-MX-3A and S-MX-5A is consistent with the *Comprehensive Plan 2040's* stated Strong and Authentic Neighborhoods Goal to create people oriented places that embrace community character with thoughtful transitions, aspirational design and an engaging public realm as the proposed zone districts design standards for transparency, active use, reduced visibility of parking and building entrance locations enable the creation of an active and human -scaled experience at the street level.

Moreover, the legislative map amendment will promote high quality mixed-use development at infill locations where infrastructure is already in place. Portions of the requested rezoning areas currently have FC 59 zone districts, by rezoning out of FC 59 to the S-MX-3A and S-MX-5A zone

districts, we are enabling mixed-use development with better design standards and a variety of uses which allow for residents to "live, work and play" all in the same area, lessing resource consumption, therefore the rezoning is consistent with the strategy of *Comprehensive Plan 2040*.

The proposed rezoning to S-MX-3A and S-MX-5A is consistent with *Comprehensive Plan 2040's* strategy of focusing growth near transit stations and along high and medium-capacity transit corridors. The subject area is comprised of the Southmoor RTD Station Area and Hampden Ave. from I-25 west to Galena St. is designated as a transit priority street-speed and reliability corridor. These transit priority streets "benefit from investments, such as transit-priority signals, that make transit faster and more reliable in mixed traffic lanes" (*Blueprint Denver*, p. 176). The S-MX-3A and S-MX-5A zone districts feature transit-supportive uses and more pedestrian-friendly design standards, promoting infill and growth in and around the Southmoor RTD Station Area and E. Hampden Ave. corridor.

Blueprint Denver (2019)

Blueprint Denver is Denver's citywide, long range, land use and transportation plan, adopted by City Council in 2019 as a supplement to Comprehensive Plan 2040. The area of the proposed rezoning is predominantly identified as a Community Corridor in the Suburban Context, which are pedestrian-oriented, transit-supported community destinations where the plan recommends focusing growth over the next 20 years. The proposed rezoning will promote development that supports the complete neighborhood and transportation network vision in Blueprint Denver, including neighborhood context, place, street type and growth guidance.

Neighborhood Context



Rezoning Application #2018I-00182 Southmoor/Hampden Legislative Rezoning August 18, 2020

The proposed rezoning area is predominantly within the Suburban neighborhood context. *Blueprint Denver* describes Suburban as areas that, "represent(s) the most varied development in Denver's neighborhoods. Homes in this context are largely single-unit but can also include higher intensity residential. Commercial development is focused along main corridors and centers bordering residential areas. Although this context is more auto-oriented than others, there should still be quality multimodal connectivity. The aspiration of the suburban context in Denver is different than traditional suburban development of the past. Especially compared to other parts of the metro area, Denver's suburban areas are still more urban in nature and suburban places should reflect that" (p. 189).

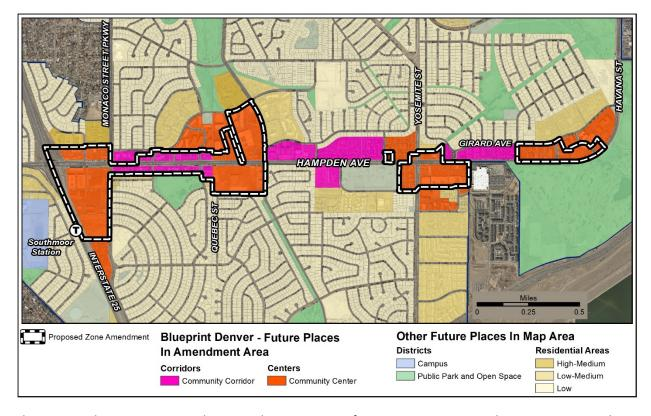
The request to rezone the majority of the subject areas to the S-MX-3A and S-MX-5A district will implement the aspirational vision of the suburban context in that the proposed districts are more urban in nature and the design standards support a vibrant, walkable area. The proposed rezoning is consistent with the overall intent of the neighborhood contexts map and the plan.

Additionally, it should be noted that the westernmost portion of the rezoning area is shown in *Blueprint Denver* to be within the Urban Center neighborhood context primarily due to its proximity to the Southmoor light-rail station. Blueprint Denver describes Urban Center as "dense and vibrant areas that support residents and visitors. This context contains high intensity residential and significant employment areas. Development typically contains a high mix of uses, with good street activation and connectivity. Residents living in this context are well served by high-capacity transit and have access to ample amenities and entertainment options. (p. 251)

The request is to rezone the entirety of the area into the suburban context. The Plan offers the following guidance for applying the plan to rezonings in terms of neighborhood context stating, "When a new zone district is proposed for a site, the neighborhood contexts map and description should be used to guide which zone districts are appropriate. The mapping of neighborhood context is at the citywide scale, so the boundaries of the contexts may be interpreted with limited flexibility if the request furthers the goals of Blueprint Denver and is consistent with the overall intent of the neighborhood contexts map" (p. 66).

The request to rezone the Southmoor station area to a Suburban neighborhood context where the context is mapped as Urban Center is consistent with the intent of the plan as the district still allows for a good mix of uses and allowable building forms that contribute to a high level of street activation. The proposed S-MX-3A and S-MX-5A districts will implement a vibrant, walkable area as envisioned with the Urban Center future context. The proposed rezoning is consistent with the overall intent of the neighborhood contexts map and the plan.

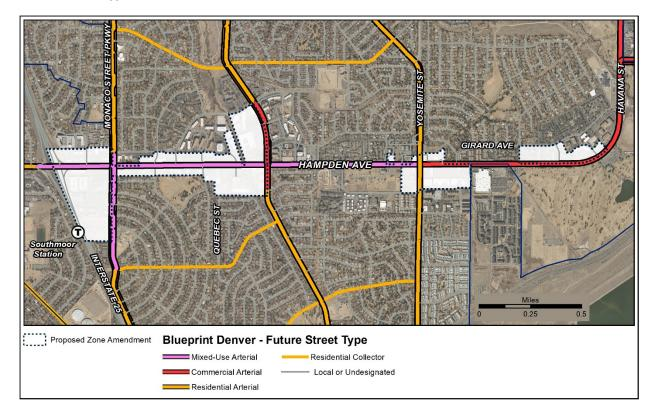
Future Places



The proposed rezoning area is designated as a mixture of Community Center and Community Corridor in the Suburban Context and the western portion between I-25 and S. Monaco Street (Southmoor Station area) as a Community Center within the Urban Center context. Blueprint Denver describes a Suburban Community Center as, "They should have an active street level presence and provide a mix of uses...heights are generally up to 5 stories" (p.194). Community Corridors are described as to have "buildings have a distinctly linear orientation but may provide an opportunity for infill in large setbacks that area result of historic suburban development. Heights are generally up to 5 stories" (p.196).

The proposed S-MX-3A and S-MX-5A districts are consistent with the Community Center and Corridor Future Places description because they allow for a variety of office, commercial and residential uses with design standards that require buildings to be sited closer to the street thus enabling an active street level presence.

Future Street Type



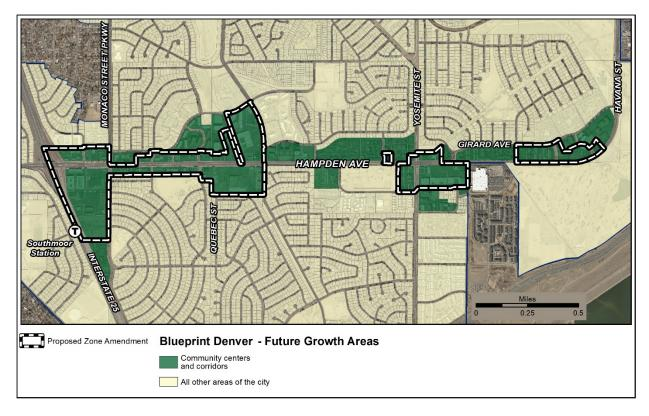
In *Blueprint Denver*, street types work together with the future place to evaluate the appropriateness of the intensity of the adjacent development (p. 67). Hampden Avenue, from Interstate-25 moving east to Yosemite, and Monaco Street are classified as Mixed Use Arterials. Arterial streets are designed for the highest amount of through movement and the lowest degree of property access. Streets designated as Mixed Use provide a "varied mix of uses including retail, office, residential and restaurants. Buildings are pedestrian-oriented, typically multi-story, usually with high building coverage with a shallow front setback. A street wall is present, but may vary" (p. 159).

Hampden Avenue, from Yosemite moving east to Havana Street, Tamarac Drive, and Havana Street are designated as Commercial Arterials. According to *Blueprint Denver*, "commercial streets typically contain commercial uses including shopping centers, auto services and offices. Buildings are often set back with on-site parking" (p. 159).

Yosemite Street is designated as a Residential Arterial, which contemplates "primarily residential uses, but may also include schools, civic uses, parks, small retail nodes and other similar uses. Buildings on residential streets usually have a modest setback. The depth of the setback varies by neighborhood context" (p. 160).

The proposed S-MX-3A and S-MX-5A districts are consistent with the Future Street Types designation because they allow for a variety of commercial and some residential uses and the sites are generally served by arterial and collector streets.

Growth Strategy

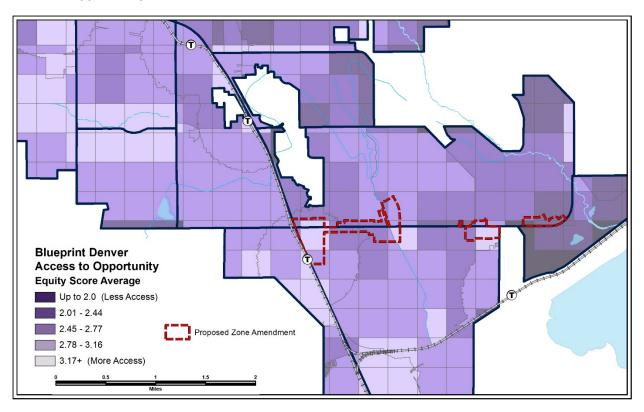


Blueprint Denver's growth strategy map is a version of the future places map, showing the aspiration for distributing future growth in Denver (p. 51). The subject properties are part of the "Community Centers and Corridors" growth area. These areas anticipate 20% of new employment growth and 25% of new housing growth in the city by 2040 (p. 51). Community Centers and Corridors are "where underutilized infill redevelopment sites can be repurposed" (p. 48-49). The proposed map amendment to S-MX-3A and S-MX-5A will focus pedestrian-oriented, mixed-use growth to an area where it has been determined to be most appropriate. Therefore, the requested zone districts are consistent with the Blueprint Growth Strategy.

Equity Concepts

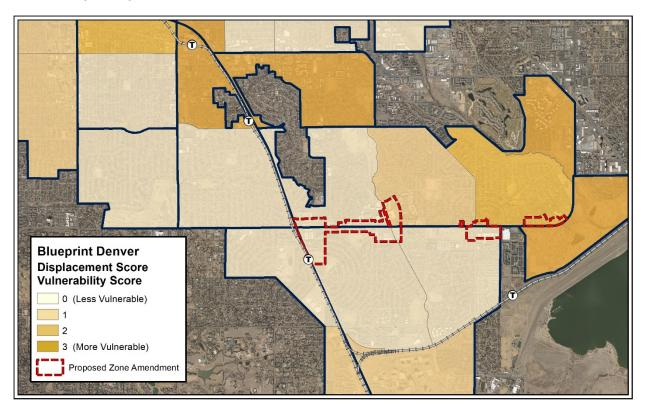
Blueprint Denver contains three equity concepts to help guide change to benefit everyone. Each equity concept has associated measurements that helps inform considerations for large-scale city-led map amendments.

Access to Opportunity



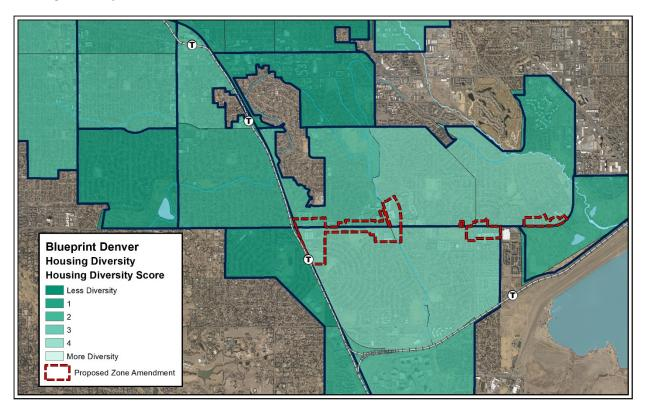
In Blueprint Denver 2019, Access to Opportunity seeks to create "more equitable access to quality-of-life amenities, health and quality education" (p. 30). It measures an area's Access to Opportunity through Denver's Department of Public Health and Environment's neighborhood equity index, access to high-capacity transit, and access to centers and corridors. Overall, the subject sites have average access to opportunity with scores ranging from 2-4 out of 5. Additional details on scoring can be found in separate, attached exhibits. The proposed S-MX-3A and S-MX-5A are mixed-use, pedestrian-oriented districts that help improve the area's walkability through enhanced building siting standards. This legislative rezoning may not create direct impacts that result in an improvement of these indicators. However, improvement of built form standards will promote improved health outcomes and facilitate improved redevelopment outcomes.

Vulnerability to Displacement



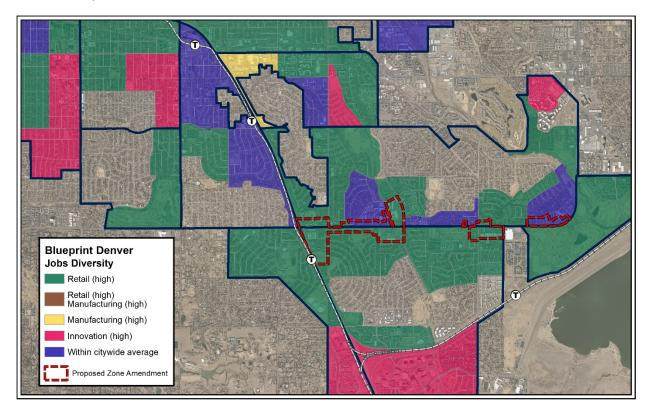
Vulnerability to Displacement compares three variables in a census tract to Denver as a whole. The three variables include, the percent of residents with less than a bachelor's degree, percent of renter-occupied units, and the median household income. This concept is used to stabilize "residents and businesses who are vulnerable to involuntary displacement due to increasing property values and rents" (p. 30). Most of the properties included in the rezoning scored a 0 or 1 out of 3 making the area not vulnerable or slightly vulnerable to displacement. Only two of the census tracts scored a 2 out of 3 making those areas somewhat vulnerable to displacement. These areas are the segment of the rezoning north of E. Hampden Ave. between S. Dayton Street and just west of S. Galena Street. This area is more vulnerable because it has a larger percentage of residents with less than a college degree and a lower household income than Denver as a whole. Rezoning the subject properties to S-MX-3A and S-MX-5A is not anticipated to increase the residents' vulnerability to displacement along the Hampden corridor because it is targeted at rezoning existing commercial properties to allow for better design outcomes and pedestrian accessibility. Generally, the proposed rezoning will not increase height entitlement for these properties and as such, is not anticipated to significantly increase property values. Therefore, the rezoning will maintain the existing metrics, if it does not improve them, especially for the most vulnerable parts of the corridor (E. Hampden Ave between S. Dayton and S. Galena).

Housing Diversity



As a *Blueprint Denver* Equity Concept, housing diversity refers to an area being able to offer residents a variety of housing options to accommodate households of different ages, sized and incomes. Housing Diversity examines the diversity of housing for an area by evaluating housing diversity, home size diversity, tenure diversity, housing costs, and the number of affordable housing units (Blueprint Denver Appendix C, p. 13). On a scale from 0 to 5, 5 being the most diverse, most census tracts included in the rezoning scored a 3, somewhat diverse. The proposed rezoning to S-MX-3A and S-MX-5A is targeted for existing commercial properties along Hampden Avenue, and it should not change the existing metrics because it will mainly improve design outcomes along the E. Hampden corridor. However, the metrics associated with housing diversity could improve if redevelopment were to occur and include residential development. Multi-unit residential uses are permitted in the S-MX-3A and S-MX-5A districts and could improve the diversity of renters to owners, for example.

Jobs Diversity



Access to a range of quality jobs enables people of different incomes and education levels to find employment and wealth building opportunities. To measure jobs diversity, the city looks at the number of jobs available and how the variety of these jobs compares to the variety of jobs citywide. Generally, the subject properties along Hampden are dissimilar to the city's overall job mix as there is more of an emphasis here on retail (shown in green). One exception would be the northwest corner of Hampden St. and S. Yosemite St. and the properties north of Hampden and east of S. Dayton St., these areas have a job mix that is similar to the city's overall job mix (purple on map). While it is expected that some areas of the city will have more jobs than others or a more prevalent job types, such as retail, patterns of predominant job types suggest that these areas may benefit from other job types so that residents in that area have additional options if there is a slowdown in retail sales. The S-MX-3A and S-MX-5A allow for a variety of commercial uses such as office which could promote more innovation jobs and strengthen the overall job mix of the area.

Other Applicable Blueprint Denver Policy Recommendations

Blueprint Denver provides recommendations related to properties that retained zoning from the Former Chapter 59 zoning code. LUBF General, Policy 3, Strategy A - Rezone properties from the Former Chapter 59 zoning code so that the entire city is covered by the DZC, including continuing to incentivize owners to come out of the old code (p. 73). The proposed rezoning has properties currently with FC 59 zoning that will be rezoned to S-MX-3A or S-MX-5A, a standard zone district in the Denver Zone Code and is consistent with Blueprint Denver.

Rezoning Application #2018I-00182 Southmoor/Hampden Legislative Rezoning August 18, 2020

Additionally, *Blueprint Denver* encourages better design outcomes for suburban and urban edge contexts. *LUBF Design Quality & Preservation, Policy 5, Strategy A – Revise large build-to and setback ranges currently allowed in mixed use/commercial zone districts in the suburban and urban edge contexts. <i>Although these contexts should have some flexibility beyond the more urban contexts, building placement in mixed-use areas should still provide an active, pedestrian-friendly environment that is accessible through all modes of transportation* (p. 103). The proposed zone districts, S-MX-3A and S-MX-5A, have setbacks and build-to that require buildings to be closer to the street and do not allow parking between the primary street and the building. This will help create pedestrian-friendly places along Hampden Ave. and within the suburban neighborhood context.

B. Uniformity of District Regulations and Restrictions

The proposed official map amendment results in regulations and restrictions that are uniform for each kind of building throughout each district having the same classification and bearing the same symbol or designation on the official map, but the regulations in one district may differ from those in other districts (DZC 12.4.10.7.B).

The proposed map amendment would rezone all properties within the defined area currently zoned S-MX-3, -5, and Former Chapter 59 to either S-MX-3A or S-MX-5A and would thus result in uniform regulations across the area with regards to the individual zone district. No waivers or conditions are requested.

C. Public Health, Safety and General Welfare

The proposed official map amendment furthers the public health, safety and general welfare of the City (DZC 12.4.10.7.C).

The City has adopted multiple plans in the interest of public health, safety and the general welfare including *Comprehensive Plan 2040* and *Blueprint Denver*. As described in detail above, the legislative rezoning furthers the goals, policies and strategies in these City plans, and thus by implementing them furthers the health, safety and welfare of the City. Moreover, bringing the properties with Former Chapter 59 zoning into the Denver Zoning Code furthers the general welfare of the city and furthers Blueprint Denver's goals to "Rezone properties from the Former Chapter 59 zoning code so that the entire city is covered by the DZC" (p. 73). This rezoning would help achieve that result.

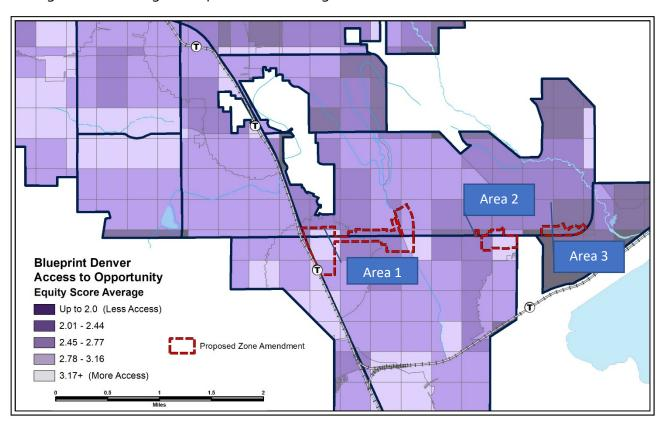
In addition to furthering the public health and safety by implementing the City's adopted plans, the proposed rezoning furthers the general public health, safety and welfare of Denver residents, land owners and businesses by implementing zone districts that contain enhanced design standards that reinforce the desired character of the Hampden corridor and encourage better built form outcomes fostering a more pedestrian-oriented character.



Blueprint Denver – Equity Concepts Analysis Framework

The following is intended to serve as a more detailed framework for evaluation of the Blueprint Denver Equity Concepts. For more details on the methodology for the specific indicators of the equity concepts, please see *Blueprint Denver* Appendix C: Equity Concepts Methodology.

The legislative rezoning is comprised of three large areas. Please see below.



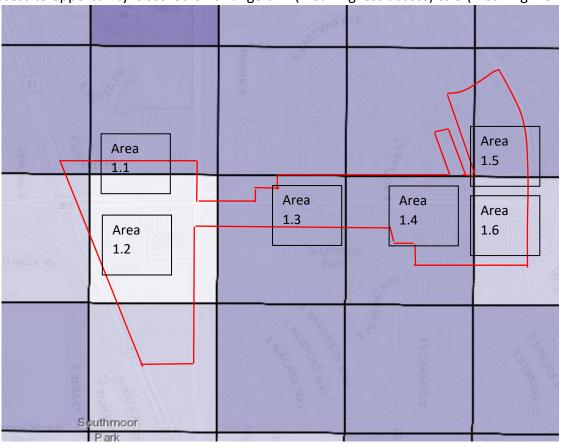
Next, each area is broken up into sub-areas (typically using census tracts) for the purpose of reporting out equity concept data points.



Improving Access to Opportunity

Creating more equitable access to quality-of-life amenities, health and quality education.

Access to opportunity is scored on a range of 1 (meaning less access) to 5 (meaning more access)





Indicator of Equity	Area 1.1	Area 1.2	Area 1.3	Area 1.4	Area 1.5	Area 1.6
DDPHE Equity	Social	Social	Social	Social	Social	Social
Index	Determinants of	Determinants of	Determinants of	Determinants of	Determinants of	Determinants of
	Health: 4, More	Health: 4, More	Health: 4, More	Health: 4, More	Health: 3.5,	Health: 4, More
	Equitable	Equitable	Equitable	Equitable	Somewhat	Equitable
	(14% of 25-year-	(14% of 25-year-	(14% of 25-year-	(14% of 25-year-	Equitable	(14% of 25-year-
	olds and older	olds and older	olds and older	olds and older	(16% of 25-year-	olds and older
	without a high	without a high	without a high	without a high	olds and older	without a high
	school degree; 1%	school degree; 1%	school degree; 1%	school degree; 1%	without a high	school degree; 1%
	of families below	of families below	of families below	of families below	school degree; 7%	of families below
	the federal	the federal	the federal	the federal	of families below	the federal
	poverty line)	poverty line)	poverty line)	poverty line)	the federal	poverty line)
	Built Environment:	Built Environment:	Built Environment:	Built Environment:	poverty line)	Built
	2, Less Equitable	2.5, Less Equitable	2, Less Equitable	2.5, Less Equitable	Built	Environment: 2.5,
	(29% of housing	(40% of housing	(29% of housing	(40% of housing	Environment: 2,	Less Equitable
	units within ¼ mile	units within ¼ mile	units within ¼ mile	units within ¼	Less Equitable	(40% of housing
	walk of a Park;	walk of a Park;	walk of a Park;	mile walk of a	(29% of housing	units within ¼
	30% of residents	31% of residents	30% of residents	Park; 31% of	units within ¼	mile walk of a
	within ¼ mile walk	within ¼ mile walk	within ¼ mile walk	residents within ¼	mile walk of a	Park; 31% of
	to full service	to full service	to full service	mile walk to full	Park; 30% of	residents within ¼
	grocery store)	grocery store)	grocery store)	service grocery	residents within ¼	mile walk to full
	Access to	Access to	Access to	store)	mile walk to full	service grocery
	Healthcare: 2, Less	Healthcare: 3,	Healthcare: 2, Less	Access to	service grocery	store)
	Equitable (21% of	Somewhat	Equitable (21% of	Healthcare: 3,	store)	Access to
	women that	Equitable (19% of	women that	Somewhat	Access to	Healthcare: 3,
	receive no	women that	receive no	Equitable (19% of	Healthcare: 2,	Somewhat
	prenatal care	receive no	prenatal care	women that	Less Equitable	Equitable (19% of
	during the first	prenatal care	during the first	receive no	(21% of women	women that
	trimester of	during the first	trimester of	prenatal care	that receive no	receive no
	pregnancy)	trimester of	pregnancy)	during the first	prenatal care	prenatal care
	Child Obesity: 3,	pregnancy)	Child Obesity: 3,	trimester of	during the first	during the first
	Somewhat		Somewhat	pregnancy)	trimester of	trimester of
	Equitable		Equitable		pregnancy)	pregnancy)



Average Access to Opportunity	2.5, Average Access	3.6, Above Average Access	2.8, Average Access	3, Average Access	3, Average Access	3, Average Access
Access to Centers and Corridors	Avg: 2, 25-49% of area is covered by walk, bike, and driveshed to center or corridor (Local 1, Community, 1, Regional 5)	Avg: 5, 100% of the area is covered by a walk, bike, or driveshed to a center or corridor. (Local 5, Community 5, Regional 5)	Avg: 3, 50-74% of the area is covered by a walk, bike, or driveshed to a center or corridor. (Local 1, Community 4, Regional 5)	Avg: 2, 25-49% of the area is covered by a walk, bike, or driveshed to a center or corridor. (Local 1, Community 1, Regional 5)	Avg: 4, 50-74% of the area is covered by a walk, bike, or driveshed to a center or corridor. (Local 1, Community 5, Regional 5)	4, 50-74% of the area is covered by a walk, bike, or driveshed to a center or corridor. (Local 1, Community 5, Regional 5)
Access to Transit	1, has access to transit	1, Access to Transit	0, No access to transit	0, No Access to Transit	0, No access to transit	0, no access to transit
		Total DDPHE Equity Index 3.7		Total DDPHE Equity Index 3.7	Total DDPHE Equity Index 3.1	Total DDPHE Equity Index 3.7
	Total DDPHE Equity Index 3.1	More Equitable (Life expectancy is 81 years)	Total DDPHE Equity Index 3.1	More Equitable (Life expectancy is 81 years)	More Equitable (Life expectancy is 81 years)	More Equitable (Life expectancy is 81 years)
	and youth are obese) Life Expectancy: 4, More Equitable (Life expectancy is 82 years)	Somewhat Equitable (13% of children and youth are obese) Life Expectancy: 4,	and youth are obese) Life Expectancy: 4, More Equitable (Life expectancy is 83 years)	Somewhat Equitable (13% of children and youth are obese) Life Expectancy: 4,	Somewhat Equitable (14% of children and youth are obese) Life Expectancy: 4,	Somewhat Equitable (13% of children and youth are obese) Life Expectancy: 4,
& DEVELOPI	(14% of children	Child Obesity: 3,	(14% of children	Child Obesity: 3,	Child Obesity: 3,	Child Obesity: 3,



Moving on, this equity concept framework below is evaluating the improving access to opportunity equity concept of the "second area" primarily comprised of properties surrounding the intersection of S. Yosemite and E. Hampden Ave. This area is broken up into four sub-areas.

Improving Access to Opportunity – Area 2

Creating more equitable access to quality-of-life amenities, health and quality education.

Access to opportunity is scored on a range of 1 (meaning less access) to 5 (meaning more access)





Indicator of Equity	Area 2.1	Area 2.2	Area 2.3	Area 2.4
DDPHE Equity Index	Social Determinants of Health:	Social Determinants of Health: 3.5,	Social Determinants of Health:	Social Determinants of Health: 4,
	3.5, Somewhat Equitable	Somewhat Equitable	3, Somewhat Equitable	More Equitable
	(16% of 25-year-olds and older	(16% of 25-year-olds and older	(24% of 25-year-olds and older	(18% of 25-year-olds and older
	without a high school degree; 7%	without a high school degree; 7%	without a high school degree;	without a high school degree; 1%
	of families below the federal	of families below the federal	11% of families below the	of families below the federal
	poverty line)	poverty line)	federal poverty line)	poverty line)
	Built Environment: 2, Less	Built Environment: 2, Less	Built Environment: 2, Less	Built Environment: 2.5, Less
	Equitable	Equitable	Equitable	Equitable
	(29% of housing units within 1/4	(29% of housing units within ¼	(29% of housing units within 1/4	(40% of housing units within 1/4
	mile walk of a Park; 30% of	mile walk of a Park; 30% of	mile walk of a Park; 30% of	mile walk of a Park; 31% of
	residents within ¼ mile walk to	residents within ¼ mile walk to full	residents within ¼ mile walk to	residents within ¼ mile walk to full
	full service grocery store)	service grocery store)	full service grocery store)	service grocery store)
	Access to Healthcare: 2, Less	Access to Healthcare: 2, Less	Access to Healthcare: 2, Less	Access to Healthcare: 3,
	Equitable (21% of women that	Equitable (21% of women that	Equitable (21% of women that	Somewhat Equitable (19% of
	receive no prenatal care during	receive no prenatal care during	receive no prenatal care during	women that receive no prenatal
	the first trimester of pregnancy)	the first trimester of pregnancy)	the first trimester of pregnancy)	care during the first trimester of
	Child Obesity: 3, Somewhat	Child Obesity: 3, Somewhat	Child Obesity: 3, Somewhat	pregnancy)
	Equitable	Equitable	Equitable	Child Obesity: 3, Somewhat
	(14% of children and youth are	(14% of children and youth are	(14% of children and youth are	Equitable
	obese)	obese)	obese)	(13% of children and youth are
	Life Expectancy: 4, More	Life Expectancy: 4, More Equitable	Life Expectancy: 3, More	obese)
	Equitable	(Life expectancy is 81 years)	Equitable	Life Expectancy: 5, Most Equitable
	(Life expectancy is 81 years)		(Life expectancy is 79 years)	(Life expectancy is 83 years)
Access to Transit	0, has no access to transit	0, has no Access to Transit	0, No access to transit	0, No Access to Transit
Access to Centers and	Avg: 3, 50-74% of area is covered	Avg: 2, 25-49% of the area is	Avg: 5, 100% of the area is	Avg: 5, 100% of the area is
Corridors	by walk, bike, and driveshed to	covered by a walk, bike, or	covered by a walk, bike, or	covered by a walk, bike, or
301114013	of Hain, Sine, and anvestica to	ostered by a want, once, or	driveshed to a center or	oovered by a want, bite, or



α DEVELOPI	11-1XII			
	center or corridor (Local 1,	driveshed to a center or corridor.	corridor. (Local 5, Community 5,	driveshed to a center or corridor.
	Community, 4, Regional 5)	(Local 1, Community 1, Regional 5)	Regional 5)	(Local 5 Community 5, Regional 5)
Average Access to	3, Average Access	2, Below Average Access	3, Average Access	4, Above Average Access
Opportunity				

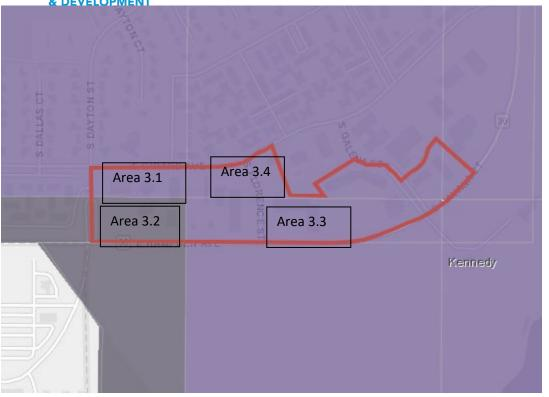
The legislative rezoning is comprised of three large areas. As the areas are so large, this equity concept framework is evaluating the "third" primarily comprised of commercial properties east of S. Dayton Street on E. Hampden Ave to just east of S. Galena Street. Please see maps below:

Improving Access to Opportunity – Area 3

Creating more equitable access to quality-of-life amenities, health and quality education.

Access to opportunity is scored on a range of 1 (meaning less access) to 5 (meaning more access)





Indicator of Equity	Area 3.1	Area 3. 2	Area 3.3	Area 3.4
DDPHE Equity	Social Determinants of Health: 3,	Social Determinants of Health:	Social Determinants of	Social Determinants of Health:
Index	Somewhat Equitable	3, Somewhat Equitable	Health: 3, Somewhat	3, Somewhat Equitable
	(24% of 25-year-olds and older	(24% of 25-year-olds and older	Equitable	(24% of 25-year-olds and older
	without a high school degree; 11%	without a high school degree;	(24% of 25-year-olds and	without a high school degree;
	of families below the federal	11% of families below the	older without a high school	11% of families below the
	poverty line)	federal poverty line)	degree; 11% of families	federal poverty line)
	Built Environment: 2, Less Equitable	Built Environment: 2, Less	below the federal poverty	Built Environment: 2, Less
	(29% of housing units within ¼ mile	Equitable	line)	Equitable
	walk of a Park; 30% of residents	(29% of housing units within 1/4	Built Environment: 2, Less	(29% of housing units within ¼
	within ¼ mile walk to full service	mile walk of a Park; 30% of	Equitable	mile walk of a Park; 30% of
	grocery store)			



Opportunity				
Average Access to	2, Below Average Access	1, Low Access	2, Below Average Access	2, Below Average Access
Access to Centers and Corridors	Avg: 3, 50-74% of area is covered by walk, bike, and driveshed to center or corridor (Local 1, Community, 3, Regional 5)	Avg: 0, 0-25% of the area is covered by a walk, bike, or driveshed to a center or corridor. (Local 0, Community 0, Regional 0)	Avg: 2, 25-49% of the area is covered by a walk, bike, or driveshed to a center or corridor. (Local 1, Community 1, Regional 5)	Avg: 2, 25-49% of the area is covered by a walk, bike, or driveshed to a center or corridor. (Local 1, Community 1, Regional 5)
Access to Transit	0, has no access to transit	0, has no Access to Transit	0, No access to transit	0, No Access to Transit
	receive no prenatal care during the first trimester of pregnancy) Child Obesity: 3, Somewhat Equitable (14% of children and youth are obese) Life Expectancy: 3, More Equitable (Life expectancy is 79 years)	Access to Healthcare: 2, Less Equitable (21% of women that receive no prenatal care during the first trimester of pregnancy) Child Obesity: 3, Somewhat Equitable (14% of children and youth are obese) Life Expectancy: 3, More Equitable (Life expectancy is 79 years)	residents within ¼ mile walk to full service grocery store) Access to Healthcare: 2, Less Equitable (21% of women that receive no prenatal care during the first trimester of pregnancy) Child Obesity: 3, Somewhat Equitable (14% of children and youth are obese) Life Expectancy: 3, More Equitable (Life expectancy is 79 years)	Access to Healthcare: 2, Less Equitable (21% of women that receive no prenatal care during the first trimester of pregnancy) Child Obesity: 3, Somewhat Equitable (14% of children and youth are obese) Life Expectancy: 3, Somewhat Equitable (Life expectancy is 79 years)
	Access to Healthcare: 2, Less Equitable (21% of women that	residents within ¼ mile walk to full service grocery store)	(29% of housing units within ¼ mile walk of a Park; 30% of	residents within ¼ mile walk to full service grocery store)

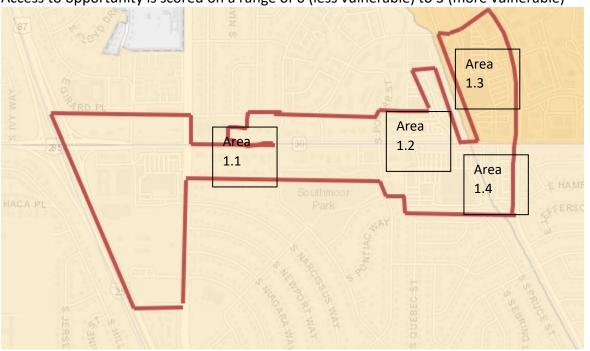
Reducing Vulnerability to Displacement – Area 1

Creating more equitable access to quality-of-life amenities, health and quality education.



COMMUNITY PLANNING
& DEVELOPMENT

Access to opportunity is scored on a range of 0 (less vulnerable) to 3 (more vulnerable)



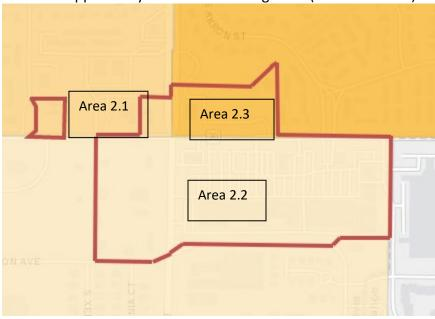
Indicator of Vulnerability	Area 1.1	Area 1.2	Area 1.3	Area 1.4
to Displacement				
Percent of population	0, Not Vulnerable (47% of	0, Not Vulnerable (43% of	0, Not Vulnerable (47% of	0, Not Vulnerable (51% of
with less than a college	25-year-olds and older	25-year-olds and older	25-year-olds and older	25-year-olds and older
degree	with less than a college			
	degree which is lower			
	than Denver's Average of			
	52%)	52%)	52%)	52%)
Percent of renter-	0, Not Vulnerable (31%	0, Not Vulnerable (49%	1, Vulnerable (60%	0, Not Vulnerable (39%
occupied units	renters which is lower	renters which is lower	renters which is higher	renters which is lower
	than Denver's average of			
	50%)	50%)	50%)	50%)



Median Household	0, Not Vulnerable	0, Not Vulnerable	0, Not Vulnerable	0, Not Vulnerable
Income	(\$66,462 median	(\$68,333 median	(\$65,549 median	(\$64,865 median
	household income, more	household income, more	household income, more	household income, more
	than Denver's median	than Denver's median	than Denver's median	than Denver's median
	household income which	household income which	household income which	household income which
	is \$63,793)	is \$63,793)	is \$63,793)	is \$63,793)
Total Indicators of	0, Not Vulnerable	0, Not Vulnerable	1, slightly Vulnerable	0, Not Vulnerable
Vulnerability to				
Displacement				

Reducing Vulnerability to Displacement – Area 2

Creating more equitable access to quality-of-life amenities, health and quality education. Access to opportunity is scored on a range of 0 (less vulnerable) to 3 (more vulnerable)



Indicator of Vulnerability	Area 2.1	Area 2.2	Area 2.3
to Displacement			

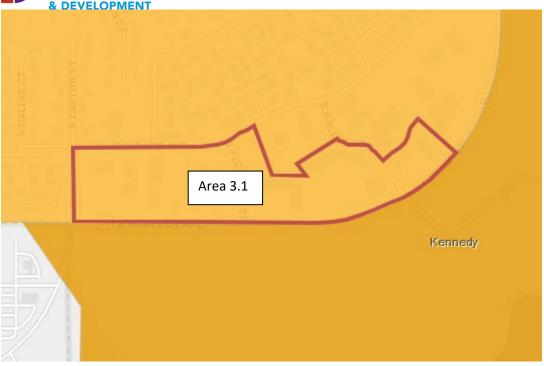


Percent of population	0, Not Vulnerable (47% of 25-	0, Not Vulnerable (51% of 25-year-olds	1, Vulnerable (62% of 25-year-olds and
with less than a college	year-olds and older with less than	and older with less than a college	older with less than a college degree
degree	a college degree which is lower	degree which is lower than Denver's	which is lower than Denver's Average
	than Denver's Average of 52%)	Average of 52%)	of 52%)
Percent of renter-	1, Vulnerable (60% renters which	0, Not Vulnerable (39% renters which is	0, Not Vulnerable (48% renters which
occupied units	is lower than Denver's average of	lower than Denver's average of 50%)	is higher than Denver's average of
	50%)		50%)
Median Household	0, No Vulnerable (\$65,549	0, Not Vulnerable (\$64,865 median	1, Vulnerable (\$55,284 median
Income	median household income, less	household income, less than Denver's	household income, less than Denver's
	than Denver's median household	median household income which is	median household income which is
	income which is \$63,793)	\$63,793)	\$63,793)
Total Indicators of	1, Slightly Vulnerable	0, Not Vulnerable	2, Somewhat Vulnerable
Vulnerability to			
Displacement			

Reducing Vulnerability to Displacement – Area 3

Creating more equitable access to quality-of-life amenities, health and quality education. Access to opportunity is scored on a range of 0 (less vulnerable) to 3 (more vulnerable)



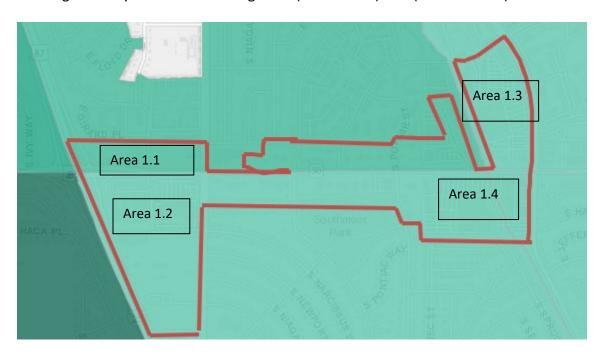


Indicator of Vulnerability to	Area 3.1
Displacement	
Percent of population with less	1, Vulnerable (62% of 25-year-olds and older with less than a college degree which is lower than Denver's
than a college degree	Average of 52%)
Percent of renter-occupied units	0, Not Vulnerable (48% renters which is lower than Denver's average of 50%)
Median Household Income	1, Vulnerable (\$55,284 median household income, less than Denver's median household income which is
	\$63,793)



Expanding Housing Diversity – Area 1

Creating more equitable access to quality-of-life amenities, health and quality education. Housing Diversity is scored on a range of 0 (less diverse) to 5 (More diverse)



Indicator of Housing	Area 1.1	Area 1.2	Area 1.3	Area 1.4
Diversity				
Percent of middle-density	0, Not Diverse (18% of	0, Not Diverse (20% of	1, Diverse (25% of housing	1, Diverse (28% of housing
housing	housing with 2-19 units	housing with 2-19 units	with 2-19 units compared	with 2-19 units compared
	compared to Denver	compared to Denver	to Denver which as 19%	to Denver which as 19%
	which as 19% middle	which as 19% middle	middle density housing)	middle density housing)
	density housing)	density housing)		
Home size diversity	1, Diverse (mixed ratio of			
	housing unit counts)	housing unit counts)	housing unit counts)	housing unit counts)

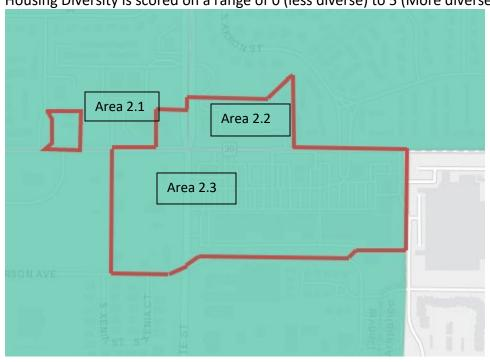


Ownership compared to	0, Not Diverse (69%	1, Diverse (51% owners	0, Not Diverse (39%	0, Not Diverse (61%
rental	owners and 31% renters	and 49% renters	owners and 60% renters	owners and 39% renters
	compared to Denver's	compared to Denver's	compared to Denver's	compared to Denver's
	50% owners and 50%	50% owners and 50%	50% owners and 50%	50% owners and 50%
	renters)	renters)	renters)	renters)
Housing Costs	1, Diverse (Housing cost	1, Diverse (Housing cost	1, Diverse (Housing cost	1, Diverse (Housing cost
	ratio is mixed – ratio of	ratio is mixed – ratio of	ratio is mixed – ratio of	ratio is mixed – ratio of
	housing affordable	housing affordable	housing affordable	housing affordable
	earning up to 80% AMI	earning up to 80% AMI	earning up to 80% AMI	earning up to 80% AMI
	and over 120% AMI)	and over 120% AMI)	and over 120% AMI)	and over 120% AMI)
Number of income	0, Not Diverse (subject	0, Not Diverse (subject	0, Not Diverse (subject	0, Not Diverse (subject
restricted units	site census tracts have	site census tracts have	site census tracts have	site census tracts have
	less (0) than the citywide	less (134) than the	less (0) than the citywide	less (64) than the citywide
	average of 163 units per	citywide average of 163	average of 163 units per	average of 163 units per
	census tract)	units per census tract)	census tract)	census tract)
Total Indicators of	2, Less Diverse	3, Somewhat Diverse	3, Somewhat Diverse	3, Somewhat Diverse
Vulnerability to				
Displacement				



Expanding Housing Diversity – Area 2

Creating more equitable access to quality-of-life amenities, health and quality education. Housing Diversity is scored on a range of 0 (less diverse) to 5 (More diverse)



Indicator of Housing	Area 2.1	Area 2.2	Area 2.3
Diversity			
Percent of middle-density	1, Diverse (25% of housing with 2-19	1, Diverse (27% of housing with 2-19	1, Diverse (51% of housing with 2-19
housing	units compared to Denver which as	units compared to Denver which as	units compared to Denver which as
	19% middle density housing)	19% middle density housing)	19% middle density housing)
Home size diversity	1, Diverse (mixed ratio of housing	1, Diverse (mixed ratio of housing unit	1, Diverse (mixed ratio of housing
	unit counts)	counts)	unit counts)



Ownership compared to	0, Not Diverse (40% owners and 60%	0, Not Diverse (61% owners and 39%	1, Diverse (52% owners and 48%
rental	renters compared to Denver's 50%	renters compared to Denver's 50%	renters compared to Denver's 50%
	owners and 50% renters)	owners and 50% renters)	owners and 50% renters)
Housing Costs	1, Diverse (Housing cost ratio is	1, Diverse (Housing cost ratio is mixed –	0, Not Diverse (Housing cost ratio is
	mixed – ratio of housing affordable	ratio of housing affordable earning up	mixed – ratio of housing affordable
	earning up to 80% AMI and over	to 80% AMI and over 120% AMI)	earning up to 80% AMI and over
	120% AMI)		120% AMI)
Number of income	0, Not Diverse (subject site census	0, Not Diverse (subject site census	0, Not Diverse (subject site census
restricted units	tracts have less (0) than the citywide	tracts have less (64) than the citywide	tracts have less (17) than the
	average of 163 units per census	average of 163 units per census tract)	citywide average of 163 units per
	tract)		census tract)
Total Indicators of	3, Somewhat Diverse	3, Somewhat Diverse	3, Somewhat Diverse
Vulnerability to			
Displacement			

Expanding Housing Diversity – Area 3

Creating more equitable access to quality-of-life amenities, health and quality education. Housing Diversity is scored on a range of 0 (less diverse) to 5 (More diverse)

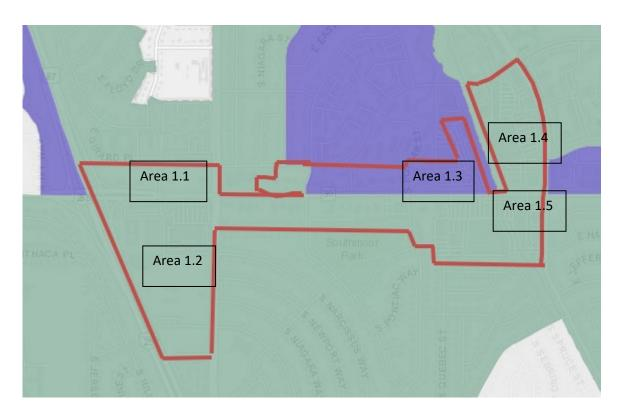




Indicator of Housing Diversity	Area 3.1
Percent of middle-density housing	1, Diverse (53% of housing with 2-19 units compared to Denver which as 19% middle density housing)
Home size diversity	1, Diverse (mixed ratio of housing unit counts)
Ownership compared to rental	1, Diverse (52% owners and 48% renters compared to Denver's 50% owners and 50% renters)
Housing Costs	0, Not Diverse (Housing cost ratio is high – most of housing affordable earning over 120% AMI)
Number of income restricted units	0, Not Diverse (subject site census tracts have less (17) than the citywide average of 163 units per census tract)
Total Indicators of Vulnerability to Displacement	3, Somewhat Diverse

Expanding Jobs Diversity – Area 1

Creating more equitable access to quality-of-life amenities, health and quality education.



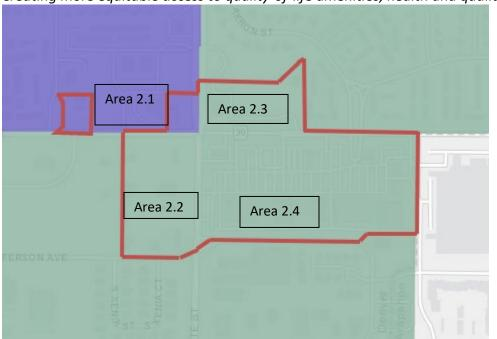


	Area 1	Area 2	Area 3	Area 4	Area 5
Total Jobs	540 jobs (predominantly	2,649 jobs	966 jobs (mix is	688 jobs (predominantly	1,668 jobs
	retail)	(predominantly	similar to City's	retail)	(predominantly retail)
		retail)	overall job mix)		
Retail	85% (More than the	84% (More than the	55% (More than the	81% (More than the	86% (More than the
	Citywide average of 54%)	Citywide average of	Citywide average of	Citywide average of 54%)	Citywide average of 54%)
		54%)	54%)		
Innovation	15% (Less than the	14% (Less than the	45% (More than the	12% (Less than the	14% (Less than the
	Citywide average of 36%)	Citywide average of	Citywide average of	Citywide average of 36%)	Citywide average of 36%)
		36%)	36%)		
Manufacturing	0.2% (Less than the	1% (Less than the	0.2% (Less than the	8% (Less than the	0.3% (Less than the
	Citywide average of 11%)	Citywide average of	Citywide average of	Citywide average of 11%)	Citywide average of 11%)
		11%)	11%)		



Expanding Jobs Diversity – Area 2

Creating more equitable access to quality-of-life amenities, health and quality education.

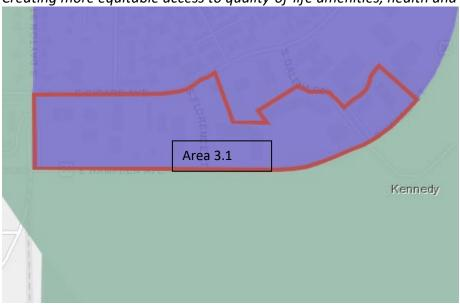


	Area 2.1	Area 2.2	Area 2.3	Area 2.4
Total Jobs	302 jobs (similar mix to city as a whole)	688 jobs (predominantly retail)	145 jobs (predominantly retail)	1,585 jobs (predominantly retail)
Retail	53% (Less than the Citywide average of 54%)	81% (More than the Citywide average of 54%)	86% (More than the Citywide average of 54%)	76% (More than the Citywide average of 54%)
Innovation	42% (More than the Citywide average of 36%)	12% (Less than the Citywide average of 36%)	12% (Less than the Citywide average of 36%)	22% (Less than the Citywide average of 36%)
Manufacturing	5% (Less than the Citywide average of 11%)	8% (Less than the Citywide average of 11%)	3% (Less than the Citywide average of 11%)	2% (Less than the Citywide average of 11%)



Expanding Jobs Diversity – Area 3

Creating more equitable access to quality-of-life amenities, health and quality education.



	Area 3.1
Total Jobs	1,102 jobs (similar mix to city's overall job mix)
Retail	60% (More than the Citywide average of 54%)
Innovation	32% (Less than the Citywide average of 36%)
Manufacturing	8% (Less than the Citywide average of 11%)

		Primary B	Building Form	Standard	s in Existir	g and Pro	posed Dist	ricts Table	- Area 1		
		_				B-3 with	B-3 with		P-1 with		
Design	S-MX-5, UO-1,		S-MX-2	R-MU-30	B-3	Wiavers	Waivers		Waivers	S-MX-3A	S-MX-5A
Standards	UO-2 (existing)	S-MX-3 (existing)	(existing)	(existing)	(existing)	(existing)	(existing)	B-1 (existing)	(existing)	(proposed)	(proposed)
	Drive Thru		Drive Thru								
	Services,	Drive Thru	Servcies,								
Primary	Drive Thru	Services,	Drive Thru								
Building	Restaurants,	Drive Thru	Restaurants,								
Forms	General,	Restaurants,	General							General,	General,
Allowed	Shopfront	Shopfront	Shopfront	NA	NA	NA	NA	NA	NA	Shopfront	Shopfront
	3 /45' (Drive				NA / 75'	NA / 75'	NA / 75'	NA / 75'	NA (only		
	Thru forms);				when	when	when	when	permits		
Stories/He	5/70' (other				within	within	within	within	parking of		
ights	permitted				175' of a	175' of a	175' of a	175' of a	vehicles		
(max)	forms)	3 /45'	2 / 30'	NA / 140'	protected	protected	protected	protected	and right	3 / 45'	5 / 70'
Floor Area Ratio	NA	NA	NA	NA	1:1	1:1	1:1	1:1	NA	NA	NA
	NA (drive thru	NA (drive thru	NA (drive								
Primary	services); 50%	services); 50%	thru							60%	60%
Build-To	(General);	(General);	services);							(General);	(General);
Percentag	75%	75%	50%							75%	75%
es (min)	(Shopfront)	(Shopfront)	(General);	NA	NA	NA	NA	NA	NA	(Shopfront)	(Shopfront)
	services); 0'- 80' or 0'-150' (for General form GFA	, , , , , , , , , , , , , , , , , , ,	thru services); 0'- 80' or 0'-150' (for General							0' - 20'	0' - 20'
Primary	greater than	greater than	form GFA							(General); 0' -	(General); 0'
Build-To	20,000); 0'-5	_	greater than							(General); U	- 5'
			_	NIA	NI A	NI A	l _{NIA}	NIA	NI A		_
Ranges	(Shopfront)	(Shopfront)	20,000); 0'-5	INA	NA	NA	NA	NA	NA	(Shopfront)	(Shopfront)

						B-3 with	B-3 with		P-1 with		
Design	S-MX-5, UO-1,		S-MX-2	R-MU-30	B-3	Wiavers	Waivers		Waivers	S-MX-3A	S-MX-5A
Standards	UO-2 (existing)	S-MX-3 (existing)	(existing)	(existing)	(existing)	(existing)	(existing)	B-1 (existing)	(existing)	(proposed)	(proposed)
				10' (single							
Primary				and two							
Setbacks				unit							
(min)	0'	0'	0'	uses); 0'	5'	5'	5'	10'	20'	0'	0'
Surface											
Parking											
between											
building	Allowed/Allo	Allowed/Allo	Allowed/Allo								
and	wed; Not	wed; Not	wed; Not								
Primary	Allowed/Not	Allowed/Not	Allowed/Not							Not	Not
Street/Sid	Allowed	Allowed	Allowed	Allowed/	Allowed/A	Allowed/A	Allowed/A	Allowed/A	Site can be	Allowed/Allo	Allowed/All
e Street	(Shopfront)	(Shopfront)	(Shopfront)	Allowed	llowed	llowed	llowed	llowed	all parking	wed	owed

Primary Building Form Standards in Existing and Proposed Districts Table - Area 2								
S-CC-3x (existing)	B-2 (existing)	B-3 (existing)	PUD 173 (existing)	PUD 198 (existing)	S-MX-3A (proposed)	S-MX-5A (proposed)		
Drive Thru Services,								
· ·			l		<u>-</u>	General,		
General	NA	NA	NA	NA	Shopfront	Shopfront		
3 /45'	within 175' of a protected	within 175' of a protected	1 / 18'	1 / 19'	3 / 45'	5 / 70'		
3 7 +3	district	district	1 / 10	1 / 13	3 / 43	3 / 70		
NA	1:1	1:1	NA	.77:1	NA	NA		
NA	NA	NA	NA	NA	60% (General); 75% (Shopfront)	60% (General); 75% (Shopfront)		
NA	NA	NA	NA	NA	0' - 20' (General); 0' - 5' (Shopfront)	0' - 20' (General); 0' - 5' (Shopfront)		
0'	5'	ς'	Q5'	41 '	0'	0'		
	Allowed/Allow	Allowed/Allowe	No Parking	No Parking	Not Allowed/Allow	Not Allowed/Allow		
	S-CC-3x (existing) Drive Thru Services, Drive Thru Restaurants, General 3 /45' NA	S-CC-3x (existing) Drive Thru Services, Drive Thru Restaurants, General NA NA / 75' when within 175' of a protected district NA 1:1 NA NA NA NA NA NA NA NA NA N	S-CC-3x (existing) Drive Thru Services, Drive Thru Restaurants, General NA NA / 75' when within 175' of a protected district NA 1:1 NA NA NA NA NA NA NA NA Allowed/Allow Allowed/Allowe	S-CC-3x (existing) B-2 (existing) B-3 (existing) PUD 173 (existing) Pub 173 (existing) NA NA NA NA NA NA NA NA NA N	S-CC-3x (existing) B-2 (existing) B-3 (existing) PUD 173 (existing) PUD 198 (existing)	B-2 (existing) B-3 (existing) PUD 173 (existing) PUD 198 (existi		

Primary Building Form Standards in Existing and Proposed Districts Table - Area 3

Design Standards	S-CC-3x	B-3	B-3 with Waivers	S-MX-3A (proposed)	S-MX-5A (proposed)
Primary Building Forms Allowed	Drive Thru Services, Drive Thru Restaurants, General	NA	NA	General, Shopfront	General, Shopfront
Stories/Heights (max)	3 /45'	NA / 75' when within 175' of a protected district	NA / 75' when within 175' of a protected district	3 / 45'	5 / 70'
Floor Area Ratio	NA	1:1	1:1	NA	NA
Primary Build-To Percentages (min)	NA	NA	NA	60% (General); 75% (Shopfront)	60% (General); 75% (Shopfront)
Primary Build-To Ranges Primary Setbacks (min)	NA 0'	NA 5'	NA 5'	0' - 20' (General); 0' - 5' (Shopfront) 0'	0' - 20' (General); 0' - 5' (Shopfront) 0'
Surface Parking between building and Primary Street/Side Street		Allowed/Allowed	Allowed/Allowed	Not Allowed/Allowed	Not Allowed/Allowed

	Existing Context Table - Subject Properties								
Exhibit Area	Site Address	Existing Zoning	Existing Land Use	Existing Building Form/Scale	Existing Block, Lot, Street Pattern				
				5-story office building setback					
1	7600 E EASTMAN AVE	B-3	Ü	from the street					
				Single-story strip mall with surface					
3	3480 S GALENA ST	S-CC-3X	SHOPPETTE	parking					
3	3480 S GALENA ST APPRX	S-CC-3X		Single-story strip mall with surface parking					
_				Single-story self service car wash					
	6910 E GIRARD AVE	B-3		setback from the street					
3	9780 E GIRARD AVE	S-CC-3X		Single-story office building					
				3-story apartment complex with					
3	9850 E GIRARD AVE	S-CC-3X	APT MID-RISE>9 UNT,1-9STY						
				3-story apartment complex with					
3	9900 E GIRARD AVE	S-CC-3X		surface parking					
				4-story apartment complex with					
1	6200 E HAMPDEN AVE MISC	R-MU-30		ground floor retail					
				4-story apartment complex with					
1	6290 E HAMPDEN AVE -6410	R-MU-30		ground floor retail	Block patterns are irregular with				
				Single-story retail with surface	curvilinear streets and no alley				
1	6305 E HAMPDEN AVE	S-MX-5 UO-1, UO-2		parking	access.				
				Single-Story restaurnat with	access.				
1	6325 E HAMPDEN AVE	S-MX-5 UO-1, UO-2	Restaurant	surface parking					
1	6395 E HAMPDEN AVE	S-MX-5 UO-1, UO-2		Single-story drive thru coffee shop with surface parking					
1	6405 E HAMPDEN AVE	B-A-3 WAIVERS	FINANCIAL BLDG	Two-story bank with drive thru services and surface parking					
	C425 5 HAA 400 5N AVE	B A 2 14/4 II / EBS		Single-story retail with surface					
1	6435 E HAMPDEN AVE	B-A-3 WAIVERS		parking					
	C420 5 HAAABBEN AVE C445	B A 2 14/4 II / EBS		Single-story restaurant with					
1	6439 E HAMPDEN AVE -6445	B-A-3 WAIVERS		surface parking					
	C440 5 U44 4DD 5 V 4 V 5 C404	B A 2 14/4 II / EBS		Single-story retail with surface					
1	6449 E HAMPDEN AVE -6491	B-A-3 WAIVERS		parking					
				Two-story office building with					
1	6450 E HAMPDEN AVE	S-MX-5		surface parking					
	 	S 8 8 4 5		Two-story bank with drive thru					
1	6500 E HAMPDEN AVE	S-MX-3	OFFICE BLDG	services					

Exhibit					
Area	Site Address	Existing Zoning	Existing Land Use	Existing Building Form/Scale	Existing Block, Lot, Street Pattern
				To a stance office building with	
_	CCOO E HANADDENI ANG	C 1 4 1 2 2	OFFICE DI DC	Two-story office building with	
1	6600 E HAMPDEN AVE	S-MX-3	OFFICE BLDG	parking below the building Two-story office building with	4
1	GG20 E HANADDENI AVE	C MAY 2	OFFICE DI DC	· · · · · · · · · · · · · · · · · · ·	
1	6630 E HAMPDEN AVE	S-MX-3	OFFICE BLDG	surface parking Two-story office building with	4
1	6660 E HAMPDEN AVE	S-MX-3	OFFICE BLDG	surface parking	
	0000 E HAIVIPDEN AVE	3-IVIX-3	OFFICE BLDG	Three-story office building with	4
1	6740 E HAMPDEN AVE	S-MX-3	OFFICE BLDG	surface parking	
	0740 E HAWIF DEN AVE	J-1V1X-3	OTTICE BEDG	Single-story veterinary clinic with	-
1	6777 E HAMPDEN AVE	S-MX-2	MEDICAL BLDG	surface parking	
	5 2 W. BEITTIE	5 1777 E		Single-story office building with	1
1	6780 E HAMPDEN AVE	S-MX-3	OFFICE BLDG	surface parking	
					1
				Two-story office building with	
1	6800 E HAMPDEN AVE	S-MX-3	OFFICE BLDG	parking below the building	
					1
				Two-story medical office building	
1	6825 E HAMPDEN AVE	S-MX-2	MEDICAL BLDG	with surface parking	Block patterns are irregular
					with curvilinear streets and
				Two-story medical office building	
1	6850 E HAMPDEN AVE	S-MX-3	MEDICAL BLDG	with surface parking	no alley access.
				Single-story urgent care facility	
1	6895 E HAMPDEN AVE	S-MX-2	MEDICAL BLDG	with surface parking	
		S-MX-3 and B-3		Single-story bank with suface	
1	6900 E HAMPDEN AVE	WAIVERS	OFFICE BLDG	parking	
				Single-story bank with suface	
1	6900 E HAMPDEN AVE	S-MX-3	MEDICAL BLDG	parking	
				Single-story auto repair and tire	
1	6901 E HAMPDEN AVE	B-3	AUTO SERVICE	shop with surface parking	4
				Single-story retail with surface	
1	6909 E HAMPDEN AVE	B-3	RETAIL, MULTI	parking	4
1	7007 E HAMPDEN AVE	B-3	OFFICE BLDG	Single-story office building	4
1	7045 E HAMPDEN AVE	B-3	GAS STATION	Single-story gas station	4
				Single-story drive thru restaurant	
1	7075 E HAMDDEN AVE	B-3	EDANICHISE DEST	with surface parking	
1	7075 E HAMPDEN AVE	D-0	FRANCHISE REST	Single-story office building with	4
1	7100 E HAMBDEN AVE	C-MY-3	OFFICE BLDG	,	
1	7100 E HAMPDEN AVE	S-MX-3	OFFICE BLDG	surface parking	

Exhibit					
Area	Site Address	Existing Zoning	Existing Land Use	Existing Building Form/Scale	Existing Block, Lot, Street Pattern
1	7101 E HAMPDEN AVE B-	-3	MISC IMPS-TIE BACK	Surface Parking	
				Single-story restauant with surface	
1	7105 E HAMPDEN AVE B-	-3	RESTAURANT	parking	
				Single-story retail and restaurant	
1	7115 E HAMPDEN AVE B-	-3	RETAIL, MULTI	with surface parking	
				Single-story medical building with	
1	7120 E HAMPDEN AVE # 101 S-	-MX-3	MEDICAL CONDO	surface parking	
1	7120 5 1144 400 501 402	NAV 2	MEDICAL CONDO	Single-story medical building with	
1	7120 E HAMPDEN AVE # 102 S-	-MX-3	MEDICAL CONDO	surface parking	
				Two-story medical office building	
1	7150 E HAMPDEN AVE S-	-MX-3	OFFICE BLDG	with surface parking	
Т.	7130 E HAIVIF DEIVAVE	-IVIX-3	OTTICE BEDG	Single-story restaurant with	
1	7155 E HAMPDEN AVE B.	-3	FRANCHISE REST	surface parking	
1		-MX-3	MISC IMPS-TIE BACK	Surface Parking	
				Single-story pharmacy with drive	Block patterns are irregular
1	7190 E HAMPDEN AVE	-MX-3	MINI-DISCOUNT	thru services	
				Single-story retail store with	with curvilinear streets and
1	7195 E HAMPDEN AVE	-3	RETAIL, SINGLE	surface parking	no alley access.
				Two-story office building with	
1	7200 E HAMPDEN AVE S-	-MX-3	OFFICE BLDG	surface parking	
				Single-story auto repair and retail	
1	<u> </u>	-MX-3	RETAIL, MULTI	with surface parking	
1	7285 E HAMPDEN AVE S-	-MX-3	GAS STATION	Single-story gas station	
				Single-story retail store with	
1	7289 E HAMPDEN AVE S-	-MX-3	RETAIL, SINGLE	surface parking	
		NAV 2	SINIANICIAL BUBG	Single-story bank with drive thru	
1	7293 E HAMPDEN AVE S-	-MX-3	FINANCIAL BLDG	and suface parking	
				Single-story retail and restaurant	
1	7300 E HAMPDEN AVE B-	2 and D 1 \\\\\\\\\\\\\\\\\\\\\\\\\\\\\\\\\\	CHODDING CENTED DI DO	with surface parking	
1	7300 L HAIVIPDEN AVE	-3 and P-1 WAIVERS	SHOPPING CENTER BLDG	with surface parking	
1	7305 E HAMPDEN AVE S-	-MX-3	MISC. SITE IMPROVEMENTS	Surface Parking	
	7505 ETIMORI DENTAVE	141/1 3	IVIISC. SITE IIVII NO VEIVIEIVIS	Juliuce I di Kilig	
1	7405 E HAMPDEN AVE S-	-MX-3	MISC. SITE IMPROVEMENTS	Surface Parking	
	J. 122 2 1 1 1 1 1 2 1 1 1 1 1 1 1 1 1 1		S. S. E NO VEINENTS	Six-story office building with	
1	7555 E HAMPDEN AVE S-	-MX-5	OFFICE BLDG	surface parking	

Exhibit					
Area	Site Address	Existing Zoning	Existing Land Use	Existing Building Form/Scale	Existing Block, Lot, Street Pattern
				Single-story retail with surface	
1	7777 E HAMPDEN AVE	B-3	SHOPPING CENTER BLDG	parking	
				Single-story retail with surface	
1	7777 E HAMPDEN AVE	B-3	SHOPPING CENTER BLDG	parking	
				Single-story drive thru restaurant	
1	7785 E HAMPDEN AVE	S-MX-5	FRANCHISE REST	with surface parking	
				Two-story bank building with drive	
1	7995 E HAMPDEN AVE	S-MX-5	OFFICE BLDG	thru and surface parking	
				Single-story restaurant with	
2	8800 E HAMPDEN AVE	B-2	RESTAURANT	surface parking	
				Single-story office with surface	
2	8810 E HAMPDEN AVE	B-2	OFFICE BLDG	parking	
2	8850 E HAMPDEN AVE	B-2	MISC IMPS-TIE BACK	Surface Parking	
2	8888 E HAMPDEN AVE	B-2	FRANCHISE REST	Single-story drive thru restaurant	
2	8899 E HAMPDEN AVE	S-CC-3X	GAS STATION	Single-story gas station	
2	8900 E HAMPDEN AVE	B-3	GAS STATION	Single-story gas station	Block patterns are irregular
				Single-story bank with surface	with curvilinear streets and
2	8901 E HAMPDEN AVE	B-2	FINANCIAL BLDG	parking	no alley access.
				Single-story restaurant with	no aney access.
2	8921 E HAMPDEN AVE	B-2	RESTAURANT	surface parking	
			l		
2	8930 E HAMPDEN AVE	S-CC-3X	MINI-STORAGE	Three-story mini storage building	
2	0040 5 1144 400 541 41/5	0.00.00	ALITO CERVICE	Single-story auto repair with	
2	8940 E HAMPDEN AVE	S-CC-3X	AUTO SERVICE	surface parking Single-story veterinary clinic with	
2	0044 F HANADDEN AVE	D 2	VENINELC NAEDILINA		
2	8941 E HAMPDEN AVE	B-2	KENNELS-MEDIUM	surface parking	
_	OOCO E HANADDENI AVE. OOCO	n 2	CHODDING CENTED DI DO	Single-story retail with surface	
2	8960 E HAMPDEN AVE -8998	B-3 B-2	SHOPPING CENTER BLDG	parking	
2	8961 E HAMPDEN AVE	B-Z	VCNT LAND	Vacant Land Single story bank with drive thru	
, ,	9090 E HANADDENI AVE	n 2	CHODDING CENTED BY DC	Single-story bank with drive thru	
2	8980 E HAMPDEN AVE	B-3	SHOPPING CENTER BLDG	and suface parking	
2	OOOO E HAMBDEN AVE ARREV	р 2	CHODDING CENTED DI DO	Single-story retail store with surface parking	
2	9000 E HAMPDEN AVE APPRX	B-3 B-3	SHOPPING CENTER BLDG	· ·	
2	9000 E HAMPDEN AVE APPRX	B-3	VCNT LAND	Vacant Land Single-story restaurant with	
_	OOFO F HANADDENI AVE	n 2	EDANICHICE DECT	surface parking (but has now	
2	9050 E HAMPDEN AVE	B-3	FRANCHISE REST	closed)	

Exhibit					
Area	Site Address	Existing Zoning	Existing Land Use	Existing Building Form/Scale Single-story retail with surface	Existing Block, Lot, Street Pattern
2	O2OO E HANADDENI AVE	D 2	CHODDING CENTED DI DC	· ·	
2	9200 E HAMPDEN AVE	B-3	SHOPPING CENTER BLDG	parking	-
				Single-story medical building with	
2	9250 E HAMPDEN AVE	B-3	MEDICAL BLDG	surface parking	
	9230 E HAIVIPDEN AVE	D-3	WEDICAL BLDG	Four-story office building with	1
3	9725 E HAMPDEN AVE	B-3 WAIVERS	OFFICE BLDG	surface parking	
3	3723 E HAIVIF DEIVAVE	D-3 WAIVENS	OTTICE BEDG	Four-story office building with	1
3	9745 E HAMPDEN AVE	B-3 WAIVERS	OFFICE BLDG	surface parking	
	37 13 2 17/10/1 32/10/102	D 3 ***********************************	011102 0200	Single-story restaurant with	1
3	9755 E HAMPDEN AVE	B-3 WAIVERS	RESTAURANT	surface parking	
	9799 2 1 11 11 11 2 11 7 1 1 2	2 3 117 11 2 113		ourrace parising	1
				Single-story automotive dealership	
3	9779 E HAMPDEN AVE	S-CC-3X	AUTO DEALER LARGE	with surface parking	
				Single-story restaurant with	1
3	9865 E HAMPDEN AVE	S-CC-3X	FRANCHISE REST	surface parking	
				·	1
				Single-story restaurnat with drive	
3	9925 E HAMPDEN AVE	S-CC-3X	FRANCHISE REST	thru and surface parking	Block patterns are irregular
				Single-story retail with surface	with curvilinear streets and
3	9955 E HAMPDEN AVE	S-CC-3X	SHOPPETTE	parking	no alley access.
				Single-story retail with surface	1
3	10005 E HAMPDEN AVE	B-3	SHOPPETTE	parking	
				Single-story retail with surface	
3	10101 E HAMPDEN AVE	B-3	SHOPPETTE	parking	
				Single-story restaurant with	
3	10175 E HAMPDEN AVE	B-3	RESTAURANT	surface parking	_
				Single-story restaurant with	
1	3460 S LOCUST ST	B-A-3 WAIVERS	RESTAURANT	surface parking	
1	3495 S MONACO STREET PKWY	B-A-3 WAIVERS	GAS STATION	Single-story gas station	
				Single-story retail with surface	
1	3551 S MONACO STREET PKWY	S-MX-5	SHOPPING CENTER BLDG	parking	
1	3601 S MONACO STREET PKWY MISC	B-3	VCNT LAND	Vacant Land	
1	3603 S MONACO STREET PKWY	B-3	VCNT LAND	Vacant Land	
	2025 C MONACO CTREET BULLIU	n 2	EDANICHUSE REST	Single-story restaurant with	
1	3625 S MONACO STREET PKWY	B-3	FRANCHISE REST	surface parking	-
_	262F C MONIACO STREET DVIAIV	D 2	THEATER LARGE	Three-story movie theater with	
1	3635 S MONACO STREET PKWY	B-3	THEATER LAND	surface parking	-
1	3639 S MONACO STREET PKWY	B-3	VCNT LAND	Vacant Land	

Exhibit					
Area	Site Address	Existing Zoning	Existing Land Use	Existing Building Form/Scale	Existing Block, Lot, Street Pattern
				Single-story medical building with	
1	3655 S MONACO STREET PKWY	B-3	MEDICAL BLDG	surface parking	
				Three-story hotel with surface	
1	3699 S MONACO STREET PKWY	B-3	MIXED USE-HOTEL/RESD	parking	
1	2704 C MONACO CEREET DIVAN ADDRY	C MAY 2	MAICC CITE IN ADDOL/EN ACNITC	DTD Courthurs and Double and Dide	
1	3701 S MONACO STREET PKWY APPRX 2900 S OLEANDER CT	S-MX-3 B-3	MISC IMPS-TIE BACK	RTD Southmoor Park and Ride Surface Parking	
	2900 3 OLLANDER CI	B-3	WISC IWF S-TIL BACK	Two-story retail with surface	
1	3425 S OLEANDER CT	B-3	RETAIL, MULTI	parking	
			,		
				Two-story office and retail building	
1	3400 S ONEIDA WAY	B-1	OFFICE BLDG	with surface parking	
1	3400 S ONEIDA WAY	B-3	NAISC SITE INADDOMENATO	Surface Parking	
1	3400 3 ONEIDA WAY	D-3	MISC. SITE IMPROVEMENTS	Surface Parking	
				Single-story medical building with	
1	3401 S ONEIDA WAY	S-MX-3	MEDICAL BLDG	surface parking	
				Single-story bank with surface	Block patterns are irregular
1	3500 S ONEIDA WAY	S-MX-3	FINANCIAL BLDG	parking	with curvilinear streets and
			CARWASH MEDIUM-LINE		no alley access.
1	3480 S POPLAR ST	S-MX-3	ATTND	Two-story car wash Two-story office building with	
1	3540 S POPLAR ST	S-MX-3	OFFICE BLDG	surface parking	
	3340 31 01 E/W 31	3 IVIX 3	OTTICE BEBG	Single-story office building with	
1	3201 S TAMARAC DR	B-3	OFFICE BLDG	surface parking	
				Single-story retail center with	
1	3333 S TAMARAC DR	B-3	SHOPPETTE	surface parking	
				Two-story office building with	
4	2515 C TAMADAC DD	C MV 2		underground parking and surface	
1	3515 S TAMARAC DR	S-MX-3	OFFICE BLDG	parking Three-story office building with	
				underground parking and surface	
1	3525 S TAMARAC DR -3535	S-MX-3	OFFICE BLDG	parking	
				Three-story office building with	
				underground parking and surface	
1	3545 S TAMARAC DR	S-MX-3	OFFICE BLDG	parking	
				Single-story office building with	
1	3605 S TAMARAC DR	B-1	OFFICE BLDG	surface parking	

Exhibit Area	Site Address	Existing Zoning	Existing Land Use	Existing Building Form/Scale Single-story office building with	Existing Block, Lot, Street Pattern
1	3615 S TAMARAC DR	B-1	OFFICE BLDG	surface parking	_
2	3488 S WILLOW ST	S-CC-3X	MEDICAL BLDG	Single-story medical building with surface parking	
				Single-story restaurant with	1
2	3535 S YOSEMITE ST	B-2	RESTAURANT	surface parking	
2	3540 S YOSEMITE ST	S-CC-3X	MISC IMPS-TIE BACK	Stormwater Management	Block patterns are irregular
2	3545 S YOSEMITE ST	PUD	CARWASH SMALL-COIN OPER	Single-story car wash	with curvilinear streets and no alley access.
2	3555 S YOSEMITE ST	B-2	RETAIL, SINGLE	Single-story retail building with surface parking	no une, assessi
2	3565 S YOSEMITE ST	B-2	OFFICE BLDG	Single-story retail building with surface parking	
2	3575 S YOSEMITE ST	B-2	RESTAURANT	Single-story restaurant with surface parking	
2	3595 S YOSEMITE ST	PUD	GAS STATION	Single-story gas station	

Existing Context Table - Surrounding Properties

	Existing Context Table - Surrounding Properties						
Exhibit Area		Existing Zoning Existing Land Use Existing Building Form/Scale		Existing Building Form/Scale	Existing Block, Lot, Street Pattern		
1	North	S-SU-F, R-2-A, B-1-A WVRS, OS-A	Single-unit residential, multi-unit residential, park and open space, public/quasi public	Two-story townhomes and single-unit homes			
1	South	S-SU-F, R-2-A, S-RH- 2.5, OS-A	Single-unit residential, multi-unit residential, and park and open space	Two-story townhomes and single-unit homes			
1	East	S-MU-12, S-SU-F, R-3 WVRS*	Single-unit residential, multi-unit residential, and park and open space	Four-story apartment building			
1	West	S-SU-D, S-SU-F, S-RH- 2.5	Single-unit residential and multi-unit residential	Two-story townhomes and single-unit homes			
2	North	S-SU-F, S-CC-3x	Single-unit residential and vacant land	Single and two-story single- unit homes	Block patterns are irregular with curvilinear streets and		
2	South	S-SU-D, S-CC-3x	Single-unit residential and office	Two-story single unit homes and three-story office buildings	no alley access.		
2	East	R-2-A, Arapahoe County	Multi-unit residential and retail	Two-story townhomes and single-story retail with surface parking			
2	West	OS-B, R-2-A	Cemetary, multi-unit residential	Cemetary and two-story townhomes			
3	North R-2-A WVRS Multi-unit residential		Two-story apartment complex				
3	South	OS-A	Golf Course	Public Golf Course			
3	East	OS-A	Golf Course	Public Golf Course			
3	West	R-2-A	Multi-unit residential	Two-story apartment complex			