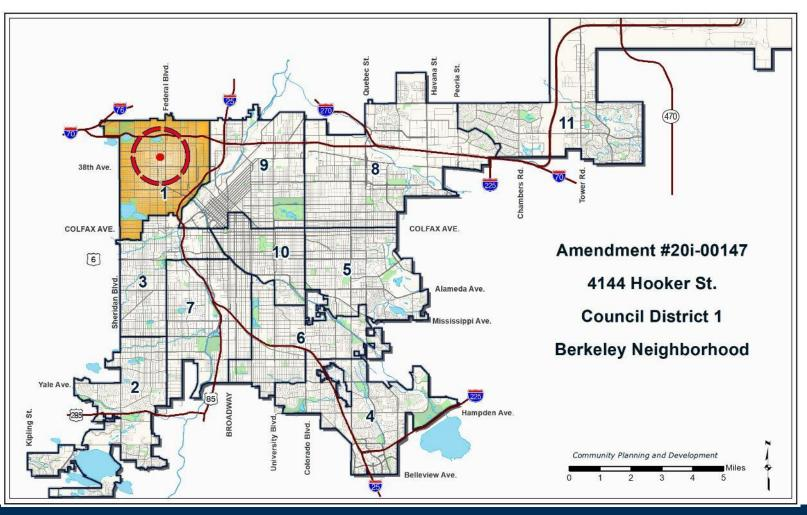
4144 Hooker St

2020I-00147 Request: U-SU-C to U-SU-C1

Date: 2/1/2021

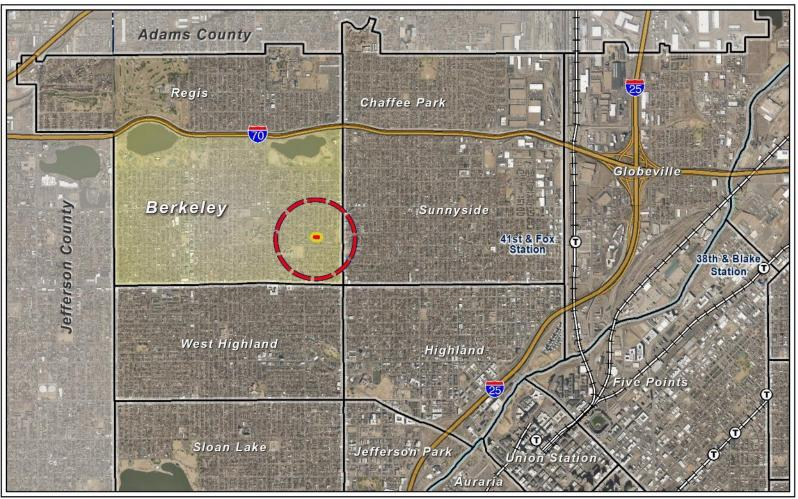


Council District 1: Councilwoman Sandoval





Berkeley Neighborhood





CONNECT WITH US 311 | POCKETGOV | DENVERGOV.ORG | DENVER 8 TV

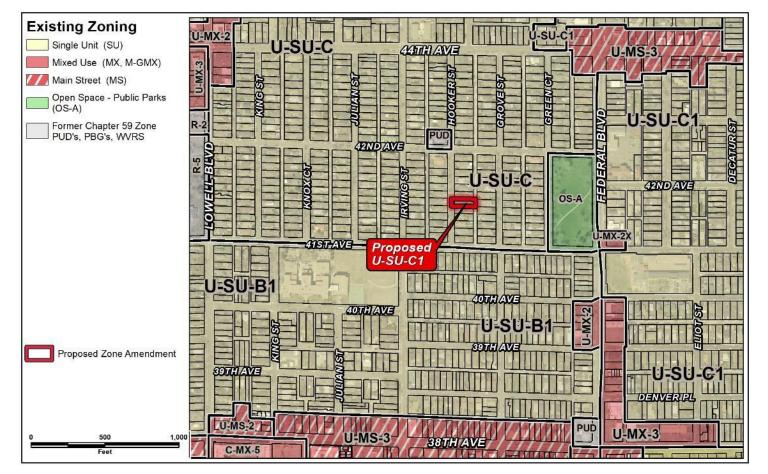
Request: U-SU-C1



- Location
 - Approx. 6,250 square feet or
 0.14 acres
 - Single-unit residential
- Proposal
 - Rezoning from U-SU-C to U-SU-C1
 - Allows Urban House and Detached Accessory
 - Dwelling Unit building forms
 - Max. building height 30-35
 feet, 24 feet for ADU
 - Min. lot size of 5,500ft²








- Current Zoning: U-SU-C
- Surrounding Zoning:
- U-SU-C
- OS-A
- U-SU-B1
- U-MX-3
- U-MS-3



Existing Land Use



Land Use: Single-Unit Residential

Surrounding Land Uses:

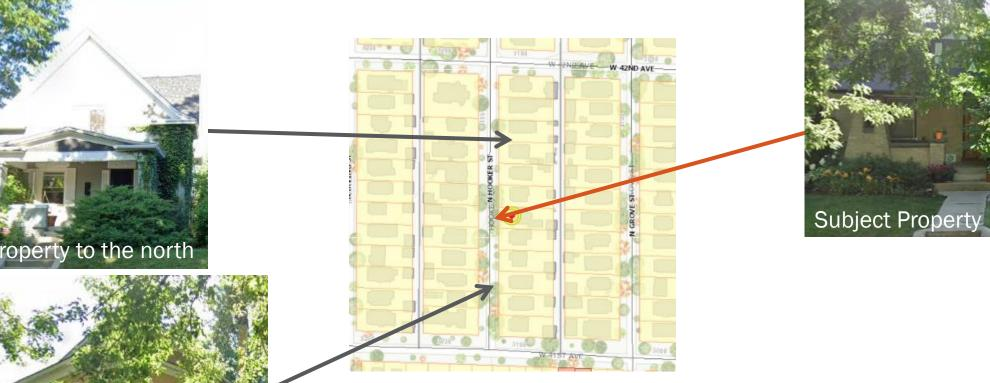
- Single-Unit Residential
- Two-Unit Residential
- Park/Open Space
- Public/Quasi-public



Existing Building Form/Scale

Property to the south

ILE HIGH CITY



CONNECT WITH US 311 | POCKETGOV | DENVERGOV.ORG | DENVER 8 TV

Process

- Informational Notice: 10/6/2020
- Planning Board Notice: 11/17/2020
- Planning Board Public Hearing: 12/2/2020
- LUTI Committee: 12/15/2020
- City Council Public Hearing: 2/1/2021
- Public Comment
 - Five emails from neighbors concerned with parking, infrastructure, and affordability
 - One email in support
 - Letter from BRUN RNO with 8 neighbors in support and 13 opposed



Denver Zoning Code Review Criteria

- 1. Consistency with Adopted Plans
- 2. Uniformity of District Regulations
- 3. Further Public Health, Safety and Welfare
- 4. Justifying Circumstances
- 5. Consistency with Neighborhood Context, Zone District Purpose and Intent



Denver Zoning Code Review Criteria

- 1. Consistency with Adopted Plans
 - Comprehensive Plan 2040
 - Blueprint Denver: A Land Use and Transportation Plan (2019)
- 2. Uniformity of District Regulations
- 3. Further Public Health, Safety and Welfare
- 4. Justifying Circumstances
- 5. Consistency with Neighborhood Context, Zone District Purpose and Intent



10

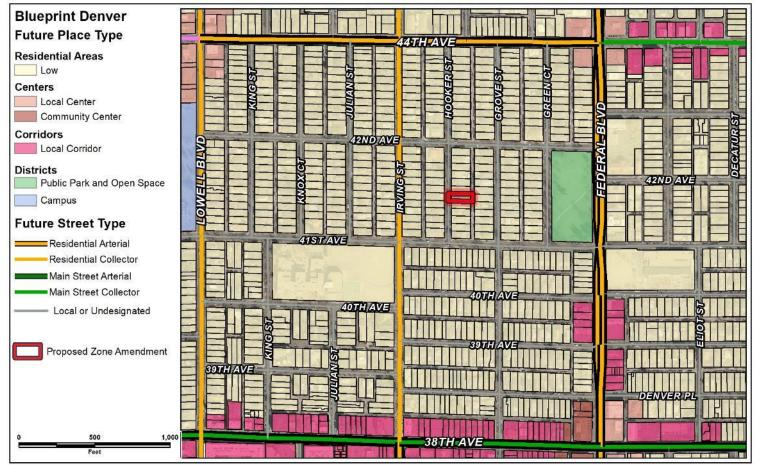
Consistency with Adopted Plans: Blueprint Denver 2019



- Urban (U-) Neighborhood Context
 - Small multi-unit residential and mixed-use areas are typically embedded in 1-unit and 2-unit residential areas.
 - Block patterns are generally regular with a mix of alley access.
 - High degree of walkability, bikeability, and good access to transit with less reliance on cars.



Consistency with Adopted Plans: Blueprint Denver 2019



- Low Residential
 - Predominantly single- and two-unit uses
 - Accessory dwelling units are appropriate
- Future Street Type
 - Hooker St.: Undesignated Local



Consistency with Adopted Plans: Blueprint

Denver



- Growth Areas Strategy:
 All other areas of the
 city
 - 10% jobs by 2040
 - 20% housing by 2040



Consistency with Adopted Plans: Blueprint Denver

Policy 4: Diversity housing choice through the expansion of accessory dwelling units throughout all residential areas.

Strategy E: A citywide approach to enable ADUs is preferred. Until a holistic approach is in place, individual rezoning to enable ADUs in all residential areas, especially where proximate to transit, are appropriate. Unless there is a neighborhood plan supporting ADUs, rezonings should be small in area in order to minimize impact to the surrounding residential area.



Denver Zoning Code Review Criteria

1. Consistency with Adopted Plans

2. Uniformity of District Regulations

• Proposed rezoning will result in uniform application of zone district building form, use and design regulations

3. Further Public Health, Safety and Welfare

- Implements adopted plans
- Provides an additional housing unit that is compatibly integrated into the surrounding neighborhood

4. Justifying Circumstances

5. Consistency with Neighborhood Context, Zone District Purpose and Intent



Denver Zoning Code Review Criteria

- 1. Consistency with Adopted Plans
- 2. Uniformity of District Regulations
- 3. Further Public Health, Safety and Welfare

4. Justifying Circumstances

- Changed or Changing Conditions:
 - Blueprint Denver (2019)
- 5. Consistency with Neighborhood Context, Zone District Purpose and Intent



17

Denver Zoning Code Review Criteria

- 1. Consistency with Adopted Plans
- 2. Uniformity of District Regulations
- 3. Further Public Health, Safety and Welfare
- 4. Justifying Circumstances

5. Consistency with Neighborhood Context, Zone District Purpose and Intent

- Urban Neighborhood Context primarily consists of single-unit and two-unit residential uses
- Residential Districts are intended to
 - Promote and protect residential neighborhoods within the character of the Urban Neighborhood context
 - The building form standards, design standards, and uses work together to promote desirable residential areas
- U-SU-C1 is a single-unit district allowing urban houses and detached accessory dwelling units with a minimum zone lot area of 5,500 square feet. Setbacks and lot coverage standards accommodate front and side yards similar to U-SU-C and allow a detached accessory dwelling unit in the rear yard.



CPD Recommendation

- <u>CPD recommends approval, based on finding all</u> <u>review criteria have been met</u>
- 1. Consistency with Adopted Plans
- 2. Uniformity of District Regulations
- 3. Further Public Health, Safety and Welfare
- 4. Justifying Circumstances
- 5. Consistency with Neighborhood Context, Zone District Purpose and Intent



19