#### **Community Planning and Development**

Planning Services



201 W. Colfax Ave., Dept. 205 Denver, CO 80202 p: 720.865.2915 f: 720.865.3052

www.denvergov.org/CPD

**TO:** Denver Planning Board

**FROM:** Francisca Penafiel, Associate City Planner

**DATE:** March 10, 2021

**RE:** Official Zoning Map Amendment Application #2020I-00187

### **Staff Report and Recommendation**

Based on the criteria for review in the Denver Zoning Code, Staff recommends approval for Application #2020I-00187.

# **Request for Rezoning**

Address: 1450 S. Humboldt Street

Neighborhood/Council District: Washington Park/Council District 6 – Paul Kashmann

RNOs: Neighborhood Coalitions of Denver, Inc., Washington Park East

Neighborhood Association, Inter-Neighborhood Cooperation

(INC)

Area of Property: 6,240 square feet or 0.14 acres

Current Zoning: U-SU-C Proposed Zoning: U-SU-C1

Property Owner(s): Jenna Marie Gillard

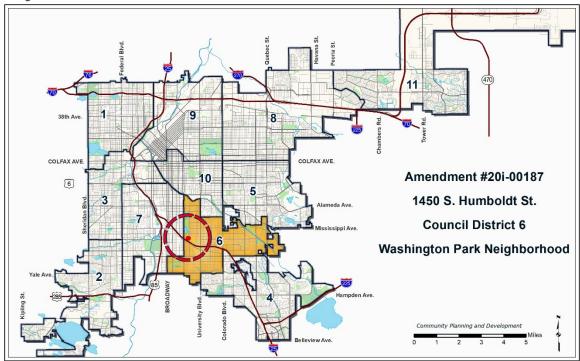
Owner Representative: None

#### **Summary of Rezoning Request**

- The subject property contains a single-unit dwelling built in 1924 and is located 0.1 miles north of I-25, mid-block between East Arkansas and Florida avenues along South Humboldt Street.
- The property owner is proposing to rezone the property to permit an existing accessory dwelling unit (attached to the detached garage), illegally built by the previous owners about 7 years ago.
- The proposed U-SU-C1, <u>U</u>rban, <u>Single-U</u>nit, <u>C1</u> (5,500 square feet minimum zone lot size allowing accessory dwelling units (ADUs)) zone district is intended for use in the Urban Neighborhood Context which is characterized by single-unit and two-unit uses. Single-unit residential uses are typically located along local and arterial streets and structures are usually constructed using the Urban House building form. The maximum height of the Urban House building form is 30 to 35 feet for the front 65% of the zone lot and 17 to 19 feet in the rear 35% of the zone lot. The Detached Accessory Dwelling Unit (DADU) form can be a maximum height of 24 feet. Further details of the requested zone district can be found in the proposed zone district section of the staff report (below) and in Article 5 of the Denver Zoning Code (DZC).



# **City Location**



# **Neighborhood Location – Washington Park**



# **Existing Context**



The subject property is in the Washington Park Neighborhood, which is characterized primarily by single-unit and two-unit residential uses with several public/quasi-public uses in the vicinity, like Denver South High School, the Denver Tennis Park and All-City Stadium. Generally, there is a pattern of rectangular blocks in a street grid pattern with alley access. The subject property is located along South Humboldt Street and is less than 0.2 miles from a bus stop for RTD route 11, on East Louisiana Avenue. The University of Denver LRT station is about one-half mile to the southeast. A bike lane traverses South Franklin Street, one block to the east of the property.

The following table summarizes the existing context proximate to the subject site:

The following table summarizes the existing context proximate to the subject site.						
	Existing Zoning	Existing Land Use	Existing Building Form/Scale	Existing Block, Lot, Street Pattern		
Site	U-SU-C	Single-unit Residential	2-story residential house with detached accessory structures	Generally regular grid of streets; Block sizes and shapes are consistent and rectangular.		
North	U-SU-C	Single-unit Residential	1-story residential house with detached garage in the alley			
South	U-SU-C	Single-unit Residential	2-story residential house with detached garage in the alley	Detached sidewalks with tree lawns and existing alleys. Garages		
East	U-SU-C	Single-unit Residential	1-story residential house with detached garage in the alley	and on-street vehicle parking.		
West	U-SU-C	Single-unit Residential	1-story residential house with large front setback			

# 1. Existing Zoning



The U-SU-C zone district is a single-unit district allowing only the Urban House primary building form on a minimum zone lot of 5,500 square feet. The maximum allowed height is 2.5 stories or 30 to 35 feet in the front 65% of the zone lot, 1 story and 17 to 19 feet in the rear 35% of the zone lot. It allows two accessory structure forms: Detached Garage and Other Detached Accessory Structure with a maximum height of 15 to 17 feet. The intent of the district is to promote and protect residential neighborhoods within the character of the Urban Neighborhood Context.

Urban (U)		Building Forms											
Neighborhood Context Zone District		Suburban House	Urban House	Duplex	Tandem House	Row House	Garden Court	Town House	Apartment	Drive Thru Services	Drive Thru Restaurant	General	Shopfront
Max Number of Primary Structures Per Zone Lot		1*	1*	1*	2	No Maximum							
Single Unit (SU)	U-SU-C		•										

# 2. Existing Land Use Map



# 3. Existing Building Form and Scale (source: Google Maps)



Aerial view of the site, looking northeast.



View of subject property looking east.



View of the property to the north, looking east.



View of the property to the south, looking east.



Property to the west (across Humboldt St), looking west.



Properties on to the east (other side of the alley) looking west.

# **Proposed Zoning**

The U-SU-C1 is a single unit zone district with a minimum zone lot of 5,500 square feet that allows only an Urban House primary building form. A variety of residential and civic uses are permitted as primary uses in the U-SU-C1 district. Compared to the U-SU-C district, U-SU-C1 introduces the accessory dwelling unit use and Detached Accessory Dwelling Unit (DADU) building form. The Detached Accessory Dwelling Unit building form has a maximum height of 1.5 stories or 24 feet. A bulk plane that raises 10 feet vertically from the side interior or side street zone lot line, then slopes 45 degrees also applies to the DADU building form. This form also allows an exemption from the 37.5% building coverage standard allowing the lesser of 50% or 500 square feet. The subject site has a lot size of 6,240 square feet, allowing a maximum building footprint of 864 square feet for the DADU.

The primary building forms allowed in the existing zone district and the proposed zone district are summarized below.

Design Standards	U-SU-C (Existing)	U-SU-C1 (Proposed)		
Primary Building Forms Allowed	Urban House	Urban House		
Maximum Height in Stories/Feet,	2.5 stories / 30 feet	2.5 stories / 30 feet		
Front 65% of Zone Lot*				
Maximum Height in Stories/Feet,	1 story / 17 feet	1 story / 17 feet		
Rear 35% of Zone Lot*				
DADU Maximum Height in	DADUs not permitted	1.5 stories / 24 feet		
Stories/Feet				
Zone Lot Size (Min.)	5,500 square feet	5,500 square feet		
Minimum Zone Lot Width	50 feet	50 feet		
Primary Street Block Sensitive	Yes / 20 feet	Yes / 20 feet		
Setback Required / If not				
Side Street Setback (Min.) *	5 feet	5 feet		
Side Interior Setback (Min.) *	5 feet	5 feet		
Rear Setback, Alley / No Alley	12 feet / 20 feet	12 feet / 20 feet		
Building Coverage per Zone Lot	37.5 %	37.5%		
including all accessory structures				
(Max.), not including exceptions				
Detached Accessory Building	Detached Garage, Other	Detached Accessory Dwelling		
Forms Allowed	Detached Accessory Structures	Unit, Detached Garage, Other		
		Detached Accessory Structures		

<sup>\*</sup>Based on subject property width of 50 feet

# **Summary of City Agency Referral Comments**

As part of the DZC review process, the rezoning application is referred to potentially affected city agencies and departments for comment. A summary of agency referral responses follows:

**Assessor:** Approved – No Response.

**Asset Management:** Approved – No Comments.

**Development Services-Fire:** Approved – No Comments.

**Denver Public Schools:** Approved – No Response.

**Development Services** - Project Coordination: Approved – No Response.

**Development Services -** Transportation: Approve – No Response.

**Development Services - Wastewater: Approved - See Comments Below.** 

DS Wastewater approves the subject zoning change. The applicant should note that redevelopment of this site may require additional engineering including preparation of drainage reports, construction documents, and erosion control plans. Redevelopment may require construction of water quality and detention basins, public and private sanitary and storm sewer mains, and other storm or sanitary sewer improvements. Redevelopment may also require other items such as conveyance of utility, construction, and maintenance easements. The extent of the required design, improvements and easements will be determined during the redevelopment process. Please note that no commitment for any new sewer service will be given prior to issuance of an approved SUDP from Development Services.

Parks and Recreation: Approved – No Response.

**Public Health and Environment:** Approved – No Response.

**Department of Transportation and Infrastructure – City Surveyor**: Approved – No Comments.

# **Public Review Process**

### Date

CPD informational notice of receipt of the rezoning application to all affected members of City Council, registered neighborhood organizations, and property owners:	12/17/2020
Property legally posted for a period of 15 days and CPD written notice of the Planning Board public hearing sent to all affected members of City Council, registered neighborhood organizations, and property owners:	03/01/2021
Planning Board public hearing:	03/17/2021
CPD written notice of the Land Use, Transportation and Infrastructure Committee meeting sent to all affected members of City Council and registered neighborhood organizations, at least ten working days before the meeting:	<b>03/09/2021</b> (tentative)
Land Use, Transportation and Infrastructure Committee of the City Council:	<b>03/23/2021</b> (tentative)
Property legally posted for a period of 21 days and CPD notice of the City Council public hearing sent to all affected members of City Council and registered neighborhood organizations:	<b>04/26/2021</b> (tentative)
City Council Public Hearing:	<b>05/10/2021</b> (tentative)

# o Registered Neighborhood Organizations (RNOs)

 To date, staff has not received comment letters from Registered Neighborhood Organizations.

# Other Public Comment

• To date, staff has not received letters from the public.

#### **Criteria for Review / Staff Evaluation**

The criteria for review of this rezoning application are found in DZC, Sections 12.4.10.7 and 12.4.10.8, as follows:

#### **DZC Section 12.4.10.7**

- 1. Consistency with Adopted Plans
- 2. Uniformity of District Regulations and Restrictions
- 3. Public Health, Safety and General Welfare

#### **DZC Section 12.4.10.8**

- 1. Justifying Circumstances
- Consistency with Neighborhood Context Description, Zone District Purpose and Intent Statements

### 1. Consistency with Adopted Plans

The following adopted plans apply to this application:

- Denver Comprehensive Plan 2040 (2019)
- Blueprint Denver (2019)

# Denver Comprehensive Plan 2040

The proposed rezoning is consistent with many of the adopted *Denver Comprehensive Plan 2040* strategies, including:

• Equitable, Affordable and Inclusive Goal 2, Strategy A – *Create a greater mix of housing options in every neighborhood for all individuals and families* (p. 28).

U-SU-C1 allows for an additional dwelling unit that is accessory to the primary single-unit dwelling use and introduces a new housing type to a largely single-family neighborhood. Accessory dwelling units can provide housing for individuals or families with different incomes, ages, and needs compatible with the single-unit homes that currently dominate the Washington Park neighborhood.

• Strong and Authentic Neighborhoods Goal 1, Strategy B – Ensure neighborhoods offer a mix of housing types and services for a diverse population (p. 34).

The proposed rezoning would allow infill development appropriate for the surrounding neighborhood that broadens the range of housing types available.

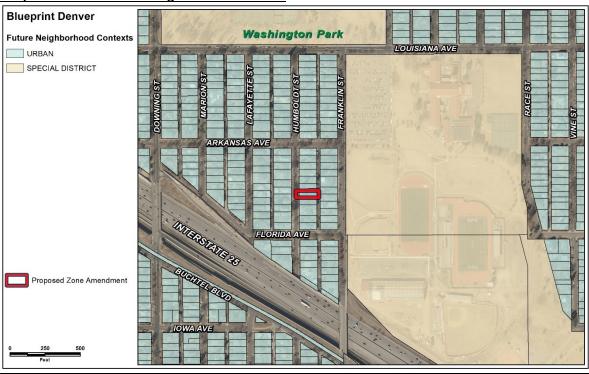
• Environmentally Resilient Goal 8, Strategy A – *Promote infill development where infrastructure and services are already in place* (p. 54).

The proposed map amendment will allow an additional housing unit on the site of an existing home where infrastructure and services such as water, stormwater, and streets already exist. This allows Denver to grow responsibly and promotes land conservation.

### **Blueprint Denver**

Blueprint Denver was adopted in 2019 as a supplement to Comprehensive Plan 2040 and establishes an integrated framework for the city's land use and transportation decisions. Blueprint Denver identifies the subject property as part of a Low Residential place within the Urban Neighborhood Context and provides guidance on the future growth strategy for the city.

## **Blueprint Denver Future Neighborhood Context**



In *Blueprint Denver*, future neighborhood contexts are used to help understand differences between land use, built form, and mobility at a high scale, between neighborhoods. The subject site is shown on the context map as Urban neighborhood context, the description of which is used to guide appropriate zone districts (p. 66). The Urban neighborhood context is described as containing "small multi-unit residential and low-intensity mixed-use buildings typically embedded in single-unit and two-unit residential areas" with grid block patterns and alley access (p. 222). U-SU-C1 is a zone district within the Urban neighborhood context and is "intended to promote and protect residential neighborhoods within the character of the Urban Neighborhood Context" and "the building form standards, design standards and uses work together to promote desirable residential areas" (DZC 5.2.2.1). U-SU-C1 is consistent with the Blueprint future neighborhood context of Urban because it will promote the residential character by allowing single-unit residential uses with a low-scale accessory dwelling unit that will be compatible with the existing residential area.

#### **Blueprint Denver Future Places**

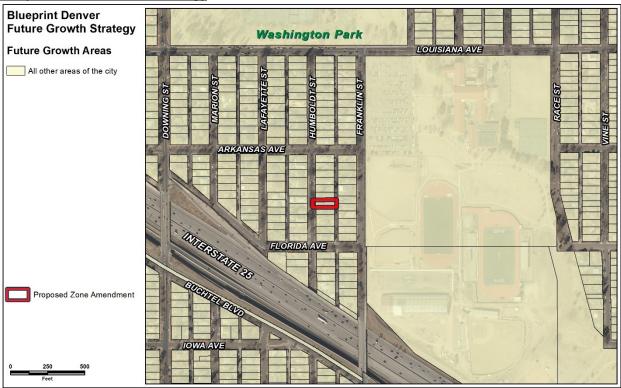


The subject site is designated within a Low Residential future place type on the *Blueprint Denver* Future Places map. This place type is "predominately single and two-unit uses on smaller lots. Accessory dwelling units and duplexes are appropriate and can be thoughtfully integrated where compatible," and "building heights are generally up to 2.5 stories in height" (p. 230). The U-SU-C1 is a single unit residential district that allows for an additional dwelling unit accessory to an established single-family home, which is consistent with the Low Residential future place type description. It allows the Urban House building form, which has a maximum height of 2.5 stories, also consistent with the future places map.

#### **Blueprint Denver Street Types**

In *Blueprint Denver*, Future Street Types work in concert with the Future Places to evaluate the appropriate intensity of adjacent development (p. 67). *Blueprint Denver* classifies South Humboldt Street as a Local or Undesignated Future Street Type, which "can vary in their land uses and are found in all neighborhood contexts. They are most often characterized by residential uses." (p. 161). The proposed U-SU-C1 district is consistent with this street type because it allows for residential and some civic uses.

### **Blueprint Denver Growth Strategy**



Blueprint Denver's growth strategy map is a version of the future places map, showing the aspiration for distributing future growth in Denver (p. 51). The subject property is part of the "All other areas of the city" growth area. These areas anticipate experiencing around 20% of new housing growth and 10% of new employment growth by 2040 (p. 51). This growth area contains "mostly residential areas with embedded local centers and corridors (that) take a smaller amount of growth intended to strengthen the existing character of our neighborhoods" (p. 49). The proposed U-SU-C1 zone district, allowing an ADU, is appropriate in this growth area as it will minimally contribute to development intensity in the neighborhood while maintaining the area's single-unit residential character.

#### **Blueprint Denver Strategies**

Blueprint Denver provides recommendations related to rezoning to allow for ADUs.

 Housing Policy 4 Strategy E: A citywide approach to enable ADUs is preferred. Until a holistic approach is in place, individual rezonings to enable ADUs in all residential areas, specifically where proximate to transit, are appropriate. Unless there is a neighborhood plan supporting ADUs, rezonings should be small in area in order to minimize impacts to the surrounding residential area (p. 84).

In this case, the requested rezoning is a single lot in a residential area less than 0.2 miles from a bus route and 0.5 miles from an LRT station. This rezoning to an ADU zone district will have minimal impacts on the character of the surrounding neighborhood and is consistent with Blueprint Denver recommendations.

### 2. Uniformity of District Regulations and Restrictions

The proposed rezoning to U-SU-C1 will result in the uniform application of zone district building form, use and design regulations.

# 3. Public Health, Safety and General Welfare

The proposed official map amendment furthers the public health, safety, and general welfare of the city through implementation of the city's adopted land use plan which recommends "the expansion of accessory dwelling units throughout all residential areas" (p. 84). The proposed rezoning would also provide the benefit of an additional housing unit that is compatibly integrated into the surrounding neighborhood. The building form standards and allowed uses of the proposed zone district promote compatibility with the building forms and uses allowed in the surrounding area.

# 4. Justifying Circumstance

The application identifies the adoption of *Blueprint Denver* as the Justifying Circumstance under DZC Section 12.4.10.8.A.4, "Since the date of the approval of the existing Zone District, there has been a change to such as degree that the proposed rezoning is in the public interest. Such a change may include: Changed or changing conditions in a particular area, or in the city generally; or a city adopted plan; or that the city adopted the Denver Zoning Code and the property retained Former Chapter 59 zoning."

As discussed above, *Blueprint Denver* specifically recommends the city diversify housing choice through the expansion of accessory dwelling units throughout all residential areas. The plan was adopted after the date of approval of the existing zone district. Therefore, this is an appropriate justifying circumstance for the proposed rezoning.

# 5. Consistency with Neighborhood Context Description, Zone District Purpose and Intent Statements

The requested U-SU-C1 zone district is within the Urban Neighborhood Context. The neighborhood context is "primarily characterized by single-unit and two-unit residential uses" and "single-unit residential structures are typically the Urban House building form" (DZC, Division 5.1). These areas consist of "regular pattern of block shapes" and "a consistent presence of alleys" (DZC, Division 5.1). The Washington Park Neighborhood consists of mostly single and two-unit residential uses in rectangular blocks with alley access. The proposed rezoning to U-SU-C1 is consistent with the neighborhood context description.

The general purpose of residential zone districts in this context is to promote and protect residential neighborhoods within the character of the Urban Neighborhood Context (DZC Section 5.2.2.1). The building form standards, design standards, and uses work together to promote desirable residential areas. Common residential characteristics are recognized but variation is accommodated. The proposed

U-SU-C1 district is consistent with the context description and the zone district general purpose because it will help preserve the existing single-unit use, form, and streetscape of the immediate area while allowing a small-scale ADU in the rear yard.

The specific intent of the U-SU-C1 zone district is "a single unit district allowing urban houses and detached accessory dwelling units with a minimum zone lot area of 5,500 square feet. Blocks typically have a consistent pattern of 50-foot-wide lots. Setbacks and lot coverage standards accommodate front and side yards similar to U-SU-C but allowing a detached accessory dwelling unit building form in the rear yard" (DZC 5.2.2.2.H.) The subject site is in an area where Urban houses and 50-foot wide lots are common. The site at 1450 S Humboldt Street is 6,240 square feet with a width of 50 feet. The adopted plan direction recommends allowing detached accessory dwelling units. Therefore, rezoning this site is consistent with the specific intent of the zone district.

#### **Attachments**

1. Application