4949 & 4995 N. Washington Street and 4930 & 4934 N. Pearl Street

19I-00189: I-MX-3 UO-2 to G-MS-5

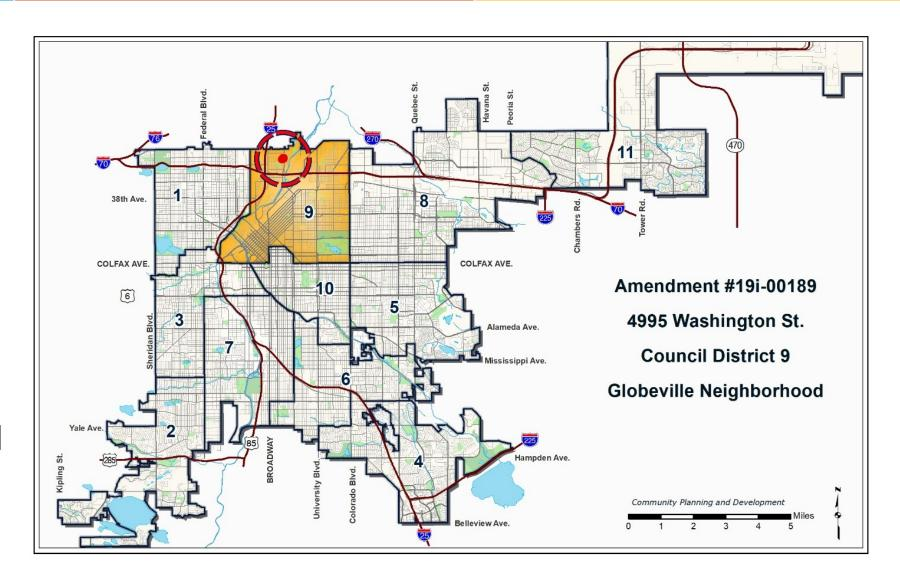
Date: 4/6/21



4949 & 4995 N.
Washington Street and
4930 & 4934 N. Pearl
Street

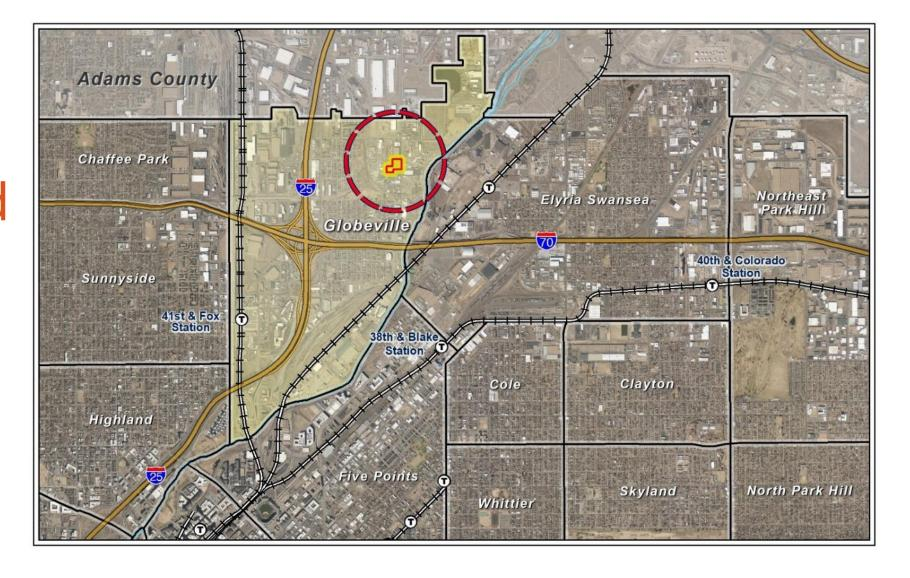
I-MX-3 UO-3 to G-MS-5

Council District 9 – CM CdeBaca



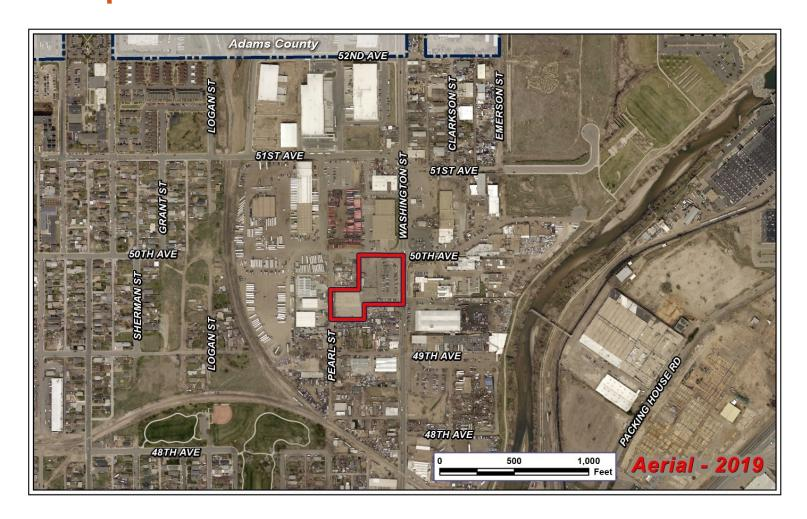


Globeville Neighborhood





Request: I-MX-3 UO-2 to G-MS-5



Location

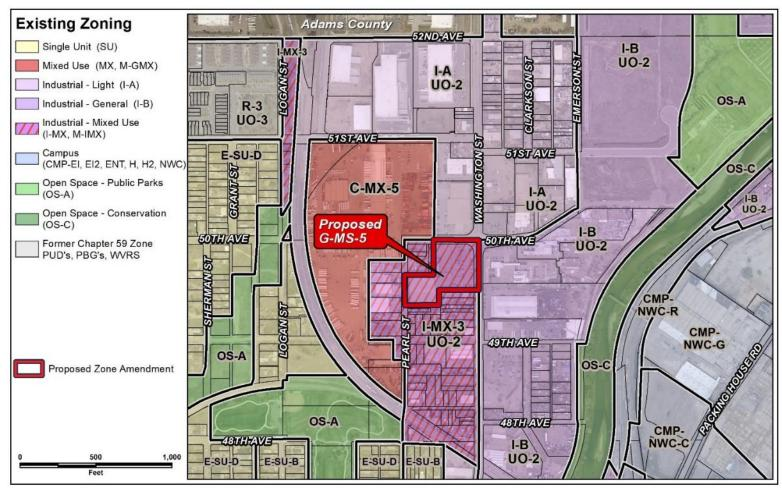
- 50th Ave & Washington St
- 2.7 acres

Proposal:

 Requesting rezoning for HOST affordable housing project



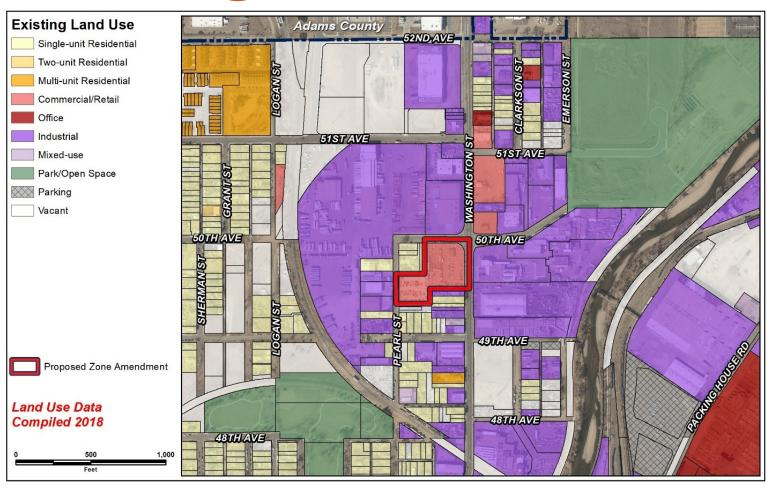
Existing Zoning



- Subject site: I-MX-3
 UO-2
- Surrounding properties: I-MX-3 UO-2; I-B UO-2; I-A UO-2; C-MX-5



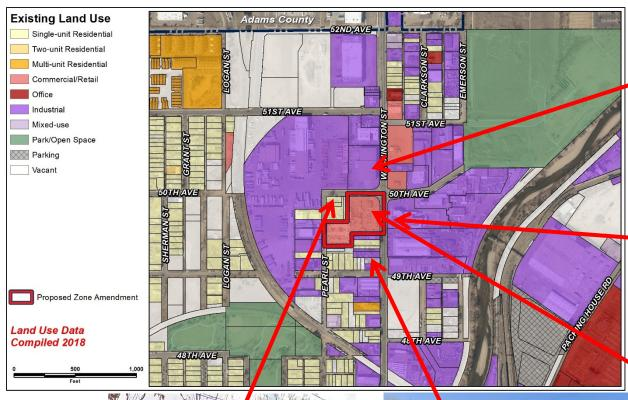
Existing Land Use



- Subject property: Car dealership
- North: Warehouse
- East: Office, kitchen
- South: Auto recycling
- West: Residential, auto repair



Existing Context - Building Form/Scale













Affordable Housing

- HOST will issue an RFP for a development partner
- At least 50% affordable at 80% AMI
- HOST intends to exceed requirements
- Also intends to include community serving uses



Proposed Zoning

- G-MS-5
- Town House; Drive Thru Services; Drive Thru Restaurant;
 Shopfront building forms
- 5 stories; 70' maximum height
- 50-75% of building within 0-15' build-to
- Range of commercial, residential, and civic uses



Process

- Planning Board (March 31, 2021)
 - Recommended approval 8-0
- Land Use, Transportation and Infrastructure Committee (April 6, 2021)
- City Council (Tentative: May 17, 2021)
- Public comment
 - No public comment received
 - HOST has done extensive community outreach



Review Criteria

Denver Zoning Code Review Criteria

- 1. Consistency with Adopted Plans
- 2. Uniformity of District Regulations
- 3. Further Public Health, Safety and Welfare
- 4. Justifying Circumstances
- 5. Consistency with Neighborhood Context, Zone District Purpose and Intent



Review Criteria

Denver Zoning Code Review Criteria

- 1. Consistency with Adopted Plans
 - Comprehensive Plan 2040
 - Blueprint Denver 2019
 - Globeville Neighborhood Plan (2014)
 - Housing an Inclusive Denver (2018)
- 2. Uniformity of District Regulations
- 3. Further Public Health, Safety and Welfare
- 4. Justifying Circumstances
- 5. Consistency with Neighborhood Context, Zone District Purpose and Intent



Review Criteria: Consistency with Adopted Plans

Comprehensive Plan 2040

- Strong and Authentic Neighborhoods Goal 1, Strategy A Build a network of well-connected, vibrant, mixed-use centers and corridors
- Strong and Authentic Neighborhoods Goal 1, Strategy B Ensure neighborhoods offer a mix of housing types and services for a diverse population
- <u>Strong and Authentic Neighborhoods Goal 1, Strategy D</u> Encourage quality infill development that is consistent with the surrounding neighborhood and offers opportunities for increased development
- <u>Connected, Safe, and Accessible Places Goal 8, Strategy B</u> Promote transitoriented development and encourage higher-density development, including affordable housing, near transit to support ridership



Review Criteria: Consistency with Adopted Plans

Equity

Comprehensive Plan 2040

- <u>Equitable</u>, <u>Affordable and Inclusive Goal 1, Strategy A</u> Increase development of housing units close to transit and mixed-use developments
- <u>Equitable</u>, <u>Affordable and Inclusive Goal 2, Strategy A</u> Create a greater mix of housing options in every neighborhood for all individuals and families



Review Criteria: Consistency with Adopted Plans

Climate

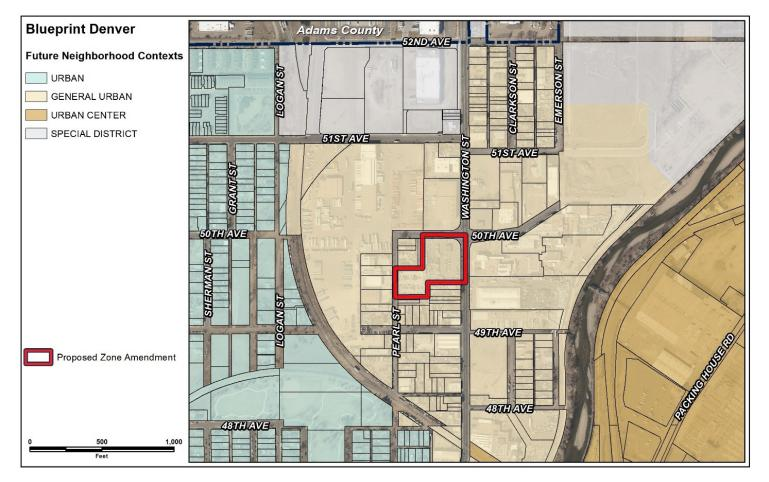
Comprehensive Plan 2040

- <u>Environmentally Resilient Goal 8, Strategy A</u> Promote infill development where infrastructure and services are already in place
- Environmentally Resilient Goal 8, Strategy B Encourage mixed-use communities where residents can live, work, and play in their own neighborhoods





Consistency with Adopted Plans: Blueprint Denver 2019

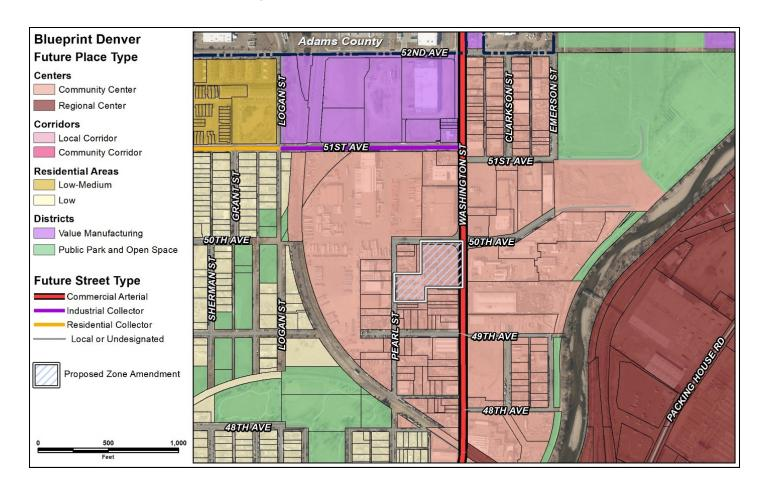


General Urban Context

- From mixed-use multi-unit buildings to compact singleunit homes
- A mix of uses
- Good street activation and connectivity



Consistency with Adopted Plans: Blueprint Denver 2019



Community Center

- Mix of office, commercial and residential uses
- Heights are generally up to 8 stories
- Strong degree of urbanism

Commercial Arterial Streets

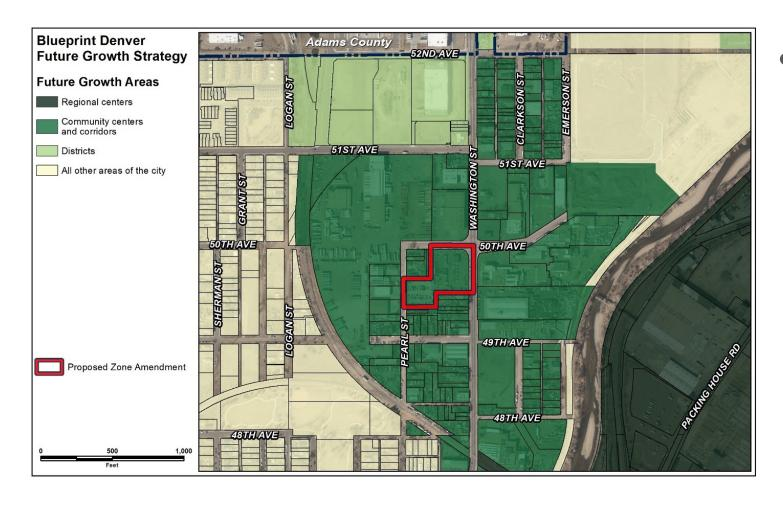
- A mix of uses
- Buildings are pedestrian-oriented

Local Streets

- Vary in their land uses
- Lowest degree of through travel but the highest degree of property access



Consistency with Adopted Plans: Blueprint Denver 2019

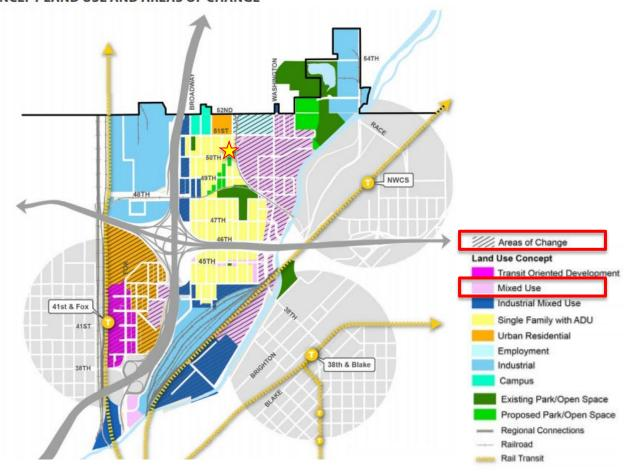


- Growth AreasStrategy
 - Community centers
 and corridors
 - 20% of new jobs
 - 25% of new housing



Consistency with Adopted Plans: Globeville Neighborhod

CONCEPT LAND USE AND AREAS OF CHANGE




- Mixed Use Land Use Concept
- Sizeable employment base as well as a variety of mid to highdensity housing options
- 5-story maximum height
- Link the building directly to the street environment
- Provide a broad range of housing types and price levels



Consistency with Adopted Plans: Housing an Inclusive Denver

- Provides guidance and strategies for the city to create and preserve strong and opportunity-rich neighborhoods with diverse housing options that are accessible and affordable to all Denver residents (p. 6).
- Leverage publicly owned land for affordable housing development
- Promote development of new affordable, mixed-income and mixed-use rental housing
- The proposed map amendment already meets the consistency with adopted plans criterion. The inclusion of a voluntary affordable housing agreement further strengthens the already consistent application.



Review Criteria

- 1. Consistency with Adopted Plans
- 2. Uniformity of District Regulations
 - Request is consistent with the G-MS-5 zone district
- 3. Further Public Health, Safety and Welfare
 - Implements adopted plans, expanded uses, building form and design promote health and safety
- 4. Justifying Circumstances
 - Changed or Changing Conditions: Changes in the neighborhood, newly adopted plans
- 5. Consistency with Neighborhood Context, Zone District Purpose and Intent
 - "To promote safe, active, and pedestrian-scaled, commercial streets" and "a higher degree of walkability and pedestrian activity is desired"



CPD Recommendation

- <u>CPD recommends approval, based on finding all</u> <u>review criteria have been met</u>
- 1. Consistency with Adopted Plans
- 2. Uniformity of District Regulations
- 3. Further Public Health, Safety and Welfare
- 4. Justifying Circumstances
- 5. Consistency with Neighborhood Context, Zone District Purpose and Intent



4995 Washington St HOST RFP Process

March 2021



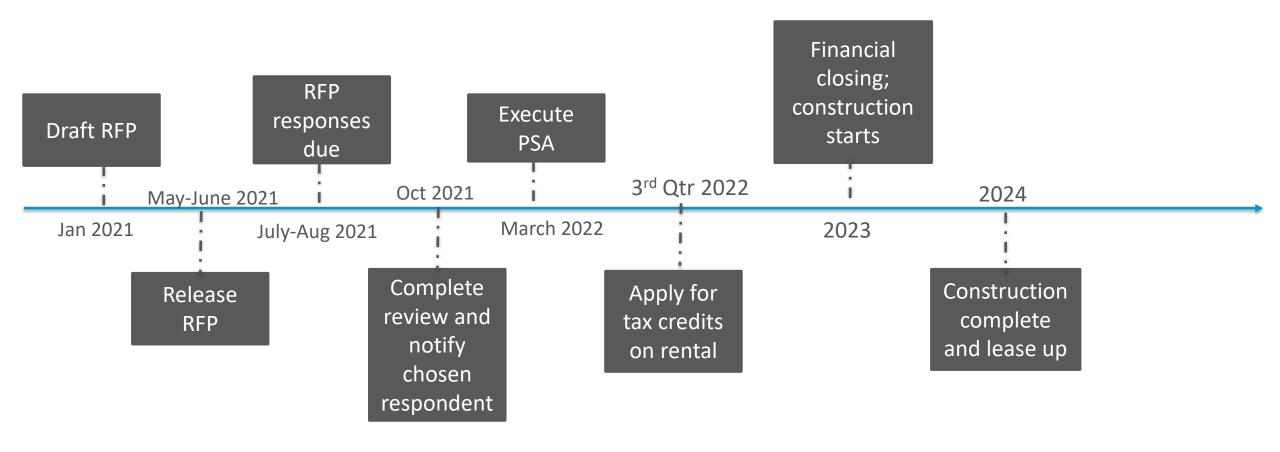
Background

- January 2019: City acquires 4995 Washington (112,000 square feet) for \$6M to support affordable housing and economic development in the Globeville neighborhood
- February & August 2020: Community Engagement Listening Sessions
- 2nd Quarter 2021: HOST will conduct a comprehensive RFP process to select a development team with the capacity and expertise to complete site development
- RFP process will follow East Colfax parcels (7900 and 8315) disposition





Development Timeline



This is an ideal scenario and subject to change.



RFP Review Process

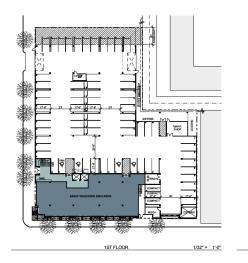
- Panel includes City staff from HOST, Real Estate, CPD, and DOTI (voting members), and 3 community representatives selected from an application process (non-voting members)
- Review Process includes:
 - ✓ Technical review (to gauge viability of project concept)
 - √ Financial underwriting (to gauge viability of project financials)
 - ✓ Interviews with top-ranking respondents (to gauge understanding and quality partnership)



8315 E Colfax RFP Results

- Developer: Mercy Housing
- Unit Mix: 83 units, 1BR 4 BR, 30% AMI –
 80% AMI
- Community Serving Space: Early Childhood Education Care Center









Community Priorities from Listening Sessions

- Housing
 - ✓ Family-size units (3 and 4 bedrooms)
 - ✓ Very low (30% AMI) units
 - ✓ Rental and Homeownership
 - ✓ Neighborhood preference for units
- Community Serving Space
 - ✓ Grocery/fresh food market
 - ✓ Small business incubator
 - ✓ Early childhood education
 - ✓ Nonprofit shared space
 - ✓ Library, park, community garden

