2070 N Colorado Blvd

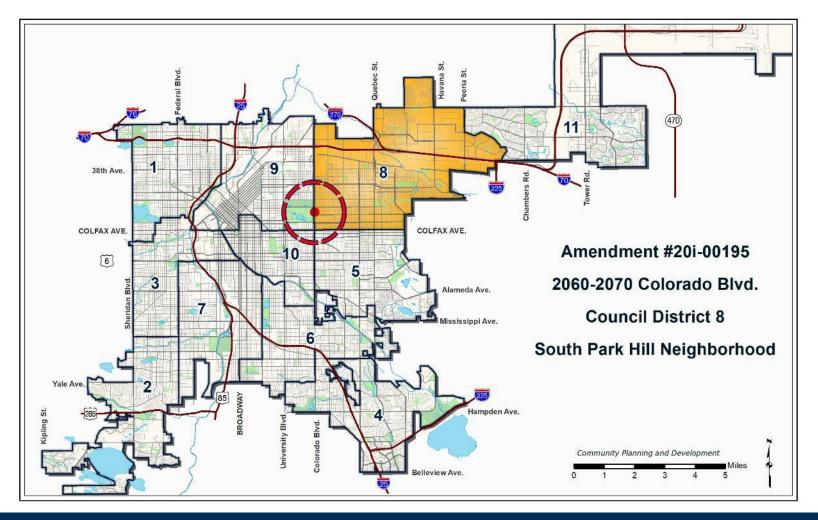
2020I-00195

Request: U-SU-E to U-SU-E1

City Council Hearing: 4/19/2021

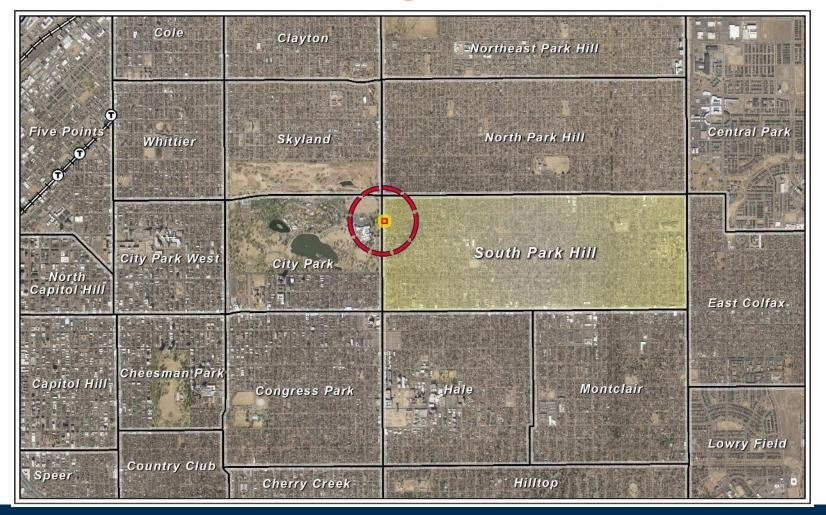


Council District 8: Councilman Herndon





South Park Hill Neighborhood





Request: U-SU-E1



Location

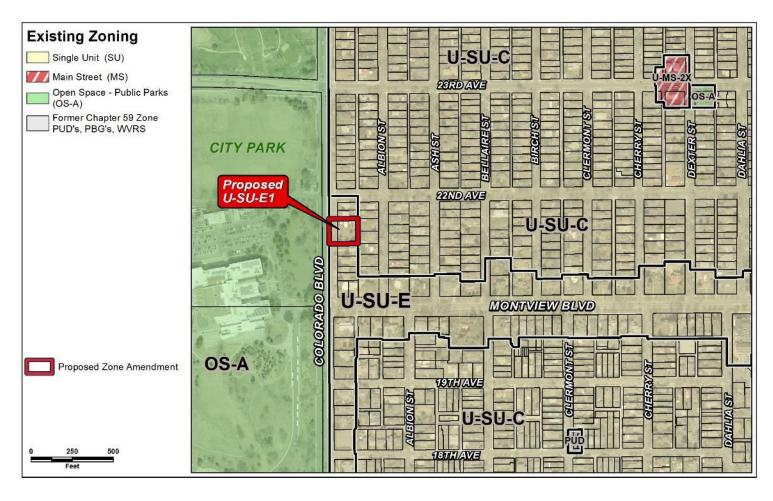
- Approx. 18,750 square feet or 0.43 acres
- Single-unit residential

Proposal

- Rezoning from U-SU-E to U-SU-E1
 - Allows Urban House and
 Detached Accessory
 Dwelling Unit building forms
 - Max. building height 30-35 feet, 24 feet for ADU
 - Min. lot size of 7,000ft²



Existing Zoning



- Current Zoning: U-SU-E
- Surrounding Zoning:
- U-SU-E
- U-SU-C
- OS-A



Historic Structure



Margaret Long House

- Locally designated in 2013 by the current owner
- Any additions or modifications will be subject to design review and approval with the Landmark Preservation Commission (LPC)



Existing Land Use



Land Use: Single-Unit Residential

Surrounding Land Uses:

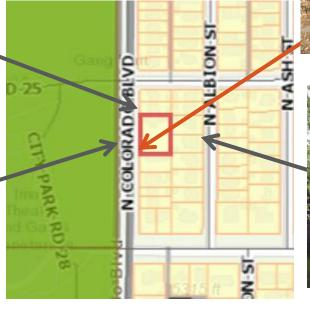
- Single-Unit Residential
- Park/Open Space



Existing Building Form/Scale













Process

- Informational Notice: 12/29/2020
- Planning Board Notice: 2/2/2021
- Planning Board Public Hearing: 2/17/2021
- LUTI Committee: 3/2/2021
- City Council Public Hearing: 4/19/2021
- Public Comment
 - Two letters of support



Denver Zoning Code Review Criteria

- 1. Consistency with Adopted Plans
- 2. Uniformity of District Regulations
- 3. Further Public Health, Safety and Welfare
- 4. Justifying Circumstances
- 5. Consistency with Neighborhood Context, Zone District Purpose and Intent



Denver Zoning Code Review Criteria

- 1. Consistency with Adopted Plans
 - Comprehensive Plan 2040
 - Blueprint Denver: A Land Use and Transportation Plan (2019)
 - East Area Plan (2020)
- 2. Uniformity of District Regulations
- 3. Further Public Health, Safety and Welfare
- 4. Justifying Circumstances
- 5. Consistency with Neighborhood Context, Zone District Purpose and Intent



Consistency with Adopted Plans: Comprehensive Plan 2040

Equity

 Equitable, Affordable and Inclusive Goal 2, Strategy A: Create a greater mix of housing options in every neighborhood for all individuals and families (p. 28).



Climate

• Environmentally Resilient Goal 8, Strategy A: Promote infill development where infrastructure and services are already in place (p. 54).

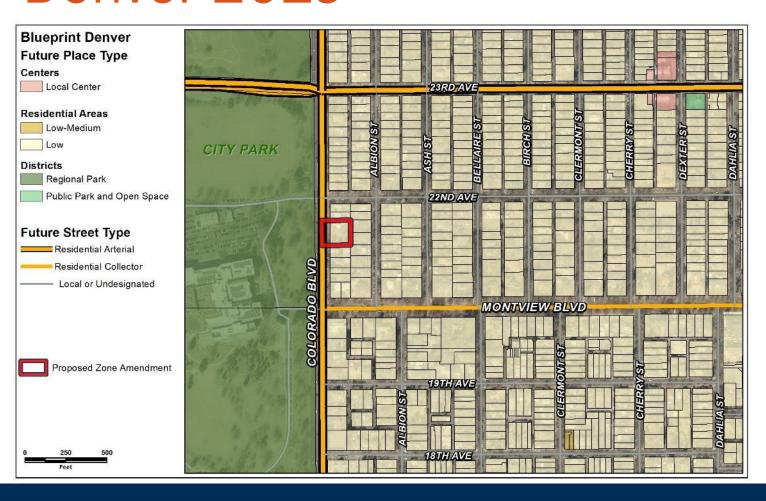






- Urban (U-) Neighborhood Context
 - Small multi-unit residential and mixed-use areas are typically embedded in 1-unit and 2-unit residential areas.
 - Block patterns are generally regular with a mix of alley access.
 - High degree of walkability, bikeability, and good access to transit with less reliance on cars.





Low Residential

- Predominantly single- and two-unit uses
- Accessory dwelling units are appropriate

Future Street Type

Colorado Blvd.: Residential
 Arterial





- Growth Areas Strategy:
 All other areas of the city
 - 10% jobs by 2040
 - 20% housing by 2040



Land Use & Built Form, Housing Policy 4: Diversify housing choice through the expansion of accessory dwelling units throughout all residential areas.

Strategy E: A citywide approach to enable ADUs is preferred. Until a holistic approach is in place, individual rezoning to enable ADUs in all residential areas, especially where proximate to transit, are appropriate. Unless there is a neighborhood plan supporting ADUs, rezonings should be small in area in order to minimize impact to the surrounding residential area.



Consistency with Adopted Plans: East Area Plan





Future Place Type: Low Residential Single Unit

ADUs are appropriate

Maximum Height: 2.5 stories



Consistency with Adopted Plans: East Area Plan

South Park Hill Recommendations

PH-L1: Prioritize land use policies that aim to maintain character in South Park Hill residential areas.

B. Integrate accessory dwelling units and missing middle housing in appropriate locations.

PH-E2: Expand diversity of housing types and affordability to support households of different sizes, ages, and incomes in all neighborhoods.

A. Integrate ADUs and missing middle housing in appropriate locations.



Denver Zoning Code Review Criteria

- 1. Consistency with Adopted Plans
- 2. Uniformity of District Regulations
- Proposed rezoning will result in uniform application of zone district building form, use and design regulations
- 3. Further Public Health, Safety and Welfare
- Implements adopted plans
- Provides an additional housing unit that is compatibly integrated into the surrounding neighborhood
- 4. Justifying Circumstances
- 5. Consistency with Neighborhood Context, Zone District Purpose and Intent



Denver Zoning Code Review Criteria

- 1. Consistency with Adopted Plans
- 2. Uniformity of District Regulations
- 3. Further Public Health, Safety and Welfare
- 4. Justifying Circumstances
 - Changed or Changing Conditions:
 - Blueprint Denver (2019)
 - East Area Plan (2020)
- 5. Consistency with Neighborhood Context, Zone District Purpose and Intent



Denver Zoning Code Review Criteria

- 1. Consistency with Adopted Plans
- 2. Uniformity of District Regulations
- 3. Further Public Health, Safety and Welfare
- 4. Justifying Circumstances

5. Consistency with Neighborhood Context, Zone District Purpose and Intent

- Urban Neighborhood Context primarily consists of single-unit and two-unit residential uses
- Residential Districts are intended to
 - Promote and protect residential neighborhoods within the character of the Urban Neighborhood context
 - The building form standards, design standards, and uses work together to promote desirable residential areas
- U-SU-E1 is a single-unit district allowing urban houses and detached accessory dwelling units with a minimum zone lot area of 7,000 square feet. Setbacks and lot coverage standards accommodate front and side yards similar to U-SU-E and allow a detached accessory dwelling unit in the rear yard.



CPD Recommendation

- CPD recommends approval, based on finding all review criteria have been met
- 1. Consistency with Adopted Plans
- 2. Uniformity of District Regulations
- 3. Further Public Health, Safety and Welfare
- 4. Justifying Circumstances
- 5. Consistency with Neighborhood Context, Zone District Purpose and Intent

