#### **Community Planning and Development**

Planning Services



201 W. Colfax Ave., Dept. 205 Denver, CO 80202 p: 720.865.2915 f: 720.865.3052 www.denvergov.org/CPD

**TO:** Denver City Council

FROM: Libbie Adams, AICP, Associate City Planner

**DATE:** April 15, 2021

**RE:** Official Zoning Map Amendment Application #2020I-00195

#### **Staff Report and Recommendation**

Based on the criteria for review in the Denver Zoning Code, Staff recommends approval for Application #2020I-00195.

#### **Request for Rezoning**

Address: 2070 North Colorado Boulevard Neighborhood/Council District: South Park Hill / Council District 8

RNOs: The Points Historical Redevelopment Corp, Opportunity

Corridor Coalition of United Residents, Northeast Denver

Friends and Neighbors (NEDFANS), Reclaim the East Side, South

City Park Neighborhood Association, Capitol Hill United Neighborhoods, Greater Park Hill, and Inter-Neighborhood

Cooperation (INC)

Area of Property: 18,750 square feet or 0.43 acres

Current Zoning: U-SU-E Proposed Zoning: U-SU-E1

Property Owner(s): Kristin Schuch & Brett Cook

Owner Representative: Matthew Fitzpatrick

#### **Summary of Rezoning Request**

- The subject property contains a single unit home built in 1908 and is located along North Colorado Boulevard between East Montview Avenue and East 22<sup>nd</sup> Avenue. This was the home of Dr. Margaret Long and was designated as a Denver Historic Landmark in 2013.
- The property owner is proposing to rezone the property to build an accessory dwelling unit.
- The proposed U-SU-E1, <u>U</u>rban, <u>Single-U</u>nit, <u>E1</u> (7,000 square feet minimum zone lot size allowing accessory dwelling units (ADUs)) zone district is intended for use in the Urban Neighborhood Context which is characterized by single-unit and two-unit uses. Single-unit residential uses are typically located along local and arterial streets and structures are usually the Urban House building form. The maximum height of the Urban House building form is 30 to 35 feet for the front 65% of the zone lot, and 17 to 19 feet in the rear 35% of the zone lot. The Detached Accessory Dwelling Unit form can be a maximum height of 24 feet. Further details of the requested zone district can be found in the proposed zone district section of the staff report (below) and in Article 5 of the Denver Zoning Code (DZC).



#### **Existing Context**



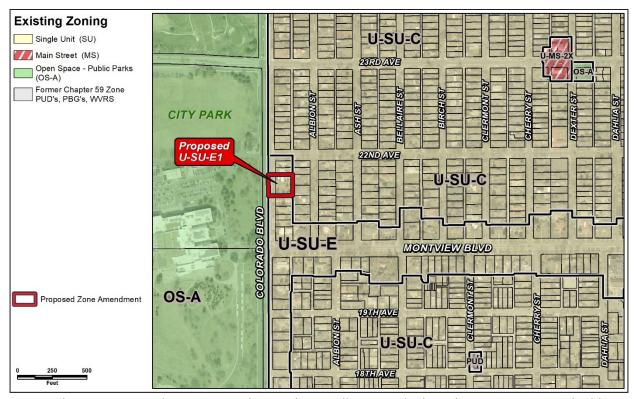
The subject property is in the South Park Hill statistical neighborhood, which is characterized primarily by single-unit residential uses with a limited number of multi-unit uses scattered throughout and some commercial uses located at intersections. Generally, there is a pattern of rectangular blocks in a street grid pattern with alley access. The subject site is located along North Colorado Boulevard across from City Park. Bus Routes RX, 40, and 20 run along North Colorado Boulevard. Route RX runs during the morning and afternoon with a 15-minute headway, and Routes 40 and 20 run most of the day with a 15-minute and 30-minute headway, respectively.

The following table summarizes the existing context proximate to the subject site:

	Existing Zoning	Existing Land Use	Existing Building Form/Scale	Existing Block, Lot, Street Pattern
Site	U-SU-E	Single-unit residential	Three-story Historic Residence with a 15-foot primary street setback and curb cut onto Colorado Blvd.	Generally regular grid of streets; Grid is interrupted West of Colorado Blvd by City Park;
North	U-SU-E	Single-unit residential	Single-story Residence with a 27-foot primary street setback and curb cut onto Colorado Blvd.	Block sizes and shapes are consistent and rectangular.

	Existing Zoning	Existing Land Use	Existing Building Form/Scale	Existing Block, Lot, Street Pattern	
South	U-SU-E	Single-unit residential	Two-story Residence with a 16-foot primary street setback and curb cut onto Colorado Blvd.	Vehicle parking to the front or side of buildings as this block does not include an	
East	U-SU-C	Single-unit residential	Two-story Residence with 20-foot setback with cur cut onto Albion St.	alley.	
West	OS-A	Park/Open Space and Museum	City Park and five-story Museum of Nature and Science		

#### 1. Existing Zoning



The U-SU-E zone district is a single-unit district allowing only the Urban House primary building form on a minimum zone lot of 7,000 square feet. The maximum allowed height is 2.5 stories or 30 to 35 feet in the front 65% of the zone lot, 1 story and 17 feet to 19 feet in the rear 35% of the zone lot. It allows two accessory structure forms: Detached Garage and Other Detached Accessory Structure with a maximum height of 15 to 17 feet. The intent of the district is to promote and protect residential neighborhoods within the character of the Urban Neighborhood Context.

#### 2. Historic Structure

In 2013, City Council approved the landmark designation of the Margaret Long House. Because of its status as a Denver Historic Landmark, the application to establish an accessory dwelling unit on the site will require design review. Accessory dwelling units are reviewed by the Landmark Preservation Commission (LPC) and require a pre-application meeting to start the process. The LPC review will result in approval, approval with conditions, continuance, or denial. Once LPC has approved an ADU, the city's landmark staff will issue a certificate of appropriateness and stamp the drawings.

#### 3. Existing Land Use Map




#### 4. Existing Building Form and Scale (images from Google Maps)



View of the subject site facing east.



View of the properties to the north facing east.



View of City Park directly west of the site, across North Colorado Blvd.



View of property to the south looking east.



View of the property to the east looking west.

#### **Proposed Zoning**

The U-SU-E1 is a single unit zone district with a minimum zone lot size of 7,000 square feet that allows only the Urban House primary building form. A variety of residential and civic uses are permitted as primary uses in the U-SU-E1 district. Compared to the U-SU-E district, U-SU-E1 introduces the accessory dwelling unit use and Detached Accessory Dwelling Unit (DADU) building form. The Detached Accessory Dwelling Unit building form has a maximum height of 1.5 stories or 24 feet. A bulk plane that rises 10 feet vertically from the side interior or side street zone lot line, then slopes 45 degrees applies to the

DADU building form. This form also allows an exemption from the 37.5% building coverage standard allowing the lesser of 50% or 500 square feet. The subject site has a lot size of 18,750 square feet, allowing a maximum building footprint of 1,000 square feet for the DADU.

The primary building forms allowed in the existing zone district and the proposed zone district are summarized below.

Design Standards	U-SU-E (Existing)	U-SU-E1 (Proposed)
Primary Building Forms Allowed	Urban House	Urban House
Maximum Height in Stories/Feet,	2.5 stories / 35 feet	2.5 stories / 35 feet
Front 65% of Zone Lot*		
Maximum Height in Stories/Feet, Rear	1 story / 19 feet	1 story / 19 feet
35% of Zone Lot*		
DADU Maximum Heights in Stories /	DADUs not permitted	1.5 stories / 24 feet
Feet		
Zone Lot Size (Min.)	7,000 square feet	7,000 square feet
Zone Lot Width (Min.)	50 feet	50 feet
Primary Street Block Sensitive Setback	Yes / 20 feet	Yes / 20 feet
Required / If not		
Side Interior Setback (Min.) *	10 feet	10 feet
Rear Alley / No Alley	12 feet / 20 feet	12 feet / 20 feet
Building Coverage per Zone Lot	37.5 %	37.5%
including all accessory structures		
(Max.), not including exceptions		
Detached Accessory Building Forms	Detached Garage, Other	Detached Accessory Dwelling
Allowed	Detached Accessory	Unit, Detached Garage, Other
	Structures	Detached Accessory Structures

<sup>\*</sup>Based on subject property with width of approx. 150 feet

#### **Summary of City Agency Referral Comments**

As part of the DZC review process, the rezoning application is referred to potentially affected city agencies and departments for comment. A summary of agency referral responses follows:

**Assessor:** Approved – No Response

Asset Management (Katherine Rinehart): Approved – No Comment

**Denver Public Schools:** Approved – No Response

**Department of Public Health and Environment:** Approved – No Response

**Denver Parks and Recreation:** Approved – No Response

**Department of Transportation and Infrastructure – R.O.W.- City Surveyor (Scott Castaneda):** Approved – See Comments Below:

Will require additional information at Site Plan Review. Submitted legal description matches one shown on most recent document in chain of title.

**Development Services – Project Coordination:** Approved – No Response

**Development Services – Fire Protection:** Approved – No Response

**Development Services – Transportation:** Approved – No Response

**Development Services- Wastewater (Brenden Marron):** Approved – See Comments Below:

There is no objection to the rezone. Upon rezoning applicant will need to obtain a building permit. The Denver public sanitary main on the east side of the parcel will require a public easement conveyance. This will be required under the building department permit process. ADU cannot encroach within easement. Independent sanitary service lines may be required, historical drainage paths must be maintained. Approval of this rezone on behalf of Wastewater does not state, or imply, public storm/sanitary infrastructure can, or cannot, support the proposed zoning. Commitment to serve proposed structure will be based on permit issuance.

#### **Public Review Process**

#### Date

CPD informational notice of receipt of the rezoning application to all affected members of City Council, registered neighborhood organizations, and property owners:	12/29/2020
Property legally posted for a period of 15 days and CPD written notice of the Planning Board public hearing sent to all affected members of City Council, registered neighborhood organizations, and property owners:	2/2/2021
Planning Board Public Hearing (unanimously approved on consent):	2/17/2021
CPD written notice of the Land Use, Transportation and Infrastructure Committee meeting sent to all affected members of City Council and registered neighborhood	2/16/2021

organizations, at least ten (10) working days before the meeting:	
Land Use, Transportation and Infrastructure Committee of the City Council moved the bill forward (unanimously voted to move forward on the consent agenda):	3/2/2021
Property legally posted for a period of 21 days and CPD notice of the City Council public hearing sent to all affected members of City Council and registered neighborhood organizations:	3/29/2021
City Council Public Hearing:	4/19/2021

#### • Public Outreach and Input

- Registered Neighborhood Organizations (RNOs)
  - To date, staff has not received any comments from affected Registered Neighborhood Organizations.

#### General Public Comments

To date, staff has received two public comments in support of the request.

#### **Criteria for Review / Staff Evaluation**

The criteria for review of this rezoning application are found in DZC, Sections 12.4.10.7 and 12.4.10.8, as follows:

#### **DZC Section 12.4.10.7**

- 1. Consistency with Adopted Plans
- 2. Uniformity of District Regulations and Restrictions
- 3. Public Health, Safety and General Welfare

#### **DZC Section 12.4.10.8**

- 1. Justifying Circumstances
- 2. Consistency with Neighborhood Context Description, Zone District Purpose and Intent Statements

#### 1. Consistency with Adopted Plans

The following adopted plans apply to this application:

- Denver Comprehensive Plan 2040 (2019)
- Blueprint Denver (2019)
- East Area Plan (2020)

#### Denver Comprehensive Plan 2040

The proposed rezoning is consistent with many of the adopted *Denver Comprehensive Plan 2040* strategies, including:

• Equitable, Affordable and Inclusive Goal 2, Strategy A – "Create a greater mix of housing options in every neighborhood for all individuals and families" (p. 28).

U-SU-E1 allows for an additional dwelling unit that is accessory to the primary single-unit dwelling use and introduces a new housing type to a largely single-unit residential neighborhood. Accessory dwelling units can provide housing for individuals or families with different incomes, ages, and needs than the single-unit homes that currently dominate the South Park Hill neighborhood.

• Environmentally Resilient Goal 8, Strategy A – "Promote infill development where infrastructure and services are already in place" (p. 54).

The proposed map amendment will allow an additional housing unit on the site of an existing single-unit home where infrastructure and services such as water, stormwater, and transit already exist. This allows Denver to grow responsibly and promotes land conservation.

#### **Blueprint Denver**

Blueprint Denver was adopted in 2019 as a supplement to Comprehensive Plan 2040 and establishes an integrated framework for the city's land use and transportation decisions. Blueprint Denver identifies the subject property as part of a Low Residential place within the Urban Neighborhood Context and provides guidance on the future growth strategy for the city.

#### **Blueprint Denver Future Neighborhood Context**



In *Blueprint Denver*, future neighborhood contexts are used to help understand differences between land use, built form, and mobility at a high scale, between neighborhoods. The subject site is shown on the context map as the Urban neighborhood context, the description of which is used to guide appropriate zone districts (p. 66). The Urban neighborhood context is described as containing "small multi-unit residential and low-intensity mixed-use buildings typically embedded in single-unit and two-unit residential areas" with grid block patterns and alley access (p. 222). U-SU-E1 is a zone district within the Urban neighborhood context and is "intended to promote and protect residential neighborhoods within the character of the Urban Neighborhood Context" and "the building form standards, design standards and uses work together to promote desirable residential areas" (DZC 5.2.2.1). U-SU-E1 is consistent with the Blueprint future neighborhood context of Urban because it will promote the residential character by allowing single-unit residential uses with a low-scale accessory dwelling unit that will be compatible with the existing residential area.

#### **Blueprint Denver Future Places**



The subject site is designated within a Low Residential future place type on the *Blueprint Denver* Future Places map. This place type is "predominately single- and two-unit uses on smaller lots. Accessory dwelling units and duplexes are appropriate and can be thoughtfully integrated where compatible," and "building heights are generally up to 2.5 stories in height" (p. 230). U-SU-E1 is a single-unit residential district that allows for an additional dwelling unit accessory to an established single-family home, which is consistent with the Low Residential future place type description. It allows the Urban House primary building form, which has a maximum height of 2.5 stories, also consistent with the future places map.

#### **Blueprint Denver Street Types**

In *Blueprint Denver*, street types work together with the future place to evaluate the appropriateness of the intensity of the adjacent development (p. 67). *Blueprint Denver* classifies North Colorado Boulevard as a Residential Arterial. Residential streets are "primarily residential uses, but may also include schools, civic uses, parks, small retail nodes and other similar uses" (p. 160). Additionally, arterial streets "are designed for the highest amount of through movement and the lowest degree of property access" (p. 154). The proposed U-SU-E1 district is consistent with the future street type in that it will only allow for residential and some civic and institutional uses.

#### **Blueprint Denver Growth Strategy**




Blueprint Denver's growth strategy map is a version of the future places map, showing the aspiration for distributing future growth in Denver (p. 51). The subject property is part of the "All other areas of the city" growth area. These areas anticipate experiencing around 20% of new housing growth and 10% of new employment growth by 2040 (p. 51). This growth area is "mostly residential areas with embedded local centers and corridors, take a smaller amount of growth intended to strengthen the existing character of our neighborhoods" (p. 49). The proposed map amendment to U-SU-E1 will allow low-intensity growth to the number of households in this area by allowing an accessory dwelling unit.

#### **Blueprint Denver Strategies**

Blueprint Denver provides recommendations related to rezoning to allow for ADUs. Land Use & Built Form Housing Policy 4, Strategy E. says "A citywide approach to enable ADUs is preferred. Until a holistic approach is in place, individual rezonings to enable ADUs in all residential areas, specifically where proximate to transit, are appropriate. Unless there is a neighborhood plan supporting ADUs, rezonings should be small in area in order to minimize impacts to the surrounding residential area" (p. 84). In this case, the requested rezoning is a single lot in a residential area within a few blocks of a bus stop for RTD Routes RX, 20, and 40. There is also support for ADUs in the recently adopted neighborhood plan. This rezoning to an ADU zone district will have minimal impacts on the surrounding neighborhood and is consistent with Blueprint Denver recommendations.

#### Small Area Plan: East Area Plan

The *East Area Plan*, adopted in 2020, updates the guidance in Comprehensive Plan 2040 and Blueprint Denver. Within the *East Area Plan*, the subject property is within the Urban Neighborhood Context, is in the Low Residential: Single-Unit future place type and is recommended for a maximum building height of 2.5 stories.





The East Area Plan designates the subject property as within the Urban Neighborhood context and describes the context as "primarily single and two-unit residential areas and mixed-use nodes, although there are small multi-unit buildings and rowhouses, especially closer to Colfax Avenue. Vehicle access is provided by alleys, so streets are lined with front porches and yards" (p. 25). The proposed U-SU-E1 district will allow single-unit development with an accessory dwelling unit in conformance with the Urban Neighborhood Context.



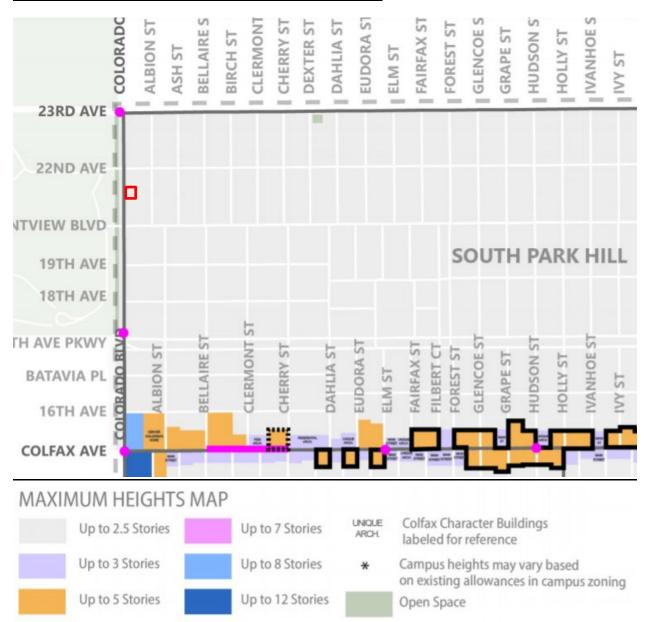
The East Area Plan designates the subject property as within the Low Residential: Single-Unit future place. The plan recommends this place type "in areas where single-unit homes with accessory dwelling units are appropriate" (p. 27). Land Use and Built Form policy L6 states that East Area neighborhoods should be inclusive places that integrate missing middle housing and accessory dwelling units (p. 39). The U-SU-E1 zone district allows for a single-unit residential use with an additional dwelling unit accessory to the primary single-unit use. The proposed U-SU-E1 zone district is consistent with the Low Residential: Single-Unit place description.

#### **East Area Plan Growth Strategy**



Within the *East Area Plan* the growth strategy for the subject property is "all other areas of the city." The plan states that "the area is expected to grow by up to 4,840 additional housing units and up to 3,090 in new jobs over the next 20 years" (p. 35). The U-SU-E1 zone district will allow limited growth consistent with the growth anticipated in the *East Area Plan*.

#### **East Area Recommended Maximum Building Heights**



The *East Area Plan* also recommends maximum building heights. For the subject property, the recommended maximum building height is up to 2.5 stories. The U-SU-E1 proposed zone district is consistent with the height guidance because it allows a maximum height of 2.5 stories.

#### East Area Plan South Park Hill Guidance

The *East Area Plan* includes additional guidance for individual neighborhoods. The subject property is within the South Park Hill neighborhood where the plan identifies specific recommendations. Recommendations for the area include the following:

"integrate accessory dwelling units and missing middle housing in appropriate locations" (p. 215 and p. 216) to help prioritize land use policies that aim to maintain existing character (Policy PH-L1) and expand the diversity of housing types (Policy PH-E1).

The proposed rezoning to U-SU-E1 of the subject property implements these recommendations by rezoning to a zone district which will enable accessory dwelling units, so the application is consistent with the guidance for the South Park Hill neighborhood.

#### 2. Uniformity of District Regulations and Restrictions

The proposed rezoning to U-SU-E1 will result in the uniform application of zone district building form, use and design regulations.

#### 3. Public Health, Safety and General Welfare

The proposed official map amendment furthers the public health, safety, and general welfare of the City through implementation of the city's adopted land use plan which recommends "the expansion of accessory dwelling units throughout all residential areas" (p. 84) and the neighborhood plan which recommends integrating ADUs in residential neighborhoods. The proposed rezoning would also provide the benefit of an additional housing unit that is compatibly integrated into the surrounding neighborhood and maintains the historic character of the property.

#### 4. Justifying Circumstance

The application identifies the adoption of *Blueprint Denver* and the *East Area Plan* as the Justifying Circumstance under DZC Section 12.4.10.8.A.4, "Since the date of the approval of the existing Zone District, there has been a change to such as degree that the proposed rezoning is in the public interest. Such a change may include: Changed or changing conditions in a particular area, or in the city generally; or a city adopted plan; or that the city adopted the Denver Zoning Code and the property retained Former Chapter 59 zoning."

As discussed above, both *Blueprint Denver* and the *East Area Plan* specifically recommend the city diversify housing choice through the expansion of accessory dwelling units throughout all residential areas and particularly within the South Park Hill neighborhood. These plans were adopted after the date of approval of the existing zoning district. Therefore, they are an appropriate justifying circumstance for the proposed rezoning.

# 5. Consistency with Neighborhood Context Description, Zone District Purpose and Intent Statements

The requested U-SU-E1 zone district is within the Urban Neighborhood Context. The neighborhood context is "primarily characterized by single-unit and two-unit residential uses" and "single-unit residential structures are typically the Urban House building form" (DZC, Division 5.1). These areas consist of a "regular pattern of block shapes" and "a consistent presence of alleys" (DZC, Division 5.1).

The South Park Hill neighborhood consists of mostly single-unit residential uses in rectangular blocks with alley access. The proposed rezoning to U-SU-E1 is consistent with the neighborhood context description.

Denver Zoning Code Section 5.2.2 states the general purpose of the Residential zone districts as "promot[ing] and protect[ing] residential neighborhoods within the character of the Urban Neighborhood context." It accommodates one and two and a half story urban house forms oriented towards the street in the single-unit districts. This is consistent with the U-SU-E1 district as it allows for a two and a half story urban house and will protect the character of the residential areas in the Urban neighborhood context.

The specific intent of the U-SU-E1 zone district is "a single unit district allowing urban houses and detached accessory dwelling units with a minimum zone lot area of 7,000 square feet. Setbacks and lot coverage standards accommodate front and side yards similar to U-SU-E but allowing a detached accessory dwelling unit building form in the rear yard" (DZC 5.2.2.2.K.). The subject site is in an area where Urban houses with 50-foot wide lots are common. The site, at 2070 North Colorado Boulevard is 18,750 square feet with a width of approximately 150 feet. The adopted plan direction recommends allowing detached accessory dwelling units. Therefore, rezoning this site would be consistent with the specific intent of the zone district.

#### **Attachments**

- 1. Application
- 2. Public comment letters



**ADU Rezoning Application Page 1 of 4** 

# **Accessory Dwelling Unit Zone Map Amendment (Rezoning) - Application**

PROPERTY OWNER I	NFORMATION*			PROPERTY OWNE	R(S) REPRESENTATIVE**
☐ CHECK IF POINT OF CONTACT FOR APPLICATION				☐ CHECK IF POINT O	PF CONTACT FOR APPLICATION
Property Owner Name				Representative Name	
Address				Address	
City, State, Zip				City, State, Zip	
Telephone				Telephone	
Email				Email	
*If More Than One Property Owner: All standard zone map amendment applications shall be in by all the owners of at least 51% of the total area of the zor subject to the rezoning application, or their representative rized in writing to do so. See page 3.		ne lots	-	**Property owner shall sentative to act on his/h	provide a written letter authorizing the repre- ner behalf.
Please attach Proof of Own Warranty deed, or (c) Title p	ership acceptable to the Managolicy or commitment dated no	ger for ea earlier t	ach pr han 6	operty owner signing the 0 days prior to application	e application, such as (a) Assessor's Record, (b) n date.
If the owner is a corporate of board resolutions authorizing	entity, proof of authorization fo ng the signer, bylaws, a Statem	r an indi ent of Aı	vidua uthori	l to sign on behalf of the ty, or other legal docume	organization is required. This can include ents as approved by the City Attorney's Office.
SUBJECT PROPERTY	INFORMATION				
Location (address):					
Assessor's Parcel Numbers:					
Area in Acres or Square Fee	t:				
Current Zone District(s):					
PROPOSAL					
Proposed Zone District:					
PRE-APPLICATION IN	NFORMATION				
Did you have a pre-applicat ment Services Residential To	tion meeting with Develop- eam?			ves, state the meeting do o, describe why not	ate
Did you contact the City Council District Office regarding this application ?				res, state date and meth o, describe why not (in	

Last updated: June 9, 2020

Return completed form to rezoning@denvergov.org

201 W. Colfax Ave., Dept. 205 Denver, CO 80202



ADU Rezoning Application Page 2 of 4

REVIEW CRITERIA -	AFFIRM THE PROPOSED ADU REZONING COMPLIES WITH THE CRITERIA BELOW BY CHECKING THE BOX
NEXT TO EACH CRITERIO	DN .
	<ul> <li>Consistency with Adopted Plans: The proposed official map amendment is consistent with the City's adopted plans, or the proposed rezoning is necessary to provide land for a community need that was not anticipated at the time of adoption of the City's Plan.</li> </ul>
	<b>Denver Comprehensive Plan 2040</b> The proposed map amendment is consistent with the strategies in the adopted Denver Comprehensive Plan 2040, including:
	Goal 2, Strategy A. Equitable, Affordable and Inclusive – "Create a greater mix of housing options in every neighborhood for all individuals and families" (p. 28). The proposed zone district allows for an additional dwelling unit that is accessory to the primary single-unit dwelling use. Accessory dwelling units can provide housing for individuals or families with different incomes, ages, and needs compatible with the single-unit neighborhoods.
General Review Criteria: The proposal must comply with all of the general review criteria.	<ul> <li>Goal 8, Strategy A. Environmentally Resilient - "Promote infill development where infrastructure and services are already in place" (p. 54). The proposed map amendment will allow an additional housing unit on the site of an existing home where infrastructure and services such as water, stormwater, and streets already exist. This allows Denver to grow responsibly and promotes land conservation.</li> </ul>
(Check box to the right to affirm)	Blueprint Denver
DZC Sec. 12.4.10.7	The proposed map amendment is consistent with the applicable neighborhood context, places, street type, and strategies in <i>Blueprint Denver</i> , including:
	Policy 4, Strategy E - Diversify housing choice through the expansion of accessory dwelling units throughout all residential areas.
	Neighborhood/ Small Area Plan (list all, if applicable):
	Housing an Inclusive Denver
	The proposed map amendment is consistent with <i>Housing an Inclusive Denve</i> r, including:  Attainable Homeownership, Recommendation 1: "Promote programs that help households maintain their existing homes. The City and its partners should target existing homeowner rehabilitation programs to residents in vulnerable neighborhoods, promote financial literacy education for prospective and existing homeowners, and promote the development of accessory dwelling units as a wealth-building tool for low and moderate-income homeowners" (p. 14).
General Review Crite- ria: The proposal must comply with all of the	Uniformity of District Regulations and Restrictions: The proposed official map amendment results in regulations and restrictions that are uniform for each kind of building throughout each district having the same classification and bearing the same symbol or designation on the official map, but the regulations in one district may differ from those in other districts.
general review criteria.	Public Health, Safety and General Welfare: The proposed official map amendment furthers the public
(Check boxes to affirm)	health, safety, and general welfare of the City.  The proposed map amendment furthers the public health, safety, and general welfare of the city through
DZC Sec. 12.4.10.7	implementation of the city's adopted plan, including Blueprint Denver which recommends "the expansion of accessory dwelling units throughout all residential areas" ( <i>Blueprint Denver</i> , p. 84).

Last updated: June 9, 2020

Return completed form to rezoning@denvergov.org



**ADU Rezoning Application Page 3 of 4** 

	<ul> <li>Justifying Circumstances - One of the following circumstances exists:</li> <li>Since the date of the approval of the existing Zone District, there has been a change to such a degree that the proposed rezoning is in the public interest. Such change may include:</li> </ul>
	a. Changed or changing conditions in a particular area, or in the city generally; or,
Additional Review Cri-	b. A City adopted plan; or
teria for Non-Legislative Rezonings: The proposal must comply with both	c. That the City adopted the Denver Zoning Code and the property retained Former Chapter 59 zoning.
of the additional review criteria.	The proposed map amendment application identifies the adoption of <i>Blueprint Denver</i> as the Justifying Circumstance. As discussed above, <i>Blueprint Denver</i> specifically recommends the city diversify housing choice through the expansion of accessory dwelling units throughout all residential areas. The plan was adopted after the date of approval of the exist-
(Check boxes to affirm.)	ing zone districts. Therefore, this is an appropriate justifying circumstance for the proposed rezoning.
DZC Sec. 12.4.10.8	<ul> <li>The proposed official map amendment is consistent with the description of the applicable neighbor-hood context, and with the stated purpose and intent of the proposed Zone District.</li> </ul>
	The proposed map amendment is consistent with the neighborhood context description, stated purpose and intent of the proposed Zone District.
REQUIRED ATTACHI	MENTS
Please check boxes below	to affirm the following required attachments are submitted with this rezoning application:
_ , ,	quired to be separate attachment in Microsoft Word document format.) ocument (e.g. Assessor's record, property deed, etc.)
ADDITIONAL ATTAC	CHMENTS (IF APPLICABLE)
Please check boxes identificonfirm with your pre-app	ying additional attachments provided with this application (note that more information may be required. Please lication/case manager planner prior to submittal.):
<ul><li>Written Authorization</li><li>Individual Authorizati</li></ul>	f available) any outreach to City Council office(s), Registered Neighborhood Organizations (RNOs) and surrounding neighbors. a to Represent Property Owner(s) (if applicable) ion to Sign on Behalf of a Corporate Entity (e.g. if the deed of the subject property lists an LLC/trust as owner, this is
document is required  Please list any other addition	
i icase list ally other additi	onal attachments.

Return completed form to rezoning@denvergov.org

Last updated: June 9, 2020

201 W. Colfax Ave., Dept. 205 Denver, CO 80202



ADU Rezoning Application Page 4 of 4

#### PROPERTY OWNER OR PROPERTY OWNER(S) REPRESENTATIVE CERTIFICATION

We, the undersigned represent that we are the owner(s) of the property described opposite our names, or have the authorization to sign on behalf of the owner as evidenced by a Power of Attorney or other authorization attached, and that we do hereby request initiation of this application. I hereby certify that, to the best of my knowledge and belief, all information supplied with this application is true and accurate. I understand that without such owner consent, the requested official map amendment action cannot lawfully be accomplished.

e Street 0 80202 5555 ample.gov	100%	John Olan Smith Jesie O. Smith	01/01/12	(A)	YES
					YES
OLORADO VARD R, RADO 80207	100 %	782	12-01-20	,	YES
	VARD R,	VARD R,	VADD 1757	OLORADO 100 % 7872 12-01-20 R, 12-1-24	OLOHADO 100 % 787 12-01-20

East updated: June 9, 2020

Return completed form to rezoning@denvergov.org

201 W. Colfax Ave., Dept. 205

2020I-00195

December 10, 2020

### 2070 Colorado Boulevard Rezoning Application Legal Description

Lots 5-10

Block 32

PARK HILL

City and County of Denver, State of Colorado

### 2070 N COLORADO BLVD

Owner COOK,BRETT A &

SCHUCH, KRISTIN 2070 COLORADO BLVD DENVER, CO 80207-3709

**Schedule Number** 01312-25-026-000

**Legal Description** PARK HILL BLK 32 L 5-10

Property Type RESIDENTIAL

Tax District DENV

#### **Print Summary**

Style:	16	Building Sqr. Foot:	3091
Bedrooms:	3	Baths Full/Half:	4/0
Effective Year Built:	1908	Basement/Finish:	1028/771
Lot Size:	18,750	Zoned As:	U-SU-E

Current Year			
Actual Assessed Exempt			
Land	\$488,000	\$34,890	\$0
Improvements	\$212,200	\$15,170	
Total	\$700,200	\$50,060	

Prior Year			
Actual Assessed Exempt			
Land	\$488,000	\$34,890	\$0
Improvements	\$212,200	\$15,170	
Total	\$700,200	\$50,060	

Dear Neighbors,

We are the owners and residents of 2070 N Colorado Blvd. For the last 10 years we have slowly worked to rehabilitate our home, while raising our family and running a small local business. During this time we authored our homes landmark designation and have been stewards of its ongoing historic preservation. We recognize the visual significance of our property with the respect to the character and its representation of the Park Hill neighborhood. While our work has been slow and steady it is our sincere hope to return our home to the integrity and beauty for which it has been historically known. At this time we are pursuing a comprehensive rehabilitation strategy that will revitalize the home and property. Our efforts will include work to the front face of the home, the garage that is in disrepair, a new garage onsite, landscaping to the front exterior and side interior yards, and the addition of an Accessory Dwelling Unit to be located within the current structures of the home. There are several steps that must be taken, and receive approval from both the City of Denver and the Landmark Preservation Commission if we are to reach our goals for rehabilitation. We hope you will support us in these efforts.

Currently, we are applying for a re-zoning of 2070 N. Colorado Blvd from U-SU-E to U-SU-E1 in order to add an Accessory Dwelling Unit on the property. Our primary goal is to respect the nature and appearance of our landmarked home. Our secondary goal is to minimize any impact within the larger surrounding context of the Park Hill neighborhood. An ADU would enable our parents to live with our family while maintaining their independence. This intergenerational interaction is personally and culturally significant to our family. It enriches the lives of our children, and provides a safe and affordable environment for their grandparents to reside. This is particularly important in the current environment.

We have just completed an initial Pre-Application meeting with Libbie Adams from the Community Planning and Development Department for the City of Denver on November 11, resulting in favorable and supportive feedback regarding our pre-application request. Additionally, we have engaged Evan Schueckler of the Landmark Preservation Commission Staff and notified them of our initial plans to rezone, beginning the early steps in a lengthy review and approval process with the LPC regarding minor exterior changes to the house. Our open and honest candor regarding our intentions for where to locate the ADU and for what purpose is of primary importance to us throughout this process.

As part of our continued efforts to be a good neighbor and stewards of this landmark, we want to notify you of our intent for the rezoning of this property in advance. Adding an ADU to this property not only supports our current needs, but also helps to address the future needs of the growing city of Denver for diverse and equitable housing choices. Our project architect and designers, MAFI, are also residents of Park Hill and uniquely qualified to combine our project goals with the needs of the Park Hill neighborhood. It is our collective goal to be good neighbors as we revive and rejuvenate our home. Again, we value any letters to the city with support from you for our current rezoning application! Please use the following email address of our architect and application representative, MAFI Design (mafi@mafidesign.com), who are also residents and advocates of the Park Hill neighborhood! Your support will be included in our application when it is submitted. Thank you for your time in reviewing our letter, and we hope to hear from you soon!

Sincerely,

Kristin Schuch and Brett Cook

2020I-00195

December 10, 2020

#### 2070 Colorado Boulevard Rezoning Application Outreach Narrative and Summary

Prepared By:
Matthew Fitzpatrick, RA
MAFI Design
4005 Montview Boulevard
Denver, Colorado 80207
404-642-6969
mafi@mafidesign.com

#### Outreach Narrative and Summary:

- Project summary emailed to Chris Herndon (City Councilman for District 8) on 11/23/2020
- Project Summary emailed to Greater Park Hill Community, Inc on 11/23/2020
- Outreach to surrounding neighbors within 200 ft. of the subject property:
  - Hand delivered project summary on 11/14, 11/15, and 11/20 to these 24 addresses:

2037 Albion Street 2200 Colorado Boulevard 2090 Colorado Boulevard 2059 Albion Street 2080 Colorado Boulevard 2071 Albion Street 2050 Colorado Boulevard - 2079 Albion Street 2036 Colorado Boulevard - 2085 Albion Street 2024 Colorado Boulevard 2201 Albion Street 2020 Colorado Boulevard - 2090 Albion Street - 2074 Albion Street 4005 Montview Boulevard 4025 Montview Boulevard - 2066 Albion Street

4041 Montview Boulevard
 2021 Albion Street
 2033 Albion Street
 2044 Albion Street
 2040 Albion Street

- Signatures in support received from the following 9 owners at these addresses (attached)
  - 2024 Colorado Boulevard
  - 2020 Colorado Boulevard
  - 4005 Montview Boulevard
  - 4025 Montview Boulevard
  - 4041 Montview Boulevard
  - 2040 Albion Street
  - 2066 Albion Street
  - 2090 Albion Street
  - 2200 Colorado Boulevard

Matthew Fitzpatrick, RA MAFI Design 4005 Montview Boulevard Denver, Colorado 80207 404-642-6969 mafi@mafidesign.com

To whom it concerns,

I hereby authorize Matthew Fitzpatrick of MAFI Design to work on our behalf throughout the Accessory Dwelling Unit Zone Map Amendment (Rezoning) Application process with the city of Denver Community Planning and Development for our parcel that includes zone lot 2060 Colorado Boulevard and zone lot 2070 Colorado Boulevard, Denver, Colorado 80207.

Owner

Kristin Schuch

Date 15-01-20

Owner

Brett Cook

Date 12-1-20

2020I-00195

December 10, 2020

Parcel Located at 2070 N. Colorado Boulevard

City of Denver
Office of Community Planning and Development
201 W. Colfax Ave., Dept 205
Denver, Colorado 80202
rezoning@denvergov.org
720-865-2974

Dear City of Denver Office of Community Planning and Development,

I, the undersigned, attest that I am the property owner at the address identified below located within 200 feet of 2070 N. Colorado Boulevard, and support the owners' rezoning of 2070 N. Colorado Boulevard's parcel from its current zoning designation of **U-SU-E** to **U-SU-E1** in order to allow for an accessory dwelling unit to be constructed.

Owner 1	
Address	4005 MONTHEWBLY
Print Name	MATTHEW POTERATEICK
Signed	Majoh
Date	11.23.2020
Owner 2 (if	more than one owner)
Address	4005 MONTHEW PLUD
Print Name	MARINA FITZPATRICIC
Signed	Mmy.
Date _	11.23.2020

Parcel Located at 2070 N. Colorado Boulevard

City of Denver
Office of Community Planning and Development
201 W. Colfax Ave., Dept 205
Denver, Colorado 80202
rezoning@denvergov.org
720-865-2974

Dear City of Denver Office of Community Planning and Development,

I, the undersigned, attest that I am the property owner at the address identified below located within 200 feet of 2070 N. Colorado Boulevard, and support the owners' rezoning of 2070 N. Colorado Boulevard's parcel from its current zoning designation of **U-SU-E** to **U-SU-E1** in order to allow for an accessory dwelling unit to be constructed.

,,	
Owner 1	
Address	2090 Albion St.
Print Name	Christiana Witek
Signed	Chadult 19
Date	Naumber 20, 20
Owner 2 (if	more than one owner)
Address	2090 Albion St
Print Name	David Witek
Signed	1 Jam Wes
Date	11/20/20

Parcel Located at 2070 N. Colorado Boulevard

City of Denver
Office of Community Planning and Development
201 W. Colfax Ave., Dept 205
Denver, Colorado 80202
rezoning@denvergov.org
720-865-2974

Dear City of Denver Office of Community Planning and Development,

I, the undersigned, attest that I am the property owner at the address identified below located within 200 feet of 2070 N. Colorado Boulevard, and support the owners' rezoning of 2070 N. Colorado Boulevard's parcel from its current zoning designation of **U-SU-E** to **U-SU-E1** in order to allow for an accessory dwelling unit to be constructed.

Owner 1	
Address	2024 Colorado Blud.
Print Name	Ida M. Luckett
Signed C	John H. Lucker
Date	12-18-20.
Owner 2 (i	f more than one owner)
Address	2024 Colorado Blvd.
Print Name	John Littleton
Signed	John Littleton
Date	11-15-20

Parcel Located at 2070 N. Colorado Boulevard

City of Denver
Office of Community Planning and Development
201 W. Colfax Ave., Dept 205
Denver, Colorado 80202
rezoning@denvergov.org
720-865-2974

Dear City of Denver Office of Community Planning and Development,

I, the undersigned, attest that I am the property owner at the address identified below located within 200 feet of 2070 N. Colorado Boulevard, and support the owners' rezoning of 2070 N. Colorado Boulevard's parcel from its current zoning designation of **U-SU-E** to **U-SU-E1** in order to allow for an accessory dwelling unit to be constructed.

Owner 1	
Address	2066 Albion
Print Name	Jan Van Sickle
Signed	- Airla Sill
Date	11/20/2020
Owner 2 (if	f more than one owner)
Address	2066 Albion
Print Name	Heidi Van Sickle
Signed (	Bleidi Van Siule
Date	11/20/2020

Parcel Located at 2070 N. Colorado Boulevard

City of Denver
Office of Community Planning and Development
201 W. Colfax Ave., Dept 205
Denver, Colorado 80202
rezoning@denvergov.org
720-865-2974

Dear City of Denver Office of Community Planning and Development,

I, the undersigned, attest that I am the property owner at the address identified below located within 200 feet of 2070 N. Colorado Boulevard, and support the owners' rezoning of 2070 N. Colorado Boulevard's parcel from its current zoning designation of **U-SU-E** to **U-SU-E1** in order to allow for an accessory dwelling unit to be constructed.

Respectfully,

Owner 1

Address 4041 Montriew Blad

Print Name Caig D Toyco

Signed

Date Owner 2 (if more than one owner)

Address

Print Name Signed

Date

Parcel Located at 2070 N. Colorado Boulevard

City of Denver
Office of Community Planning and Development
201 W. Colfax Ave., Dept 205
Denver, Colorado 80202
rezoning@denvergov.org
720-865-2974

Dear City of Denver Office of Community Planning and Development,

I, the undersigned, attest that I am the property owner at the address identified below located within 200 feet of 2070 N. Colorado Boulevard, and support the owners' rezoning of 2070 N. Colorado Boulevard's parcel from its current zoning designation of **U-SU-E** to **U-SU-E1** in order to allow for an accessory dwelling unit to be constructed.

Respectfully,

Owner 1

Address 4625 Monty iew 2d.

Print Name Werdy Johnson - Ward

Signed 41116/2020

Owner 2 (if more than one owner)

Address

Print Name

Signed

Date

Date

Parcel Located at 2070 N. Colorado Boulevard

City of Denver
Office of Community Planning and Development
201 W. Colfax Ave., Dept 205
Denver, Colorado 80202
rezoning@denvergov.org
720-865-2974

Dear City of Denver Office of Community Planning and Development,

I, the undersigned, attest that I am the property owner at the address identified below located within 200 feet of 2070 N. Colorado Boulevard, and support the owners' rezoning of 2070 N. Colorado Boulevard's parcel from its current zoning designation of **U-SU-E** to **U-SU-E1** in order to allow for an accessory dwelling unit to be constructed.

Respectfully,

Owner 1

Address 2020 Colorado Blvd

Print Name Stina C Bland

Signed Sh CBland

Date 11.15.2020

Owner 2 (if more than one owner)

Address 2020 Colorado Blvd

Print Name Jody C Bland

Signed Signed Signed

Date

Parcel Located at 2070 N. Colorado Boulevard

City of Denver
Office of Community Planning and Development
201 W. Colfax Ave., Dept 205
Denver, Colorado 80202
rezoning@denvergov.org
720-865-2974

Dear City of Denver Office of Community Planning and Development,

I, the undersigned, attest that I am the property owner at the address identified below located within 200 feet of 2070 N. Colorado Boulevard, and support the owners' rezoning of 2070 N. Colorado Boulevard's parcel from its current zoning designation of **U-SU-E** to **U-SU-E1** in order to allow for an accessory dwelling unit to be constructed.

Boulevard's parcel from its current zoning designation of U-SU-E to U-accessory dwelling unit to be constructed.

Respectfully,

Owner 1

Address 2040 Albion St Denver 80207

Print Name Wendy Keekk

Signed Why Keekk

Date 1/15/2020

Owner 2 (if more than one owner)

Address 2040 Albion STREET

Print Name ROBERT KEEFIN

Date

Parcel Located at 2070 N. Colorado Boulevard

City of Denver
Office of Community Planning and Development
201 W. Colfax Ave., Dept 205
Denver, Colorado 80202
rezoning@denvergov.org
720-865-2974

Dear City of Denver Office of Community Planning and Development,

I, the undersigned, attest that I am the property owner at the address identified below located within 200 feet of 2070 N. Colorado Boulevard, and support the owners' rezoning of 2070 N. Colorado Boulevard's parcel from its current zoning designation of U-SU-E to U-SU-E1 in order to allow for an accessory dwelling unit to be constructed.

Respectfully,	
Owner 1	
Address _	200 Coloredo Bud
Print Name	Berma K. Berson
Signed B	ume & Benn
Date 1	1-23-2020
Owner 2 (if mo	ore than one owner)
Address	
Print Name	
igned	
te	

Parcel Located at 2070 N. Colorado Boulevard

City of Denver
Office of Community Planning and Development
201 W. Colfax Ave., Dept 205
Denver, Colorado 80202
rezoning@denvergov.org
720-865-2974

Dear City of Denver Office of Community Planning and Development,

I, the undersigned, attest that I am the property owner at the address identified below located within 200 feet of 2070 N. Colorado Boulevard, and support the owners' rezoning of 2070 N. Colorado Boulevard's parcel from its current zoning designation of **U-SU-E** to **U-SU-E1** in order to allow for an accessory dwelling unit to be constructed.

Owner 1	
Address	2079 Albion st
Print Nam	· Tracil. Jones
Signed	Tion
Date	11/24/2020
Owner 2	(if more than one owner)
Address	2079 Alloion
Print Nam	e long & Jones
Signed	JayEg
Date	11-24-2020

Parcel Located at 2070 N. Colorado Boulevard

City of Denver
Office of Community Planning and Development
201 W. Colfax Ave., Dept 205
Denver, Colorado 80202
rezoning@denvergov.org
720-865-2974

Dear City of Denver Office of Community Planning and Development,

I, the undersigned, attest that I am the property owner at the address identified below located within 200 feet of 2070 N. Colorado Boulevard, and support the owners' rezoning of 2070 N. Colorado Boulevard's parcel from its current zoning designation of **U-SU-E** to **U-SU-E1** in order to allow for an accessory dwelling unit to be constructed.

Respectfully,

Owner 1

Address 2034 Colorado Blvd Denver co 80007

Print Name Lura Lanphier

Signed 11-17-26

Owner 2 (if more than one owner)

Address N/A Good luck - this
Print Name Is great ideac