#### **Community Planning and Development**

Planning Services



201 W. Colfax Ave., Dept. 205 Denver, CO 80202 p: 720.865.2915 f: 720.865.3052 www.denvergov.org/CPD

**TO:** Denver Planning Board

FROM: Edson Ibanez, Associate City Planner

**DATE:** April 15, 2021

**RE:** Official Zoning Map Amendment Application #2020I-00113

## **Staff Report and Recommendation**

Based on the criteria for review in the Denver Zoning Code, Staff recommends **approval** for Application #2020I-00113.

## **Request for Rezoning**

Address: 1718 N Tamarac Street

Neighborhood/Council District: East Colfax / Council District 8 (Christopher Herndon)
RNOs: District 8 Neighborhood Coalition, Inc., East Colfax

Neighborhood Association, Inter-Neighborhood Cooperation (INC), Neighborhood Coalitions of Denver, Inc., and Opportunity

**Corridor Coalition of United Residents** 

Area of Property: 6,670 square feet or 0.15 acres

Current Zoning: E-SU-Dx
Proposed Zoning: E-SU-D1x
Property Owner(s): Kamille Kemp

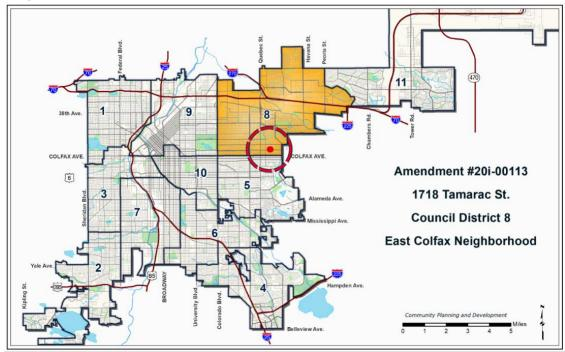
Owner Representative: None

## **Summary of Rezoning Request**

- The subject property contains a single-unit dwelling built in 1941 and is located between 17<sup>th</sup>
  Avenue and 19<sup>th</sup> Avenue.
- The property owner is proposing to rezone the property to build an accessory dwelling unit.
- The proposed E-SU-D1x, Urban Edge, Single-Unit, D1x district allows suburban houses, urban houses and detached accessory dwelling units in the rear yard with a minimum zone lot area of 6,000 square feet. The district is intended for use in the Urban Edge Neighborhood Context, which is characterized by a mix of elements from both the Urban and Suburban Neighborhood Contexts. The Urban Edge Neighborhood Context is primarily single-unit and two-unit residential uses. Single-unit residential structures are typically the Urban House and Suburban House building forms. The maximum height of the Urban House building form is 30 to 35 feet for the front 65% of the zone lot and 17 to 19 feet in the rear 35% of the zone lot while the maximum height of the Suburban House building form is 30 to 35 feet. The Detached Accessory Dwelling Unit form can be a maximum height of 24 feet. Single and two-unit residential uses are primarily located along local and residential arterial streets. Further details of the requested zone district can be found in the proposed zone district section of the staff report (below) and in Article 4 of the Denver Zoning Code (DZC).



# **City Location**



# **Neighborhood Location - East Colfax Neighborhood**



## **Existing Context**



The subject property is in the East Colfax neighborhood, which is characterized primarily by single-unit, two-unit, and multi-unit residential uses with several public/quasi-public uses in the vicinity, like the Ashley Elementary School and the Johnson & Wales University. Generally, there is a pattern of rectangular blocks in a street grid pattern with alley access in the surrounding blocks. The subject property is located mid-block between 17<sup>th</sup> Avenue and 19<sup>th</sup> Avenue.

The following table summarizes the existing context proximate to the subject site:

	Existing Zoning	Existing Land Use	Existing Building Form/Scale	Existing Block, Lot, Street Pattern		
Site	E-SU-Dx Single-unit m Residential w		1-story house with moderate front setback with front loaded driveway	Generally regular grid of streets. Block sizes and shapes are consistent to the		
North	E-SU-Dx	Single-unit Residential	1-story house with moderate front setback with front loaded driveway	north and east and rectangular with alleys. Garages are rear, side and front		
South	E-SU-Dx	Single-unit Residential	1-story house with moderate front setback with front loaded driveway	loaded with on-street vehicle parking. Sidewalks are generally attached.		
East	E-SU-Dx	Single-unit Residential	1-story house with moderately deep front			

			setback with front loaded driveway
West	E-SU-Dx	Single-unit Residential	1-story house with moderate front setback with front loaded driveway

## 1. Existing Zoning



The E-SU-Dx is a single unit district allowing Suburban and Urban House primary building forms on a minimum zone lot area of 6,000 square feet and a minimum zone lot width of 50 feet. The maximum allowed height of the Urban House building form is 30 to 35 feet for the front 65% of the zone lot and 17 to 19 feet in the rear 35% of the zone lot while the maximum height of the Suburban House building form is 30 to 35 feet. For both building forms, the maximum building coverage per zone lot, including accessory structures, is 37.5%, with allowed exceptions. The district allows two accessory structure building forms: Detached Garage and Other Detached Accessory Structure with a maximum height of 15 to 17 feet. No vehicular parking is required for single-unit dwellings.

Urban Edge (E)		Building Forms											
Neighborhood Context Zone District		Suburban House	Urban House	Duplex	Tandem House	Row House	Garden Court	Town House	Apartment	Drive Thru Services	Drive Thru Restaurant	General	Shopfront
Max Number of Primary Structures Per Zone Lot		1*	1*	1*	2				No Max	imum			
Single Unit (SU)	E-SU-Dx												

# 2. Existing Land Use Map



3. Existing Building Form and Scale (source: Google Earth and Google Maps)



View of property looking east.



View of the property to the west, looking west.



View of the property to the east, looking west.

## **Proposed Zoning**

The applicant is requesting to rezone to E-SU-D1x, which allows the Suburban House and Urban House building forms on a zone lot with a minimum area of 6,000 square feet. The intent of the district is to promote and protect residential neighborhoods within the character of the Urban Edge Neighborhood Context. The E-SU-D1x district also permits the accessory dwelling unit use and Detached Accessory Dwelling Unit (DADU) building form, to be located in the rear 35 percent of the lot, in addition to a variety of residential and civic uses permitted in the E-SU-Dx district. The Detached Accessory Dwelling Unit building form has a maximum height of 1.5 stories or 24 feet. A bulk plane that rises 10 feet vertically from the side interior or side street zone lot line, then slopes 45 degrees, also applies to the DADU building form. This form allows an exemption from the 37.5% building coverage standard, allowing the lesser of 50% or 500 square feet. For zone lots greater than 6,000 square feet and up to 7,000 square feet, the ADU building footprint may be a maximum of 864 square feet. The district does not require any off-street vehicular parking for single-unit dwellings, but if provided, parking for the DADU must be accessed from the alley; street access is allowed when no alley is present.

The primary building forms allowed in the existing zone district and the proposed zone district are summarized below.

Design Standards	E-SU-Dx (Existing)	E-SU-D1x (Proposed)	
Primary Building Forms Allowed	Urban House; Suburban House	Urban House; Suburban House	
Maximum Height in Stories/Feet,	2.5 stories / 30 feet to 35 feet	2.5 stories / 30 to 35 feet	
Front 65% of Zone Lot			
Maximum Height in Stories/Feet,	Urban House: 1 story / 19 feet	Urban House: 1 story / 19 feet	
Rear 35% of Zone Lot	Suburban House: 2.5 stories / 30	Suburban House: 2.5 stories /	
	to 35 feet	30 to 35 feet	
Bulk Plane	Urban House: 17 feet / 45	Urban House: 17 feet / 45	
	degrees (front 65% of zone lot)	degrees (front 65% of zone	
	and 10 feet / 45 degrees (rear	lot) and 10 feet / 45 degrees	
	35% of zone lot)	(rear 35% of zone lot)	

	Suburban House: 10 feet / 45	Suburban House: 10 feet / 45
	degrees	degrees
DADU Maximum Height in Stories	DADUs not permitted	1.5 stories / 24 feet
/ Feet		
Zone Lot Size (Min.)	6,000 square feet	6,000 square feet
Zone Lot Width (Min.)	50 feet	50 feet
Primary Street Block Sensitive	Yes / 20 feet	Yes / 20 feet
Setback Required / If not (Min.)		
Side Street Setback (Min.)	5 feet	5 feet
Side Interior Setback (Min.)	5 feet	5 feet
Rear Setback, Alley / No Alley	12 feet / 20 feet	12 feet / 20 feet
(Min.)		
Building Coverage per Zone Lot	37.5%	37.5%
including all accessory structures		
(Max.), not including exceptions		
Detached Accessory Building	Detached Garage, Other	Detached Accessory Dwelling
Forms Allowed	Detached Accessory Structures	Unit, Detached Garage, Other
		Detached Accessory
		Structures

# **Summary of City Agency Referral Comments**

As part of the DZC review process, the rezoning application is referred to potentially affected city agencies and departments for comment. A summary of agency referral responses follows:

Assessor: No response – Approved.

Asset Management: No response – Approved.

Denver Public Schools: No response – Approved.

Department of Public Health and Environment: No response – Approved.

Denver Parks and Recreation: No response – Approved.

Public Works – R.O.W.- City Surveyor: Approved - No Comments.

Development Services – Project Coordination: No response – Approved.

Development Services - Fire Protection: Approved - No Comments.

Development Services – Transportation: No response – Approved.

Development Services- Wastewater: Approved. See Comments Below: DES Wastewater approves the subject zoning change. The applicant should note that redevelopment of this site may require additional

engineering including preparation of drainage reports, construction documents, and erosion control plans. You will likely need to install a new sanitary service line to serve the proposed ADU. Sanitary main appears to be located on private property to the east. Permitting will be covered under Sewer Use and Drainage. Redevelopment may also require other items such as conveyance of utility, construction, and maintenance easements. The extent of the required design, improvements and easements will be determined during the redevelopment process. Please note that no commitment for any new sewer service will be given prior to issuance of an approved SUDP from Development Services.

#### **Public Review Process**

#### **Date**

CPD informational notice of receipt of the rezoning application to all affected members of City Council, registered neighborhood organizations, and property owners:	11/03/2020
Property legally posted for a period of 15 days and CPD written notice of the Planning Board public hearing sent to all affected members of City Council, registered neighborhood organizations, and property owners:	3/23/2021
CPD written notice of the Land Use, Transportation and Infrastructure Committee meeting sent to all affected members of City Council and registered neighborhood organizations, at least ten working days before the meeting (Tentative):	4/17/2021
Planning Board public hearing	4/21/2021
Land Use, Transportation and Infrastructure Committee of the City Council (Tentative):	4/27/2021
Property legally posted for a period of 21 days and CPD notice of the City Council public hearing sent to all affected members of City Council and registered neighborhood organizations (Tentative):	5/31/2021
City Council Public Hearing (Tentative)	6/21/2021

## Registered Neighborhood Organizations (RNOs)

- To date, staff has received no comments.
- Other Public Comment
  - To date, staff has received no comments.

#### **Criteria for Review / Staff Evaluation**

The criteria for review of this rezoning application are found in DZC, Sections 12.4.10.7 and 12.4.10.8, as follows:

#### **DZC Section 12.4.10.7**

- Consistency with Adopted Plans
- 2. Uniformity of District Regulations and Restrictions
- 3. Public Health, Safety and General Welfare

## **DZC Section 12.4.10.8**

- 1. Justifying Circumstances
- Consistency with Neighborhood Context Description, Zone District Purpose and Intent Statements

## 1. Consistency with Adopted Plans

The following adopted plans apply to this application:

- Denver Comprehensive Plan 2040 (2019)
- Blueprint Denver (2019)
- East Area Plan (2020)

#### Denver Comprehensive Plan 2040

The proposed rezoning is consistent with many of the adopted *Denver Comprehensive Plan 2040* strategies, which are organized by vision element.

The proposed rezoning would allow for an additional housing option within an established neighborhood, consistent with the following strategies in the Equitable, Affordable and Inclusive vision element:

- Equitable, Affordable and Inclusive Goal 2, Strategy A Create a greater mix of housing options in every neighborhood for all individuals and families (p. 28).
- Equitable, Affordable and Inclusive: Goal 3, Strategy B Use land use regulations to enable and encourage the private development of affordable, missing middle and mixed-income housing, especially where close to transit (p. 28).

E-SU-D1x allows for an additional dwelling unit that is accessory to the primary single-unit dwelling use and introduces a new housing type to a largely single-unit neighborhood. Accessory dwelling units can provide housing for individuals or families with different incomes, ages, and needs compatible with the single-unit homes found in the East Colfax neighborhood.

The proposed rezoning would allow for an additional housing option within an established neighborhood, consistent with the following strategy in the Strong and Authentic Neighborhoods vision element:

• Strong and Authentic Neighborhoods Goal 1, Strategy B – Ensure neighborhoods offer a mix of housing types and services for a diverse population (p. 34).

The proposed rezoning would allow infill development appropriate for the surrounding neighborhood that broadens the range of housing types available consistent with the following strategy in the Environmentally Resilient vision element:

• Environmentally Resilient Goal 8, Strategy A – Promote infill development where infrastructure and services are already in place (p. 54).

The proposed map amendment will allow an additional housing unit on the site of an existing home where infrastructure and services such as water, stormwater, and streets already exist. This allows Denver to grow responsibly and promotes land conservation.

## **Blueprint Denver**

Blueprint Denver was adopted in 2019 as a supplement to Comprehensive Plan 2040 and establishes an integrated framework for the city's land use and transportation decisions. Blueprint Denver identifies the subject property as part of a Low Residential place within the Urban Edge Neighborhood Context and provides guidance on the future growth strategy for the city.

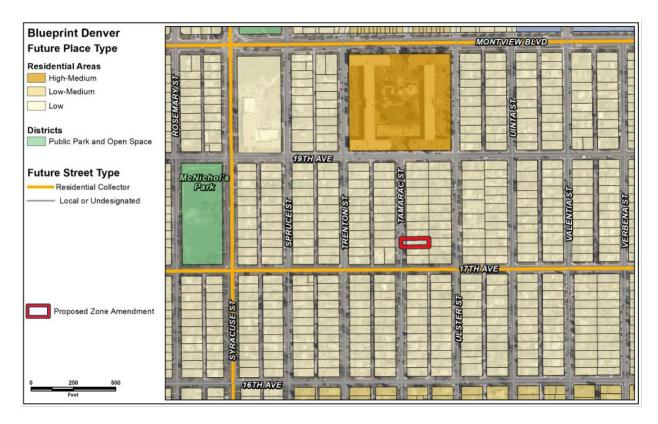
## **Blueprint Denver Future Neighborhood Context**



In *Blueprint Denver*, future neighborhood contexts are used to help understand differences between land use, built form, and mobility at a high scale, between neighborhoods. The subject property is shown on the context map as an Urban Edge Neighborhood Context, the description of which is used to guide appropriate zone districts (p. 66). *Blueprint Denver* describes the Urban Edge neighborhood context as follows: "Residential areas generally are single-unit and two-unit uses, with some low-scale multi-unit embedded throughout. Commercial nodes are generally found along key corridors or at intersections. Block patterns are generally a mix of suburban and urban elements—streets may be rectangular or curved and alleys are sometimes present. Multi-unit buildings and commercial nodes are generally low-scale" (p. 206).

E-SU-D1x is a zone district within the Urban Edge Neighborhood Context and is intended "to promote and protect residential neighborhoods within the character of the Urban Edge Neighborhood Context" and "the building form standards, design standards and uses work together to promote desirable residential areas" (DZC Section 4.2.2.1). E-SU-D1x is consistent with *Blueprint Denver's* future neighborhood context of Urban Edge because it will promote the residential character of the neighborhood by allowing a small-scale ADU that will be compatible with the existing residential area.

## **Blueprint Denver Future Places**



Within the Urban Edge Neighborhood Context, the subject property is categorized as a Residential Low Future Place with a land use and built form defined by *Blueprint Denver* as "predominately single- and two-unit uses on small or medium lots. Accessory dwelling units and duplexes are appropriate and can be thoughtfully integrated where compatible. Some civic and institutional uses are compatibly integrated throughout and limited mixed-use can occur along arterial and collector streets, as well as where commercial uses have been already established. Vacant institutional uses on corners or select sites may be appropriate locations to introduce additional residential intensity. Low to medium building coverage. Buildings are generally up to 2.5 stories in height" (p. 214). The proposed E-SU-D1x zone district allowing a 1.5-story detached ADU on the rear of a small lot is compatible with this Future Place type.

## **Blueprint Denver Street Types**

In *Blueprint Denver*, Future Street Types work in concert with the Future Places to evaluate the appropriate intensity of adjacent development (p. 67). *Blueprint Denver* classifies Tamarac Street as a Local or Undesignated Future Street Type, which "can vary in their land uses and are found in all neighborhood contexts. They are most often characterized by residential uses." (p. 161). The proposed E-SU-D1x district is consistent with this street type because it allows for residential and some civic uses.

## **Blueprint Denver Growth Strategy**



Blueprint Denver's growth strategy map is a version of the future places map, showing the aspiration for distributing future growth in Denver (p. 51). The subject property is part of the "All other areas of the city" growth area. These areas anticipate experiencing around 20% of new housing growth and 10% of new employment growth by 2040 (p. 51). This growth area contains "mostly residential areas with embedded local centers and corridors (that) take a smaller amount of growth intended to strengthen the existing character of our neighborhoods" (p. 49). The proposed E-SU-D1x zone district allowing an ADU is appropriate in this growth area as it will minimally contribute to development intensity in the neighborhood while maintaining the area's single-family residential character.

## **Blueprint Denver Strategies**

Blueprint Denver provides recommendations related to rezoning to allow for ADUs.

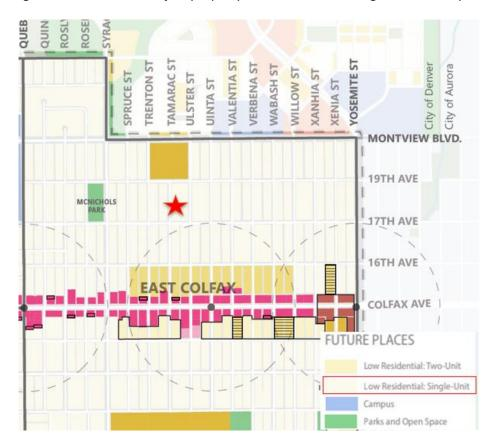
Housing Policy 4 Strategy E: "A citywide approach to enable ADUs is preferred. Until a holistic
approach is in place, individual rezonings to enable ADUs in all residential areas, specifically
where proximate to transit, are appropriate. Unless there is a neighborhood plan supporting
ADUs, rezonings should be small in area in order to minimize impacts to the surrounding
residential area" (p. 84).

In this case, the requested rezoning is a single lot in a residential area less than one block from a bus route. This rezoning to an ADU zone district will have minimal impacts on the character of the surrounding neighborhood and is consistent with Blueprint Denver recommendations. In addition, the

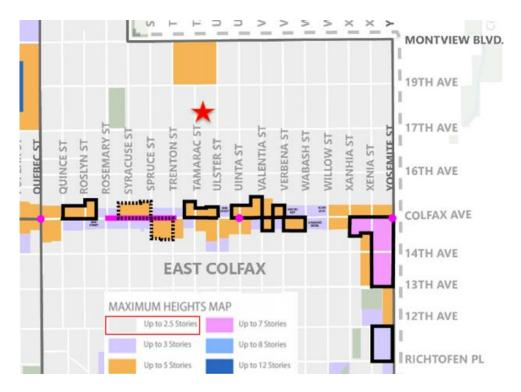
rezoning of the subject property will remove the prohibition on the construction of accessory dwelling units.

#### East Area Plan (2020)

The East Area Plan designates the subject property as Urban Edge future neighborhood context and Low Residential single-unit future place type single unit. Low residential "are predominantly single- and two-unit uses. Accessory dwelling units are appropriate and should be thoughtfully integrated throughout" (p.27). The plan further classifies the subject property as low Residential Single-Unit. The low Residential Single-Unit "subcategory is recommended in areas where single-unit homes with accessory dwelling units are appropriate. Additional primary units would only be appropriate where they already exist or as determined through a future regulatory process to integrate missing middle housing in some locations" (P27). The image below shows the subject property as low residential single unit future place type.



The recommended maximum building height for the property is 2.5 stories (p. 32). The East Area Plan provides building height guidance that may be "greater or less than the ranges identified by Blueprint Denver's place descriptions" (p.27).



The plan also includes several relevant recommendations, including Policy L6: "Ensure East Area neighborhoods are inclusive places by thoughtfully integrating compatibly-designed missing middle housing and accessory dwelling units (ADUs) in appropriate locations." (p. 39). In addition, Strategy L6.D says to "implement adopted citywide policies in *Blueprint Denver* to diversify housing choice through expansion of ADUs throughout all residential areas while also addressing context-sensitive ADU design and removing barriers to ADU construction" (p. 39). The strategy further states, "ADUs should be allowed on all lots." Within the East Colfax Neighborhood section of the plan, Strategy EC-L1.B says to "integrate accessory dwelling units and missing middle housing in appropriate locations" (p. 171).

The proposed rezoning would allow for the development of an ADU that is consistent with the Urban Edge future neighborhood context and Low Residential: Single-Unit future place, as described above. The proposed rezoning would contribute to the preservation of the neighborhood's existing character while allowing compatible ADU construction, consistent with the recommendations of the East Area Plan.

## 2. Uniformity of District Regulations and Restrictions

The proposed rezoning to E-SU-D1x will result in the uniform application of zone district building form, use and design regulations.

## 3. Public Health, Safety and General Welfare

The proposed official map amendment furthers the public health, safety, and general welfare of the city through implementation of the city's adopted land use plan which recommends "the expansion of

accessory dwelling units throughout all residential areas" (p. 84). The proposed rezoning would also provide the benefit of an additional housing unit that is compatibly integrated into the surrounding neighborhood. The building form standards and allowed uses of the proposed zone district promote compatibility with the building forms and uses allowed in the surrounding area.

## 4. Justifying Circumstance

The application identifies the adoption of *Blueprint Denver* as the Justifying Circumstance under DZC Section 12.4.10.8.A.4, "Since the date of the approval of the existing Zone District, there has been a change to such as degree that the proposed rezoning is in the public interest. Such a change may include: Changed or changing conditions in a particular area, or in the city generally; or a city adopted plan; or that the city adopted the Denver Zoning Code and the property retained Former Chapter 59 zoning."

As discussed above, *Blueprint Denver* specifically recommends the city diversify housing choice through the expansion of accessory dwelling units throughout all residential areas. The plan was adopted after the date of approval of the existing zone district. Further, the *East Area Plan* was adopted in 2020 which also recommends the zoning be changed to allow ADUs on all residential lots. This plan was also adopted after the date of approval of the existing zone district. Therefore, this is an appropriate justifying circumstance for the proposed rezoning.

# 5. Consistency with Neighborhood Context Description, Zone District Purpose and Intent Statements

The requested E-SU-D1x zone district is within the Urban Edge Neighborhood Context, which "is primarily single-unit and two-unit residential uses" and "single-unit residential structures are typically the Urban House and Suburban House building forms" (DZC, Division 4.1). This context "consists of a regular pattern of block shapes" and "a mixed presence of alleys" (DZC, Division 4.1). The East Colfax neighborhood consists of single-, two-, and multi-unit residential uses in rectangular blocks with alley access. The zone district's General Purpose for Residential Districts states "the regulations provide certainty to property owners, developers, and neighborhoods about the limits of what is allowed in a residentially-zoned area. These regulations are also intended to reinforce desired development patterns in existing neighborhoods while accommodating reinvestment" (DZC Section 4.2.2.1.D). The proposed rezoning to E-SU-D1x is consistent with the neighborhood context description and purpose statements.

The specific intent of the E-SU-D1x zone district "is a single unit district allowing suburban houses, urban houses and detached accessory dwelling units with a minimum zone lot area of 6,000 square feet. Setbacks and lot coverage standards accommodate front and side yards similar to E-SU-Dx and allow a detached accessory dwelling unit in the rear yard" (DZC Section 4.2.2.2.F.). The subject property contains a single-unit dwelling on a lot of 6,670 square feet. Adopted plans recommend allowing detached accessory dwelling units and limited growth in this area compatible with the existing character. Therefore, rezoning this site would be consistent with the specific intent of the zone district.

#### **Attachments**

1. Application