# 10353 E Mississippi Avenue

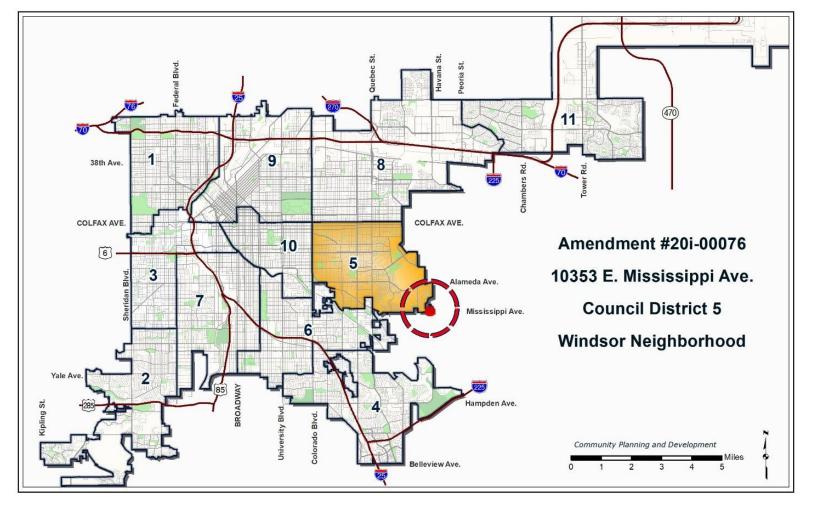
Request: From B-1 with conditions to S-MX-3

Date: 06/07/2021

#201-00076

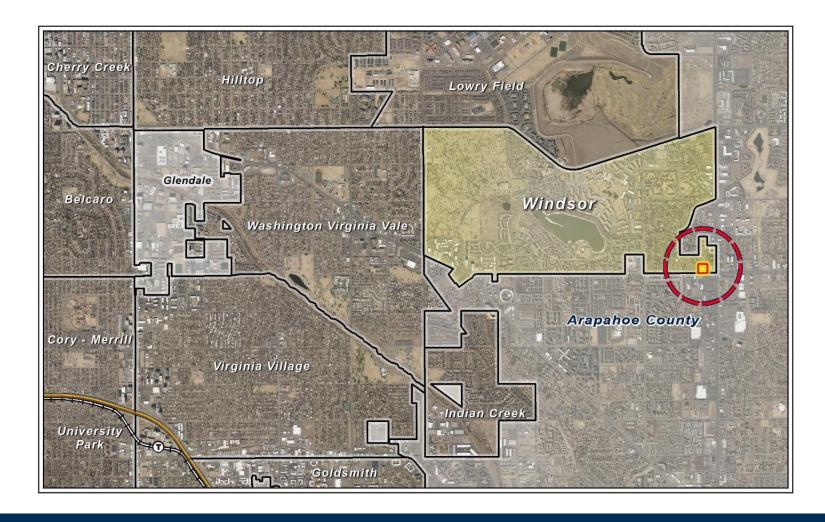


# Council District 5 - Councilmember Sawyer



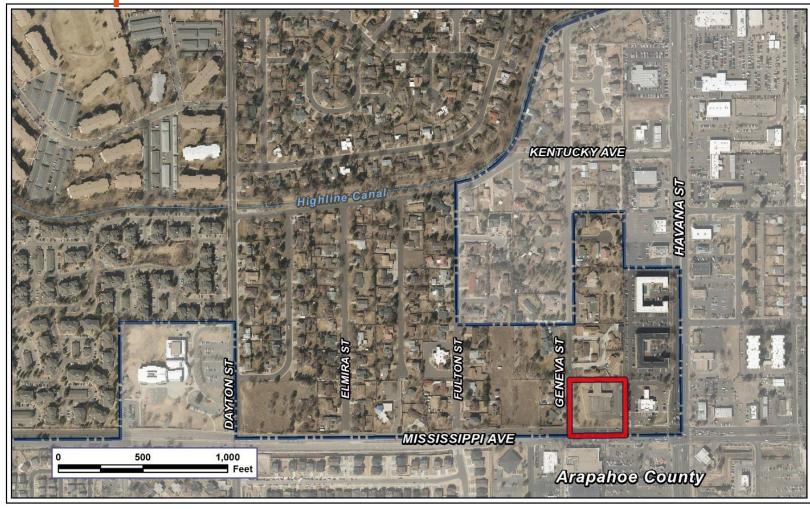


# Statistical Neighborhood - Windsor





## Request: S-MX-3



Reminder: Approval of a rezoning is not approval of a proposed specific development project

#### Subject Site:

- Approx. 1.86 acres
- Vacant drive-through ATM

#### Proposal:

Rezoning to S-MX-3 to facilitate redevelopment

#### Request:

- Suburban Neighborhood
  Context Mixed Use 3
  stories maximum height
- Allows a mix of uses
- Allows Drive Thru Services,
  Drive Thru Restaurant,
  General, and Shopfront
  building forms

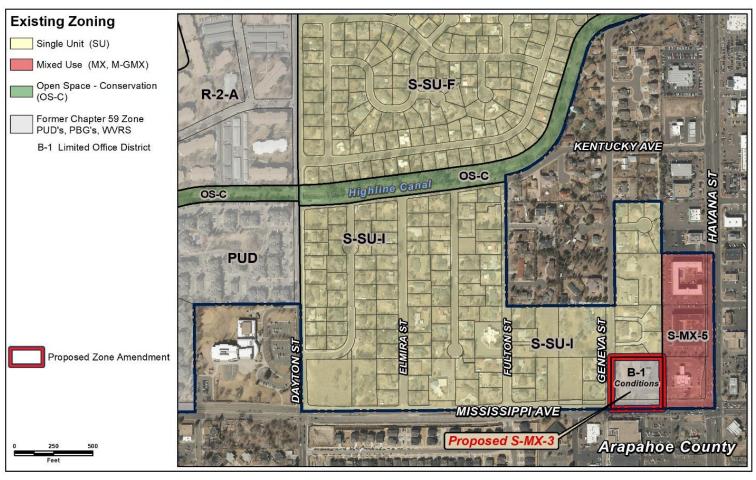


# Prior Rezoning Requests on this site

- 2018 Application
  - Staff recommended approval
  - Planning board voted 6-2 to recommend denial
  - Applicant withdrew after Planning Board
- 2019 Application
  - Staff recommended approval
  - Planning board made "no recommendation"
  - Applicant withdrew before City Council

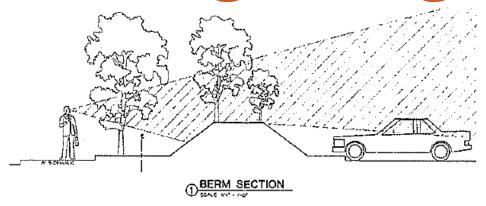


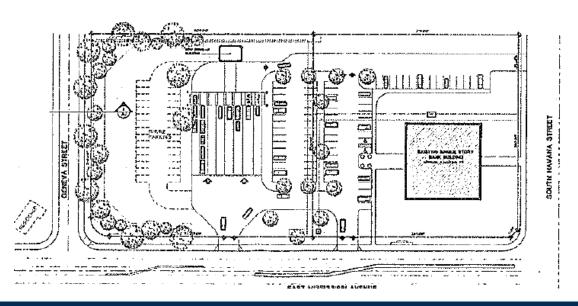
# **Existing Zoning**



- Current Zoning: B-1 with Conditions
- Adjacent Zoning: S-SU-I (protected district), S-MX-5, Arapahoe County (B-4)

# **Existing Zoning**

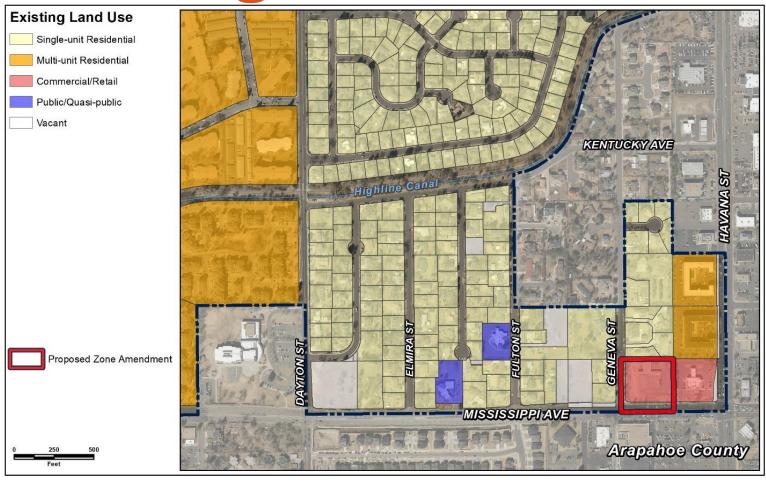




- Condition adheres site to 1993 site plan
- 8 drive through ATM stalls and surface parking with landscaping



# **Existing Land Use**



- Current use: Vacant drive-through ATM
- Surrounding uses: single-unit residential, multi-unit residential, commercial



Existing Context - Building Form/Scale













### Process

- Informational Notice: 10/23/20
- Planning Board Notice Posted: 1/19/2021
- Planning Board hearing postponed: 1/26/2021
- Planning Board Notice Posted: 3/22/21
- Planning Board Public Hearing: 4/7/2021
  - 10 speakers in opposition
  - Planning Board voted 5-3 to recommend approval
- LUTI Committee: 4/13/2021
- City Council Public Hearing: 6/7/2021



## Public Outreach

- Mediation from May 2020 to March 2021 did not result in an agreement
- Letter of opposition from Rangeview Neighborhood Association
- Signatures in opposition from 97 people submitted by Rangeview RNO
- 14 letters of opposition
- 2 letters of support
- Successful protest petition



- 1. Consistency with Adopted Plans
- 2. Uniformity of District Regulations
- 3. Further Public Health, Safety and Welfare
- 4. Justifying Circumstances
- 5. Consistency with Neighborhood Context, Zone District Purpose and Intent




- 1. Consistency with Adopted Plans
  - Comprehensive Plan 2040
  - Blueprint Denver
- 2. Uniformity of District Regulations
- 3. Further Public Health, Safety and Welfare
- 4. Justifying Circumstances
- 5. Consistency with Neighborhood Context, Zone District Purpose and Intent



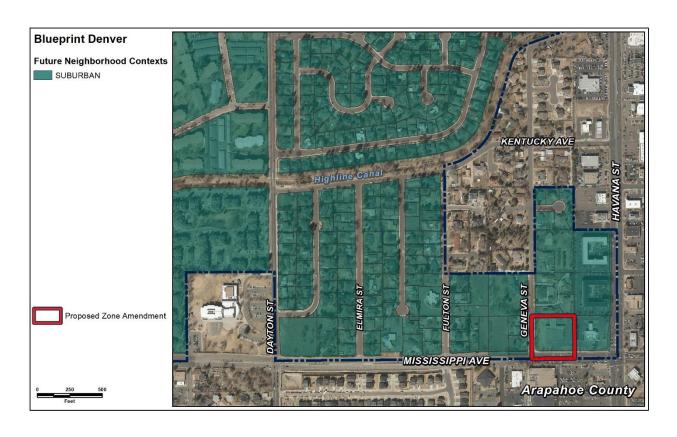
# Review Criteria: Consistency with Adopted Plans

#### Comprehensive Plan 2040

- Strong and Authentic Neighborhoods Goal 1, Strategy A Build a network of well connected, vibrant, mixed-use centers and corridors (p. 34).
- Strong and Authentic Neighborhoods Goal 1, Strategy D Encourage quality infill development that is consistent with the surrounding neighborhoods and offers opportunities for increased amenities (p. 34).
- Environmentally Resilient Goal 8, Strategy A Promote infill development where infrastructure and services are already in place (p.54).
- Environmentally Resilient Goal 8, Strategy B Encourage mixeduse communities where residents can live, work and play in their own neighborhoods (p. 54).



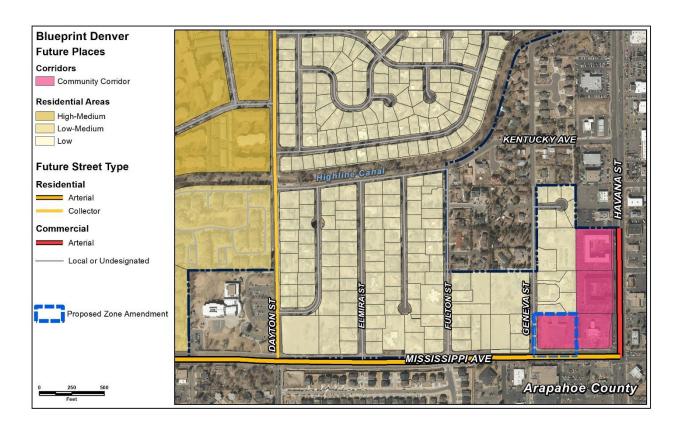




#### Suburban Context

- Represents the most varied development in Denver's neighborhoods
- Commercial
   development is focused
   along main corridors and
   centers bordering
   residential areas

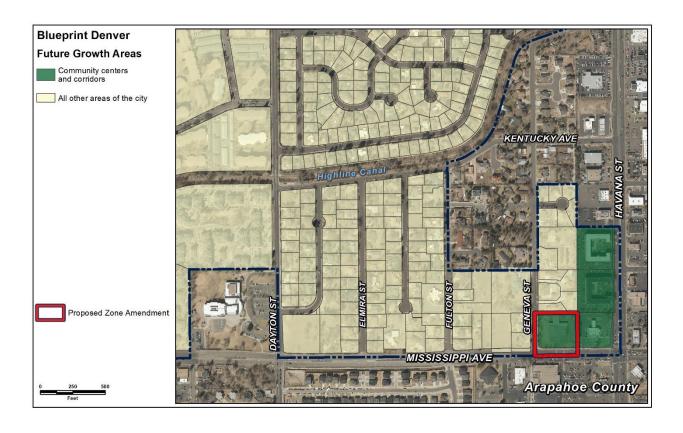




- Future Place: Community Corridor
  - Typically provide some mix of office, commercial and residential
  - Heights are generally up to 5 stories
- Street Type: Residential Arterial
  - Arterial Streets: designed for the highest amount of through movement and the lowest degree of property access
  - On Residential Arterials, "small retail nodes and other similar uses" are appropriate

Evaluation is based on the proposed zone district is consistent with the Future Street Classification, not to assess the traffic impacts of a specific development proposal.





- Growth Areas
   Strategy: Community
   centers and
   corridors
  - 20% of job growth
  - 25% of new households

Focusing growth in centers and corridors helps to provide a variety of housing, jobs and entertainment options within a comfortable distance to all Denverites and is a key element of building complete neighborhoods throughout Denver" (p. 49).



#### Land Use & Built Form: General section, Policy 3

- Strategy A: Rezone properties from the Former Chapter 59 zoning code so that the entire city is covered by the DZC, including continuing to incentivize owners to come out of the old code.
- Strategy B: Limit the use of site-specific, customized zoning tools—such as ...waivers/conditions...



- 1. Consistency with Adopted Plans
  - Comprehensive Plan 2040
  - Blueprint Denver: A Land Use and Transportation Plan (2019)
  - Small Area Plans
  - Others, as applicable: e.g., General Development Plan
- 2. Uniformity of District Regulations
- 3. Further Public Health, Safety and Welfare
- 4. Justifying Circumstances
- 5. Consistency with Neighborhood Context, Zone District Purpose and Intent



- 1. Consistency with Adopted Plans
- 2. Uniformity of District Regulations
- 3. Further Public Health, Safety and Welfare
- 4. Justifying Circumstances
  - 12.4.10.8.A.4.c. That the City adopted the Denver Zoning Code and the property retained Former Chapter 59 zoning
- 5. Consistency with Neighborhood Context, Zone District Purpose and Intent



- 1. Consistency with Adopted Plans
- 2. Uniformity of District Regulations
- 3. Further Public Health, Safety and Welfare
- 4. Justifying Circumstances
- 5. Consistency with Neighborhood Context, Zone District Purpose and Intent



## **CPD** Recommendation

<u>CPD recommends approval based on finding all review criteria have been met</u>

- 1. Consistency with Adopted Plans
- 2. Uniformity of District Regulations
- 3. Further Public Health, Safety and Welfare
- 4. Justifying Circumstances
- 5. Consistency with Neighborhood Context, Zone District Purpose and Intent

