# 990 King Street

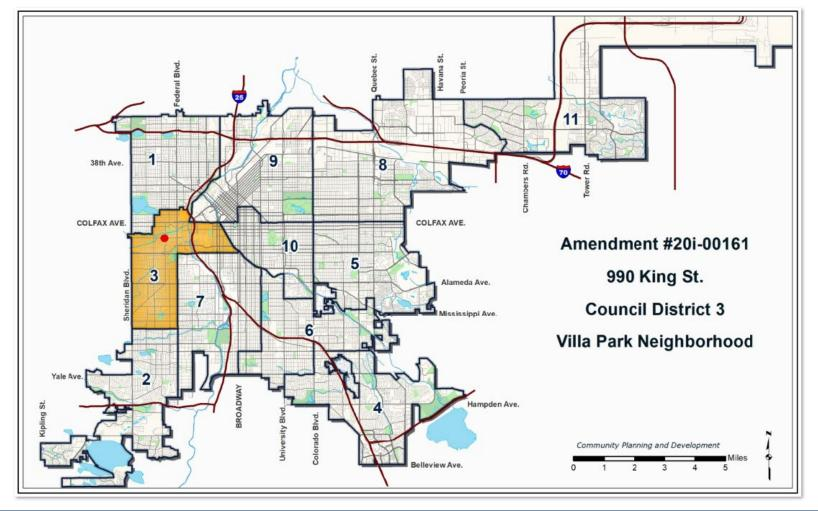
20201-00161

Request: E-SU-D to E-TU-C

Date: 6/21/2021

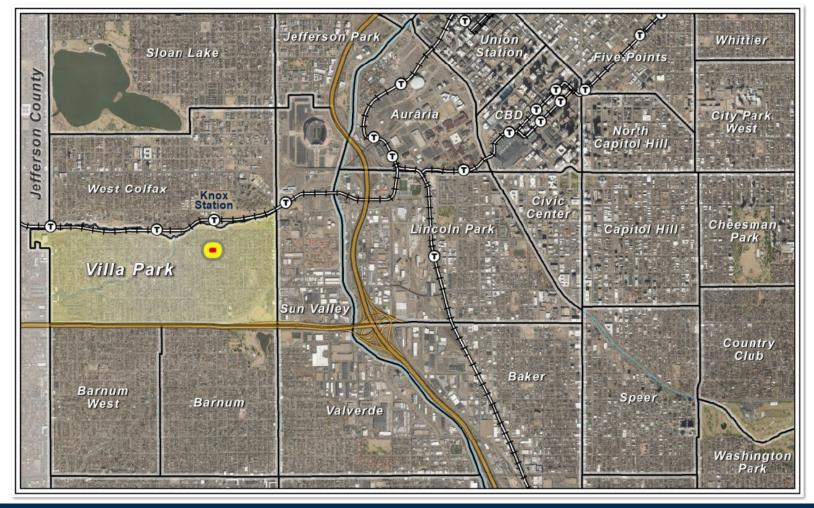


## Council District 3 – Jamie Torres





## West Highland Neighborhood





## Request: E-TU-C



#### Location

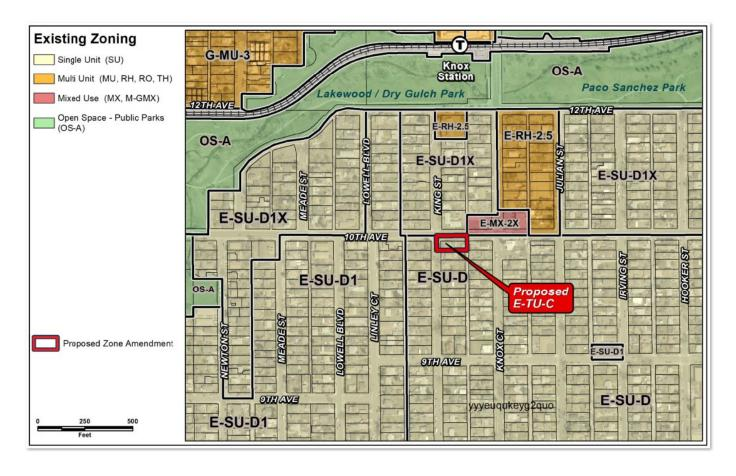
- Approx. 6,250 square feet or 0.14 acres
- Vacant

#### Proposal

- Rezoning from S-SU-D to E-TU-C
  - Allows Urban House and Detached Accessory Dwelling Unit, Duplex and Tandem House building forms
  - Max. building height 30-35'
  - Min. lot size of 5,500ft²



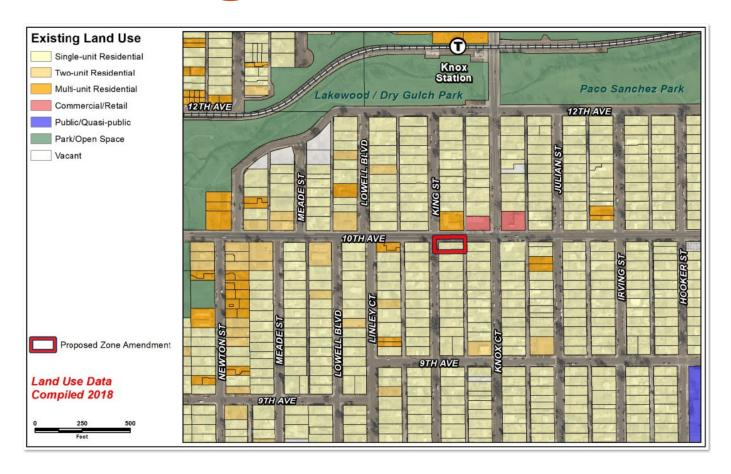
# **Existing Zoning**



- Current Zoning: E-SU-D
- Surrounding Zoning:
- E-SU-D
- E-MX-2x
- E-RH-2.5
- E-SU-D1
- E-SU-D1x



## **Existing Land Use**



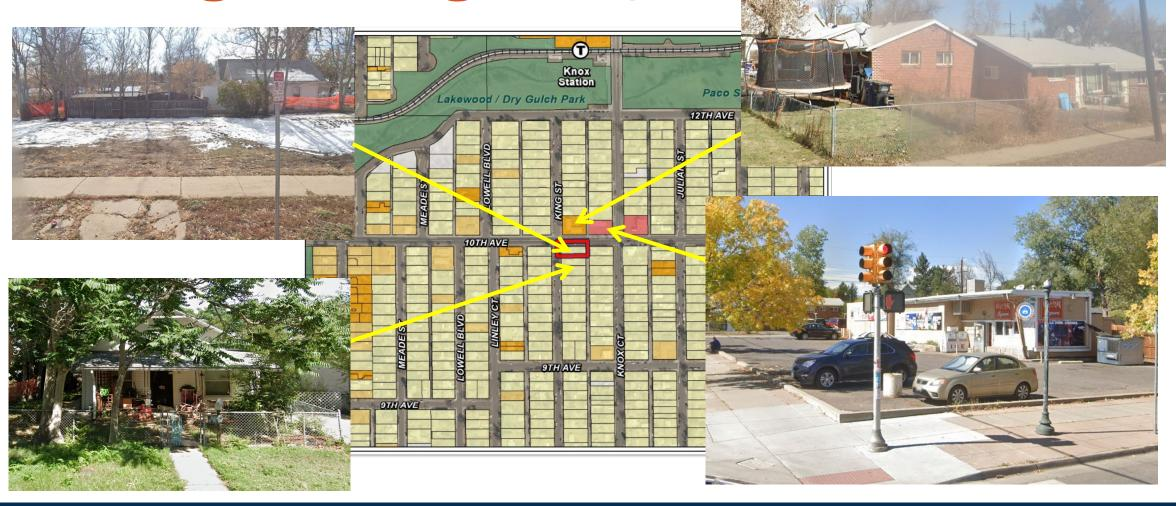
Land Use: Single-Unit Residential (vacant)

### Surrounding Land Uses:

- Single-Unit Residential
- Multi-Unit Residential
- Commercial/Retail
- Two-Unit Residential



## Existing Building Form/Scale





### **Process**

- Informational Notice: 1/14/2021
- Planning Board Notice: 3/23/2021
- Planning Board Public Hearing: 4/7/2021
- LUTI Committee: 4/13/2021
- City Council Public Hearing: 6/21/2021
- Public Comment
  - One letter in opposition



- 1. Consistency with Adopted Plans
- 2. Uniformity of District Regulations
- 3. Further Public Health, Safety and Welfare
- 4. Justifying Circumstances
- 5. Consistency with Neighborhood Context, Zone District Purpose and Intent

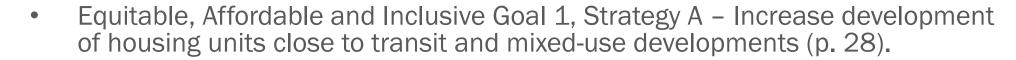


- 1. Consistency with Adopted Plans
  - Comprehensive Plan 2040
  - Blueprint Denver: A Land Use and Transportation Plan (2019)
  - Villa Park Neighborhood Plan (1991)
- 2. Uniformity of District Regulations
- 3. Further Public Health, Safety and Welfare
- 4. Justifying Circumstances
- 5. Consistency with Neighborhood Context, Zone District Purpose and Intent



### Consistency with Adopted Plans: Comprehensive Plan







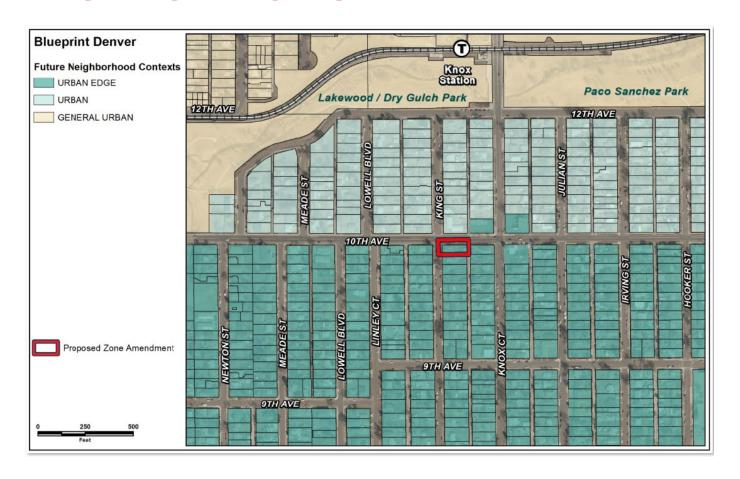
• Equitable, Affordable and Inclusive Goal 2, Strategy B – Create a greater mix of housing options in every neighborhood for all individuals and families (p. 28).



- Strong and Authentic Neighborhoods Goal 1, Strategy B Ensure neighborhoods offer a mix of housing types and services for a diverse population (p. 34).
- Environmentally Resilient Goal 8, Strategy A Promote infill development where infrastructure and services are already in place (p. 54).
- Environmentally Resilient Goal 8, Strategy C Focus growth by transit stations and along high- and medium-capacity transit corridors (p. 54).



# Consistency with Adopted Plans: Blueprint Denver 2019

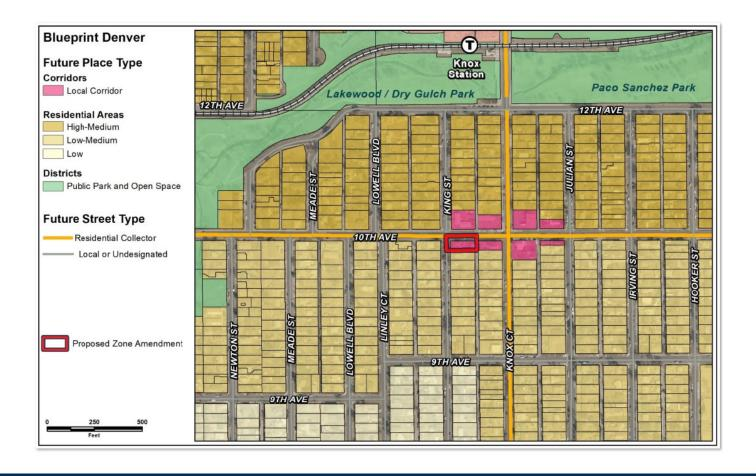


# Urban (U-) Neighborhood Context

- Many single- and two-unit residential areas
- Block patterns are generally regular with a mix of alley access.
- High degree of walkability, bikeability, and good access to transit with less reliance on cars



# Consistency with Adopted Plans: Blueprint Denver 2019



#### Local Corridor

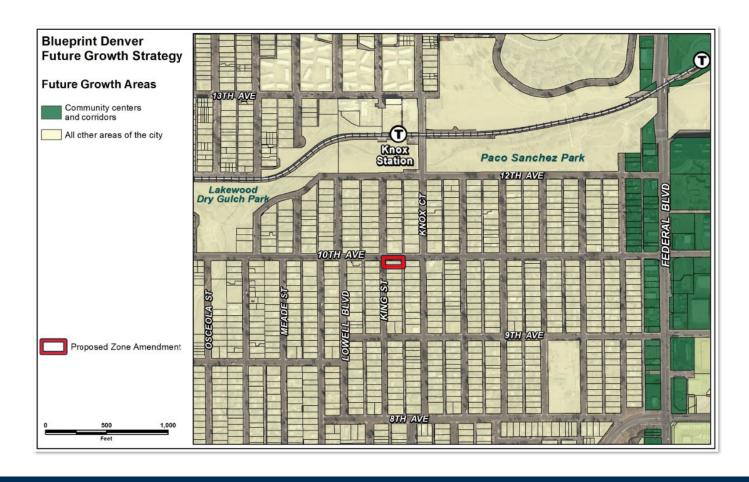
- Provides options for dining, entertainment and shopping but includes some residential and employment uses
- Accessory dwelling units are appropriate

#### Future Street Type

- N. King Street: Undesignated Local
- W. 10<sup>th</sup> Avenue: Residential Collector



# Consistency with Adopted Plans: Blueprint Denver



- Growth Areas Strategy:
   All other areas of the city
  - 10% jobs by 2040
  - 20% housing by 2040



# Consistency with Adopted Plans: Villa Park Neighborhood Plan



- Protection of neighborhood character
- Goal H-1: Enhance the appearance and quality of neighborhood housing
- Goal LZ-2: Discourage development that is incompatible with the scale and quality of the neighborhood.
- E-TU-C provides additional residential building forms to the Villa Park neighborhood which helps maintain the residential character

- 1. Consistency with Adopted Plans
- 2. Uniformity of District Regulations
- Proposed rezoning will result in uniform application of zone district building form, use and design regulations
- 3. Further Public Health, Safety and Welfare
- Implements adopted plans
- Provides additional housing units that are compatibly integrated into the surrounding neighborhood
- 4. Justifying Circumstances
- 5. Consistency with Neighborhood Context, Zone District Purpose and Intent



- 1. Consistency with Adopted Plans
- 2. Uniformity of District Regulations
- 3. Further Public Health, Safety and Welfare
- 4. Justifying Circumstances
  - Changed or Changing Conditions:
    - Knox Station (Light Rail)
    - Blueprint Denver (2019)
- 5. Consistency with Neighborhood Context, Zone District Purpose and Intent



# Review Criteria Denver Zoning Code Review Criteria

- 1. Consistency with Adopted Plans
- 2. Uniformity of District Regulations
- 3. Further Public Health, Safety and Welfare
- 4. Justifying Circumstances
- 5. Consistency with Neighborhood Context, Zone District Purpose and Intent



## **CPD** Recommendation

<u>CPD recommends approval of Application 20i00161 based on finding that all review criteria have been met.</u>

- 1. Consistency with Adopted Plans
- 2. Uniformity of District Regulations
- 3. Further Public Health, Safety and Welfare
- 4. Justifying Circumstances
- 5. Consistency with Neighborhood Context, Zone District Purpose and Intent

