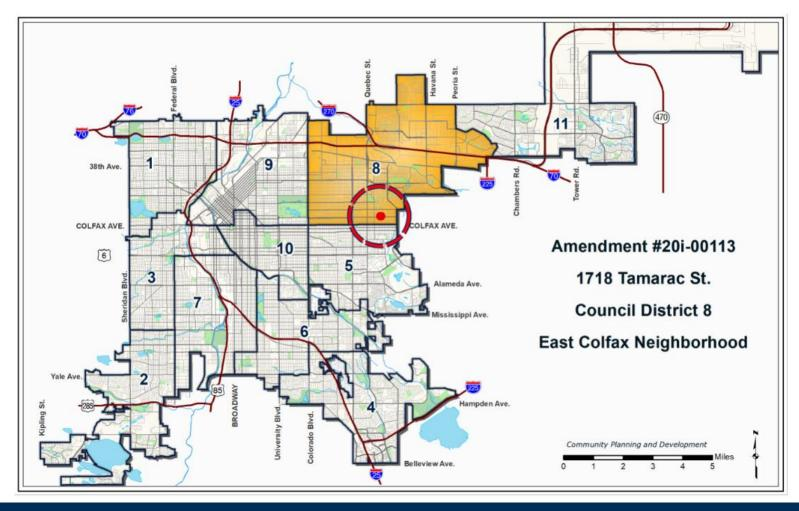
1718 N Tamarac Street

Application Request: E-SU-Dx to E-SU-D1x



Council District 8 (Christopher Herndon)





Request: E-SU-D1x



Location

- Approx. 6,670 square feet or 0.15 acres
- Single-unit residential

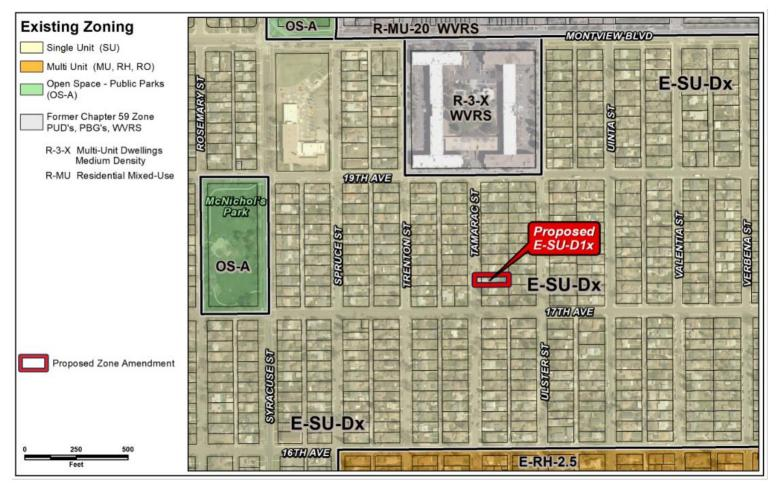
Proposal

Rezoning from E-SU-Dx to E-SU-D1x

- Allows the suburban house, urban house and detached accessory dwelling unit building forms
- Max. building height 30-35 feet, 24 feet for ADU
- Min. lot size of 6,000 ft²



Existing Zoning



- Current Zoning: E-SU-Dx
- Surrounding Zoning: E-SU-Dx

Existing Land Use

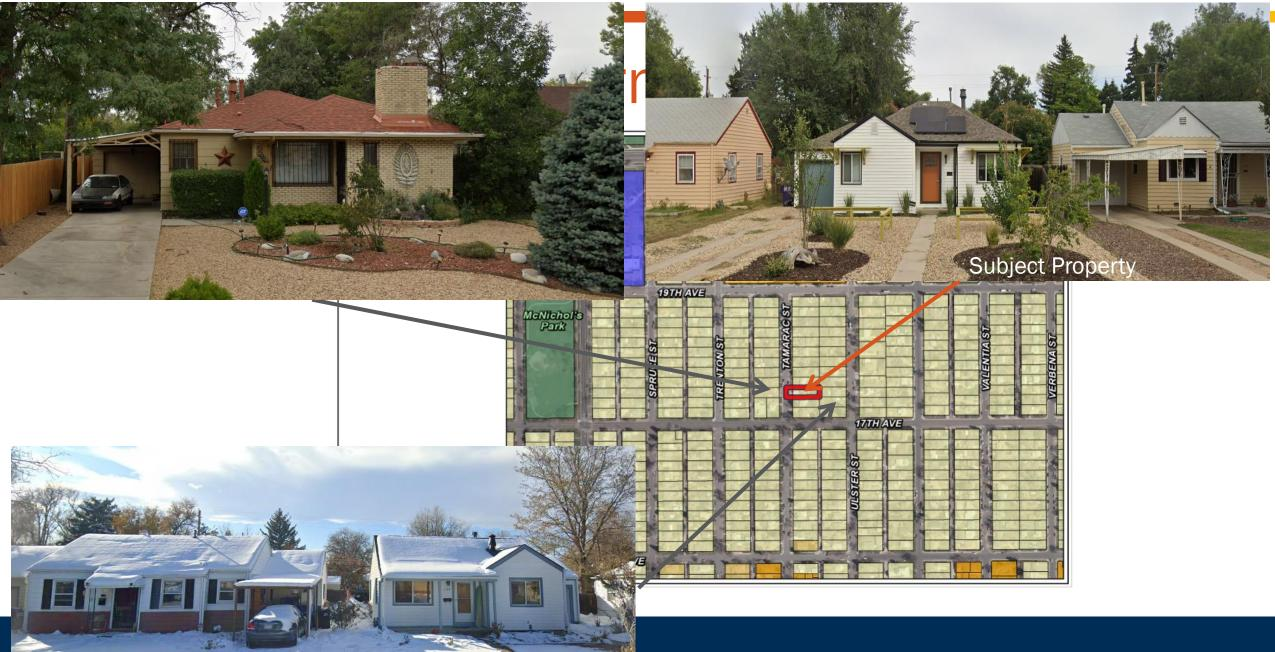


Land Use: Single-Unit Residential

Surrounding Land Uses:

Single-Unit Residential





Process

- Informational Notice: 11/03/2020
- Planning Board Public Hearing: 4/21/2021
 - Approved Unanimously
- LUTI Committee: 4/27/21
- City Council Public Hearing (tentative): 6/21/21

- Public Comment
 - As of present, no comments have been received.



Review Criteria

Denver Zoning Code Review Criteria

- 1. Consistency with Adopted Plans
- 2. Uniformity of District Regulations
- 3. Further Public Health, Safety and Welfare
- 4. Justifying Circumstances
- 5. Consistency with Neighborhood Context, Zone District Purpose and Intent




Review Criteria

Denver Zoning Code Review Criteria

- 1. Consistency with Adopted Plans
 - Comprehensive Plan 2040
 - Blueprint Denver: A Land Use and Transportation Plan (2019)
 - East Area Plan (2020)
- 2. Uniformity of District Regulations
- 3. Further Public Health, Safety and Welfare
- 4. Justifying Circumstances
- 5. Consistency with Neighborhood Context, Zone District Purpose and Intent



Consistency with Adopted Plans: Blueprint Denver 2019



Urban Edge

- Predominately residential
- Homes are typically lowscale single- and two-unit residential with some small scale multi-unit residential.
- Offers good walkability with short, predictable blocks.



Consistency with Adopted Plans: Blueprint Denver 2019



Low Residential

- Predominantly single- and two-unit uses
- Accessory dwelling units are appropriate

Future Street Type

Verbena Street: Local Street



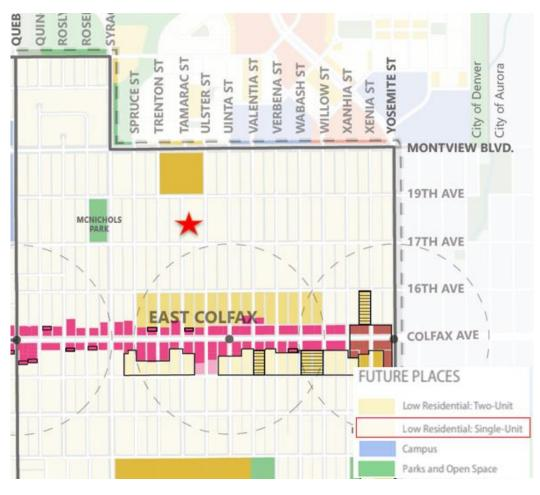
Consistency with Adopted Plans: Blueprint Denver

Land Use and Built Form- Housing Policy 4: Diversity housing choice through the expansion of accessory dwelling units throughout all residential areas.

Strategy E: A citywide approach to enable ADUs is preferred. Until a holistic approach is in place, individual rezoning to enable ADUs in all residential areas, especially where proximate to transit, are appropriate. Unless there is a neighborhood plan supporting ADUs, rezonings should be small in area in order to minimize impact to the surrounding residential area.



Consistency with Adopted Plans: East Area Plan



Low Residential: Single Unit

- Predominantly single-unit uses
- Accessory dwelling units are appropriate



Consistency with Adopted Plans: East Area Plan

Policy L6: Ensure East Area neighborhoods are inclusive places by thoughtfully integrating compatibly-designed missing middle housing and accessory dwelling units (ADUs) in appropriate locations.

Strategy L6.D: Implement adopted citywide policies in Blueprint Denver to diversify housing choice through expansion of ADUs throughout all residential areas while also addressing context-sensitive ADU design and removing barriers to ADU construction.

East Colfax Neighborhood Section, Strategy EC-L1.B: Integrate accessory dwelling units and missing middle housing in appropriate locations



Review Criteria

Denver Zoning Code Review Criteria

- 1. Consistency with Adopted Plans
- 2. Uniformity of District Regulations
- 3. Further Public Health, Safety and Welfare
- 4. Justifying Circumstances
- 5. Consistency with Neighborhood Context, Zone District Purpose and Intent



CPD Recommendation

- <u>CPD recommends approval, based on finding all</u> <u>review criteria have been met</u>
- 1. Consistency with Adopted Plans
- 2. Uniformity of District Regulations
- 3. Further Public Health, Safety and Welfare
- 4. Justifying Circumstances
- 5. Consistency with Neighborhood Context, Zone District Purpose and Intent

