AR	TICLE 8. DO	OWNTOWN (D-) NEIGHBORHOOD CONTEXT	
	Division 8.1	Neighborhood Context Description	8.1-1
	Division 8.2	Districts (D-C, D-TD, D-LD, D-CV, D-GT, D-AS-, D-CPV-)	8.2-1
	Division 8.3	Downtown Core and Downtown Theater Districts (D-C, D-TD)	8.3-1
	Division 8.4	Lower Downtown District (D-LD)	8.4-1
	Division 8.5	Downtown Civic District (D-CV)	8.5-1
	Division 8.6	Downtown Golden Triangle District (D-GT)	8.6-1
	Division 8.7	Downtown Arapahoe Square (D-AS) District	8.7-1
	Division 8.8 Division 8.9	Downtown Arapahoe Square 12+ and Downtown Arapahoe Square 20+ District Downtown Central Platte Valley – Auraria Transition, River, and Center Districts	
		(D-CPV-T, D-CPV-R, D-CPV-C)	
	Division 8.10	Design Standards	
	Division 8.11	Uses and Minimum/Maximum Parking Requirements	
AR	TICLE 9. SP	ECIAL CONTEXTS AND DISTRICTS	
	Division 9.1	Industrial Context (I-MX, I-A, I-B)	9.1-1
	Division 9.2	Campus Context (CMP)	9.2-1
	Division 9.3	Open Space Context (OS-A, OS-B, OS-C)	9.3-1
	Division 9.4	Overlay Zone Districts	9.4-1
	Division 9.5	Denver International Airport Zone Districts and O-1 Zone District	9.5-1
	Division 9.6	Planned Unit Development District (PUD)	9.6-1
	Division 9.7	Master Planned Context (M-RH, M-RX, M-CC, M-MX, M-IMX, M-GMX)	9.7-1
AR	TICLE 10. G	ENERAL DESIGN STANDARDS	
	Division 10.1	Reference to Other Applicable Design Standards	10.1-1
	Division 10.2	General Site Design and Facility Standards	10.2-1
	Division 10.3	Multiple Buildings on a Single Zone Lot	10.3-1
	Division 10.4	Parking and Loading	
	Division 10.5	Landscaping, Fences, Walls and Screening	
	Division 10.6	Site Grading Standards	
	Division 10.7	Outdoor Lighting	10.7-1
	Division 10.8	Open Space Standards	
	Division 10.9	Parking, Keeping and Storage of Vehicles	
	Division 10.10	Signs	10.10-1
	Division 10.11	Limitations on External Effects of Uses	10.11-1
AR		SE LIMITATIONS AND DEFINITIONS	
	Division 11.1	General Provisions	
	Division 11.2	Residential Primary Use Limitations	
	Division 11.3	Civic, Public and Institutional Primary Use Limitations	
	Division 11.4	Commercial Sales, Service and Repair Primary Use Limitations	11.4-1
	Division 11.5	Industrial, Manufacturing And Wholesale Primary Use Limitations	11.5-1
	Division 11.6	Agricultural Primary Use Limitations	11.6-1
	Division 11.7	Accessory Use Limitations	
	Division 11.8	Uses Accessory to Primary Residential Uses - Limitations	
	Division 11.9	$\label{thm:condition} \mbox{Home Occupations Accessory to Primary Residential Uses - All Zone Districts} \ . \ .$	11.9-1
	Division 11.10	Uses Accessory to Primary Nonresidential Uses - Limitations	11.10-1
		Temporary Use Limitations	
	Division 11.12	Use Definitions	11.12-1

## **Contents**

## ARTICLE 8. DOWNTOWN (D-) NEIGHBORHOOD CONTEXT

DIVISION 8.1	NEIGHBORHOOD CONTEXT DESCRIPTION	
Section 8.1.1	General Character	
Section 8.1.2	Street, Block, and Access Patterns	
Section 8.1.3	Building Entrances	
Section 8.1.4	Building Placement and Location:	
Section 8.1.5	Building Height	
Section 8.1.6	Mobility	
DIVISION 8.2	DISTRICTS (D-C, D-TD, D-LD, D-CV, D-GT, D-AS-, D-CPV-)	
Section 8.2.1	Districts Established	
Section 8.2.2	Downtown Districts	.8.2-1
DIVISION 8.3	DOWNTOWN CORE AND DOWNTOWN THEATER DISTRICTS	
	(D-C, D-TD)	
Section 8.3.1	Downtown Core and Downtown Theater Districts	
DIVISION 8.4	LOWER DOWNTOWN DISTRICT (D-LD)	
Section 8.4.1	Lower Downtown District	.8.4-1
<b>DIVISION 8.5</b>	DOWNTOWN CIVIC DISTRICT (D-CV)	8.5-1
Section 8.5.1	Allowed Building Forms	.8.5-1
DIVISION 8.6	DOWNTOWN GOLDEN TRIANGLE DISTRICT (D-GT)	8.6-1
Section 8.6.1	General Intent	
Section 8.6.2	Building Form Intent for Downtown Golden Triangle District	
Section 8.6.3	Primary Building Form Standards for Downtown Golden Triangle District	.8.6-4
Section 8.6.4	Detached Accessory Building Form Standards for	
	Downtown Golden Triangle District	
Section 8.6.5	Supplemental Design Standards for Downtown Golden Triangle District 8	
Section 8.6.6	Design Standard Alternatives for Downtown Golden Triangle District	
<b>DIVISION 8.7</b>	DOWNTOWN ARAPAHOE SQUARE (D-AS) DISTRICT	
Section 8.7.1	Arapahoe Square District (D-AS)	.8.7-1
DIVISION 8.8	DOWNTOWN ARAPAHOE SQUARE 12+ AND DOWNTOWN ARAPAHO	
	SQUARE 20+ DISTRICTS	
Section 8.8.1	General Intent	
Section 8.8.2	Building Form Intent For Downtown Arapahoe Square 12+ and Downtown Arapa	
	Square 20+ Districts	.8.8-2
Section 8.8.3	Primary Building Form Standards For Downtown Arapahoe Square 12+ and	
	Downtown Arapahoe Square 20+ Districts	
Section 8.8.4	Detached Accessory Building Form Standards for Downtown Arapahoe Square 1	
C#: 00=	and Downtown Arapahoe Square 20+ Districts	
Section 8.8.5	Supplemental Design Standards for Downtown Arapahoe Square 12+ and Downtown Arapahoe Square 20. Districts	
Coation C.O.C	Arapahoe Square 20+ Districts	
Section 8.8.6	Arapahoe Square 20+ Districts	
	Alapanoe square $20^+$ districts	J.0-13

DIVISION 8.9	DOWNTOWN CENTRAL PLATTE VALLEY – AURARIA TRANSITION, RIVER,
	AND CENTER DISTRICTS (D-CPV-T, D-CPV-R, D-CPV-C)8.9-1
Section 8.9.1	General Intent
Section 8.9.2	Building Form Intent for Downtown Central Platte Valley – Auraria Transition, River,
	and Center Districts8.9-1
Section 8.9.3	Primary Building Form Standards for Downtown Central Platte Valley – Auraria
	Transition, River, and Center Districts
Section 8.9.4	Detached Accessory Building Form Standards for Downtown Central Platte Valley –
	Auraria Transition, River, and Center Districts8.9-12
Section 8.9.5	Supplemental Design Standards for Downtown Central Platte Valley – Auraria
	Transition, River, and Center Districts
Section 8.9.6	Design Standard Alternatives for Downtown Central Platte Valley – Auraria Transition,
	River, and Center Districts
DIVISION 8.10	<b>DESIGN STANDARDS 8.10-1</b>
Section 8.10.1	Design Standard Exceptions8.10-1
Section 8.10.2	Reference to Other Applicable Design Standards
Section 8.10.3	Surface Parking Lot Landscaping
DIVISION 8.11	USES AND MINIMUM/MAXIMUM PARKING REQUIREMENTS 8.11-1
Section 8.11.1	Applicability8.11-1
Section 8.11.2	Organization of Use & Minimum Parking Table
Section 8.11.3	Explanation of Use & Minimum Parking Table Abbreviations8.11-2
Section 8.11.4	District Specific Standards (Use & Minimum Parking Table)
Section 8.11.5	Maximum Vehicle Parking Requirements for Downtown Central Platte Valley – Auraria
	Transition, River And Center Districts

# DIVISION 8.2 DISTRICTS (D-C, D-TD, D-LD, D-CV, D-GT, D-AS-, D-CPV-)

#### SECTION 8.2.1 DISTRICTS ESTABLISHED

To carry out the provisions of this Article, the following zone districts have been established in the Downtown Context and are applied to property as set forth on the Official Map.

#### **Downtown Neighborhood Context**

D-C	Downtown Core District
D-TD	Downtown Theater District
D-LD	Lower Downtown (LoDo) District
D-CV	Downtown Civic District
D-GT	Downtown Golden Triangle District
D-AS	Downtown Arapahoe Square District
D-AS-12+	Downtown Arapahoe Square 12+ District
D-AS-20+	Downtown Arapahoe Square 20+ District
D-CPV-T	Downtown Central Platte Valley - Auraria Transition District
D-CPV-R	Downtown Central Platte Valley - Auraria River District
D-CPV-C	Downtown Central Platte Valley - Auraria Center District

#### **SECTION 8.2.2 DOWNTOWN DISTRICTS**

#### 8.2.2.1 General Purpose

The purpose of the Downtown Neighborhood Context Districts is to provide building use, building form, and design standards for this central Denver area. Each of the Downtown Districts is specific to and uniquely applies to a single area within the Downtown Context.

#### 8.2.2.2 Specific Intent

#### A. Downtown Core District (D-C)

The Downtown Core District is and must remain Denver's most prominent public environment; an urban center that is at once comfortable, exciting, and without question the business, entertainment and urban lifestyle center of the region.

#### B. Downtown Theater District (D-TD)

The Downtown Theater District is specific to an area of the Central Business District associated with the Denver Performing Arts Center, and which specifically enables over-scale, lively, and dynamic billboards and signage to promote Denver's preeminent entertainment district.

#### C. Lower Downtown (LoDo) District (D-LD)

The Lower Downtown District is specific to the Lower Downtown Historic District.

#### D. Downtown Civic District (D-CV)

The Downtown Civic District includes primarily public buildings surrounding and in the vicinity of the Civic Center park, and is intended to promote and continue the signature civic architecture and urban design of buildings and public spaces within the district.

#### E. Downtown Golden Triangle District (D-GT)

The Golden Triangle (D-GT) is a neighborhood that encourages a wide range of uses including housing, office, civic, and retail, with an emphasis on active uses at the ground floor. It is a cohesive and well-connected neighborhood with active pedestrian-oriented tree-lined streets, mixed-use development, and a strong association with art and culture. Typical building heights range from 3 to approximately 20 stories, with the General building form intended to provide architectural variety and flexibility for all uses, and the Point Tower building form that provides

an opportunity for building heights of more than 20 stories in a slender tower. Historic buildings as well as a diversity of contemporary structures of different scales and detail contribute to the district's eclectic character and emphasize human scaled massing at the street level.

#### F. Downtown Arapahoe Square District (D-AS)

The D-AS zone district is specific to a small area of the Curtis Park neighborhood that is adjacent to the Arapahoe Square neighborhood and was previously zoned B-8-A under Former Chapter 59. D-AS is intended to support a mix of uses that provide a pedestrian friendly transition from the surrounding lower scale neighborhoods to the high-rise scale of downtown.

#### G. Downtown Arapahoe Square 12+ District (D-AS-12+)

D-AS-12+ applies to mixed-use areas within the Arapahoe Square neighborhood that provide a cohesive, connected and pedestrian-friendly transition between the Downtown Core, D-AS-20+ district and adjacent lower-scale neighborhoods. The district is intended to facilitate development of Arapahoe Square into a cutting edge, densely populated, area that provides a range of housing types and a center for innovative businesses. Typical building heights range from 8 to about 12 stories, with the Point Tower building form providing an opportunity for building heights of about 20 stories in a slender tower.

#### H. Downtown Arapahoe Square 20+ District (D-AS-20+)

D-AS-20+ applies to mixed-use areas within the Arapahoe Square neighborhood that are adjacent to the Downtown Core and provides a cohesive, connected and pedestrian friendly transition to the Downtown Core and D-AS-12+ district. The district is intended to facilitate the development of Arapahoe Square into a cutting edge, densely populated, area that provides a range of housing types and a center for innovative businesses. Typical building heights range from 12 to about 20 stories, with the Point Tower building form providing an opportunity for building heights of about 30 stories in a slender tower.

#### I. Downtown Central Platte Valley – Auraria Transition District (D-CPV-T)

The Transition district is located within approximately 1 block of established neighborhoods and buildings adjacent to and within Central Platte Valley – Auraria and supports a wide range of downtown neighborhood uses. This district applies to areas near Water Street and Interstate 25; along Auraria Parkway between Speer Boulevard and approximately 9th Street; and along Speer Boulevard between Auraria Parkway and approximately Chopper Circle/Wewatta Street. The overall intensity of this district is lower than the D-CPV-C district to create an appropriate relationship to surrounding neighborhoods, buildings, and campus environments.

A diversity of building scales and intensities will define the area with an emphasis on human-scaled massing at the street level and preserving access to sun, sky, and views as buildings increase in height. The General building form will provide flexibility for multiple building types and uses.

#### J. Downtown Central Platte Valley – Auraria River District (D-CPV-R)

The River district is located within approximately 1 to 1.5 blocks along both sides of the South Platte River. This district encourages a wide range of uses, particularly ground-floor active uses that engage the river edge, such as retail, eating and drinking establishments, and residential units. There is an emphasis on visual and physical permeability between taller, more slender buildings along the river. The overall intensity of this district is lower than the D-CPV-C district to create an appropriate relationship to the South Platte River.

The Point Tower form is prioritized as the primary building form, with an emphasis on human-scaled massing at the street level and preserving access to sun, sky, and views as buildings increase in height. The General building form is limited in height and is intended to provide architectural variety and flexibility for smaller uses and constrained sites. The Point Tower building form provides an opportunity for buildings to be created without height restriction in a slender format.



frontage, except along the Southwest side of the 16th Street Mall where the build-to zone shall be increased to 20 feet.

2. In the areas northeast and southwest of the area noted above in Subsection B.1, buildings shall be built to within 10 feet of the property line adjoining the street for no less than 50% of each separately owned zone lot frontage.

#### C. Exposure to the Sky

In order to allow reasonable levels of natural light to reach the street, while also promoting strong definition of the street space, all new structures located on zone lots containing more than 15,000 square feet shall provide at least 15 percent sky exposure as measured from each abutting public street on which the zone lot has greater than one hundred fifty (150) linear feet of frontage. All sky exposure measurements shall be calculated using a Waldram diagram.

#### D. Ground Floors of Parking Structures

Each primary use or accessory use parking structure constructed after October 10, 1994, or renovated after October 10, 1994, shall either (1) have all ground floor frontages within 30 feet of a public street or a pedestrian and transit mall occupied by Downtown Ground Floor Active Uses, or (2) have driving aisles, ceiling heights, utility layouts, and structural openings designed to be consistent with future occupancy of the ground floor street frontage by Downtown Ground Floor Active Uses, unless such requirements are inconsistent with the structural layout of existing structures being converted to parking uses.

#### E. Design Review

#### 1. Applicability

All new structures and all structures that are being renovated, and the renovation includes alterations to the lower 80 feet of the facade of the structure shall be subject to either:

- a. Design standards and a design standards review process established by rules and regulations; or
- b. Design guidelines and a design guidelines negotiation process established by rules and regulations.
- c. Design standards and design guidelines shall address those topics listed in Section 8.3.1.6.E.4 below. For each element of building or project design listed in Section 8.3.1.6.E.4, the applicant shall have the option of submitting proposed designs for a determination of consistency under the design standards review process or for approval under the design guidelines negotiation process. The applicant shall also have the option of submitting different design elements for determinations of consistency or for approval at different times. The design standards review process and the design guidelines negotiation procedures shall be conducted by the planning office staff. The Zoning Administrator shall not issue permits for use and construction until all applicable requirements have been met.

#### 2. Exclusions

The design standards review process and the design guidelines negotiation process set forth in this Section shall not apply to:

- a. Any Historic Structure, or
- b. Any facade of an existing structure that is not being altered.

#### 3. Intent

The design standards and design guidelines are intended (i) to promote visibility of commercial activities at ground level; (ii) to provide human scale through change, contrast, and intricacy in facade form, color and/or material where lower levels of structures face

- 3. One off-street parking space shall be provided for each 750 square feet of gross floor area for any nonresidential addition to a contributing or noncontributing building, or a new nonresidential building;
- 4. For zone lots with a mix of residential and any other primary use, off-street parking spaces shall be provided based on the requirements in Subsections B.1 through B.3 above in proportion to the uses in the building; provided that, upon proof that the development is eligible for an exception to payment of a linkage fee under DRMC Section 27-154(a)-(d), or the development complies with the provisions of DRMC Section 27-155, a 20 percent reduction in the total number of required parking spaces shall be granted for all primary uses contained in a building on the zone lot that provides housing that can only be rented or purchased by households of a certain area median income level. This shall be calculated by first calculating the number of parking spaces otherwise required, multiplying that figure by eight tenths (.8) and rounding up to the nearest whole number;
- 5. "Additional parking" is parking above the required minimums as set forth in Sections 8.4.1.4.B.1 through 8.4.1.4.B.4 above. All structures may provide up to an additional one-half parking space per residential unit and one space per 1,500 square feet of gross floor area of nonresidential uses;
- 6. "Excess parking" is any parking in excess of the required minimums and allowed additional parking. Excess parking may be granted only upon application to the Lower Downtown Design Review Commission in accordance with the provisions of D.R.M.C., Article III (Lower Downtown Historic District) of Chapter 30 (Landmark Preservation);
- 7. Off-street parking requirements may be met off the zone lot according to Section 10.4.4.5, Location of Required Vehicle Parking, of this Code after consultation with the Lower Downtown Design Review Commission, and provided said parking is provided within the D-LD zone district or within 1,000 feet of the subject zone lot; and
- 8. All required off-street parking spaces shall be designed in accordance with Division 10.4, Parking and Loading, of this Code.

#### C. Accessible Parking

Whenever off-street parking spaces are provided, a minimum number of accessible parking spaces shall be provided according to the requirements of the Denver Building Code and the federal Americans with Disabilities Act.



### **DIVISION 8.6 DOWNTOWN GOLDEN TRIANGLE DISTRICT (D-GT)**

The following Intent Statements are intended to provide further information regarding intent and performance expectations for the district, site and building design standards.

#### **SECTION 8.6.1 GENERAL INTENT**

The Intent of this Division 8.6 Downtown Golden Triangle District is to:

- 8.6.1.1 Implement the recommendations of applicable adopted plans.
- 8.6.1.2 Implement the General Purpose and Specific Intent for the Downtown Golden Triangle zone district provided in Section 8.2.2.
- 8.6.1.3 Enhance and promote a quality urban environment including access to parks and open space, tree lined streets, generous pedestrian zones and public space, interconnected street networks, and convenient access to transit and alternative modes of transportation.
- 8.6.1.4 Prioritize the pedestrian realm as a defining element of neighborhood character.
- 8.6.1.5 Promote walking, biking, transit, and alternative modes of transportation that decrease reliance on vehicle access and parking.
- 8.6.1.6 Promote development of a vibrant sense of place that reflects the neighborhood.
- 8.6.1.7 Encourage design that relates to pedestrians in scale and activity.
- 8.6.1.8 Encourage innovative and unique design solutions that help define a special character.
- 8.6.1.9 Support context-sensitive relationships within the district and to adjacent buildings and neighborhoods through appropriately scaled building design.
- 8.6.1.10 Support an integrated arrangement of residential, employment, retail, service, and open space uses that are conveniently located to and compatible with each other.
- 8.6.1.11 Promote arts and culture as a primary component of neighborhood character.

# SECTION 8.6.2 BUILDING FORM INTENT FOR DOWNTOWN GOLDEN TRIANGLE DISTRICT

#### 8.6.2.1 Height

- A. Encourage building forms that fully realize the urban character and intensity envisioned for the Downtown context.
- B. Allow a variety of building heights appropriate for an urban location.
- C. Enable flexible building shaping to support access to sunlight and sky and create appropriate transitions to surrounding areas.

#### 8.6.2.2 Floor Area Ratio

- A. Encourage design creativity and a variety of building configurations.
- B. Include all contributors to building massing, including parking, in the determination of overall building intensity and scale.
- C. Allow additional development intensity in support of city and community priorities.

#### 8.6.2.3 Siting

#### A. Required Build-To

- 1. Create an urban street edge to enhance the character of the neighborhood and promote pedestrian activity.
- 2. Reinforce the character and quality of public streets with buildings that provide consistent siting, pedestrian orientation and access to the street.

#### B. Setbacks

- 1. Site buildings to be consistent with the intended character and functional requirements of the Downtown context.
- 2. Site buildings to define the street edge/public realm consistent with the context.
- 3. Create appropriate transitions between the public realm and adjacent exterior amenities and building elements.
- 4. Create appropriate transitions between the public realm and private residential uses.

#### C. Open Space

1. Enhance access to publicly-accessible open areas that contribute pedestrian activity, engage with internal active uses, offer landscape and tree canopy, and provide moments of respite in the urban environment.

#### D. Parking and Service Access Locations

- 1. Minimize the visual impacts of parking structures on streets and surrounding properties.
- 2. Minimize conflicts between pedestrians and vehicles.
- 3. Ensure parking and service access is located appropriately to minimize impacts to the pedestrian environment.

#### 8.6.2.4 Design Elements

#### A. Building Configuration

- 1. Define appropriate sizes and separation distances on upper stories of buildings to support access to sunlight and sky.
- 2. Limit excessively long and monotonous building facades.
- 3. Encourage variation in building form, especially in the design of larger buildings.

#### B. Primary Street Upper Story Setback

- 1. Provide appropriate pedestrian scale, height, variety, and massing along the street.
- 2. Maintain a predominantly 2- to 8-story height near the sidewalk edge.

#### C. Incremental Mass Reduction

- 1. Proportionally shape and taper building massing as building height increases.
- 2. Support access to sunlight and sky.



#### D. Transparency

- 1. Maximize transparency at the Street Level to activate the street.
- 2. Utilize doors and windows to establish scale, variation, and patterns on building facades that provide visual interest and reflect uses within the building.
- 3. Use transparent glass to promote engagement between building activities and the sidewalk and limit reflected glare onto neighboring streets and properties.

#### E. Entrances

- 1. Prioritize the pedestrian realm as a defining element of neighborhood character.
- 2. Provide convenient access to buildings and active uses from the street.
- 3. Establish a direct relationship to the street through access, orientation and placement consistent with the context.
- 4. Create visually interesting and human-scaled facades.

#### F. Limitation on Visible Parking Above the Street Level

- 1. Encourage underground and convertible parking designs that more effectively utilize aboveground building area for active uses.
- 2. Create activity and visual interest on building facades above the Street Level.
- 3. Promote structured parking designs that reflect the architectural language of the building and contribute to the overall character and quality of the neighborhood and streetscape.

#### **G. Street Level Active Uses**

- 1. Reinforce the character and quality of a vibrant public realm with active uses that support pedestrian activity and sense of place.
- 2. Encourage nonresidential uses at the street level along key street corridors intended to have the highest concentration of retail commercial activity.

#### 8.6.2.5 Specific Building Form Intent

#### A. General

To allow structures that accommodate a variety of building uses and architectural outcomes. The building form employs scalable zoning standards that enable greater flexibility for smaller lots and apply additional requirements as buildings increase in scale along the street. Enhanced Street Level design and use standards and upper story massing requirements ensure larger buildings contribute more activity to and establish a human scale relationship with the street. The building form allows for a variety of site configurations and all uses are allowed.

#### **B.** Point Tower

To promote tall, slender structures that support access to sunlight and sky by meeting rigorous upper story size limitations. Enhanced Street Level design and use standards and upper story massing requirements ensure taller buildings contribute more activity to and establish a human scale relationship with the street. The building form allows for a variety of site configurations and all uses are allowed.

# SECTION 8.6.3 PRIMARY BUILDING FORM STANDARDS FOR DOWNTOWN GOLDEN TRIANGLE DISTRICT

#### 8.6.3.1 Applicability

All development, except detached accessory structures, in the Downtown Golden Triangle (D-GT) zone district shall comply with this Section's primary building form standards.

#### 8.6.3.2 District Specific Standards Summary

The table below states the building forms allowed in each zone district. The table also summarizes the maximum number of structures allowed per Zone Lot, which is stated in more detail in Section 1.2.3.5 (Number of Uses and Structures Allowed per Zone Lot).

See also Division 1.4, Building Form Standards - General Provisions, for additional standards related to initial assignment of building form standards to new and existing structures and for rules governing combining or changing building forms.

Downtown Golden Triangle Zone District	Buildin	g Forms
	General	Point Tower
Max Number of Primary Structures Per Zone Lot	No Ma	ximum
Downtown Golden Triangle District (D-GT)		

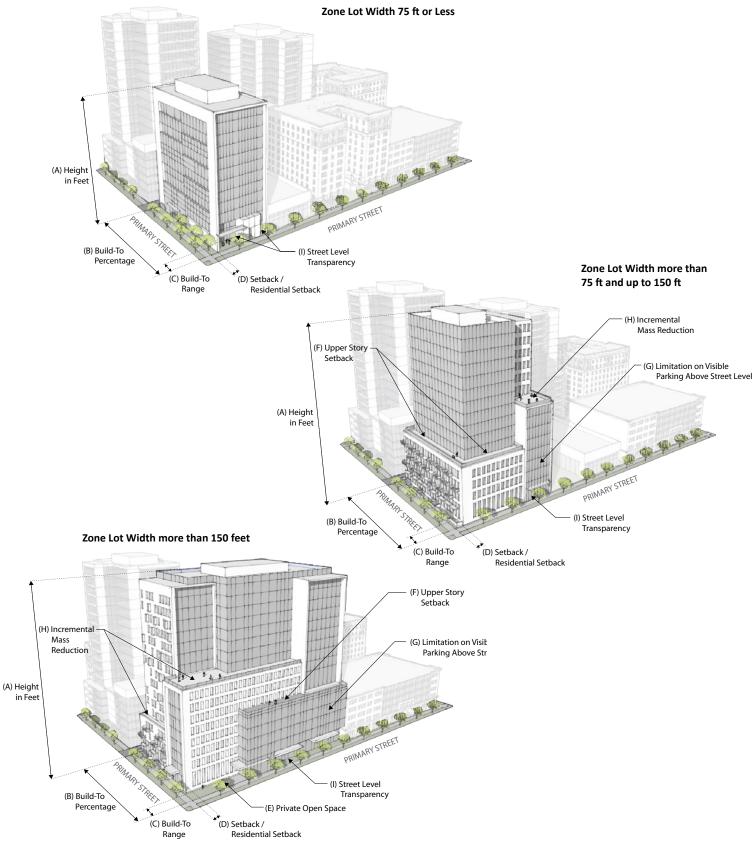
■ = Allowed

8.6-4

this page left intentionally blank

### 8.6.3.3 District Specific Standards

#### A. General



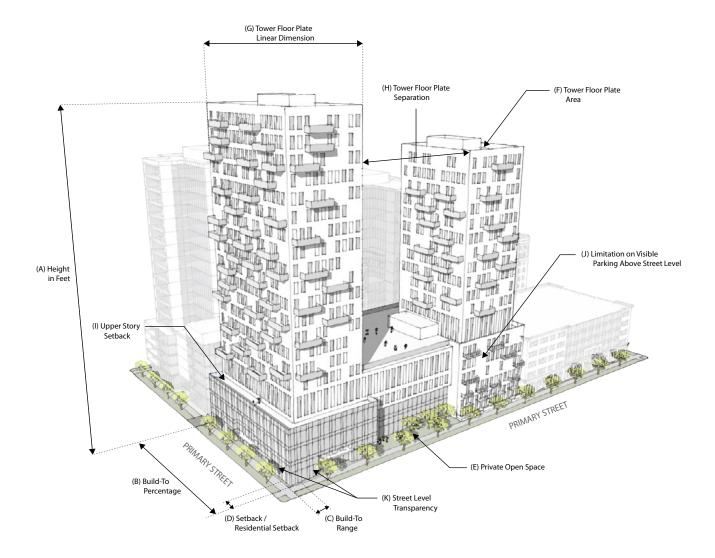
8.6-6

#### **GENERAL**

			D-GT	
	HEIGHT AND FLOOR AREA	Zone Lot width 75' or less	Zone Lot width more than 75' and up to 150'	Zone Lot width more than 150'
	FLOOR AREA RATIO (FAR)	0.0/15.0	0.0 / 1.5.0	0.0 / 1.5 0
	Base / Incentive FAR per Zone Lot, including all accessory structures (max)	8.0 / 15.0 See Section 8.6.5.1	8.0 / 15.0 See Section 8.6.5.1	8.0 / 15.0 See Section 8.6.5.1
۸	FAR per Zone Lot of 8.0 or less / FAR per Zone Lot more than 8.0 (max)	200' / 250'	200' / 250'	200' / 250'
Α	SITING	Zone Lot width	Zone Lot width more	Zone Lot width
	REQUIRED BUILD-TO BY STREET	75' or less	than 75' and up to 150'	more than 150'
В	Primary Street (min build-to % )	70%	70%	70%
C	Primary Street (min/max build-to range) - Speer Blvd, Colfax Ave, 14th Ave.	10' / 20'	10' / 20'	10' / 20'
	<u> </u>	0' / 10'	0' / 10'	0' / 10'
C	Primary Street (min/max build-to range) - All Others		ubject to a Residential Setk	
	SETBACKS			
D	Primary Street (min) - Speer Blvd, Colfax Ave, 14th Ave	10'	10'	10′
D	Primary Street (min) - All Others	0′	0'	0'
	Side Interior and Rear (min)	0′	0'	0'
	RESIDENTIAL SETBACKS			
D	Primary Street (min) - Speer Blvd, Colfax Ave, 14th Ave	10'	10'	10'
D	Primary Street (min) - All Others	7'	7′	7′
	OPEN SPACE			
Е	Private Open Space (min)	na	na	5%
	PARKING			
	Surface Parking between Building and Primary Street		Not Allowed	
	Surface Parking Screening Required		See Section 8.10.3	
	Vehicle Access	Shall be determin	ned as part of Site Develop	ment Plan Review
	DESIGN ELEMENTS	Zone Lot width 75' or less	Zone Lot width more than 75' and up to 150'	Zone Lot width more than 150'
	BUILDING CONFIGURATION			
F	Upper Story Setback - Broadway, Lincoln St, Colfax Ave	No	Upper Story Setback Requ	ired
F	Upper Story Setback above 8 stories or 110' - Speer Blvd (min % of zone lot width/min setback)	100% / 20′	100% / 20′	100% / 20′
F	Upper Story Setback above 5 stories or 70' - All Others (min % of zone lot width/min setback)	na	Applies only to Structures more than 8 stories or 110': 65%/15'	65% / 15′
G	Limitation on Visible Parking Above Street Level for Structures over 5 stories or 70' in Height (min % of Primary Street-facing Zone Lot Width)	na	70% See Section 8.6.5.4	70% See Section 8.6.5.4
	Limitation on Visible Parking Above Street Level Alternative	na	See Section 8.6.6.4	See Section 8.6.6.4
	INCREMENTAL MASS REDUCTION			
Н	Incremental Mass Reduction for Stories 3-8 (min)	na	0%	10%
Н	Incremental Mass Reduction for Stories 9-16 (min)	na	15%	25%
Н	Incremental Mass Reduction for Stories 17-20 (min)	na	25%	35%
	Incremental Mass Reduction Alternative	na	See Section 8.6.6.5	See Section 8.6.6.5
	STREET LEVEL ACTIVATION			
ı	Street Level Transparency, Primary Street (min for non-residential/min for residential-only buildings)		60% / 40%	
	Pedestrian Access, Primary Street		Entrance	
	Additional Pedestrian Access, Primary Street (min required for each Street Level Dwelling Unit)	Dwelling Unit Entrance with Entry Feature		
	USES	Zone Lot width 75' or less	Zone Lot width more than 75' and up to 150'	Zone Lot width more than 150'
	Permitted Primary Uses	All permitted Primar	y Uses shall be allowed with	in this building form
	Street Level Active Uses (min Primary Street % within Build-To min/max range and with Street Level Active Uses)		70% - See Section 8.6.5.2	
	Street Level Nonresidential Active Uses (min Primary Street % within Build-To min/max range and with Street Level Nonresidential Active Uses)	na	na	50% See Section 8.6.5.3

See Sections 8.6.5, 8.6.6, and 8.10.1 for Supplemental Design Standards, Design Standard Alternatives, and Design Standard Exceptions

#### **B.** Point Tower



### **POINT TOWER**

	HEIGHT AND FLOOR AREA	D-GT
	FLOOR AREA RATIO (FAR)	0.0 / 4.5.0
	Base / Incentive FAR per Zone Lot, including all accessory structures (max)	8.0 / 15.0 See Section 8.6.5.1
	HEIGHT	
Α	FAR per Zone Lot of 8.0 or less / FAR per Zone Lot more than 8.0 (max)	250' / 325'
	SITING	D-GT
	ZONE LOT	
	Zone Lot Width (min)	150'
_	REQUIRED BUILD-TO BY STREET	700/
В	Primary Street (min build-to % )	70%
C	Primary Street (min/max build-to range) - Speer Blvd, Colfax Ave, 14th Ave	10'/20'
C	Primary Street (min/max build-to range) - All Others	0' / 10' Frontage Subject to a Residential Setback: 7' / 1
	SETBACKS	
D -	Primary Street (min) - Speer Blvd, Colfax Ave, 14th Ave	10'
D	Primary Street (min) - All Others	0'
	Side Interior and Rear (min)	0'
	RESIDENTIAL SETBACKS	4.01
D	Primary Street (min) - Speer Blvd, Colfax Ave, 14th Ave	10'
D	Primary Street (min) - All Others	7′
_	OPEN SPACE	F0/
E	Private Open Space (min)	5%
	PARKING  Surface Declared by the state of Declared Control of Cont	Net allancad
	Surface Parking between Building and Primary Street	Not allowed See Section 8.10.3
	Surface Parking Screening Required  Vehicle Access	Shall be determined as part of Site Development Plan Review
	DESIGN ELEMENTS	D-GT
	BUILDING CONFIGURATION	3 3.
/G	Tower Floor Plate above 5 stories and 70' (max area / max linear dimension)	12,500 square feet / 180'
	Tower Floor Plate Linear Dimension Alternative (max)	200' - See Section 8.6.6.3
Н	Tower Floor Plate Separation above 5 stories and 70' (min)	120'
	Upper Story Setback above 5 stories or 70' - Speer	1000/ / 20/
ı	(min % of zone lot width/min setback)	100% / 20′
I	Upper Story Setback above 5 stories or 70' - All Others (min % of zone lot width/min setback)	100% / 15'
J	Limitation on Visible Parking Above Street Level for Structures over 5 stories or 70' in Height (min % of Primary Street-facing Zone Lot Width)	70% - See Section 8.6.5.4
	Limitation on Visible Parking Above Street Level Alternative	See Section 8.6.6.4
	STREET LEVEL ACTIVATION	
K	Street Level Transparency, Primary Street (min for non-residential/min for residential-only buildings)	60% / 40%
	Pedestrian Access, Primary Street	Entrance
	Additional Pedestrian Access, Primary Street (min required for each Street Level Dwelling Unit)	Dwelling Unit Entrance with Entry Feature
	USES	D-GT
	Permitted Primary Uses	All permitted Primary Uses shall be allowed within this building form
	Street Level Active Uses (min Primary Street % within Build-To min/max range and with Street Level Active Uses)	70% - See Section 8.6.5.2
	Street Level Nonresidential Active Uses (min Primary Street % within	50% - See Section 8.6.5.3

See Sections 8.6.5, 8.6.6, and 8.10.1 for Supplemental Design Standards, Design Standard Alternatives, and Design Standard Exceptions

# SECTION 8.6.4 DETACHED ACCESSORY BUILDING FORM STANDARDS FOR DOWNTOWN GOLDEN TRIANGLE DISTRICT

#### 8.6.4.1 Applicability

All detached accessory structures in the Downtown Golden Triangle zone district.

#### 8.6.4.2 General Standards

#### A. Detached Accessory Structures Allowed

Allowed detached accessory structures include, but are not limited to the following:

# 1. Structures, Completely Enclosed: (See Division 13.3, Definitions of Words, Terms and Phrases.)

Examples include, but are not limited to, sheds, utility buildings, playhouses, cabanas, pool houses, garages, guard houses, and other similar Completely Enclosed Structures.

# 2. Structures, Partially Enclosed: (See Division 13.3, Definitions of Words, Terms and Phrases.)

Examples include, but are not limited to, carports, gazebos, porches, trellises, chicken coops, and other similar Partially Enclosed Structures.

# **3. Structures, Open: (See Division 13.3, Definitions of Words, Terms and Phrases.)** Examples include, but are not limited to, pools and associated surrounds, hot tubs and associated surrounds, decks, balconies, recreational and play facilities, non-commercial barbecues, outside fireplaces, outdoor eating areas, and other similar Open Structures.

# **4. Utilities, and Equipment Common and Customary to the Primary Structure and/or Use** Examples include, but are not limited to the following:

- a. Radio and Television Receiving Antennas and Support Structures
  Permitted accessory radio and television receiving antennas and support structures
  shall include satellite dishes less than 32 inches in diameter, and one amateur radio
  sending and receiving antenna and support structures provided for same.
- b. Solar thermal and photo-voltaic energy systems
- c. Air conditioning units
- d. Pool pumps, heating and water filtration systems
- e. Mailboxes including individual mailbox structures and cluster box units (CBUs)
- f. Other similar Detached Accessory Structures, Utilities, and Equipment Common and Customary to the Primary Structure and/or Use

#### 5. Fences, Walls and Retaining Walls

All accessory fences, walls and retaining walls, including fences and walls used for required screening, shall comply with the fence and wall standards in Division 10.5, instead of this Section 8.6.4, Detached Accessory Building Form Standards.

#### 6. Detached Accessory Structures Not Listed

- a. The Zoning Administrator shall determine and impose limitations on accessory structures not otherwise listed as allowed in an applicable Use Table in Articles 3 through 9, or not otherwise covered by the standards in this Section 8.6.4.
- b. All such determinations shall be reviewed according to the procedures and review criteria stated in Section 12.4.6, Code Interpretations and Determination of Unlisted Uses. In addition to the criteria stated in Section 12.4.6, the Zoning Administrator shall determine whether a proposed accessory structure is common and customary to the primary structure on the zone lot or to a specific primary use, and if the structure is incidental to the primary structure(s) on the zone lot or to a specific primary use.



- c. The Zoning Administrator may impose limitations on the proposed accessory structure, which shall be uniform throughout the zone district, and taking into consideration the size of the accessory structure, the total number of structures on the zone lot, and the effect on adjacent property.
- d. Matters that may be regulated according to this Section shall include, but shall not be limited to, the size, area and number of accessory structures, except as specifically permitted or excluded by Articles 3 through 9, or by this Section 8.6.4.

#### 8.6.4.3 Supplemental Standards

# A. Additional Standards for Detached Accessory Structures in Downtown Golden Triangle Zone District

#### 1. Public Art

A detached accessory structure may be allowed to exceed any Detached Accessory Building Form standard if it is a "work of Public Art" as defined by Section 20-86 of the Denver Revised Municipal Code, as determined by the Zoning Administrator with input from Denver Arts and Venues, and if the Zoning Administrator determines that such exception (1) will have no adverse impacts on abutting property, and (2) shall not substantially harm the public health, safety, and general welfare.

#### B. Additional Standards for Structures Accessory to Single Unit Dwellings

#### 1. Required Building Materials

All structures accessory to primary single unit dwelling use shall be constructed of materials that are (1) compatible with the materials employed on the primary building, (2) durable, and (3) are not constructed from salvage doors, or other similar materials as designated by the Zoning Administrator.

#### C. Additional Standards for Detached Accessory Structure Building Forms

#### 1. Applicability

This section applies to the Detached Accessory Structure accessory building forms only.

#### 2. Limit on Gross Floor Area

If an accessory use is operated partially or entirely in one or more detached accessory structures, the gross floor area of such detached accessory structures shall not exceed 10 percent of the area of the zone lot, provided that this limitation shall not apply to detached accessory structures with vehicle access doors.

#### 8.6.4.4 District Specific Standards Summary

The table below states the building forms allowed in each zone district. The table also summarizes the maximum number of structures allowed per Zone Lot, which is stated in more detail in Section 1.2.3.5 (Number of Uses and Structures Allowed per Zone Lot).

See also Division 1.4, Building Form Standards - General Provisions, for additional standards related to initial assignment of building form standards to new and existing structures and for rules governing combining or changing building forms.

Downtown Golden Triangle (D-GT) Zone District		Building	g Forms	
	Detached Accessory Dwelling Unit	Detached Garage	Other Detached Accessory Structures	Detached Accessory Structures
Max Number of Detached Accessory Structures Per Zone Lot		No Ma	ximum	
Downtown Golden Triangle (D-GT)				

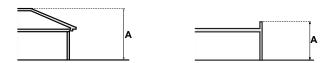
■ = Allowed

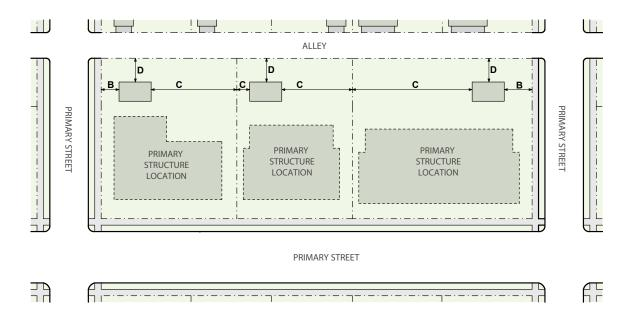
this page left intentionally blank

### 8.6.4.5 District Specific Standards

### A. Detached Accessory Structures

Not to Scale. Illustrative Only.





### **DETACHED ACCESSORY STRUCTURES**

HEI	GHT	D-GT
A Storie	s (max)	1
A Feet (r	max)	17′

	SITING	D-GT
	Additional Standards	See Section 8.6.4.3
	SETBACKS	
В	Primary Street	5′
С	Side Interior (min)	0'
D	Rear (min)	0'

DESIGN ELEMENTS	D-GT
Gross Floor Area (max)	10% of the Zone Lot, provided this restriction shall not apply to Structures used exclusively for the parking of vehicles. See Section 8.6.4.3
USES	D-GT
	Accessory Uses Only

See Section 8.10.1 for Design Standard Exceptions

| 8.6-15

# SECTION 8.6.5 SUPPLEMENTAL DESIGN STANDARDS FOR DOWNTOWN GOLDEN TRIANGLE DISTRICT

#### 8.6.5.1 Base and Incentive Floor Area Ratio in D-GT Zone District

#### A. Intent

To implement specific adopted plan policies for the Golden Triangle area to support affordable housing and historic preservation.

#### B. Applicability

This Section 8.6.5.1 applies to all development in the D-GT zone district.

#### C. Base Floor Area Ratio

- 1. Maximum Base Floor Area Ratio shall be the maximum Base Floor Area Ratio set forth in the building form tables.
- 2. The total gross floor area of all existing and proposed Structures on a Zone Lot, measured per the rules stated in Section 13.1.5.17 Floor Area Ratio, divided by the area of the Zone Lot on which the Structures are located shall not exceed the maximum Base Floor Area Ratio without meeting the requirements in this Section 8.6.5.1.

#### D. Incentive Floor Area Ratio

- 1. Maximum Incentive Floor Area Ratio shall be the maximum Incentive Floor Area Ratio set forth in the building form tables.
- 2. The total gross floor area of all existing and proposed Structures on a Zone Lot, measured per the rules stated in Section 13.1.5.17 Floor Area Ratio, divided by the area of the Zone Lot on which the Structures are located may exceed the maximum Base Floor Area Ratio and be developed up to the maximum Incentive Floor Area Ratio by meeting the requirements in this Section 8.6.5.1.

#### E. Requirements for Zone Lots with Structures that Exceed Maximum Base Floor Area Ratio

#### 1. Allowance

The following requirements may be used to exceed the maximum Base Floor Area Ratio and develop up to the maximum Incentive Floor Area Ratio as described in the table below.

REQUIREMENTS FOR ZONE LOTS THAT EXCEED MAXIMUM BASE FLOOR AREA RATIO					
TOTAL FLOOR AREA RATIO	TOTAL FLOOR AREA RATIO AFFORDABLE HOUSING HISTORIC PRESERVATION ALTERNATIVE				
12.0 FAR or less	Allowed	na			
More than 12.0 FAR	Allowed	Allowed			

#### 2. Affordable Housing

No building permit shall be issued if the total gross floor area of all existing and proposed Structures on a Zone Lot divided by the area of the Zone Lot on which the Structures are located exceeds the maximum Base Floor Area Ratio unless the specific incentive requirements set forth in D.R.M.C. Chapter 27, Article VI Incentives for Affordable Housing and any applicable approved Rules and Regulations adopted by the Department of Housing Stability are met.



# 3. Historic Preservation Alternative for Zone Lots with Structures that Exceed a Floor Area Ratio of 12.0

For the portion of the total gross floor area that exceeds 12.0 times the area of the Zone Lot, undeveloped floor area from a Historic Structure or floor area for the rehabilitation of a Historic Structure that is either from the same Zone Lot or has been transferred to the subject Zone Lot may be applied in lieu of the requirements set forth in D.R.M.C. Chapter 27, Article VI Incentives for Affordable Housing.

#### a. Undeveloped Floor Area from a Historic Structure

The amount of undeveloped floor area from each Historic Structure in the D-GT zone district shall be equal to the difference between the gross floor area in the Historic Structure and the maximum gross floor area permitted on the Zone Lot containing the Historic Structure. For the purposes of this calculation, the maximum gross floor area permitted on the Zone Lot shall be the area of the Zone Lot multiplied by the maximum Base Floor Area Ratio set forth in the building form tables. For example, a Zone Lot of 10,000 square feet with a Base Floor Area Ratio of 8.0 and a Historic Structure containing 30,000 square feet of gross floor area would result in 50,000 square feet of undeveloped floor area.

#### b. Floor Area for the Rehabilitation of a Historic Structure

Four (4) square feet of gross floor area shall be awarded for each square foot of the exposed exterior of a Historic Structure located within the D-GT zone district that has been rehabilitated to the policies, standards, and guidelines established by the Landmark Preservation Commission or to the U.S. Secretary of the Interior's standards for Treatment of Historic Properties. The Landmark Preservation Commission shall approve the rehabilitation. For example, a Historic Structure with 10,000 square feet of exposed exterior would result in 40,000 square feet of floor area for the rehabilitation of a Historic Structure once the rehabilitated exterior was approved by the Landmark Preservation Commission.

#### c. Use of Floor Area from a Historic Structure

- i. Undeveloped floor area from a Historic Structure and floor area for the rehabilitation of a Historic Structure located within the D-GT zone district may be used on the same Zone Lot or certified and transferred to another Zone Lot within the D-GT zone district pursuant to the procedures in Section 8.3.1.4.D.3 Transfer of Undeveloped Floor Area. Any undeveloped floor area from a Historic Structure or floor area for the rehabilitation of a Historic Structure certified prior to July 1, 2021 shall remain valid and may be amended per this Section 8.6.5.1.
- ii. A Zone Lot within the D-GT zone district may receive multiple transfers of undeveloped floor area or floor area for the rehabilitation of a Historic Structure from one or more Historic Structures within the D-GT zone district provided the following:
  - a) The sum total of the transfers shall not exceed 3 times the area of the receiving Zone Lot.
  - b) The sum total of gross floor area of all existing and proposed Structures on the receiving Zone Lot plus the total of the transfers divided by the area of the receiving Zone Lot does not exceed the maximum Incentive Floor Area Ratio set forth in the building form tables.

#### 8.6.5.2 Street Level Active Uses in D-GT Zone District

#### A. Intent

To promote activity on the street and sidewalk and encourage a vibrant urban environment.

#### B. Applicability

This Section 8.6.5.2 applies to all primary building forms in the D-GT zone district.

#### C. Street Level Active Uses

- 1. Street Level active uses include all permitted primary uses except the following:
  - a. Automobile Services, Light;
  - b. Mini-storage Facility; or
  - c. Wholesale Trade or Storage, Light.
- 2. Street Level active uses include all permitted accessory uses except the following:
  - a. Car Wash Bay Accessory to Automobile Services or Hotel Uses; or
  - b. Drive Through Facility Accessory to Eating/Drinking Establishments and to Retail Sales, Service, and Repair Uses.
- 3. Street Level active uses shall not include Parking Spaces or Parking Aisles.
- 4. Street Level active uses shall occupy Street Level floor area for a minimum depth of 15 feet (may include the depth of a recessed entrance allowed to meet minimum pedestrian access standards and insets for building articulation up to 10 feet in depth).
- 5. The portion of the building facade that meets the Street Level active use requirement shall contain at least one window or door that meets the requirements in Section 13.1.6.3 Street Level Activation.

#### 8.6.5.3 Street Level Nonresidential Active Uses in D-GT Zone District

#### A. Intent

To promote activity on the street and sidewalk and encourage a vibrant urban environment with uses accessible to the general public.

#### B. Applicability

This Section 8.6.5.3 applies to all primary building forms on Zone Lots with Primary Street Zone Lot Lines abutting Broadway, Lincoln Street, Bannock Street, Acoma Street between 10th Avenue and 12th Avenue, or 11th Avenue in the D-GT zone district.

#### C. Allowance

- Street Level nonresidential active uses include all permitted primary uses except the following:
  - a. Dwelling, Single Unit;
  - b. Dwelling, Two Unit
  - c. Dwelling, Multi-Unit;
  - d. Dwelling, Live / Work;
  - e. Automobile Services, Light;
  - f. Mini-storage Facility; or
  - g. Wholesale Trade or Storage, Light.



- 2. Street Level nonresidential active uses include all permitted accessory uses except the following:
  - a. Accessory uses associated with primary uses prohibited by Section 8.6.5.3.C.1;
  - b. Outdoor Storage, General;
  - c. Outdoor Storage, Limited;
  - d. Car Wash Bay Accessory to Automobile Services or Hotel Uses; or
  - e. Drive Through Facility Accessory to Eating/Drinking Establishments and to Retail Sales, Service, and Repair Uses.
- 3. Street Level nonresidential active uses shall not include Parking Spaces or Parking Aisles.
- 4. Street Level nonresidential active uses shall occupy Street Level floor area for a minimum depth of 15 feet (may include the depth of a recessed entrance allowed to meet minimum pedestrian access standards and insets for building articulation up to 10 feet in depth).
- 5. The portion of the building facade that meets the Street Level nonresidential active use requirement shall contain at least one window or door that meets the requirements in Section 13.1.6.3 Street Level Activation.

#### 8.6.5.4 Limitation on Visible Parking Above Street Level in D-GT Zone District

#### A. Intent

To minimize the visibility and impacts of structured parking and promote visual interest on upper story building facades.

#### B. Applicability

This Section 8.6.5.4 applies to all primary building forms on Zone Lots more than 75 feet wide in the D-GT zone district.

#### C. Allowance

- 1. Uses that meet the Limitation on Visible Parking above Street Level shall include all primary uses, but shall not include Parking Spaces or Parking Aisles for the minimum percentage of the Primary Street-facing Zone Lot Width specified in the building form table.
- 2. Uses that meet the Limitation on Visible Parking above Street Level shall occupy floor area above Street Level for a minimum depth of 15 feet from the Primary Street frontage (may include the depth of recessed balcony or terrace areas and insets for building articulation up to 10 feet in depth).
- 3. For Zone Lots more than 75 feet wide and up to 150 feet wide with multiple Primary Street Zone Lot Lines, the Limitation on Visible Parking above Street Level standard shall only apply to Primary Street Zone Lot Lines abutting named streets.

### SECTION 8.6.6 DESIGN STANDARD ALTERNATIVES FOR DOWNTOWN **GOLDEN TRIANGLE DISTRICT**

#### 8.6.6.1 Required Build-To Alternatives in D-GT Zone District

#### A. Intent

To help define the public realm and enhance the visual quality of the built environment where it is not possible to define the street and public sidewalk edge with building facades.

#### B. Allowance

Private open space shall be the only required build-to alternative allowed in the D-GT zone district and may count toward no more than 50% of the required build-to standard on Primary Streets, provided the private open spaces meets the requirements stated in Section 13.1.5.7.E Build-to Alternative Requirements.

#### 8.6.6.2 Street Level Transparency Alternatives in D-GT Zone District

#### A. Intent

To provide visual interest on building Facades and enhance the visual quality of the built environment along Street Level Facade areas where windows are not feasible.

#### B. Allowance

Permanent art shall be the only transparency alternative allowed in the D-GT zone district and may count toward no more than 30% of the required transparency on Primary Streets, provided the permanent art meets the requirements stated in Section 13.1.6.3.A.5 Transparency Alternative Requirements.

#### 8.6.6.3 Tower Floor Plate Linear Dimension Alternative in D-GT Zone District

To allow a flexible alternative in special circumstances for creative designs that do not meet the specific Tower Floor Plate Linear Dimension requirement set forth in the Point Tower building form table.

#### B. Applicability

This Section 8.6.6.3 applies to the Point Tower building form in the D-GT zone district.

#### C. Allowance

The Zoning Administrator may approve an alternative Tower Floor Plate Linear Dimension, up to the maximum dimension set forth in the Point Tower building form table, where the design meets or exceeds the design standards and guidelines for Tower Floor Plate Linear Dimension in the Downtown Urban Design Standards and Guidelines.

#### 8.6.6.4 Limitation on Visible Parking Above Street Level Alternative in D-GT Zone District

#### A. Intent

To ensure structured parking designs are compatible with the character and quality of the overall building facade where structured parking is not wrapped by other uses.

#### B. Applicability

This Section 8.6.6.4 applies above 2 stories/30 feet in primary building forms in the D-GT zone district on Zone Lots that meet the following criteria:

- Zone Lots that are more than 75 feet wide and up to 150 feet wide; or 1.
- 2. Zone Lots that are more than 150 feet wide and up to 250 feet wide that are also less than 140 feet deep.



#### C. Allowance

The Zoning Administrator may approve an alternative Limitation on Visible Parking Above Street Level if the design meets the standards set forth below.

- 1. 100% of the Street-facing building facades above 2 stories/30 feet that contain structured parking are integrated facade designs that meet or exceed the design standards and guidelines for structured parking facades in the Downtown Urban Design Standards and Guidelines.
- 2. Where the alternative is used, Section 10.4.6.5 Parking Structure Design Standards shall apply in addition to the Standards set forth in this Section 8.6.6.4.

#### 8.6.6.5 Incremental Mass Reduction Alternative in D-GT Zone District

#### A. Intent

To encourage provision of active, publicly-accessible, pedestrian-oriented courtyards, plazas and open space while allowing maximum flexibility for creative building massing.

#### B. Allowance

Where the minimum percentage of the gross area of a Zone Lot set forth below is provided as Private Open Space meeting the rules of measurement set forth in Section 13.1.6.1.B, all Structures on the Zone Lot are not required to meet Incremental Mass Reduction standards.

- 1. Structures that are up to 150 feet or 12 stories in height (excluding permitted height exceptions): 15% Private Open Space
- 2. Structures that are greater than 150 feet or 12 stories in height (excluding permitted height exceptions): 20% Private Open Space

#### 8.6.6.6 Street Level Nonresidential Active Use Alternatives in D-GT Zone District

#### A. Intent

To encourage provision of active, publicly-accessible, pedestrian-oriented courtyards, plazas and open space, or Public Art, where required Street Level nonresidential active uses are not provided.

#### B. Allowance

1. The following alternatives may be used as an alternative to a required Street Level nonresidential active use standard and may count toward the minimum required area of Street Level nonresidential active uses no more than as described in the table below.

REQUIRED STREET LEVEL NONRESIDENTIAL ACTIVE USE ALTERNATIVE					
ZONE DISTRICT	PRIVATE OPEN SPACE (MAX % OF STREET LEVEL NONRESIDENTIAL ACTIVE USE)	PUBLIC ART (MAX % OF STREET LEVEL NONRESIDENTIAL ACTIVE USE)			
D-GT	100%	50%			

- 2. Each one square foot of Private Open Space area provided as an alternative shall substitute for one square foot of required Street Level nonresidential active use area, as determined by the length of the frontage required to meet the Street Level nonresidential active use standard multiplied by the required minimum depth of 15 feet, provided that the Private Open Space meets the requirements stated in Section 13.1.6.1.B. Any remaining Street Level nonresidential use area must meet the minimum requirements stated in Section 8.6.5.3.
- 3. Public Art provided as an alternative shall substitute for the percentage of required Street Level nonresidential active use area described in the table above provided that it meets

the following minimum criteria. Any remaining Street Level nonresidential use area must meet the minimum requirements stated in Section 8.6.5.3.

- a. The Public Art shall be a "work of Public Art" as defined by Section 20-86 of the Denver Revised Municipal Code, as determined by the Zoning Administrator, with input from Denver Arts and Venues;
- b. The Public Art, as a single work or collection of works, shall cost at least 1 percent of the valuation of construction of the new Structure or 1 percent of the valuation of construction of the Structure renovation or \$500,000.00, whichever is less; and
- c. The Public Art is displayed outside or on the exterior surface of the new or renovated Structure and is visible from at least one public street.

#### 8.6.6.7 Private Open Space Alternatives in D-GT Zone District

#### A. Intent

To encourage nonresidential uses at the Street Level to promote active pedestrian-oriented building frontages, or Public Art, where required Private Open Space areas are not provided.

#### B. Allowance

1. The following alternatives may be used as an alternative to a required Private Open Space standard and may count toward the minimum required area of Private Open Space no more than as described in the table below.

REQUIRED PRIVATE OPEN SPACE ALTERNATIVE					
ZONE DISTRICT	STREET LEVEL NONRESIDENTIAL ACTIVE USE (MAX % OF PRIVATE OPEN SPACE)	PUBLIC ART (MAX % OF PRIVATE OPEN SPACE)			
D-GT	100%	50%			

- 2. Each one square foot of Street Level nonresidential active use area provided as an alternative shall substitute for one square foot of required Private Open Space area, provided that the Street Level nonresidential active use area meets the requirements stated in Section 8.6.5.3. Any remaining Private Open Space area must meet the minimum requirements stated in Section 13.1.6.1.B.
- 3. Public Art provided as an alternative shall substitute for the percentage of required Private Open Space area described in the table above provided that it meets the following minimum criteria. Any remaining Private Open Space area must meet the minimum requirements stated in Section 13.1.6.1.B.
  - a. The Public Art shall be a "work of Public Art" as defined by Section 20-86 of the Denver Revised Municipal Code, as determined by the Zoning Administrator, with input from Denver Arts and Venues;
  - b. The Public Art, as a single work or collection of works, shall cost at least 1 percent of the valuation of construction of the new Structure or 1 percent of the valuation of construction of the Structure renovation or \$500,000.00, whichever is less; and
  - c. The Public Art is displayed outside or on the exterior surface of the new or renovated Structure and is visible from at least one public street.



#### C. Allowance

- 1. Uses that meet the Limitation on Visible Parking above Street Level shall include all primary uses, but shall not include Parking Spaces or Parking Aisles for the minimum percentage of the Primary Street-facing zone lot width specified in the building form table.
- 2. Uses that meet the Limitation on Visible Parking above Street Level shall occupy floor area above Street Level for a minimum depth of 15 feet from the Primary Street frontage (may include the depth of recessed balcony or terrace areas and insets for building articulation up to 10 feet in depth).

# SECTION 8.8.6 DESIGN STANDARD ALTERNATIVES FOR DOWNTOWN ARAPAHOE SQUARE 12+ AND DOWNTOWN ARAPAHOE SQUARE 20+ DISTRICTS

#### 8.8.6.1 Required Build-To Alternatives in D-AS-12+ and D-AS-20+ Districts

#### A. Intent

To help define the public realm and enhance the visual quality of the built environment where it is not possible to define the street and public sidewalk edge with building facades.

#### B. Allowance

The following alternative may be used as an alternative to a required build-to standard and may count toward the required build-to no more than as described in the table below, provided it meets the requirements stated in Section 13.1.5.8.E)

REQUIRED BUILD-TO ALTERNATIVE	
ZONE DISTRICT	PRIVATE OPEN SPACE (MAX % OF BUILD-TO)
D-AS-12+ D-AS-20+	25%

# 8.8.6.2 Primary Street Upper Story Setback Alternative for 21st Street & Park Avenue in D-AS-12+ and D-AS-20+ Districts

#### A. Intent

To allow a flexible alternative for creative designs fronting 21st Street and Park Avenue that maintain a building setback at or below 5 stories and 70 feet, but do not meet the specific Primary Street Upper Story Setback requirements set forth in the building form tables.

#### B. Applicability

This Section 8.8.6.2 applies to Primary Street upper story setbacks on the 21st Street and Park Avenue frontage of all building forms in the D-AS-12+ and D-AS-20+ zone districts.

#### C. Allowance

The Zoning Administrator may approve an alternative Primary Street Upper Story setback design that does not meet the specific Upper Story setback requirements set forth in the building form standards tables where the alternative is found to meet the design standards and guidelines for the Upper Story setback alternative on 21st Street and Park Avenue in the Downtown Urban Design Standards and Guidelines.

#### 8.8.6.3 Street Level Transparency Alternatives in D-AS-12+ and D-AS-20+ Districts

#### A. Intent

To provide visual interest on building facades, to activate the public street and sidewalk, and enhance the visual quality of the built environment along Street Level facade areas where windows do not provide sufficient transparency.

#### B. Allowance

The following alternatives may be used singularly or in combination as alternatives to a required transparency standard and may count toward required transparency no more than as described in the table below, if all alternatives meet the requirements stated in Section 13.1.6.3.A.5:

TRANSPARENCY ALTERNATIVES							
ZONE DISTRICT	ZONE LOT LINE DESIGNATION	DISPLAY CASES (MAX)	PERMANENT ART (MAX)	COMBINATION OF ALTERNATIVES (MAX)			
D-AS-12+ D-AS-20+	Primary Street	20%	20%	40%			

#### 8.8.6.4 Tower Floor Plate Linear Dimension Alternative in D-AS-12+ and D-AS-20+ Zone Districts

#### A. Intent

To allow a flexible alternative in special circumstances for creative designs that do not meet the specific Tower Floor Plate Linear Dimension requirements set forth in the building form tables.

#### B. Applicability

This Section 8.8.6.4 applies to the Tower Floor Plate Linear Dimension maximum above 5 stories/70 feet in the Point Tower building form in the D-AS-12+ and D-AS-20+ zone districts.

#### C. Allowance

The Zoning Administrator may approve an alternative Tower Floor Plate Linear Dimension that does not meet the specific requirements set forth in the building form table, up to the maximum dimension listed in the Tower Floor Plate Linear Dimension Alternative, where the alternative is found to meet the design standards and guidelines for Tower Floor Plate Linear Dimension in the Downtown Urban Design Standards and Guidelines.



### **GENERAL**

HEIGHT	D-CPV-R	D-CPV-T	D-CPV-C
BASE HEIGHT			
Base Stories (max)	5	5	5
Base Feet (min/max)	25' / 70'	25' / 70'	25' / 70'
INCENTIVE HEIGHT			
Incentive Stories / Feet (max)	na	12 / 150' - See	Section 8.9.5.5
		_	_
SITING	D-CPV-R	D-CPV-T	D-CPV-C

SITING	D-CPV-R	D-CPV-T	D-CPV-C		
REQUIRED BUILD-TO BY STREET					
C Primary Street (min build-to % )	70%				
Drimary Street (min/may build to range) Couth Platte Diver		2' / 25'			
Primary Street (min/max build-to range) - South Platte River	Frontage Sul	oject to a Residential Se	tback: 15' / 25'		
D Primary Street (min/max build-to range) - All Others		2' / 15'			
- Trimary Street (min/max band to lange) An others	Frontage Su	bject to a Residential Se	tback: 7' / 20'		
SETBACKS					
E All Primary Streets (min % of Zone Lot width/min Setback)		100%/2' and 50%/5'			
Side Interior and Rear (min)		0'			
RESIDENTIAL SETBACKS BY STREET					
Primary Street (min) - South Platte River	15'	na	na		
E Primary Street (min) - All Others	7'	7'	7'		
OPEN SPACE BY ZONE LOT SIZE OR WIDTH					
Private Open Space on Lots >50,000 sf or >250' Wide (min)	5%	5%	5%		
PARKING					
Surface Parking between Building and Primary Street	Not Allowed				
Surface Parking Screening Required		See Section 10.5.4.4			
Vehicle Access	Shall be determine	ed as part of Site Develo	pment Plan Revi		

LEMENTS	D-CPV-R	D-CPV-T	D-CPV-C
NFIGURATION			
tback above 5 stories and 70'	na	65% / 15′	65% / 15′
·			
isible Parking Above Street Level	7	0% - See Section 8 9 5	1
ary Street-facing Zone Lot Width)		0 /0 - See Section 6.9.5	т
MASS REDUCTION FOR LOTS > 25,000 SF			
ass Reduction for Stories 1-5	na	15%	15%
ass Reduction for Stories 6-8	na	25%	25%
ass Reduction for Stories 9-12	na	35%	35%
ACTIVATION			
nsparency, Primary Street		600/- / 400/-	
sidential/min for residential-only buildings)		00% / 40%	
ess, Primary Street	Entrance  Dwelling Unit Entrance with Entry Feature		
estrian Access, Primary Street			
or each Street Level Dwelling Unit)			
	tback above 5 stories and 70' lot width/min setback) isible Parking Above Street Level iry Street-facing Zone Lot Width)  MASS REDUCTION FOR LOTS > 25,000 SF ass Reduction for Stories 1-5 ass Reduction for Stories 6-8 ass Reduction for Stories 9-12 ACTIVATION Insparency, Primary Street sidential/min for residential-only buildings) ass, Primary Street estrian Access, Primary Street	NFIGURATION  tback above 5 stories and 70' lot width/min setback)  sible Parking Above Street Level ary Street-facing Zone Lot Width)  MASS REDUCTION FOR LOTS > 25,000 SF ass Reduction for Stories 1-5 na ass Reduction for Stories 6-8 na ass Reduction for Stories 9-12 na  ACTIVATION  In a sparency, Primary Street sidential/min for residential-only buildings)  sess, Primary Street estrian Access, Primary Street	NFIGURATION  It back above 5 stories and 70' Int width/min setback)  It is is parking Above Street Level It is parking Above Section 8.9.5.4  Town - See Section 8.9.5.4  T

USES	D-CPV-R	D-CPV-T	D-CPV-C
Permitted Primary Uses	All permitted Primary	y Uses shall be allowed wit	thin this building form
Street Level Active Uses (min % of Primary Street frontage meeting Build-To requirement)	100% - See Section 8.9.5.1		
Street Level Active Non-Residential Uses (min % of Primary Street frontage meeting Build-To requirement)	70% - See Section 8.9.5.2		

See Sections 8.9.5, 8.9.6, and 8.10.1 for Supplemental Design Standards, Design Standard Alternatives, and Design Standard Exceptions

| 8.9-7

### **STANDARD TOWER**

	HEIGHT & FLOOR AREA RATIO	D-CPV-C
	BASE HEIGHT	
Α	Base Stories (max)	5
Α	Base Feet (min/max)	25' / 70'
	INCENTIVE HEIGHT	
В	Incentive Stories / Feet (max)	No Maximum - See Section 8.9.5.5
	FLOOR AREA RATIO	
	Floor Area Ratio (max)	20.0
	SITING	D-CPV-C
	REQUIRED BUILD-TO	
C	Primary Street (min build-to %)	70%
D	Primary Street (min/max build-to range)	2'/15' Frantage Subject to a Peridential Sethack 7'/20'
	SETBACKS	Frontage Subject to a Residential Setback: 7' / 20'
Ε	Primary Street (min % of Zone Lot width/min Setback)	100%/2' and 50%/5'
_	Side Interior and Rear (min)	0'
	RESIDENTIAL SETBACKS	<u> </u>
Ε	Primary Street (min)	7'
_	OPEN SPACE BY ZONE LOT SIZE OR WIDTH	·
	Private Open Space on Lots >50,000 sf or >250' Wide (min)	5%
	PARKING	
	Surface Parking between Building and Primary Street	Not Allowed
	Surface Parking Screening Required	See Section 10.5.4.4
	Vehicle Access	Shall be determined as part of Site Development Plan Review
	DESIGN ELEMENTS	D-CPV-C
	BUILDING CONFIGURATION	
F/G	Tower Floor Plate above 8 stories and 110' (max area / max linear dimension)	25,000 square feet / 250'
	Tower Floor Plate Linear Dimension Alternative (max)	265' - See Section 8.9.6.3
Н	Tower Floor Plate Separation above 8 stories and 110' (min)	80' (Floor Plate Area ≤ 22,000 square feet)
	Tower Floor Plate Separation Alternative (min)	100' (Floor Plate Area > 22,000 square feet) 80' - See Section 8.9.6.4
	Upper Story Setback above 8 stories and 110'	
I	(min % of zone lot width/min setback)	65% / 15′
	Limitation on Visible Parking Above Street Level	700/ 5 5 4 0054
	(min % of Primary Street-facing Zone Lot Width)	70% - See Section 8.9.5.4
	INCREMENTAL MASS REDUCTION FOR LOTS > 25,000 SF	
J	Incremental Mass Reduction for Stories 1-5	15%
J	Incremental Mass Reduction for Stories 6-8	25%
	STREET LEVEL ACTIVATION	
	Street Level Transparency, Primary Street	60% / 40%
	(min for non-residential/min for residential-only buildings) Pedestrian Access, Primary Street	Financia
	Additional Pedestrian Access, Primary Street	Entrance
	(min required for each Street Level Dwelling Unit)	Dwelling Unit Entrance with Entry Feature
	(Inititiequiled for edefi street Level bwelling offic)	
	USES	D-CPV-C
	Permitted Primary Uses	All permitted Primary Uses shall be allowed within this building form;
	Street Level Active Uses (min % of Primary Street frontage meeting Build-To requirement)	100% - See Section 8.9.5.1
	Street Level Active Non-Residential Uses	
	(min % of Primary Street frontage meeting Build-To requirement)	70% - See Section 8.9.5.2
	Limitation on Primary Residential Uses (max % of Gross Floor Area above 8 stories and 110')	50% - See Section 8.9.5.3

See Sections 8.9.5, 8.9.6, and 8.10.1 for Supplemental Design Standards, Design Standard Alternatives, and Design Standard Exceptions

## **POINT TOWER**

	TOTAL TOWER			
	HEIGHT	D-CPV-R	D-CPV-C	
	BASE HEIGHT			
Α	Base Stories (max)	5		
Α	Base Feet (min/max)	25' /	70'	
	INCENTIVE HEIGHT			
В	Incentive Stories / Feet (max)	No Maximum - Se	e Section 8.9.5.5	
	CITING	D 60V D	D 601/ 6	
	SITING	D-CPV-R	D-CPV-C	
_	REQUIRED BUILD-TO BY STREET	700	n/	
C	Primary Street (min build-to % )	70'		
	Primary Street (min/max build-to range) - South Platte River	Frontage Subject to a Resi	<del></del>	
D	Primary Street (min/max build-to range) - All Others	2'/	15'	
		Frontage Subject to a Res	sidential Setback: /' / 20'	
_	SETBACKS	4.000/ /01	1.500/ /5/	
Е	Primary Street (min % of Zone Lot width/min Setback)	100%/2' ar		
	Side Interior and Rear (min)	0	•	
	RESIDENTIAL SETBACKS BY STREET	4.51		
_	Primary Street (min) - South Platte River	15'	na	
Е	Primary Street (min) - All Others	7'	7'	
	OPEN SPACE BY ZONE LOT SIZE OR WIDTH		,	
	Private Open Space on Lots >50,000 sf or >250' Wide (min)	59	<b>/</b> 0	
	PARKING	N. A.II		
	Surface Parking between Building and Primary Street	Not All		
	Surface Parking Screening Required	See Sectio		
	Vehicle Access	Shall be determined as part of S	site Development Plan Reviev	
	DESIGN ELEMENTS	D-CPV-R	D-CPV-C	
	BUILDING CONFIGURATION			
-/G	Tower Floor Plate above 5 stories and 70' (max area / max linear dimension)	11,000 square feet / 165'	na	
	Tower Floor Plate above 8 stories and 110' (max area / max linear dimension)	na	11,000 square feet / 165'	
			· · · · · · · · · · · · · · · · · · ·	
	Tower Floor Plate Linear Dimension Alternative (max)	180' - See Sec	ction 8.9.6.3	
Н	Tower Floor Plate Linear Dimension Alternative (max)  Tower Floor Plate Separation above 5 stories and 70' (D-CPV-R) or above 8 stories and 110' (D-CPV-C) (min)	180' - See Sed	80'	
Н	Tower Floor Plate Separation above 5 stories and 70' (D-CPV-R) or			
	Tower Floor Plate Separation above 5 stories and 70' (D-CPV-R) or above 8 stories and 110' (D-CPV-C) (min)	120'	80'	
	Tower Floor Plate Separation above 5 stories and 70' (D-CPV-R) or above 8 stories and 110' (D-CPV-C) (min)  Tower Floor Plate Separation Alternative (min)	120' 80' - See Section 8.9.6.4	80' na	
	Tower Floor Plate Separation above 5 stories and 70' (D-CPV-R) or above 8 stories and 110' (D-CPV-C) (min)  Tower Floor Plate Separation Alternative (min)  Upper Story Setback above 5 stories and 70' (min % of zone lot width/min setback)	120' 80' - See Section 8.9.6.4 65% / 15'	80' na na 65% / 15'	
	Tower Floor Plate Separation above 5 stories and 70' (D-CPV-R) or above 8 stories and 110' (D-CPV-C) (min)  Tower Floor Plate Separation Alternative (min)  Upper Story Setback above 5 stories and 70' (min % of zone lot width/min setback)  Upper Story Setback above 8 stories and 110' (min % of zone lot width/min setback)	120' 80' - See Section 8.9.6.4 65% / 15' na	80' na na 65% / 15'	
	Tower Floor Plate Separation above 5 stories and 70' (D-CPV-R) or above 8 stories and 110' (D-CPV-C) (min)  Tower Floor Plate Separation Alternative (min)  Upper Story Setback above 5 stories and 70' (min % of zone lot width/min setback)  Upper Story Setback above 8 stories and 110' (min % of zone lot width/min setback)  Limitation on Visible Parking Above Street Level (min % of Primary Street-facing Zone Lot Width)	120' 80' - See Section 8.9.6.4 65% / 15' na	80' na na 65% / 15'	
I I	Tower Floor Plate Separation above 5 stories and 70' (D-CPV-R) or above 8 stories and 110' (D-CPV-C) (min)  Tower Floor Plate Separation Alternative (min)  Upper Story Setback above 5 stories and 70' (min % of zone lot width/min setback)  Upper Story Setback above 8 stories and 110' (min % of zone lot width/min setback)  Limitation on Visible Parking Above Street Level (min % of Primary Street-facing Zone Lot Width)  INCREMENTAL MASS REDUCTION FOR LOTS > 25,000 SF	120' 80' - See Section 8.9.6.4 65% / 15' na 70% - See Se	80' na na 65% / 15' ction 8.9.5.4	
   	Tower Floor Plate Separation above 5 stories and 70' (D-CPV-R) or above 8 stories and 110' (D-CPV-C) (min)  Tower Floor Plate Separation Alternative (min)  Upper Story Setback above 5 stories and 70' (min % of zone lot width/min setback)  Upper Story Setback above 8 stories and 110' (min % of zone lot width/min setback)  Limitation on Visible Parking Above Street Level (min % of Primary Street-facing Zone Lot Width)  INCREMENTAL MASS REDUCTION FOR LOTS > 25,000 SF  Incremental Mass Reduction for Stories 1-5  Incremental Mass Reduction for Stories 6-8  STREET LEVEL ACTIVATION	120' 80' - See Section 8.9.6.4 65% / 15' na 70% - See See	80'  na  na  65% / 15'  ction 8.9.5.4	
   	Tower Floor Plate Separation above 5 stories and 70' (D-CPV-R) or above 8 stories and 110' (D-CPV-C) (min)  Tower Floor Plate Separation Alternative (min)  Upper Story Setback above 5 stories and 70' (min % of zone lot width/min setback)  Upper Story Setback above 8 stories and 110' (min % of zone lot width/min setback)  Limitation on Visible Parking Above Street Level (min % of Primary Street-facing Zone Lot Width)  INCREMENTAL MASS REDUCTION FOR LOTS > 25,000 SF  Incremental Mass Reduction for Stories 1-5  Incremental Mass Reduction for Stories 6-8  STREET LEVEL ACTIVATION  Street Level Transparency, Primary Street	120' 80' - See Section 8.9.6.4 65% / 15' na 70% - See See	80' na na 65% / 15' ction 8.9.5.4  15% 25%	
   	Tower Floor Plate Separation above 5 stories and 70' (D-CPV-R) or above 8 stories and 110' (D-CPV-C) (min)  Tower Floor Plate Separation Alternative (min)  Upper Story Setback above 5 stories and 70' (min % of zone lot width/min setback)  Upper Story Setback above 8 stories and 110' (min % of zone lot width/min setback)  Limitation on Visible Parking Above Street Level (min % of Primary Street-facing Zone Lot Width)  INCREMENTAL MASS REDUCTION FOR LOTS > 25,000 SF  Incremental Mass Reduction for Stories 1-5  Incremental Mass Reduction for Stories 6-8  STREET LEVEL ACTIVATION  Street Level Transparency, Primary Street (min for non-residential/min for residential-only buildings)	120'  80' - See Section 8.9.6.4  65% / 15'  na  70% - See Section 8.9.6.4  60% /	80' na na 65% / 15' ction 8.9.5.4  15% 25%	
   	Tower Floor Plate Separation above 5 stories and 70' (D-CPV-R) or above 8 stories and 110' (D-CPV-C) (min)  Tower Floor Plate Separation Alternative (min)  Upper Story Setback above 5 stories and 70' (min % of zone lot width/min setback)  Upper Story Setback above 8 stories and 110' (min % of zone lot width/min setback)  Limitation on Visible Parking Above Street Level (min % of Primary Street-facing Zone Lot Width)  INCREMENTAL MASS REDUCTION FOR LOTS > 25,000 SF  Incremental Mass Reduction for Stories 1-5  Incremental Mass Reduction for Stories 6-8  STREET LEVEL ACTIVATION  Street Level Transparency, Primary Street (min for non-residential/min for residential-only buildings)  Pedestrian Access, Primary Street	120'  80' - See Section 8.9.6.4  65% / 15'  na  70% - See Section 8.9.6.4  60% / Entra	80' na na 65% / 15' ction 8.9.5.4  15% 25%	
   	Tower Floor Plate Separation above 5 stories and 70' (D-CPV-R) or above 8 stories and 110' (D-CPV-C) (min)  Tower Floor Plate Separation Alternative (min)  Upper Story Setback above 5 stories and 70' (min % of zone lot width/min setback)  Upper Story Setback above 8 stories and 110' (min % of zone lot width/min setback)  Limitation on Visible Parking Above Street Level (min % of Primary Street-facing Zone Lot Width)  INCREMENTAL MASS REDUCTION FOR LOTS > 25,000 SF  Incremental Mass Reduction for Stories 1-5  Incremental Mass Reduction for Stories 6-8  STREET LEVEL ACTIVATION  Street Level Transparency, Primary Street (min for non-residential/min for residential-only buildings)	120'  80' - See Section 8.9.6.4  65% / 15'  na  70% - See Section 8.9.6.4  60% /	80' na na 65% / 15' ction 8.9.5.4  15% 25%	
J	Tower Floor Plate Separation above 5 stories and 70' (D-CPV-R) or above 8 stories and 110' (D-CPV-C) (min)  Tower Floor Plate Separation Alternative (min)  Upper Story Setback above 5 stories and 70' (min % of zone lot width/min setback)  Upper Story Setback above 8 stories and 110' (min % of zone lot width/min setback)  Limitation on Visible Parking Above Street Level (min % of Primary Street-facing Zone Lot Width)  INCREMENTAL MASS REDUCTION FOR LOTS > 25,000 SF  Incremental Mass Reduction for Stories 1-5  Incremental Mass Reduction for Stories 6-8  STREET LEVEL ACTIVATION  Street Level Transparency, Primary Street (min for non-residential/min for residential-only buildings)  Pedestrian Access, Primary Street Additional Pedestrian Access, Primary Street (min required for each Street Level Dwelling Unit)	120'  80' - See Section 8.9.6.4  65% / 15'  na  70% - See Section 8.9.6.4  60% / Entra	80' na na 65% / 15' ction 8.9.5.4  15% 25%	
) ] 	Tower Floor Plate Separation above 5 stories and 70' (D-CPV-R) or above 8 stories and 110' (D-CPV-C) (min)  Tower Floor Plate Separation Alternative (min)  Upper Story Setback above 5 stories and 70' (min % of zone lot width/min setback)  Upper Story Setback above 8 stories and 110' (min % of zone lot width/min setback)  Limitation on Visible Parking Above Street Level (min % of Primary Street-facing Zone Lot Width)  INCREMENTAL MASS REDUCTION FOR LOTS > 25,000 SF  Incremental Mass Reduction for Stories 1-5  Incremental Mass Reduction for Stories 6-8  STREET LEVEL ACTIVATION  Street Level Transparency, Primary Street  (min for non-residential/min for residential-only buildings)  Pedestrian Access, Primary Street  Additional Pedestrian Access, Primary Street (min required for each Street Level Dwelling Unit)	120'  80' - See Section 8.9.6.4  65% / 15'  na  70% - See Section 8.9.6.4  65% / 15'  na  60% /  Entra  Dwelling Unit Entrance  D-CPV-R  All permitted Primary	na na 65% / 15' Ction 8.9.5.4  15% 25%  40% Ince the with Entry Feature  D-CPV-C  Uses shall be allowed	
J	Tower Floor Plate Separation above 5 stories and 70' (D-CPV-R) or above 8 stories and 110' (D-CPV-C) (min)  Tower Floor Plate Separation Alternative (min)  Upper Story Setback above 5 stories and 70' (min % of zone lot width/min setback)  Upper Story Setback above 8 stories and 110' (min % of zone lot width/min setback)  Limitation on Visible Parking Above Street Level (min % of Primary Street-facing Zone Lot Width)  INCREMENTAL MASS REDUCTION FOR LOTS > 25,000 SF  Incremental Mass Reduction for Stories 1-5  Incremental Mass Reduction for Stories 6-8  STREET LEVEL ACTIVATION  Street Level Transparency, Primary Street (min for non-residential/min for residential-only buildings)  Pedestrian Access, Primary Street  Additional Pedestrian Access, Primary Street (min required for each Street Level Dwelling Unit)  USES  Permitted Primary Uses	120'  80' - See Section 8.9.6.4  65% / 15'  na  70% - See Section 8.9.6.4  65% / 15'  na  60% /  Entra  Dwelling Unit Entrance  D-CPV-R  All permitted Primary within this but	na na 65% / 15′ ction 8.9.5.4  15% 25%  40% ance te with Entry Feature  D-CPV-C  Uses shall be allowed wilding form	
l J	Tower Floor Plate Separation above 5 stories and 70' (D-CPV-R) or above 8 stories and 110' (D-CPV-C) (min)  Tower Floor Plate Separation Alternative (min)  Upper Story Setback above 5 stories and 70' (min % of zone lot width/min setback)  Upper Story Setback above 8 stories and 110' (min % of zone lot width/min setback)  Limitation on Visible Parking Above Street Level (min % of Primary Street-facing Zone Lot Width)  INCREMENTAL MASS REDUCTION FOR LOTS > 25,000 SF  Incremental Mass Reduction for Stories 1-5  Incremental Mass Reduction for Stories 6-8  STREET LEVEL ACTIVATION  Street Level Transparency, Primary Street (min for non-residential/min for residential-only buildings)  Pedestrian Access, Primary Street Additional Pedestrian Access, Primary Street (min required for each Street Level Dwelling Unit)  USES  Permitted Primary Uses  Street Level Active Uses (min % of Primary Street frontage meeting Build-To requirement)	120'  80' - See Section 8.9.6.4  65% / 15'  na  70% - See Section 8.9.6.4  65% / 15'  na  60% /  Entra  Dwelling Unit Entrance  D-CPV-R  All permitted Primary	na na 65% / 15' Ction 8.9.5.4  15% 25%  40% Annce Le with Entry Feature  D-CPV-C  Uses shall be allowed wilding form	
J	Tower Floor Plate Separation above 5 stories and 70' (D-CPV-R) or above 8 stories and 110' (D-CPV-C) (min)  Tower Floor Plate Separation Alternative (min)  Upper Story Setback above 5 stories and 70' (min % of zone lot width/min setback)  Upper Story Setback above 8 stories and 110' (min % of zone lot width/min setback)  Limitation on Visible Parking Above Street Level (min % of Primary Street-facing Zone Lot Width)  INCREMENTAL MASS REDUCTION FOR LOTS > 25,000 SF  Incremental Mass Reduction for Stories 1-5  Incremental Mass Reduction for Stories 6-8  STREET LEVEL ACTIVATION  Street Level Transparency, Primary Street (min for non-residential/min for residential-only buildings)  Pedestrian Access, Primary Street  Additional Pedestrian Access, Primary Street (min required for each Street Level Dwelling Unit)  USES  Permitted Primary Uses	120'  80' - See Section 8.9.6.4  65% / 15'  na  70% - See Section 8.9.6.4  65% / 15'  na  60% /  Entra  Dwelling Unit Entrance  D-CPV-R  All permitted Primary within this but	na na 65% / 15′ ction 8.9.5.4  15% 25%  40% ance te with Entry Feature  D-CPV-C  Uses shall be allowed ailding form ection 8.9.5.1	

 $See \ Sections \ 8.9.5, 8.9.6, and \ 8.10.1 \ for \ Supplemental \ Design \ Standards, Design \ Standard \ Alternatives, and \ Design \ Standard \ Exceptions$ 



#### C. Allowance

The Zoning Administrator may approve an alternative Tower Floor Plate Linear Dimension that does not meet the specific requirements set forth in the building form tables, up to the maximum dimension listed in the Tower Floor Plate Linear Dimension Alternative, where the alternative is found to meet the design standards and guidelines for Tower Floor Plate Linear Dimension in the Downtown Urban Design Standards and Guidelines.

#### 8.9.6.4 Tower Floor Plate Separation Alternative in D-CPV-R and D-CPV-C Zone Districts

#### A. Intent

To allow a flexible alternative in special circumstances for creative designs that do not meet the specific Tower Floor Plate Separation requirements set forth in the building form tables.

#### **B.** Applicability

This Section 8.9.6.4 applies to the Tower Floor Plate Separation minimum above 5 stories/70 feet in the Point Tower building form in the D-CPV-R zone district and Tower Floor Plate Separation minimum above 8 stories/110 feet in the Standard Tower building forms in the D-CPV-C zone district.

#### C. Allowance

The Zoning Administrator may approve an alternative Tower Floor Plate Separation that does not meet the specific spacing requirements set forth in the building form tables, up to the minimum separation listed in the Tower Floor Plate Separation Alternative, where the alternative is found to meet the design standards and guidelines for Tower Floor Plate Separation in the Downtown Urban Design Standards and Guidelines.

BUILDING FEATURES	ZONE DIS- TRICTS	THE AGGRE- GATE SHALL NOT EXCEED 33-1/3 PER- CENT OF THE AREA OF THE SUPPORTING ROOF	SHALL BE SET BACK FROM THE PERIMETER OF THE BUILDING A MINIMUM OF ONE FOOT HORIZONTALLY FOR EVERY ONE FOOT OF VERTICAL HEIGHT	MAY EXCEED MAXIMUM HEIGHT IN FEET BY:	MAY EXCEED MAXIMUM HEIGHT IN STORIES BY:	MAY PROJECT THROUGH THE BULK PLANE	MAY ENCROACH INTO THE UPPER STORY SETBACK
Roof Overhangs, gutters, and downspouts, each extending no more than 3-feet measured perpendicular from the exterior face of the Exterior Wall to the furthest edge of the projection	All D- Zone Districts	No	No	Any distance when attached to a feature that meets the definition of a Story	Not applicable	Any distance	Any distance
Unoccupied spires, towers, flagpoles, antennas, chimneys, flues and vents	All D- Zone Districts	No	No	28′	Not applicable	Any distance	Any distance
Unoccupied cooling towers and enclosures for tanks	All D- Zone Districts	No	Yes	28′	Not applicable	Not allowed	Not allowed
Unoccupied elevator penthouses, stair enclosures, and enclosed or unenclosed mechanical equipment including vertical or sloped screen walls for such equipment	All D- Zone Districts	Yes	Yes, from the perimeter of the portion of the building facing the Primary Street or Side Street.  Yes, from the perimeter of the portion of the building facing the zone lot line adjacent to a Protected District.  No, all others.	28'	1 story	Not allowed	Not allowed
Elevator lobbies	All D- Zone Districts	Yes	Yes	28′	1 story	Not allowed	Not allowed
Open Structures	All D- Zone Districts	Yes	Yes	28′	Not applicable	Not allowed	Not allowed
Parapet Wall and/or Safety Railing	All D- Zone Districts	No	No	Any distance	Not applicable	Not allowed	5'
Flush-mounted solar panels	All D- Zone Districts	No	No	Any distance	Not applicable	Any distance	Any distance
Evaporative coolers	All D- Zone Districts	No	Yes	Any distance	Not applicable	Any distance	Not Allowed
Accessory water tanks	All D- Zone Districts	No	Yes	28′	Not applicable	Any distance	Not Allowed
Pedestrian bridge	All D- Zone Districts	Not appli- cable	Not applicable	28′	Any number	Any distance	Any distance

### 8.10.1.2 Setback Exception - Parkway

#### A. Intent

To promote compatible building character along Parkways, when Parkway setbacks are more restrictive than this Code's setbacks.

#### B. Standard

In all D- zone districts, where a zone lot has street frontage on a Parkway designated under D.R.M.C., Chapter 49, the greater of the following street setbacks shall apply:



- 1. The street setback required by the applicable building form standards in this Code; or
- 2. The required Parkway setback established under D.R.M.C., Chapter 49.

### 8.10.1.3 Required Build-To Exceptions in D-GT, D-AS-12+, D-AS-20+, D-CPV-T, D-CPV-R, and D-CPV-C Zone Districts

#### A. Civic, Public & Institutional Uses

#### 1. Intent

To accommodate signature entrance architecture, gathering spaces, plazas, or community amenities along the front facades of structures containing civic, public and institutional uses.

#### 2. Standard

Structures containing one or more uses in the Civic, Public & Institutional Use Classification are not required to meet the Primary Street Build-To standards.

### 8.10.1.4 Upper Story Setback Encroachments in D-GT, D-AS-12+, D-AS-20+, D-CPV-T, D-CPV-R, and D-CPV-C Zone Districts

#### A. Intent

To allow minor elements which add to the architectural character of buildings to encroach into a Primary Street upper story setback while maintaining an open and unobstructed minimum upper story setback space.

#### B. Applicability

This Section 8.10.1.4 applies to all primary building forms within D-GT, D-AS-12+, D-AS-20+, D-CPV-T, D-CPV-R, and D-CPV-C Zone Districts.

#### C. Standard

- 1. In D-AS-12+ and D-AS-20+ Zone Districts, Exterior Balconies may encroach into a Primary Street upper story setback up to 2 feet.
- 2. In D-GT, D-CPV-T, D-CPV-R, and D-CPV-C Zone Districts, Exterior Balconies may encroach into a Primary Street upper story setback up to 5 feet.

### 8.10.1.5 Setback Exceptions - Architectural, Site, Service & Utility Elements in D-GT, D-CPV-T, D-CPV-R. and D-CPV-C Zone Districts

#### A. Intent

To allow minor elements to encroach into a setback while maintaining an open and unobstructed minimum setback.

#### B. Standard

Except as specifically allowed below, Setbacks specified in the applicable Building Form tables shall be open and unobstructed.

#### C. Exceptions

The following Structures or portions of Structures are permitted to encroach into the Setbacks subject to the limitations in the tables below. No portion of a Structure that encroaches into the Setbacks shall extend into a required Setback beyond the maximum Setback encroachment distance specified in the tables below, as measured perpendicular to the respective Zone Lot line. Where more than one Setback encroachment is allowed for the same Structure or portion of a Structure, the permitted Setback encroachment distances shall not be cumulative.

#### 1. Architectural Elements

To allow for minor elements which add to the architectural character of buildings, while maintaining an open and unobstructed setback.

	ZONE DISTRICTS	BUILDING FORMS	PRIMARY STREET
Belt Courses, sills, lintels, pilasters, pediments, cornices	All D-GT and D-CPV-T/R/C Zone Districts	All building forms	1.5' Cornices only: 3'
Intent: To allow common, minor decorative elements which are integral to a building.		imary Street Setback Encro	Belt Course  Not to Scale. Illustrative Only.
	ZONE DISTRICTS	BUILDING FORMS	PRIMARY STREET
Canopies providing cover to an entrance:  •The width shall be no greater than 25% of the width of the face of the building or 20′, whichever is less; and  •Shall be open on three sides.	All D-GT and D-CPV-T/R/C Zone Districts	All building forms	Any distance
Intent: Provide protection from the weather for pedestrians entering the building and define street entrances to the building.		ARY STREET	Permitted permitted permitted permitted sold set back Set back Street Not to Scale. Illustrative Only.

	ZONE DISTRICTS	BUILDING FORMS	PRIMARY STREET
Gutters, Downspouts and Roof Overhangs	All D-GT and D-CPV-T/R/C Zone Districts	All building forms	3′
Intent: To allow features of structures intended to repel weather  Illustrative only	Primary Street Setback	×1	Allowed Not to Scale. Illustrative Only.
	ZONE DISTRICTS	BUILDING FORMS	PRIMARY STREET
Unenclosed Porches, Decks, Patios, Exterior Balconies, Stoops, and above-grade stairways at the Street Level:  • May be covered;  • All sides shall be at least 50% open except for any side abutting a building facade or fire wall.	All D-GT and D-CPV-T/R/C Zone Districts	All building forms	6' and minimum of 1' between right-of-way and first riser of above- grade stairway
Intent: To promote elements which provide for street activation and human scale.	Primary Street Setback	STREET	Allowed Encroachment Encroachment Not to Scale. Illustrative Only.

	ZONE	BUILDING	PRIMARY STREET
Projecting Windows:  • Shall be a minimum of 1.5' above finished floor;  • Shall not extend floor to ceiling; and • No individual projection shall be more than 10' in horizontal length at the opening along the face of the building.	All D-GT and D-CPV-T/R/C Zone Districts	All building forms	1.5'
Intent: To allow for improved interior daylighting.	Primary Street Setback  PRIMARY	× 1 sic	Allowed Rocroachment SIDE STREET  Not to Scale. Illustrative Only.
Shading devices: Projections from Exterior Walls intended to control light entering through windows or doors.  • Horizontal shading devices shall include	ZONE DISTRICTS	BUILDING FORMS	PRIMARY STREET  Horizontal shading devices: 5'
awnings, horizontal sunshades, and other shading devices projecting in a horizontal plane  • All other shading devices shall include vertical sunshades, vertical screens and combination horizontal/vertical sunshades ("eggcrate" sunshades)  • Vertical screens and combination horizontal/vertical sunshades ("eggcrate" sunshades) shall be at least 50% open	All D-GT and D-CPV-T/R/C Zone Districts	All building forms	All other shading devices: 1.5'
Intent: To allow for elements either integral or attached to a building which control entering light  Horizontal Sunshade  Vertical Sunshades  Vertical Screen	Primary Street Setback	PRINCIPAL AND AND ASSET	Allowed Sole Sole Sole Sole Sole Sole Sole Sole

#### 2. Site Elements

To allow for minor screening and parking elements while maintaining an open and unobstructed setback.

	ZONE DISTRICTS	BUILDING FORMS	PRIMARY STREET
Fences and Walls	See Art	icle 10, Divisio	n 10.5 Landscaping, Fences, Walls and Screening
Surface Parking			Not Allowed
	ZONE DISTRICTS	BUILDING FORMS	PRIMARY STREET
Drive or Driveway	All D-GT and D-CPV-T/R/C Zone Districts	All building forms	Any distance
Intent: To allow a Drive or Driveway to access an Off-Street Parking Area, but restrict the location where it is impactful due to proximity to adjacent properties.	Rear Setback	ALLEY Side Setback	Side Setback Side Setback Side Setback Side Setback Side Setback Side Street Setback Setback
Illustrative only	Primary Street Setback		Allowed Encroachment PRIMARY STREET  Not to Scale. Illustrative Only.

\*Exception: A Drive or Driveway may encroach any distance into a Side Interior setback where:

- •The Side Interior setback Abuts a public Alley;
- •Other public right-of-way, or an easement for public access Abutting a public Alley; or
- Where a shared access agreement allows the Drive or Driveway to provide shared access to more than one Abutting Zone Lot.

Where a shared access agreement allows the	• Where a shared access agreement allows the Drive of Driveway to provide shared access to more than one Abutting Zone Lot.							
	ZONE DISTRICTS	BUILDING FORMS	PRIMARY STREET					
Flatwork providing pedestrian access to entrances and buildings:	All D-GT and D-CPV-T/R/C Zone Districts	All building forms	Any distance					
Intent: To provide pedestrian access to entrances and buildings, but restrict coverage and width to ensure adequate openness		Side Setback	Side Setback Side Setback Side Setback Side Setback Side Street Setback					
	Rear Setback	Allow	ed Allowed Encroachment					
	Primary Street Setback		Allowed Allowed Encroachment					
Illustrative only			PRIMARY STREET Not to Scale. Illustrative Only.					

#### **Service & Utility Elements**

To allow for minor service and utility elements while maintaining an open and unobstructed setback.

	ZONE DISTRICTS	BUILDING FORMS	PRIMARY STREET
Barrier-free access structures providing access to existing buildings, when no alternative location is available.  • Setback encroachments for barrier-free access structures are only allowed for expansions, enlargements, and alterations to existing buildings.	All D-GT and D-CPV-T/R/C Zone Districts	All building forms	Any distance
Intent: To provide flexibility in the location of barrier-free access to existing buildings.			Rear Setback
	Primary Street Setback		
Illustrative only	PRIMARY	Encroachment	Side Seddad Side Street
,		'ent	Not to Scale. Illustrative Only.

	1	1	
	ZONE DISTRICTS	BUILDING FORMS	PRIMARY STREET
Bomb shelter or fallout shelter entrances not more than 2-feet above grade; Bomb shelter or fallout shelter vents not more than 3-feet above grade	All D-GT and D-CPV-T/R/C Zone Districts	All building forms	Any distance
Intent: To allow for functional siting.			
	ZONE DISTRICTS	BUILDING FORMS	PRIMARY STREET
Chimneys originally designed and constructed to enclose fireboxes, smoke chambers, and flues serving wood-burning fireplaces and not exceeding 6-feet in width	All D-GT and D-CPV-T/R/C Zone Districts	All building forms	Any distance
Intent: To allow for functional siting.			
	ZONE DISTRICTS	BUILDING FORMS	PRIMARY STREET
Enclosed structure that is below the original grade and completely underground, of any setback, except as otherwise restricted by this Code	All D-GT and D-CPV-T/R/C Zone Districts	All building forms	Any distance
not disrupt the streetscape.	Primary Street Setback	Encroachme PRIMARY STREET	Not to Scale. Illustrative Only.
	ZONE DISTRICTS	BUILDING FORMS	PRIMARY STREET
Gas and electric meters	All D-GT and D-CPV-T/R/C Zone Districts	All building forms	1.5′
Intent: To allow for functional siting.	Primary Str. Setback  PRIMARY  PRIMARY	Encroachment	Allowed SIDE STREET Rear Setback  Not to Scale. Illustrative Only.

	ZONE	BUILDING	PRIMARY STREET
Emergency egress, when required by Denver Fire Code, such as fire escapes, fire escape ladders, and outside stairways, including landing(s) which do not exceed the minimum required dimensions for a landing as defined in the Denver Building And Fire Code and excluding above-grade walkways	All D-GT and D-CPV-T/R/C Zone Districts	All building forms	5′
Intent: To provide for egress from a building only for emergency purposes	PRIMARY STREET	Side Setback	Allowed Encroachment  Not to Scale. Illustrative Only.
	ZONE	BUILDING	PRIMARY STREET
	DISTRICTS	EODMS	
Pedestrian Bridge where the encroachment is necessary to complete a connection for a continuous, publicly accessible pedestrian/bicycle route provided the Department of Transportation and Infrastructure ("DOTI") has approved a right-of-way encumbrance.	All D-GT and D-CPV-T/R/C Zone Districts	All building forms	Any distance

	ZONE	BUILDING	
	DISTRICTS	FORMS	PRIMARY STREET
Retaining structures for window wells and below grade areas, (1) shall not extend more than 6-inches above grade; and (2) shall not exceed 6-feet in width as measured parallel to the exterior walls of the structure served	All D-GT and D-CPV-T/R/C Zone Districts	All building forms	4'
Intent: To allow for openings to below-grade spaces			
	ZONE DISTRICTS	BUILDING FORMS	PRIMARY STREET
Retaining structures for window wells and below grade areas for exits, exit discharges, and emergency escape and rescue openings required by the Denver Building and Fire Code,  (1) shall not extend more than 6-inches above grade; and  (2) shall not exceed 6-feet in width as measured parallel to the exterior walls of the structure served; and  (3) shall not exceed 4-feet in width as measured perpendicular to the exterior walls of the structure served; and  (4) shall not exceed the minimum number of exits or emergency escape and rescue openings required by the Denver Building and Fire Code	All D-GT and D-CPV-T/R/C Zone Districts	All building forms	Any distance
Intent: To allow for minimum means of egress components and minimum emergency escape and rescue openings required for life-safety			
	ZONE DISTRICTS	BUILDING FORMS	PRIMARY STREET
Utility pedestals, transformers or other similar equipment, excluding mechanical equipment:  •Shall not exceed 3' in height.	All D-GT and D-CPV-T/R/C Zone Districts	All building forms	Any distance
Intent: To allow for functional siting.	Primary Street Setback  PRIMARY 57	REET	Allowed  Side Setback  Allowed  Encroachment  Encroachment

	ZONE DISTRICTS	BUILDING FORMS	PRIMARY STREET
Wall-mounted fixtures, wiring, conduit, piping, and vents integral to conventional mechanical, electrical, plumbing, and fire protection systems  (1) not otherwise identified as an allowed setback encroachment; and  (2) serving permitted uses on the zone lot; and  (3) projecting no more than 18-inches from the exterior face of the exterior wall  Including but not limited to electrical panelboards, controllers, sensors, meters, drains, hosebibs, hydrants, fire department connections, sprinklers, alarms, dryer vents, bathroom vents, furnace vents, radon exhaust fans, lighting fixtures, and similar minor utility features approved by the Zoning Administrator	All D-GT and D-CPV-T/R/C Zone Districts	All building forms	Any distance

# DIVISION 8.11 USES AND MINIMUM/MAXIMUM PARKING REQUIREMENTS

#### **SECTION 8.11.1 APPLICABILITY**

- 8.11.1.1 This Division 8.11 sets forth the land uses permitted, the required zoning procedure, and the minimum/maximum parking requirements in all the Downtown Neighborhood Context zone districts with the exception of the D-LD zone district (see Section 8.4.1.4).
- 8.11.1.2 See Section 8.3.1.5 for more information on vehicle and bicycle parking in the D-C, D-TD and D-CV zone districts.
- 8.11.1.3 Maximum parking requirements apply only in the D-CPV-T, D-CPV-R and D-CPV-C zone districts as set forth in Section 8.11.5.
- 8.11.1.4 Note that the D-C, D-TD, D-CV, D-GT, D-AS-12+, D-AS-20+, D-CPV-T, D-CPV-R and D-CPV-C zone districts have no minimum off-street vehicle parking requirement.
- 8.11.1.5 Uses not listed are prohibited, unless the Zoning Administrator specifically permits the unlisted use according to Section 12.4.6, Code Interpretations and Determination of Unlisted Uses.
- 8.11.1.6 For number of primary and accessory uses allowed per Zone Lot, see Section 1.2.3.5, Number of Uses and Structures Allowed per Zone Lot.

#### SECTION 8.11.2 ORGANIZATION OF USE & MINIMUM PARKING TABLE

#### 8.11.2.1 Organized by Primary, Accessory and Temporary Uses

The Use and Minimum Parking Table first presents all primary uses, then all accessory uses, and finally all temporary uses. Primary uses are arranged hierarchically within the table by use classification, category of primary uses, and then by specific use type. Accessory uses are organized by whether such use is accessory to a primary residential use or to a primary nonresidential use. Temporary uses are presented alphabetically ordered in the last division of the table.

#### 8.11.2.2 Primary Use Classifications, Categories & Specific Use Types

#### A. Primary Use Classifications

All primary land uses in the Use and Minimum Parking Table are organized into one of the following five general land use classifications:

- 1. Residential Uses
- 2. Civic, Public & Institutional Uses
- 3. Commercial Sales, Service & Repair Uses
- 4. Industrial, Manufacturing & Wholesale Uses
- 5. Agriculture

#### B. Primary Use Categories & Specific Use Types

Primary uses are further organized into use categories and specific use types listed under each general primary land use classification. The Use and Minimum Parking Table is organized into the above five general land use classifications, use categories and specific use types.

#### C. Classifications & Categories Are Mutually Exclusive

The general land use classifications and use categories listed in the Use and Minimum Parking Table are intended to be mutually exclusive; that is, a use classified into one use category, such as "lodging accommodations," cannot be classified in a different use category, such as "congregate living," unless otherwise expressly allowed by this Code.

means that the ZPIN zoning procedure will apply, unless the applicable use limitation specifies the ZPSE zoning procedure is triggered (e.g., by proximity to a Protected District).

#### 8.11.3.4 Enclosure of Uses

All primary, accessory and temporary uses must be established, operated and maintained within a Completely Enclosed Structure, unless otherwise specifically allowed by this Code. The Use and Parking Tables in Articles 3-9 indicate when a use may be established, operated or maintained outside a Completely Enclosed Structure by including an asterisk "\*" next to the specific use type. For example, the asterisk following the "Telecommunication Tower\*" use type in the tables indicates that a telecommunication tower land use need not be enclosed.

# SECTION 8.11.4 DISTRICT SPECIFIC STANDARDS (USE & MINIMUM PARKING TABLE)

USE CATEGORY	SPECIFIC USE TYPE D-C, D-TD, D-CV, D-GT, D-AS-12+/20+, D-CPV-T/R/C Districts have no minimum vehicle parking requirement. D-CPV-T/R/C maximum vehicle parking requirements are provided in Section 8.11.5. D-C, D-TD, D-CV bicycle parking requirements are pro- vided in Section 8.3.1.5. D-LD vehicle parking requirements are provided in Section 8.4.1.4.  • Vehicle Parking Reqmt: # spaces per unit of measure- ment • Bicycle Parking Reqmt: # spaces per unit of measure- ment (% Required Spaces in Enclosed Facility /% Required Spaces in Fixed Facility)	D-C	D-TD	D-LD	D-CV	D-GT D-AS	D-AS-12+ D-AS-20+ D-CPV-T D-CPV-R D-CPV-C	APPLICABLE USE LIMITATIONS
RESIDENTIAL PR	IMARY USE CLASSIFICATION							
	Dwelling, Single Unit  • No Parking Requirements	L-ZP	L-ZP	L-ZP	NP	L-ZP	L-ZP	§11.2.6
	Dwelling, Two Unit  • D-AS Districts - Vehicle: 0.75/unit  • Bicycle: No requirement	L-ZP	L-ZP	L-ZP	NP	L-ZP	L-ZP	§11.2.6
Household Living	Dwelling, Multi-Unit  • D-AS Districts - Vehicle: 0.75/unit  • D-GT, D-AS, & D-AS-12+/20+ Districts - Bicycle: 1/2 units (80/20)  • D-CPV-T/R/C Districts - Bicycle: 1.1/unit (80/20)	L-ZP	L-ZP	L-ZP	NP	L-ZP	L-ZP	§11.2.6
	Dwelling, Live / Work  • D-AS Districts - Vehicle: 0.75/unit  • D-GT, D-AS, & D-AS-12+/20+ Districts - Bicycle: 1/2 units (80/20)  • D-CPV-T/R/C Districts - Bicycle: 1.1/unit (80/20)	L-ZP	L-ZP	L-ZP	NP	L-ZP	L-ZP	§ 11.2.4; §11.2.6
	Residential Care, Type 1  • D-AS Districts - Vehicle: No requirement • Bicycle: 1/8,000 sf GFA (80/20)	L/L-ZP	L/L-ZP	L/L-ZP	L/L-ZP	L/L-ZP	L/L-ZP	§11.2.7; §11.2.8
Residential Care	Residential Care, Type 2  • D-AS Districts - Vehicle: No requirement  • Bicycle: 1/8,000 sf GFA (80/20)	L-ZP	L-ZP	L-ZP	L-ZP	L-ZP	L-ZP	§11.2.7; §11.2.9
Residential Care	Residential Care, Type 3  • D-AS Districts - Vehicle: No Requirement • Bicycle: 1/8,000 sf GFA (80/20)	L-ZPCIM	L-ZPCIM	L-ZPCIM	L-ZPCIM	L-ZPCIM	L-ZPCIM	§11.2.7; §11.2.10
	Residential Care, Type 4  • D-AS Districts - Vehicle: No Requirement • Bicycle: 1/8,000 sf GFA (80/20)	L-ZPCIM	L-ZPCIM	L-ZPCIM	L-ZPCIM	L-ZPCIM	L-ZPCIM	§11.2.7; §11.2.11
Congregate Living	All Types  • D-AS Districts - Vehicle: .25/1,000 sf GFA • Bicycle: 1/8,000 sf GFA (80/20)	P-ZP	P-ZP	P-ZP	P-ZP	P-ZP	P-ZP	

USE CATEGORY	SPECIFIC USE TYPE D-C, D-TD, D-CV, D-GT, D-AS-12+/20+, D-CPV-T/R/C Districts have no minimum vehicle parking requirement. D-CPV-T/R/C maximum vehicle parking requirements are provided in Section 8.11.5. D-C, D-TD, D-CV bicycle parking requirements are provided in Section 8.3.1.5. D-LD vehicle parking requirements are provided in Section 8.4.1.4.  • Vehicle Parking Reqmt: # spaces per unit of measurement • Bicycle Parking Reqmt: # spaces per unit of measurement (% Required Spaces in Enclosed Facility /% Required Spaces in Fixed Facility)	D-C	D-TD	D-LD	D-CV	D-GT D-AS	D-AS-12+ D-AS-20+ D-CPV-T D-CPV-R D-CPV-C	APPLICABLE USE LIMITATIONS
CIVIC, PUBLIC &	INSTITUTIONAL PRIMARY USE CLASSIFICATION							
Basic Utilities	Utility, Major Impact*  •D-AS Districts - Vehicle: .5 / 1,000 s.f. GFA  •D-GT, D-AS, D-AS-12+/20+ & D-CPV-T/R/C Districts - Bicycle: No requirement	L-ZPSE	L-ZPSE	L-ZPSE	L-ZPSE	L-ZPSE	L-ZPSE	§ 11.3.1
basic Offitties	Utility, Minor Impact*  •-D-AS Districts - Vehicle: .5 / 1,000 s.f. GFA  • D-GT, D-AS, D-AS-12+/20+ & D-CPV-T/R/C Districts - Bicycle: No requirement	L-ZP	L-ZP	L-ZP	L-ZP	L-ZP	L-ZP	§ 11.3.2
	Community Center*  •No Parking Requirements	L-ZP	L-ZP	L-ZP	L-ZP	L-ZP	L-ZP	§ 11.3.3
	Day Care Center  • D-AS Districts - Vehicle: 1/1,000 s.f. GFA  • D-GT, D-AS, & D-AS-12+/20+ Districts - Bicycle: 1/10,000 s.f. GFA (0/100)  • D-CPV-T/R/C Districts - Bicycle: 1/5,000 s.f. GFA (0/100)	P-ZP	P-ZP	P-ZP	P-ZP	P-ZP	P-ZP	
	Postal Facility, Neighborhood  •D-AS Districts - Vehicle: 1.25/1,000 s.f. GFA  •D-GT, D-AS, & D-AS-12+/20+ Districts - Bicycle: 1/7,500 s.f. GFA (20/80)  •D-CPV-T/R/C Districts - Bicycle: 1/4,000 s.f. GFA (20/80)	P-ZP	P-ZP	P-ZP	P-ZP	P-ZP	P-ZP	
Community/ Public Services	Postal Processing Center  • D-AS Districts - Vehicle: 1/1,000 s.f. GFA  • D-GT, D-AS, & D-AS-12+/20+ Districts - Bicycle: 1/7,500 s.f. GFA (20/80)  • D-CPV-T/R/C Districts - Bicycle: 1/4,000 s.f. GFA (20/80)	P-ZP	P-ZP	P-ZP	NP	P-ZP	P-ZP	
	Public Safety Facility  • D-AS Districts - Vehicle: 1/1,000 s.f. GFA  • D-GT, D-AS, & D-AS-12+/20+ Districts - Bicycle: 1/10,000 s.f. GFA (0/100)  • D-CPV-T/R/C Districts - Bicycle: 1/5,000 s.f. GFA (0/100)	P-ZP	P-ZP	P-ZP	P-ZP	P-ZP	P-ZP	
	Hospital	P-ZP	P-ZP	NP	NP	NP	D-AS- 12+/20+ & D-CPV- T/R: NP D-CPV-C: P-ZP	
	Correctional Institution	NP	NP	NP	NP	NP	NP	

	ZPSE = Subject to Zoning Permit with Special Exception Review	WITEI	THO ZF, ZF C	11VI, ZF 11V, ZF	JE IISLEU – NO	Zoning Permit	required	
USE CATEGORY	SPECIFIC USE TYPE D-C, D-TD, D-CV, D-GT, D-AS-12+/20+, D-CPV-T/R/C Districts have no minimum vehicle parking requirement. D-CPV-T/R/C maximum vehicle parking requirements are provided in Section 8.11.5. D-C, D-TD, D-CV bicycle parking requirements are provided in Section 8.3.1.5. D-LD vehicle parking requirements are provided in Section 8.4.1.4.						D. 45.40	APPLICABLE USE LIMITATIONS
	<ul> <li>Vehicle Parking Reqmt: # spaces per unit of measurement</li> <li>Bicycle Parking Reqmt: # spaces per unit of measurement (% Required Spaces in Enclosed Facility /% Required Spaces in Fixed Facility)</li> </ul>	D-C	D-TD	D-LD	D-CV	D-GT D-AS	D-AS-12+ D-AS-20+ D-CPV-T D-CPV-R D-CPV-C	
	Cemetery*	NP	NP	NP	NP	NP	NP	
Cultural/Special	Library  •D-AS Districts - Vehicle: 1/1,000 s.f. GFA  •D-GT, D-AS, & D-AS-12+/20+ Districts - Bicycle: 1/10,000 s.f. GFA (0/100)  •D-CPV-T/R/C Districts - Bicycle: 1/5,000 s.f. GFA (0/100)	P-ZP	P-ZP	P-ZP	P-ZP	P-ZP	P-ZP	
Purpose/Public Parks & Open Space	Museum  •D-AS Districts - Vehicle: 1/1,000 s.f. GFA  •D-GT, D-AS, & D-AS-12+/20+ Districts - Bicycle: 1/10,000 s.f. GFA (0/100)  •D-CPV-T/R/C Districts - Bicycle: 1/5,000 s.f. GFA (0/100)	P-ZP	P-ZP	P-ZP	P-ZP	P-ZP	P-ZP	
	City Park*	NP	NP	NP	NP	NP	NP	
	Open Space - Conservation* •No Parking Requirements	P-ZP	P-ZP	P-ZP	P-ZP	P-ZP	P-ZP	
	Elementary or Secondary School  • D-AS Districts - Vehicle- Elementary: 1/1,000 s.f. GFA  • D-GT, D-AS, & D-AS-12+/20+ Districts - Bicycle-Elementary: 1/10,000 s.f. GFA (0/100)  • D-CPV-T/R/C Districts - Bicycle-Elementary: 1/5,000 s.f. GFA (0/100)  • D-AS Districts - Vehicle-Secondary: 1/1,000 s.f. GFA  • D-GT, D-AS, D-AS-12+/20+ & D-CPV-T/R/C Districts - Bicycle-Secondary: 1/5,000 s.f. GFA (0/100)	L-ZP	L-ZP	L-ZP	L-ZP	L-ZP	L-ZP	§ 11.3.8
Education	University or College  •D-AS Districts - Vehicle: 1/1,000 s.f. GFA  •D-GT, D-AS, & D-AS-12+/20+ Districts - Bicycle: 1/10,000 s.f. GFA (0/100)  •D-CPV-T/R/C Districts - Bicycle: 1/5,000 s.f. GFA (0/100)	L-ZP	L-ZP	L-ZP	L-ZP	L-ZP	L-ZP	§ 11.3.8; § 11.3.8
	Vocational or Professional School  •D-AS Districts - Vehicle: 1/1,000 s.f. GFA  •D-GT, D-AS, & D-AS-12+/20+ Districts - Bicycle: 1/10,000 s.f. GFA (0/100)  •D-CPV-T/R/C Districts - Bicycle: 1/5,000 s.f. GFA (0/100)	L-ZP	L-ZP	L-ZP	L-ZP	L-ZP	L-ZP	§ 11.3.8
Public and Religious Assembly	All Types •No Parking Requirements	P-ZP	P-ZP	P-ZP	P-ZP	P-ZP	P-ZP	
COMMERCIAL SA	ALES, SERVICES, & REPAIR PRIMARY USE CLASSIFICATION							
Adult Business	All Types	NP	NP	NP	NP	NP	NP	See Section 9.4.4, Use Overlay Districts, for adult business use allowance in the UO-1 District.

	ZPSE = Subject to Zoning Permit with Special Exception Review	When	no ZP, ZPC	IM, ZPIN, ZP	PSE listed = No	Zoning Permit	required	
USE CATEGORY	SPECIFIC USE TYPE D-C, D-TD, D-CV, D-GT, D-AS-12+/20+, D-CPV-T/R/C Districts have no minimum vehicle parking requirement. D-CPV-T/R/C maximum vehicle parking requirements are provided in Section 8.11.5. D-C, D-TD, D-CV bicycle parking requirements are provided in Section 8.3.1.5. D-LD vehicle parking requirements are provided in Section 8.4.1.4.  • Vehicle Parking Reqmt: # spaces per unit of measurement • Bicycle Parking Reqmt: # spaces per unit of measurement (% Required Spaces in Enclosed Facility /% Required					D-GT	D-AS-12+ D-AS-20+ D-CPV-T D-CPV-R	APPLICABLE USE LIMITATIONS
	Spaces in Fixed Facility)	D-C	D-TD	D-LD	D-CV	D-AS	D-CPV-C	
	Arts, Recreation and Entertainment Services, Indoor  • D-AS Districts - Vehicle - Artist Studio: 0.3/1000 sf GFA  • D-AS Districts - Vehicle - All Others: 1.25/ 1,000 s.f. GFA  • D-GT, D-AS, & D-AS-12+/20+ Districts - Bicycle: 1/7,500 s.f. GFA (20/80)  • D-CPV-T/R/C Districts - Bicycle: 1/4,000 s.f. GFA (20/80)	P-ZP	P-ZP	P-ZP	P-ZP	P-ZP	P-ZP	
Arts, Recreation & Entertainment	Arts, Recreation and Entertainment Services, Outdoor*  •D-AS Districts - Vehicle: 1.25/1,000 s.f. GFA  •D-GT, D-AS, & D-AS-12+/20+ Districts - Bicycle: 1/7,500 s.f. GFA (20/80)  •D-CPV-T/R/C Districts - Bicycle: 1/4,000 s.f. GFA (20/80)	L-ZP	L-ZP	L-ZPIN	L-ZPIN	L-ZPIN	L-ZPIN	§ 11.4.3
	Event Space with Alternate Parking and Loading*  • Vehicle: No requirement  • Bicycle: No requirement	NP	NP	NP	NP	NP	NP	
	Sports and/or Entertainment Arena or Stadium*	NP	NP	NP	NP	NP	D-AS- 12+/20+ & D-CPV- T/R: NP D-CPV-C: P-ZP	
Nonresidential Us	es in Existing Business Structures In Residential Zones		<u> </u>	No	t Applicable	<u>'</u>	'	
Parking of	Parking, Garage  • No Parking Requirements	L-ZP	L-ZP	NP	NP	L-ZP/ZPIN	P-ZP	§ 11.4.7
Vehicles	Parking, Surface*  •No Parking Requirements	L-ZP	L-ZP	NP	NP	D-GT: L-ZPIN D-AS: P-ZPIN	NP	§ 11.4.8
Eating & Drink- ing Establish- ments	All Types  •D-AS Districts - Vehicle: 2.5/ 1,000 s.f. GFA  •D-GT, D-AS, D-AS-12+/20+ & D-CPV-T/R/C Districts - Bicycle: 1/1,000 s.f. GFA (0/100)	P-ZP	P-ZP	P-ZP	P-ZP	P-ZP	P-ZP	
Lodging Accom-	Bed and Breakfast Lodging  • D-AS Districts - Vehicle - MS only: 2/ 1,000 s.f. GFA  • D-AS Districts - Vehicle: 0.875/guest room or unit  • D-GT, D-AS, D-AS-12+/20+, & D-CPV-T/R/C Districts - Bicycle: 1/7,500 s.f. GFA (20/80)	P-ZP	P-ZP	P-ZP	NP	P-ZPIN	P-ZP	
modations	Lodging Accommodations, All Others  • D-AS Districts - Vehicle: 0.875/guest room or unit  • D-GT, D-AS, D-AS-12+/20+, & D-CPV-T/R/C Districts - Bicycle: 1/7,500 s.f. GFA (20/80)	P-ZP	P-ZP	P-ZP	NP	P-ZPIN	P-ZP	
Office	Dental / Medical Office or Clinic  • D-AS Districts - Vehicle: 1.25/ 1,000 s.f. GFA  • D-GT, D-AS, & D-AS-12+/20+ Districts - Bicycle: 1/7,500 s.f. GFA (20/80)  • D-CPV-T/R/C Districts - Bicycle: 1/4,000 s.f. GFA (20/80)	L-ZP	L-ZP	L-ZP	NP	L-ZP	L-ZP	§11.4.10
	Office, All Others  • D-AS Districts - Vehicle: 1.25/ 1,000 s.f. GFA  • D-GT, D-AS, & D-AS-12+/20+ Districts - Bicycle: 1/7,500 s.f. GFA (20/80)  • D-CPV-T/R/C Districts - Bicycle: 1/4,000 s.f. GFA (20/80)	P-ZP	P-ZP	P-ZP	P-ZP	P-ZP	P-ZP	

	ZPSE = Subject to Zoning Permit with Special Exception Review	Wher	n no ZP, ZPC	IM, ZPIN, ZP	SE listed = No	Zoning Permit	required	
USE CATEGORY	SPECIFIC USE TYPE D-C, D-TD, D-CV, D-GT, D-AS-12+/20+, D-CPV-T/R/C Districts have no minimum vehicle parking requirement. D-CPV-T/R/C maximum vehicle parking requirements are provided in Section 8.11.5. D-C, D-TD, D-CV bicycle parking requirements are provided in Section 8.3.1.5. D-LD vehicle parking requirements are provided in Section 8.4.1.4.  • Vehicle Parking Reqmt: # spaces per unit of measurement • Bicycle Parking Reqmt: # spaces per unit of measurement (% Required Spaces in Enclosed Facility /% Required Spaces in Fixed Facility)	D-C	D-TD	D-LD	D-CV	D-GT D-AS	D-AS-12+ D-AS-20+ D-CPV-T D-CPV-R D-CPV-C	APPLICABLE USE LIMITATIONS
Retail Sales, Service & Repair	Animal Sales and Services, Household Pets Only  •D-AS Districts - Vehicle: 1.25/ 1,000 s.f. GFA  •D-GT, D-AS, & D-AS-12+/20+ Districts - Bicycle: 1/7,500 s.f. GFA (20/80)  •D-CPV-T/R/C Districts - Bicycle: 1/4,000 s.f. GFA (20/80)	L-ZP	L-ZP	L-ZP	NP	L-ZP	L-ZP	§11.4.12
(Not Includ- ing Vehicle or	Animal Sales and Services, All Others  No Parking Requirements	P-ZP	P-ZP	NP	NP	NP	NP	
Equipment Sales, Service & Repair)	Food Sales or Market  •D-AS Districts - Vehicle: 1.25/1,000 s.f. GFA  •D-GT, D-AS, & D-AS-12+/20+ Districts - Bicycle: 1/7,500 s.f. GFA (20/80)  •D-CPV-T/R/C Districts - Bicycle: 1/4,000 s.f. GFA (20/80)	P-ZP	P-ZP	P-ZP	P-ZP	P-ZP	P-ZP	
Retail Sales, Service & Repair	Pawn Shop  •D-AS Districts - Vehicle: 1.25/1,000 s.f. GFA  •D-GT, D-AS, & D-AS-12+/20+ Districts - Bicycle: 1/7,500 s.f. GFA (20/80)  •D-CPV-T/R/C Districts - Bicycle: 1/4,000 s.f. GFA (20/80)	L-ZP	L-ZP	NP	NP	L-ZPIN	L-ZPIN	§11.4.15
(Not Includ-	Retail Sales, Service & Repair Outdoor*	NP	NP	NP	NP	NP	NP	
ing Vehicle or Equipment	Retail Sales, Service & Repair - Firearms Sales	NP	NP	NP	NP	NP	NP	
Sales, Service & Repair)	Retail Sales, Service & Repair, All Others  •D-AS Districts - Vehicle: 1.25/1,000 s.f. GFA  •D-GT, D-AS, & D-AS-12+/20+ Districts - Bicycle: 1/7,500 s.f. GFA (20/80)  •D-CPV-T/R/C Districts - Bicycle: 1/4,000 s.f. GFA (20/80)	P-ZP	P-ZP	P-ZP	NP	P-ZP	P-ZP	
	Automobile Emissions Inspection Facility  •D-AS Districts - Vehicle: .5/ 1,000 s.f. GFA  •D-GT, D-AS, D-AS-12+/20+ & D-CPV-T/R/C Districts - Bicycle: No requirement	L-ZP	L-ZP	NP	NP	L-ZP	NP	§ 11.4.17
Vehicle / Equip- ment Sales,	Automobile Services, Light  •D-AS Districts - Vehicle: .5/ 1,000 s.f. GFA  •D-GT, D-AS, D-AS-12+/20+ & D-CPV-T/R/C Districts - Bicycle: No requirement	NP	NP	NP	NP	L-ZPIN	L-ZP	§11.4.18; §11.4.19
Rentals, Service & Repair	Automobile Services, Heavy	NP	NP	NP	NP	NP	NP	
	Automobile / Motorcycle / Light Truck Sales, Rentals, Leasing; Pawn Lot or Vehicle Auctioneer*  •D-AS Districts - Vehicle: .5/ 1,000 s.f. GFA  •D-GT, D-AS, D-AS-12+/20+ & D-CPV-T/R/C Districts - Bicycle: No requirement	L-ZP	L-ZP	L-ZP	NP	L-ZPIN	L-ZP	§11.4.21
	Heavy Vehicle/ Equipment Sales, Rentals & Service*	NP	NP	NP	NP	NP	NP	

	ZPSE = Subject to Zoning Permit with Special Exception Review	when no ZP, ZPCIM, ZPIN, ZPSE listed = No Zoning Permit required						
USE CATEGORY	SPECIFIC USE TYPE D-C, D-TD, D-CV, D-GT, D-AS-12+/20+, D-CPV-T/R/C Districts have no minimum vehicle parking requirement. D-CPV-T/R/C maximum vehicle parking requirements are provided in Section 8.11.5. D-C, D-TD, D-CV bicycle parking requirements are provided in Section 8.3.1.5. D-LD vehicle parking requirements are provided in Section 8.4.1.4.  • Vehicle Parking Reqmt: # spaces per unit of measurement • Bicycle Parking Reqmt: # spaces per unit of measurement (% Required Spaces in Enclosed Facility /% Required					D-GT	D-AS-12+ D-AS-20+ D-CPV-T D-CPV-R	APPLICABLE USE LIMITATIONS
	Spaces in Fixed Facility)	D-C	D-TD	D-LD	D-CV	D-AS	D-CPV-C	
INDUSTRIAL, MA	ANUFACTURING & WHOLESALE PRIMARY USE CLASSIFICATION							
	Antennas Not Attached to a Tower* •No Parking Requirements	L-ZP	L-ZP	L-ZP	L-ZP	L-ZP	L-ZP	§11.5.2
Communica-	Communication Services  •D-AS Districts - Vehicle: .5/ 1,000 s.f. GFA  •D-GT, D-AS, D-AS-12+/20+ & D-CPV-T/R/C Districts - Bicycle: No requirement	L-ZP	L-ZP	L-ZP	L-ZP	L-ZP	L-ZP	§11.5.1
tions and Information	Telecommunications Towers*  • No Parking Requirements	L-ZP/ ZPIN/ ZPSE	L-ZP/ ZPIN/ ZPSE	L-ZP/ ZPIN/ ZPSE	L-ZP/ZPIN/ ZPSE	L-ZP/ZPIN/ ZPSE	L-ZP/ ZPIN/ ZPSE	§11.5.2
	Telecommunications Tower - Alternative Structure* •No Parking Requirements	L-ZP/ ZPIN	L-ZP/ ZPIN	L-ZP/ ZPIN	L-ZP/ZPIN	L-ZP/ZPIN	L-ZP/ZPIN	§11.5.2
	Telecommunication Facilities All Others* •No Parking Requirements	L-ZPIN	L-ZPIN	L-ZPIN	L-ZPIN	L-ZPIN	L-ZPIN	§11.5.2
	Contractors, Special Trade - General  •D-AS Districts - Vehicle: .5/ 1,000 s.f. GFA  •Bicycle: No requirement	L-ZP	L-ZP	L-ZP	NP	L-ZP	L-ZP	§11.5.3
Industrial Ser- vices	Contractors, Special Trade - Heavy/ Contractor Yard*	NP	NP	NP	NP	NP	NP	
	Food Preparation and Sales, Commercial  •D-AS Districts - Vehicle: .5 / 1,000 s.f. GFA  •Bicycle: No requirement	L-ZP	L-ZP	L-ZP	NP	L-ZP	L-ZP	§ 11.5.5
Industrial Ser-	Laboratory, Research, Development and Technological Services  •D-AS Districts - Vehicle: .5 / 1,000 s.f. GFA  •Bicycle: No requirement	L-ZP	L-ZP	L-ZP	NP	L-ZP	L-ZP	§11.5.6
vices	Service/Repair, Commercial  •D-AS Districts - Vehicle: .5 / 1,000 s.f. GFA  •Bicycle: No requirement	L -ZP	L -ZP	L -ZP	NP	L -ZP	L-ZP	§11.5.7
	Manufacturing, Fabrication & Assembly Custom  •D-AS Districts - Vehicle: .5 / 1,000 s.f. GFA  •Bicycle: No requirement	L-ZP	L-ZP	L-ZP	NP	L-ZP	L-ZP	§11.5.8
Manufacturing and Production	Manufacturing, Fabrication & Assembly General  •D-AS Districts - Vehicle: .5 / 1,000 s.f. GFA  •Bicycle: No requirement	L-ZP/ ZPSE	L-ZP/ ZPSE	L-ZPIN/ ZPSE	NP	L-ZPIN/ZPSE	L-ZP/ZPSE	§11.5.9
	Manufacturing, Fabrication & Assembly Heavy	NP	NP	NP	NP	NP	NP	
Mining & Extrac-	Oil, Gas Production, Drilling*	NP	NP	NP	NP	NP	NP	
tion and Energy	Sand or Gravel Quarry*	NP	NP	NP	NP	NP	NP	
Producing Sys- tems	Wind Energy Conversion Systems* •No Parking Requirements	L-ZP	L-ZP	L-ZP	L-ZP	L-ZP	L-ZP	§11.5.13

	ZPSE = Subject to Zoning Permit with Special Exception Review	Wher	no ZP, ZPC	IM, ZPIN, ZP	SE listed = No	Zoning Permit	required	
USE CATEGORY	SPECIFIC USE TYPE D-C, D-TD, D-CV, D-GT, D-AS-12+/20+, D-CPV-T/R/C Districts have no minimum vehicle parking requirement. D-CPV-T/R/C maximum vehicle parking requirements are provided in Section 8.11.5. D-C, D-TD, D-CV bicycle parking requirements are provided in Section 8.3.1.5. D-LD vehicle parking requirements are provided in Section 8.4.1.4.							APPLICABLE USE LIMITATIONS
	<ul> <li>Vehicle Parking Reqmt: # spaces per unit of measurement</li> <li>Bicycle Parking Reqmt: # spaces per unit of measurement (% Required Spaces in Enclosed Facility /% Required</li> </ul>					D-GT	D-AS-12+ D-AS-20+ D-CPV-T D-CPV-R	
	Spaces in Fixed Facility)	D-C	D-TD	D-LD	D-CV	D-AS	D-CPV-C	
	Airport*	NP	NP	NP	NP	NP	NP	
	Helipad, Helistop, Heliport*  •No Parking Requirements	L-ZP	L-ZP	NP	L-ZP	L-ZP/ZPSE	L-ZP	§11.5.14
	Railroad Facilities*  •D-AS Districts - Vehicle: .5 /1,000 s.f. GFA  •Bicycle: No requirement	L-ZP	L-ZP	NP	L-ZP	L-ZP	NP	§11.5.14.2
Transportation Facilities	Railway Right-of-Way* •No Parking Requirements	P-ZP	P-ZP	P-ZP	P-ZP	P-ZP	P-ZP	
	Terminal, Station or Service Facility for Passenger Transit System  •D-AS Districts - Vehicle: .5/1,000 s.f. GFA  •Bicycle: No requirement	P-ZP	P-ZP	P-ZP	P-ZP	P-ZP	P-ZP	
	Terminal, Freight, Air Courier Services  •D-AS Districts - Vehicle: .5 /1,000 s.f. GFA  •Bicycle: No requirement	L-ZP	L-ZP	L-ZP	L-ZP	L-ZPIN	NP	§ 11.5.17
	Automobile Parts Recycling Business*	NP	NP	NP	NP	NP	NP	
	Junkyard*	NP	NP	NP	NP	NP	NP	
Waste Related	Recycling Center	NP	NP	NP	NP	NP	NP	
Services	Recycling Collection Station	NP	NP	NP	NP	NP	NP	
	Recycling Plant, Scrap Processor	NP	NP	NP	NP	NP	NP	
	Solid Waste Facility	NP	NP	NP	NP	NP	NP	
	Automobile Towing Service Storage Yard*	NP	NP	NP	NP	NP	NP	
	Mini-storage Facility  •D-AS Districts - Vehicle: 0.1/1,000 s.f. GFA  •Bicycle: No requirement	L -ZP	L -ZP	L -ZP	NP	L-ZP	L-ZP	§11.5.23
Wholesale, Storage, Warehouse & Distribution	Vehicle Storage, Commercial*  •D-AS Districts - Vehicle: .5/1,000 s.f. GFA  •Bicycle: No requirement	L-ZP/ ZPSE	L-ZP/ ZPSE	L-ZP/ ZPSE	L-ZP/ZPSE	L-ZP/ZPSE	L-ZP/ZPSE	§ 11.5.24
	Wholesale Trade or Storage, General	NP	NP	NP	NP	NP	NP	
	Wholesale Trade or Storage, Light  • D-AS Districts - Vehicle: .5 /1,000 s.f. GFA  • Bicycle: No requirement	P -ZP	P -ZP	P -ZP	NP	P -ZP	L-ZP/ ZPIN/ ZPSE	§ 11.5.26
AGRICULTURE PI	RIMARY USE CLASSIFICATION							
	Aquaculture*	NP	NP	NP	NP	NP	NP	
	Garden, Urban*  • D-AS Districts - Vehicle: .5/1,000 s.f. GFA  • Bicycle: No requirement	L-ZP	L-ZP	L-ZP	L-ZP	L-ZP	L-ZP	§ 11.6.2
Agriculture	Husbandry, Animal*	NP	NP	NP	NP	NP	NP	
	Husbandry, Plant*	NP	NP	NP	NP	NP	NP	
	Plant Nursery  •D-AS Districts - Vehicle: .5/1,000 s.f. GFA  •Bicycle: No requirement	L-ZP	L-ZP	L-ZP	L-ZP	L-ZP	L-ZP	§ 11.6.5

	ZPSE = Subject to Zoning Permit with Special Exception Review	vvnen	no ZP, ZPCI	IM, ZPIN, ZP	'SE listea = No	Zoning Permit	required	
USE CATEGORY	SPECIFIC USE TYPE D-C, D-TD, D-CV, D-GT, D-AS-12+/20+, D-CPV-T/R/C Districts have no minimum vehicle parking requirement. D-CPV-T/R/C maximum vehicle parking requirements are provided in Section 8.11.5. D-C, D-TD, D-CV bicycle parking requirements are provided in Section 8.3.1.5. D-LD vehicle parking requirements are provided in Section 8.4.1.4.  • Vehicle Parking Reqmt: # spaces per unit of measurement  • Bicycle Parking Reqmt: # spaces per unit of measurement (% Required Spaces in Enclosed Facility /% Required Spaces in Fixed Facility)	D-C	D-TD	D-LD	D-CV	D-GT D-AS	D-AS-12+ D-AS-20+ D-CPV-T D-CPV-R D-CPV-C	APPLICABLE USE LIMITATIONS
ACCESSORY TO F	PRIMARY RESIDENTIAL USES USE CLASSIFICATION							
	Unlisted Accessory Uses		L	- Applicabl	e to all Zone D	Districts		§11.7
	Accessory Dwelling Unit	L-ZP	L-ZP	L-ZP	NP	L-ZP	L-ZP	§11.7; §11.8.2
	Domestic Employee	L	L	L	NP	L	L	§11.7.1; §11.8.3
	Garden*	L	L	L	NP	L	L	§11.7; §11.8.4
Accessory to Pri- mary Residential Uses	Keeping of Household Animals*	L/L- ZPIN	L/L-ZPIN	L/L-ZPIN	NP	L/L-ZPIN	L/L-ZPIN	§11.7; §11.8.5
(Parking is Not	Keeping and Off-Street Parking of Vehicles, Motorcycles, Trailers & Recreational Vehicles*	L	L	L	NP	L	L	§11.7; §10.9
Required for Accessory Uses	Kennel or Exercise Run*	L	L	L	NP	L	L	§11.7; §11.8.6
Unless Spe- cifically Stated in	Limited Commercial Sales, Services Accessory to Multi-Unit Dwelling Use		§11.7; §11.8.7					
this Table or in an	Outdoor Storage, Residential*	L	L	L	L	L	L	§11.7; §11.8.8
Applicable Use Limitation)	Second Kitchen Accessory to Single Unit Dwelling Use	L-ZP	L-ZP	L-ZP	NP	L-ZP	L-ZP	§11.7; §11.8.9
Limitation	Short-term Rental	L	L	L	NP	L	L	§11.7; §11.8.10
	Vehicle Storage, Repair and Maintenance*	L	L	L	NP	L	L	§11.7; §10.9
	Wind Energy Conversion Systems*		Not Ap	pplicable - S	ee Permitted I	Primary Uses		
	Yard or Garage Sales*	L	L	L	NP	L	L	§11.7; §11.8.11
HOME OCCUPAT	IONS ACCESSORY TO PRIMARY RESIDENTIAL USES USE CLASSIF	ICATION						
Home Occupa-	Child Care Home, Large	L-ZPIN	L-ZPIN	L-ZPIN	NP	L-ZPIN	L-ZPIN	§11.9; §11.9.3
tions Accessory to a Primary Resi-	All Other Types	L-ZP	L-ZP	L-ZP	NP	L-ZP	L-ZP	§11.9; §11.9.4
dential Use (Parking is Not Required for Home Occupa- tions Unless Spe- cifically Stated in this Table or in an Applicable Use Limitation)	Unlisted Home Occupations	L-ZPIN	L-ZPIN	L-ZPIN	NP	L-ZPIN	L-ZPIN	§11.9; §11.9.5

	ZPSE = Subject to Zoning Permit with Special Exception Review	When	no ZP, ZPC	IM, ZPIN, ZP	SE listed = No	Zoning Permit	required	
USE CATEGORY	SPECIFIC USE TYPE D-C, D-TD, D-CV, D-GT, D-AS-12+/20+, D-CPV-T/R/C Districts have no minimum vehicle parking requirement. D-CPV-T/R/C maximum vehicle parking requirements are provided in Section 8.11.5. D-C, D-TD, D-CV bicycle parking requirements are provided in Section 8.3.1.5. D-LD vehicle parking requirements are provided in Section 8.4.1.4.  • Vehicle Parking Reqmt: # spaces per unit of measurement • Bicycle Parking Reqmt: # spaces per unit of measurement (% Required Spaces in Enclosed Facility /% Required Spaces in Fixed Facility)	D-C	D-TD	D-LD	D-CV	D-GT D-AS	D-AS-12+ D-AS-20+ D-CPV-T D-CPV-R D-CPV-C	APPLICABLE USE LIMITATIONS
ACCESSORY TO F	PRIMARY NONRESIDENTIAL USES USE CLASSIFICATION							
	Unlisted Accessory Uses		L	Applicabl	le to all Zone D	Districts		§11.7; §11.10.1
	Amusement Devices Accessory to Eating/Drinking Establishments, College/University and Theater Uses	L-ZP	L-ZP	L-ZP	L-ZP	L-ZP	L-ZP	§11.7; §11.10.2
	Automobile Rental Services Accessory to Certain Retail Uses*		icable - See Primary Use		NP	Not Applic Permitted Pr		
	Book or gift store; media recording and production facilities accessory to public libraries, museums, places of religious assembly, colleges or universities	L	L	L	L	L	L	§11.7; §11.10.4
	Car Wash Bay Accessory to Automobile Services	NP	NP	NP	NP	NP	NP	
	College accessory to a Place for Religious Assembly	L	L	L	L	L	L	§11.7; §11.10.6
	Conference Facilities Accessory to Hotel Use	L	L	L	L	L	L	§11.7; §11.10.7
Accessory to	Drive Through Facility Accessory to Eating/Drinking Establishments and to Retail Sales, Service, and Repair Uses*	NP	NP	NP	NP	L-ZP	NP	§11.7; §11.10.8
Primary Nonresi-	Emergency Vehicle Access Point	NP	NP	NP	NP	NP/L-ZPSE	NP	§11.7; §11.10.9
dential Uses	Garden*	L	L	L	L	L	L	§11.7; §11.10.10
(Parking is Not Required for Ac- cessory Uses Un- less Specifically	Keeping of Animals	L/ L-ZP/ L-ZPIN	L/ L-ZP/ L-ZPIN	L/ L-ZP/ L-ZPIN	L/ L-ZP/ L-ZPIN	L/ L-ZP/ L-ZPIN	L/L-ZP/L- ZPIN	§11.7; § 11.10.11
Stated in this Table or in an	Limited Commercial Sales, Services	L	L	L	L	L	L	§11.7; §11.10.12
Applicable Use Limitation)	Nonresidential Uses in Existing Business Structures In Residential Zones - Accessory Uses			No	t Applicable			
	Occasional Sales, Services Accessory to Places of Religious Assembly*	L	L	L	L	L	L	§11.7; §11.10.12
	Outdoor Eating and Serving Area Accessory to Eating/Drinking Establishment Use*	L-ZP	L-ZP	L-ZP	L-ZP	L-ZP	L-ZP	§11.7; §11.10.13
	Outdoor Entertainment Accessory to an Eating/Drinking Establishment Use*	L-ZPIN/ ZPSE	L-ZPIN/ ZPSE	L-ZPIN/ ZPSE	L-ZPIN/ ZPSE	L-ZPIN/ZPSE	L-ZPIN/ ZPSE	§11.7; §11.10.14
	Outdoor Retail Sale and Display*	L-ZP/ ZPSE	L-ZP/ ZPSE	L-ZP/ ZPSE	L-ZP/ZPSE	L-ZP/ZPSE	L-ZP/ZPSE	§11.7; §11.10.15
	Outdoor Storage, General*	NP	NP	NP	NP	NP	NP	
	Outdoor Storage, Limited*	L	L	L	L	L	L	§11.7; §11.10.17
	Rental or Sales of Adult Material Accessory to a Permitted Bookstore Retail Sales Use	L	L	L	L	L	L	§11.7; §11.10.18

USE CATEGORY	SPECIFIC USE TYPE D-C, D-TD, D-CV, D-GT, D-AS-12+/20+, D-CPV-T/R/C Districts have no minimum vehicle parking requirement. D-CPV-T/R/C maximum vehicle parking requirements are provided in Section 8.11.5. D-C, D-TD, D-CV bicycle parking requirements are provided in Section 8.3.1.5. D-LD vehicle parking requirements are provided in Section 8.4.1.4.  • Vehicle Parking Reqmt: # spaces per unit of measurement • Bicycle Parking Reqmt: # spaces per unit of measurement (% Required Spaces in Enclosed Facility /% Required Spaces in Fixed Facility)	D-C	D-TD	D-LD	D-CV	D-GT D-AS	D-AS-12+ D-AS-20+ D-CPV-T D-CPV-R D-CPV-C	APPLICABLE USE LIMITATIONS
TEMPORARY US	E CLASSIFICATION							
	Unlisted Temporary Uses		L	- Applicabl	e to all Zone D	Districts		§11.11.1
	Ambulance Service - Temporary		Not Ap	pplicable - S	ee Permitted F	Primary Uses		§11.11.2
	Amusement / Entertainment - Temporary*	NP	NP	NP	NP	NP	NP	
	Bazaar, Carnival, Circus or Special Event*	L-ZP	L-ZP	L-ZP	L-ZP	L-ZP	L-ZP	§11.11.4
	Building or yard for construction materials*	L-ZP	L-ZP	L-ZP	L-ZP	L-ZP	L-ZP	§11.11.5
Temporary Uses	Concrete, Asphalt, and Rock Crushing Facility*	L-ZP	L-ZP	L-ZP	L-ZP	L-ZP	L-ZP	§11.11.6
	Fence for Demolition or Construction Work	L-ZP	L-ZP	L-ZP	L-ZP	L-ZP	L-ZP	§11.11.7
(Parking is Not	Health Care Center	P-ZP	P-ZP	P-ZP	P-ZP	P-ZP	L-ZP	§11.11.8
Required for Temporary	Noncommercial Concrete Batching Plant*	L-ZP	L-ZP	L-ZP	L-ZP	L-ZP	L-ZP	§11.11.9
Uses Unless Spe-	Outdoor Retail Sales - Pedestrian / Transit Mall*	L-ZP	L-ZP	L-ZP	NP	NP	L-ZP	§11.11.10
cifically Stated	Outdoor Retail Sales*	NP	NP	NP	NP	NP	NP	
in this Table or in an Applicable	Outdoor Sales, Seasonal*	L-ZP	L-ZP	L-ZP	L-ZP	L-ZP	L-ZP	§11.11.12
Use Limitation)	Parking Lot Designated for a Special Event*	L-ZP	L-ZP	L-ZP	L-ZP	L-ZP	L-ZP	§11.11.13
	Retail Food Establishment, Mobile*	L-ZP	L-ZP	L-ZP	NP	NP	L-ZP	§11.11.14
	Temporary Construction Office	L-ZP	L-ZP	L-ZP	L-ZP	L-ZP	L-ZP	§11.11.15
	Temporary Office - Real Estate Sales	L-ZP	L-ZP	L-ZP	L-ZP	L-ZP	L-ZP	§11.11.16
	Temporary Tiny Home Village	L-ZPCIM	L-ZPCIM	L-ZPCIM	L-ZPCIM	L-ZPCIM	L-ZPCIM	§11.11.17
	Tent for Religious Services	NP	NP	NP	NP	NP	NP	

#### B. Description of Qualifying Uses

These provisions shall apply to large facilities located on a zone lot in a Mixed Use Commercial Zone District or in a nonresidential zone district. Such facilities must have a minimum ground floor area of 50,000 square feet, or a minimum zone lot area of 100,000 square feet. They may consist of 1 or more buildings but the site must consist of contiguous zone lots. Street or alleys do not destroy the contiguity of adjacent zone lots for the purpose of this Section 10.10.3.3.

#### C. Process to Establish Comprehensive Sign Plan

#### 1. Plan Submittal

The following items and evidence shall be submitted to the Zoning Administrator to explain a proposed comprehensive sign plan for a facility:

- a. A site plan or improvement survey of the facility drawn to scale showing existing and proposed buildings, Off-Street Parking Areas, landscaped areas, drainage swales, detention ponds, adjoining streets and alleys.
- b. Scaled drawings showing the elevations of existing and proposed buildings and structures that may support proposed signage.
- c. Design descriptions of all signs including allowable sign shapes, size of typography, lighting, exposed structures, colors, and materials, and any information on the frequency of changeable graphics.
- d. All information on sign location shall also be provided: wall elevations drawn to scale showing locations of wall, window, projecting and roof signs, and site plans drawn to scale showing allowable locations and heights of ground signs;
- e. Calculations of sign area and number.

#### 2. Notice

The Zoning Administrator shall see that the notices are placed on the property by the applicant no later than 15 days after receipt of the complete application for the proposed plan. The Zoning Administrator shall also send notice of the proposed plan to the neighborhood organizations which are registered pursuant to the provisions of Article III, Chapter 12 of the Revised Municipal Code and whose boundaries are within 3,000 feet of the boundary line of the zone lot of the large facility. The Zoning Administrator shall also send notices to the city council members in whose district the large facility is located and to the at large council members. Such notice shall require that written comments be submitted to the Zoning Administrator by those persons having a concern with respect to the proposal within 30 days of the date of notification. If the facility site falls within a district designated for preservation or the area of a structure designated for preservation pursuant to the provisions of D.R.M.C., Chapter 30 (Landmark Preservation), the Zoning Administrator shall notify the landmark approving authority regarding the proposal. Such notice shall require that the landmark approving authority provide a written recommendation, based on adopted standards, policies, and guidelines, to the Planning Board and Zoning Administrator, as set forth in D.R.M.C., Chapter 30 (Landmark Preservation).

### 3. Review by the Downtown Design Advisory Board in D-GT, D-AS-12+, D-AS-20+, D-CPV-T, D-CPV-R, and D-CPV-C Zone Districts

- a. The Downtown Design Advisory Board shall review comprehensive sign plans proposed for large facilities located on Zone Lots within the D-GT, D-AS-12+, D-AS-20+, D-CPV-T, D-CPV-R, or D-CPV-C Zone Districts according to the criteria listed below and the Downtown Urban Design Standards and Guidelines.
- b. The Downtown Design Advisory Board shall provide a recommendation for denial, approval, or approval with conditions to the Zoning Administrator.



#### 10.10.15.14 Other Permitted Signs

Signs described and regulated by Section 10.10.3.2.E, signs giving parking or traffic directions, and inflatables and balloons and/or streamers/pennants as described and regulated by Section 10.10.3.2.I, need not be included in the district sign plan. However, other signs permitted by Section 10.10.3.2, signs subject to a permit, must be included in the district sign plan.

#### 10.10.15.15 Rules and regulations

The Planning Board has the authority to adopt rules and regulations concerning the review of the district sign plan.

## SECTION 10.10.16 SPECIAL PROVISIONS FOR D-GT, D-AS-12+, D-AS-20+, D-CPV-T, D-CPV-R, AND D-CPV-C

#### 10.10.16.1 General

The provisions of this Section 10.10.16 shall apply to the D-GT, D-AS-12+, D-AS-20+, D-CPV-T, D-CPV-R, and D-CPV-C districts, except that portion of the D-GT district north of 13th Avenue on Broadway and Lincoln Street. The other Sections of this Division 10.10 shall remain in full force and effect in the D-GT, D-AS-12+, D-AS-20+, D-CPV-T, D-CPV-R, and D-CPV-C districts, and there is no requirement that proposed signs be submitted for approval pursuant to this Section. However, an application for a projecting sign may be submitted pursuant to the provisions of this Section, in which case this Section will be applicable with respect to the issuance of sign permits.

#### 10.10.16.2 Purpose

The purpose of this Section is to create the policy for a system of signs that project perpendicular to the face of the wall or building to which they are attached, or at a 45-degree angle to the corner of a building where the user occupies at least part of 2 building frontages.

#### 10.10.16.3 Intent

To accomplish this purpose, it is the intent of this ordinance to encourage and to authorize the use of signs and street graphics which are:

- A. Compatible with and an enhancement of the character of the surrounding district and adjacent architecture when considered in terms of scale, color, materials, lighting levels, and adjoining uses.
- B. Compatible with and an enhancement of the architectural characteristics of the buildings on which they appear when considered in terms of scale, proportion, color, materials and lighting levels.
- C. Appropriate to and expressive of the business or activity for which they are displayed.
- D. Creative in the use of unique 2 and 3 dimensional form, profile, and iconographic representation.
- E. Employ exceptional lighting design and represent exceptional graphic design, including the outstanding use of color, pattern, typography, and materials.
- F. Of high quality, durable materials appropriate to an urban setting.

#### 10.10.16.4 Permitted Maximum Sign Area

The other Sections of this Division 10.10 pertaining to the D-GT, D-AS-12+, D-AS-20+, D-CPV-T, D-CPV-R, and D-CPV-C districts are applicable, and the sign area allowable under this Section shall be deducted from the permitted maximum sign area. For these purposes, a cubic foot of sign or graphic volume is considered to be equivalent to a square foot of sign area.



#### 10.10.16.6 Illumination

Illumination of graphics as defined herein shall be permitted by direct, indirect, neon tube, light-emitting diode (LED), and fluorescent illumination for users with over 20 linear feet of frontage. Users with fewer than 20 linear feet of frontage may have direct external illumination only. The following additional provisions also apply to the illumination of street graphics:

- A. Color of light. Graphics as defined herein may use a variety of illuminated colors.
- B. Fully internally-illuminated plastic sign boxes with internal light sources are prohibited.
- C. Flashing signs are prohibited.
- D. Animated signs are prohibited.

### SECTION 10.10.17 SPECIAL PROVISIONS FOR D-C, D-TD, D-LD, D-CV, AND D-AS

#### 10.10.17.1 General

The provisions of this Section 10.10.17 shall apply to the D-C, D-TD, D-LD, D-CV, and D-AS districts. The other provisions of this Division 10.10 (Signs) shall remain in full force and effect in the D-C, D-TD, D-LD, and D-AS districts, and there is no requirement that proposed signs be submitted for approval pursuant to this Section. However, an application for a sign may be submitted pursuant to the provisions of this Section in which case this Section will be applicable with respect to the issuance of the sign permit.

#### 10.10.17.2 Purpose

The purpose of this Section is to create the policy for a comprehensive and balanced system of signs and street graphics to facilitate the enhancement and improvement of the D-C, D-TD, D-LD, and D-AS districts through the encouragement of urban, innovative signs and street graphics which will aid in the creation of a unique downtown shopping and commercial area, facilitate an easy and pleasant communication between people and their environment and avoid the visual clutter that is potentially harmful to traffic and pedestrian safety, property values, business opportunities, and community appearance. To accomplish these purposes, it is the intent of this Section to encourage and to authorize the use of signs and street graphics which are:

- A. Compatible with and an enhancement of the character of the surrounding district and adjacent architecture when considered in terms of scale, color, materials, lighting levels, and adjoining uses.
- B. Compatible with and an enhancement of the architectural characteristics of the buildings on which they appear when considered in terms of scale, proportion, color, materials and lighting levels.
- C. Appropriate to and expressive of the business or activity for which they are displayed.
- D. Creative in the use of unique 2 and 3 dimensional form, profile, and iconographic representation; employ exceptional lighting design and represent exceptional graphic design, including the outstanding use of color, pattern, typography and materials. Signage which simply maximizes allowable volume in rectangular form is strongly discouraged.
- E. Of high quality, durable materials appropriate to an urban setting.

#### 10.10.17.3 Permitted Maximum Sign Area

The other provisions of this Division 10.10 (Signs) pertaining to the D-C, D-TD, D-LD and D-AS districts are applicable, and the sign area allowable under this Section shall be deducted from the permitted maximum sign area. A cubic foot of sign or graphic volume is considered to be equivalent to a square foot of sign area.



#### 10.10.17.5 Design Review Committee

There is hereby created a separate Design Review Committee for each of the D-C, D-TD, D-LD, and D-AS districts, which shall be composed and comprised as hereinafter set forth, and which shall have the powers and authorities described herein.

- A. Within the D-C, D-TD, and D-AS zone districts, when signage is proposed on a zone lot with landmark designation or located in a landmark district, the Denver Landmark Preservation Commission shall be the Design Review Committee.
- B. Within the D-C and D-TD districts, except as provided by Section 10.10.17.5.A above, the Design Review Committee shall be comprised of 7 members as follows:
  - 1. 1 property owner, who owns property in the D-C or D-TD district;
  - 2. 2 business operators, who operate businesses in the D-C or D-TD district;
  - 3. 1 member of Downtown Denver, Inc., nominated by Downtown Denver, Inc.;
  - 4. 2 design professionals;
  - 5. 1 resident of Denver, with preference given to a resident of the D-C or D-TD district; and
  - 6. The Manager, or his designee, who shall serve as an ex officio member.

Members of the D-C and D-TD Design Review Committee shall be nominated by downtown businesses, residents and property owners in the D-C and D-TD districts and shall be appointed by the mayor. The term of membership on the Design Review Committee is 3 years with initial appointments being of 3 appointees for 1 year terms, 2 appointees for 2 year terms and 2 appointees for 3 year terms.

- C. Within the D-LD district, the Lower Downtown Design Review Board shall comprise the Design Review Committee.
- D. Within the D-AS district, except as provided by Section 10.10.17.5.A above, the planning office staff shall act as the Design Review Committee.
- E. Each Design Review Committee shall meet monthly or within 14 calendar days of a special request.
- F. Authority is hereby expressly granted to the applicable Design Review Committee to review and recommend approval to the Zoning Administrator of applications for signs and street graphics in the applicable district pursuant to the provisions of this Section.

#### **10.10.17.6** Design Review

Applications for sign permits submitted for approval pursuant to the provisions of this Section shall be forwarded to the applicable Design Review Committee by the department of zoning administration. The applicable Design Review Committee shall prepare a recommendation and submit it to the Zoning Administrator. After taking into consideration the recommendation of the applicable Design Review Committee, the Zoning Administrator shall approve or deny the permit, except that the Zoning Administrator may not approve a permit if the Lower Downtown Design Review Board has recommended denial.

#### 10.10.17.7 Review Provisions

- A. The applicable Design Review Committee may recommend approval of a sign permit for single or multiple uses if the sign(s) is compatible with the theme and overall character to be achieved in the area, and the committee shall base its compatibility determination on the following criteria:
  - 1. The relationship of the scale and placement of the sign to the building or premises upon which it is to be displayed.



#### 11.4.8.2 D-C and D-TD Zone Districts

In the D-C and D-TD zone districts, where permitted with limitations:

- A. Surface Parking lots are permitted only if such use was in existence before May 25, 1990, and has been in continuous use as a parking lot since that date, provided, however, that a temporary use properly permitted under the provisions of this Article 11 shall not destroy the continuity of use; or
- B. The Surface Parking lot received a use permit between May 25, 1990, and October 10, 1994, and has been in continuous use as a parking lot since the date of such permit, provided, however, that a temporary use properly permitted under the provisions of Article 11 shall not destroy the continuity of use, and complies with all specifications for use and maintenance contained in Ordinance 140, series of 1986 and Ordinance 270, series of 1990; or
- C. Began operation after October 10, 1994, and meets the following conditions:
  - 1. Such use shall not be located within the area bounded by 14th Street, Colfax Avenue, Broadway Street, 18th Street, and the Larimer Street-Market Street alley; and
  - 2. Such use shall not be located where necessary curb cuts will interfere with pedestrian activity on Larimer Street, Curtis Street, Cleveland Place, or on any street frontage facing a light rail line.

#### 11.4.8.3 D-GT Zone District

In the D-GT zone district, where permitted with limitations, Surface Parking lots constructed after July 1, 1994 shall be permitted according to Section 12.4.2, Zoning Permit Review with Informational Notice, and shall only be approved provided that the following limitations are met:

- A. Such parking lot shall serve a specific, identified business or residential facility that is a permitted use then permitted and operating in the D-GT district.
- B. Any parking lot that is not located on the same zone lot as the use it serves, and that provides amounts of parking beyond those required to meet the minimum parking requirements for such use according to this Article 11 and Division 10.4, Parking and Loading:
  - 1. Shall have some portion of such parking lot located within 200 feet of the zone lot containing the use it serves; and
  - 2. Shall not offer parking to the public in return for a fee; and
  - 3. Shall include signage stating that parking is available only for the specific, identified business or residential facility that it serves and that public parking is not permitted.

#### 11.4.8.4 CMP-H and CMP-EI Zone Districts

In the Campus Hospital CMP-H and CMP-EI zone districts, where permitted with limitations:

- A. Surface parking of vehicles is permitted only to serve a use permitted in the district.
- B. Commercial Surface Parking lots are prohibited.



C. The members of the board shall be appointed by the mayor for a term of three years and shall serve at the pleasure of the mayor. Vacancies shall be filled within 30 days by the mayor from the date on which the vacancy occurs.

#### 12.2.7.2 Review Authority

A. Within the C-CCN zone districts, the Cherry Creek North Design Advisory Board shall review and make recommendations to the Development Review Committee or the Zoning Administrator as specified in adopted rules and regulations, as may be amended from time to time.

#### SECTION 12.2.8 DOWNTOWN DESIGN ADVISORY BOARD

#### 12.2.8.1 Creation

- A. The Downtown Design Advisory Board shall consist of nine members appointed by the Mayor. The nine members shall include individuals from the following categories: four design professionals, including architects, landscape architects, and urban designers, at least one of whom shall be a landscape architect; one owner of property in the downtown area; three residents or community representatives of the downtown area; and one representative of the development/construction industry, including but not limited to engineers, contractors, and developers. All board members must be residents of Denver.
- B. The members of the board shall be appointed by the Mayor for terms of three years and shall serve at the pleasure of the Mayor. Terms of office shall be staggered by making the appointments so that approximately one-third of the members' terms expire each year. Vacancies shall be filled by the mayor within 30 days from the date on which the vacancy occurs.

#### 12.2.8.2 Board Meetings

A. All meetings of the Downtown Design Advisory Board shall be open to the public and allow opportunity for public comment.

#### 12.2.8.3 Review Authority

A. The Downtown Design Advisory Board shall review and make recommendations to the Development Review Committee or Zoning Administrator for all projects submitted for review within the Downtown Golden Triangle (D-GT), Downtown Arapahoe Square 12+ (D-AS-12+), Downtown Arapahoe Square 20+ (D-AS-20+), Downtown Central Platte Valley – Auraria Transition (D-CPV-T), Downtown Central Platte Valley – Auraria River (D-CPV-R), and Downtown Central Platte Valley – Auraria Center (D-CPV-C) zone districts, as specified in adopted rules and regulations, which may be amended from time to time.



#### 12.4.5.3 Permitted Types of Administrative Adjustments

#### A. Administrative Adjustments to Relieve Unnecessary Hardship

The Zoning Administrator may grant administrative adjustments to the following zoning standards shown in the table below, subject to any limitations stated in the table and subject to compliance with the review criteria stated in Section 12.4.5.5:

ZONING STANDARD	STANDARD MAXIMUM ADJUSTMENT "NA" = NOT APPLICABLE OR AVAILABLE					
	Suburban House, Urban House, Duplex, Tandem House and Any Associated Detached Accessory Structure Building Forms Only	All Other Building Forms				
HEIGHT AND BULK STANDARDS:						
1. NON-HISTORIC STRUCTURES						
Maximum height (in stories or feet)	May exceed maximum standards , but the subject building and its elements shall be no taller in feet than a similar building form located	na				
Bulk Plane Dimensions	within the "existing neighborhood" as defined in Section 12.4.7.5.D.2, "Compatibility with Existing Neighborhood." In addition, a height adjustment to a Detached Accessory Dwelling Unit building shall not result in more than 2 stories.	na				
2. HISTORIC STRUCTURES						
<ul><li>Maximum height (in stories or feet)</li><li>Bulk Plane Dimensions</li></ul>	The Zoning Administrator may approve an adjustment that results in a structure taller thar a similar building form located within the existing neighborhood, as defined in Section 12.4.7.5.D.2, "Compatibility with Existing Neighborhood," if the landmark approving autho ity (pursuant to D.R.M.C., Chapter 30, Landmark Preservation) finds specifically that development on the Zone Lot conforming to this Code's height or bulk regulations would have an adverse impact upon the historic character of the individual landmark or the historic district, if a historic district is involved.					
SITING STANDARDS:						
Determination of Primary Street Zone Lot Line(s) on Corner Lots of Oblong Blocks or Square Blocks	Zoning Administrator may designate either or boing streets as a Primary Street Zone Lot Line, providards shall be more compatible with an establishing the same face blocks containing the subject programmer.	ided the resulting street setback stan- ed pattern of street setbacks for buildings				
Minimum zone lot width requirements	5%	5%				
Primary Street Setback	No limit, provided the resulting Primary Street set established pattern of Primary Street setbacks for subject building.					
Side Interior Setback requirements on Zone Lots greater than 30 feet wide up to and including 40 feet wide	No limit when based on a finding of neighbor-hood compatibility (see Section 12.4.7.5.D), provided the adjustment results in a side interior setback no less than 3'.					
Setback requirements, all others, except primary street setback in the C-CCN Zone Districts	10%					
Build-to requirement Adjustment applies only to the min/max range of required build-to (e.g., an adjustment is permitted to the 0' to 5' range, but not to the minimum 70% build-to portion of the standard).	na	Adjustment for irregularly shaped lots only, not to exceed a min/max build-to range of 0' to 15'				

#### 12.4.9.4 Requirements and Limitations After Zoning Permit Issuance

#### A. Expiration and Extensions

- Except as otherwise allowed in subsection A.2. below, a zoning permit with special exception review shall expire 12 months from the date of the Board of Adjustment's decision unless the special exception use begins operating, or a valid building permit is issued.
   Upon a showing of good cause, the Zoning Administrator may extend the permit for the special exception for additional time periods not to exceed a total of 12 additional months.
- 2. If a zoning permit with special exception review is granted upon review and approval of a Site Development Plan according to Section 12.4.3 of this Code, then the zoning permit authorizing construction or a permitted use shall expire at the same time as the approved Site Development Plan.

#### B. Limit on Reapplication for Denied Special Exceptions

No application for a zoning permit with special exception review denied by the Board of Adjustment shall be considered for a period of 1 year from the date of the original denial unless the Zoning Administrator determines that the application contains substantial changes that address the reasons for denial of the application.

#### SECTION 12.4.10 OFFICIAL MAP AMENDMENT (REZONING)

#### 12.4.10.1 Applicability

An official map amendment may be required to correct an error in the map or, because of changed or changing conditions in a particular area or in the city generally, to rezone an area to implement adopted plans, or to change the regulations and restrictions of an area as reasonably necessary to promote the public health, safety or general welfare.

#### 12.4.10.2 Zone Districts Not Available for Rezoning

Except as otherwise provided in Section 9.4.2.1 and Section 12.3.3.9, no land may be rezoned into any zone district not established in this Code. In addition, the following zone districts established in this Code, while mapped on the Official Zoning Map, shall not be applied to any lands after June 25, 2010:

- A. D-AS Downtown Arapahoe Square zone district
- B. 0-1 zone district
- C. Adult Use Overlay District (UO-1)
- D. Billboard Use Overlay District (UO-2)

#### 12.4.10.3 Adjacency and Location Requirements

#### A. Requirements

Official Map amendments for the following zone districts shall meet the following requirements:

- 1. Applications proposed to be zoned to the D-C, D-TD, D-LD, D-CV, D-GT, D-AS-12+, or D-AS-20+ zone districts shall be adjacent to the same zone district sought for the subject property. For the purposes of this provision, adjacency shall not be destroyed by the existence of a dedicated public right-of-way.
- 2. Applications proposed to be zoned to the DIA zone district shall be adjacent to an existing DIA zone district if the application is not initiated by the Manager of Aviation. For the purposes of this provision, adjacency shall not be destroyed by the existence of a dedicated public right-of-way.



#### 12.8.4.3 Determination of Replacement Cost

In determining the replacement cost of any nonconforming structure there shall not be included therein the cost of land or any factors other than the nonconforming structure itself.

#### 12.8.4.4 The Right to Reconstruct Certain Structures

Notwithstanding the provisions of subsections 12.8.4.1, 12.8.4.2, and 12.8.4.3, the right to operate and maintain any of the nonconforming structures listed below shall not be terminated regardless of the amount of damage, destruction or obsolescence; provided, however, that any such reconstructed nonconforming structures shall not be enlarged and/or extended beyond that which existed previously unless the enlargement and/or extension complies with all the provisions of this Code.

- A. A nonconforming structure containing a residential use, congregate living use, or a residential care use located in a Residential Zone District, or
- B. A nonconforming structure located in a C-CCN zone district; or
- C. A structure located in the D-C or D-TD zone district that became a nonconforming structure on October 14, 1994, as a result of (a) changes to the prior B-5 zone district changing the floor area premiums and maximum gross floor area of structures; or (b) the creation of the OD-2, OD-3 and OD-4 overlay districts regarding maximum building height or sunlight preservation requirements; or
- D. A nonconforming structure located in the D-GT zone district; or
- E. A structure located in a Residential Zone District that became a nonconforming structure on June 26, 1998, as a result of the creation the OD-6, OD-7 and OD-8 overlay districts, or
- F. A residential structure located in a SU zone district that became a nonconforming structure July 21, 2008, as a result of the creation of the OD-10 overlay district.

#### 12.8.4.5 Voluntary Demolition

#### A. Intent

This Section 12.8.4.5 intends to accommodate reasonable upgrades and improvements to Nonconforming Structures, including repairs and upgrades that change a structure's Exterior Walls, without triggering full compliance for the structure with the applicable zone district standards. Accordingly, this Section clarifies the general rule and exceptions for when "Voluntary Demolition" requires the Nonconforming Structure to fully comply with all applicable zone district standards.

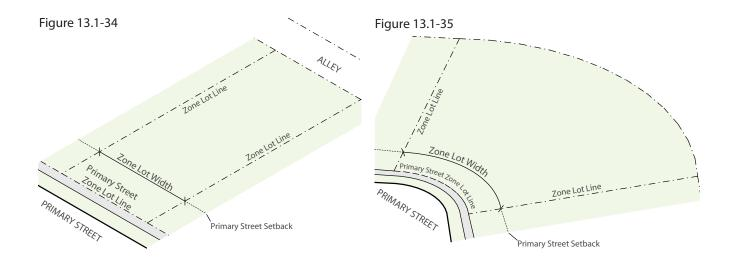
#### B. Applicability

This Section 12.6.3.3 shall apply to:

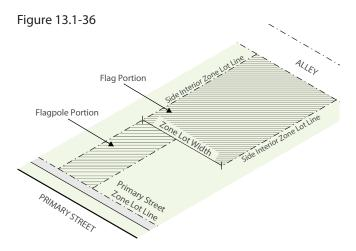
- 1. The Voluntary Demoliton of a Nonconforming Structure, and
- 2. Any proposed alteration to a Nonconforming Structure, where the alteration retains portions of existing, legally-established construction causing the structure to be nonconforming.

The term "Voluntary Demolition or Voluntarily Demolished" is defined in Article 13 of this Code.





For Flag Zone Lots, Zone Lot Width is the distance between the Side Interior Zone
Lot Lines, measured parallel to the Primary Street Zone Lot Line where the narrow
"flagpole" portion ends and the wider "flag" portion begins. See Figure 13.1-36.
The Zoning Administrator shall make all final decisions regarding application of
this Zone Lot width rule of measurement to a Flag Zone Lot.



#### C. Zone Lot Width in the D-GT Zone District and DO-7 Overlay District

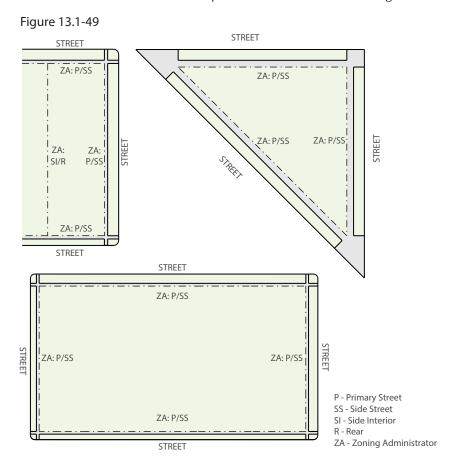
#### 1. Rule of Measurement

In lieu of the rule of measurement set forth in Section 13.1.5.1.B, Zone Lot Width in the D-GT and DO-7 districts shall be the distance between the Zone Lot Lines intersecting the Primary Street Zone Lot Line measured along the Primary Street Zone Lot Line.

- a. For Zone Lots with multiple Primary Street Zone Lot Lines in the D-GT zone district, the Primary Street Zone Lot Line abutting a named street will be used to determine Zone Lot Width. If two Primary Street Zone Lot Lines abut named streets, the street with north-south orientation will be used to determine Zone Lot Width.
- b. For Zone Lots with multiple Primary Street Zone Lot Lines in the DO-7 overlay district, the Primary Street Zone Lot Line with the greatest length will be used to determine Zone Lot Width.

#### G. Zone Lots with Frontage on 3 or More Streets/Full Block

Using the the criteria in Section 13.1.5.4.C, for Corner Zone Lots with frontage on 3 or more streets, including zone lots with full block frontage, the Zoning Administrator shall designate one or more Primary Street Zone Lot Lines, and shall designate the remaining Zone Lot Lines as either Side Interior Zone Lot Lines and/or Rear Zone Lot Lines. See Figure 13.1-49.



13.1.5.4 Determination of Primary Street, Side Interior, and Rear Zone Lot Lines for all C-CCN, D-GT, D-AS-12+, D-AS-20+, D-CPV-T, D-CPV-R, and D-CPV-C Zone Districts

#### A. Intent

To provide a reference of measurement for standards related to form, building placement, and design elements (e.g. Build-to, Setbacks, Transparency) in Cherry Creek North (C-CCN), Downtown Golden Triangle (D-GT), Downtown Arapahoe Square 12+ (D-AS-12+), Downtown Arapahoe Square 20+(D-AS-20+), Downtown Central Platte Valley - Auraria Transition (D-CPV-T), Downtown Central Platte Valley - Auraria River (D-CPV-R), and Downtown Central Platte Valley - Auraria Center (D-CPV-C) zone districts.

#### **B.** General Requirements

Each Zone Lot Line shall have a designation of Primary Street, Side Interior or Rear.

#### C. Criteria for Zoning Administrator Determinations

The Zoning Administrator shall designate a Zone Lot's Side Interior and Rear Zone Lot Lines, as applicable, based on an analysis of:

- 1. Guidance provided in any applicable Infrastructure Master Plan, General Development Plan, regulating plan, and/or Urban Design Standards and Guidelines.
- 2. If criterion C.1 does not apply, then the following criteria shall be used:
  - a. The prevailing building orientation and setback patterns of buildings located on the same Face Block(s) as the subject Zone Lot; and
  - b. Block and lot shape.

#### D. Determining Zone Lot Lines

#### 1. All Zone Lots - Primary Street Zone Lot Lines

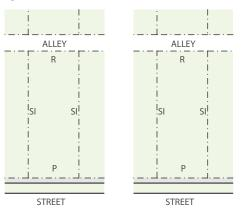
- a. The Zoning Administrator shall designate all Zone Lot Lines abutting a street to be Primary Street Zone Lot Lines.
- b. In D-CPV-R zone districts only, any Zone Lot Line that Abuts, and is roughly parallel to, the South Platte River, or a Street that is Adjacent to the South Platte River shall be designated as a Primary Street Zone Lot Line.
- c. In D-CPV-T, D-CPV-R, and D-CPV-C zone districts only, any Zone Lot Line that Abuts a public park shall be designated as a Primary Street Zone Lot Line.

#### 2. Interior Zone Lots

For interior zone lots in all C-CCN, D-GT, D-AS-12+, D-AS-20+, D-CPV-T, D-CPV-R, and D-CPV-C zone districts:

- a. The Primary Street Zone Lot Line shall be the Zone Lot Line abutting the named or numbered street.
- b. The Rear Zone Lot Line shall be the Zone Lot Line(s) opposite the Primary Street.
- c. The Side Interior Zone Lot Line shall be the remaining Zone Lot Lines.
- d. See Figure 13.1-50.

Figure 13.1-50



P - Primary Street

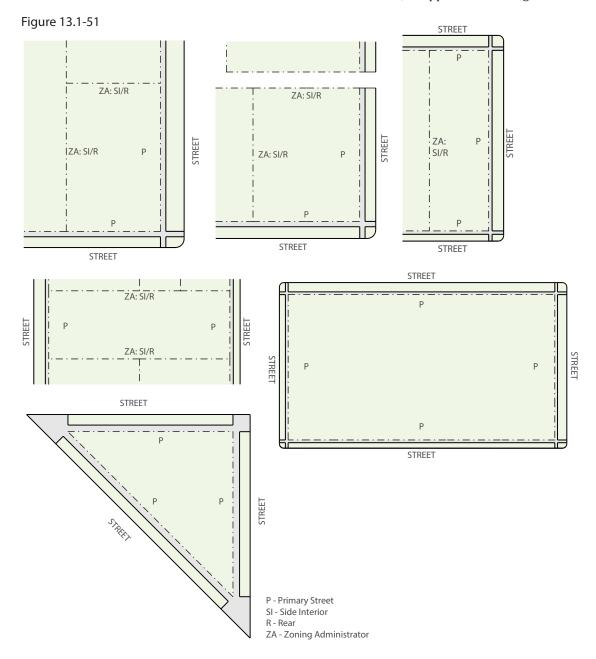
SI - Side Interior

R - Rear

### 3. Corner Zone Lots, Double Frontage Zone Lots, and Zone Lots with Frontage on 3 or More Streets/Full Block

For all Corner Zone Lots, double frontage Zone Lots, and Zone Lots with frontage on 3 or more streets or a full block in all C-CCN, D-GT, D-AS-12+, D-AS-20+, D-CPV-T, D-CPV-R, and D-CPV-C Zone Districts:

- a. All Zone Lot Lines abutting a named or numbered street shall be Primary Street Zone Lot Lines.
- b. Based on the criteria in Section 13.1.5.5.C, the Zoning Administrator shall determine the Side Interior and Rear Zone Lot Lines, as applicable. See Figure 13.1-51.



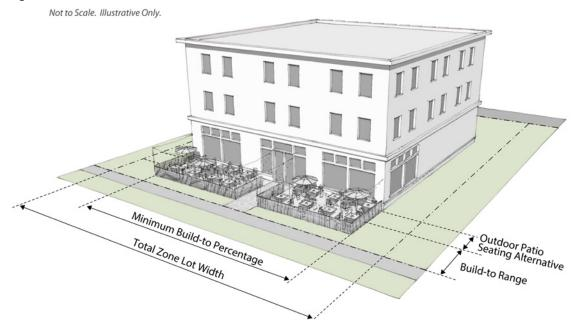
#### E. Build-to Alternative Requirements

Where permitted, the following alternatives may be used singularly or in combination as alternatives to a required build-to minimum percentage standard:

#### 1. Permanent Outdoor Patio Seating

Permanent outdoor patio seating shall be placed between the building and the Primary Street zone lot line. Street Level activation standards shall still apply for portions of the facade behind permanent outdoor patio seating. See Figure 13.1-56.

Figure 13.1-56



#### 2. Private Open Space

Private Open Space shall comply with the following standards:

- a. Private Open Space used as a build-to alternative in any zone district:
  - i. Shall be open to the sky
  - ii. Shall not be covered by an Off-Street Parking Area or a Completely or Partially Enclosed Structure, but may include Open Structures excluding Exterior Balconies
  - iii. May include tables, chairs, benches, sculptures and similar elements
  - iv. May include the operation of any unenclosed primary, accessory, or temporary uses permitted in the zone district
  - v. Shall be fully visible from a primary street
  - vi. Shall not be permanently enclosed by railings, fences, gates, or walls that do not allow public access during business hours.
- b. Private Open Space used as a build-to alternative in a D-GT, D-CPV-T, D-CPV-R, D-CPV-C, or C-CCN zone district shall contain at least one Minimum Contiguous Area meeting the requirements of Section 13.1.6.1.B.3.b.vi

#### 13.1.5.17 Floor Area Ratio (FAR)

#### A. Rule of Measurement - FAR

Floor area ratio (FAR) is the ratio of gross floor area of a building to the Zone Lot Area on which the building is located. For purposes of this Section 13.1.5.17 only, "Zone Lot Area" shall include all land area required by the Department of Transportation and Infrastructure ("DOTI") to be dedicated for public purpose, when such dedication is contemporaneous with or necessitated by Development of the Zone Lot.

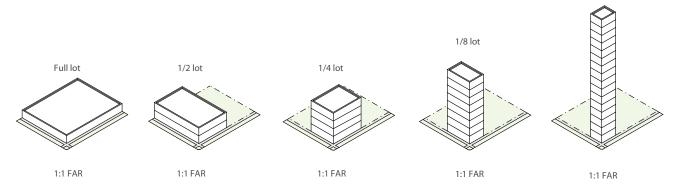
**For example:** 43,560 square feet of building on one acre of land (43,560 sq. ft.) would equal a 1:1 floor area ratio. See Figure 13.1-75.

#### B. Calculation of Gross Floor Area

For purposes of calculating FAR, "gross floor area" means the sum of the gross horizontal areas of the several floors of a building, including interior balconies and mezzanines, but excluding exterior balconies. All horizontal dimensions of each floor are to be measured by the exterior faces of walls of each such floor. The floor area of a building shall include the floor area of accessory buildings on the same zone lot, measured the same way. In computing gross floor area the following exclusions shall apply:

- 1. Any floor area devoted to mechanical equipment serving the building, provided that the floor area of such use occupies not less than 75 percent of the floor area of the story in which such mechanical equipment is located.
- 2. Any floor area in a story in which the floor above is less than 6 feet above the finished grade for more than 50% of the total building perimeter.
- 3. Any floor area used exclusively as parking space for vehicles and/or bicycles. This exclusion shall not apply in the D-GT or D-CPV-C zone districts where any floor area used exclusively as parking space for vehicles and/or bicycles shall be included in the calculation of gross floor area.
- 4. Any floor area that serves as a pedestrian mall or public access way to shops and stores.
- 5. For purposes of calculating parking amounts, see rule provided in Article 10, Division 10.4 Parking and Loading.

Figure 13.1-75



1/16 lot

#### E. Tower Floor Plate

#### 1. Intent

To preserve sky exposure and encourage architectural variety by reducing the horizontal scale and ensuring appropriate spacing of the tower portion(s) of Standard Tower and Point Tower building forms.

#### 2. Applicability

Tower Floor Plate standards required by the building form table shall apply to all Structures built under the Standard Tower and Point Tower building forms.

#### 3. Rules of Measurement

#### a. Tower Floor Plate Area

Tower Floor Plate Area shall be measured as the area of the Floor Plate of the largest Story located above the specified height in the building form table. Tower Floor Plate Area shall not exceed the maximum area specified in the building form table. See Figure 13.1-86.

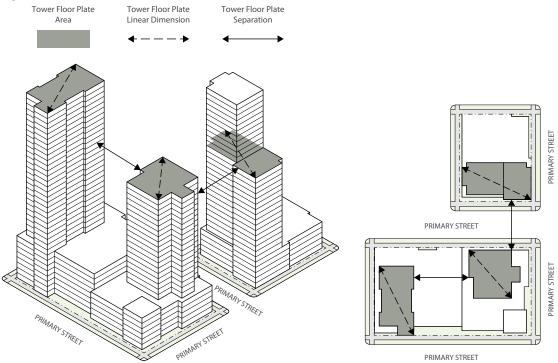
#### b. Tower Floor Plate Linear Dimension

Tower Floor Plate Linear Dimension shall be measured as the longest horizontal linear distance between two points on the exterior faces of exterior walls of any Story located above the specified height in the building form table. Tower Floor Plate Linear Dimension shall not exceed the maximum length specified in the building form table. See Figure 13.1-86.

#### c. Tower Floor Plate Separation

Tower Floor Plate Separation shall be measured as the shortest horizontal linear distance between two or more tower portions of a single Structure or separate Structures developed under the Standard Tower or Point Tower building forms regardless of Zone Lot, including Exterior Balconies, located above the specified height in the building form table. Tower Floor Plate Separation shall not be less than the minimum length specified in the building form table. See Figure 13.1-86.

Figure 13.1-86



Not to Scale. Illustrative Only.

Not to Scale. Illustrative Only



**Backhaul or Backhaul Network:** The lines that connect a provider's tower/cell sites to one or more cellular telephone switching offices, and/or long distance providers, or the public switched telephone network.

**Balcony, Exterior:** An elevated floor space projecting beyond the exterior walls of a building that is not supported on the ground by posts, columns, or similar supporting structural elements. Generally, an exterior balcony is intended to be used for outdoor living, gardening, or other actively used outdoor space. An exterior balcony shall not include a landing abutting an entry.

**Base Floor Area Ratio:** The maximum floor area ratio, including all Structures on a Zone Lot, established in the Underlying Zone District to which Structures can be constructed without meeting the additional requirements set forth in the Underlying Zone District.

**Base Height:** the maximum Building Height established in the Underlying Zone District, including any Building Height limits associated with proximity to a Protected District, to which Structures can be constructed without meeting the additional requirements set forth in the Underlying Zone District or an Incentive Overlay District.

**Berm:** A mound of earth, or the act of pushing earth into a mound, usually for the purpose of shielding or buffering uses, or to control the direction of water flow.

**Billboard:** See "Outdoor General Advertising Device".

**Block:** A tract of land bounded by platted streets, public parks, cemeteries, railroad rights-of-way, shore lines, or corporate boundaries of the city.

**Block, Square:** A block with contiguous sides, where the difference in length between the sides of the block is no greater than 50 feet.

**Block, Oblong:** A block with contiguous long and short sides, where the long side of the block is 50 feet or more greater in length than the short side of the block.

Block Face: See definition of "Face Block."

**Build-to:** An alignment at the primary street or side street setback line of a zone lot, or within a range of setback from the zone lot line abutting a street, along which a Street-facing, primary building wall must be built.

**Building:** Any covered structure intended for the shelter, housing or enclosure of any person, animal or chattel.

**Building Connector:** A walkway covered by a Roof and used exclusively as a pedestrian trafficway external to the Structures it connects.

**Building, Principal or Primary:** A building in which is conducted the principal or primary use of the zone lot on which it is situated.

**Building Form Standards:** Standards applicable to the development of buildings and structures in this Code which, taken together, regulate building height (Building Height Standards), building siting (Siting Standards), building design elements (Design Element Standards), and the permitted use of buildings (Use Building Form Standards).



GFA: Gross Floor Area. See definition of "Gross Floor Area" below.

**Gable:** The upper portion of a sidewall that comes to a triangular point at the ridge of a sloping roof

Gallery: See definition of "Arcade."

**Garage:** A building or part of a building wherein motor vehicles are housed or stored.

Garage, Private: A garage that is not operated for gain and in which no business is conducted.

**Glare:** The sensation produced when a source of light in excess of 1650 lumens is directly visible or light that is so bright that it causes annoyance, discomfort, or loss in visual performance.

**Grade**, Finished: The final elevation of the ground surface after development.

**Grade, Original:** The grade of the zone lot before development begins. If there was a structure on the zone lot that was demolished, the grade prior to demolition of the structure. If there is no structure on the property, the natural grade of the property prior to any modification, except that in new developments, original grade shall mean the approved and recorded grade.

**Grading:** The act of excavation or filling or combination thereof or any leveling to a smooth horizontal or sloping surface on a property, but not including normal cultivation associates with a permitted agricultural use or operation.

**Gross Floor Area:** The sum of the gross horizontal areas of each floor level of a Completely Enclosed Structure as measured from the exterior faces of the exterior walls of each such level. The horizontal area at each level shall also include the area of exterior Unenclosed Porches covered by a roof and abutting more than one Exterior Wall, the area of Exterior Balconies covered by a roof and abutting more than one Exterior Wall, and the area of interior mezzanines. In lieu of this definition, "Gross Floor Area" for purposes of calculating required parking and off-street loading amounts is set forth in Section 10.4.4, Minimum and Maximum Vehicle Parking.

**Ground Cover:** Low plantings used instead of turf where space does not allow turf, where xeriscaping is desired, or where a more decorative affect is desirable. Ground covers are typically lower than 6 inches in height.

**Guideline:** An indication of policy or preferences; compliance is not mandatory like a standard, but rather compliance is encouraged to further the City's land use goals and policies. A zoning application may not be denied solely for failure to comply with a guideline.





**Impervious Material:** A surface that has been compacted or covered with a layer of materials that is highly resistant to infiltration by water. Impervious materials include, but are not limited to, surfaces such as compacted sand, lime rock, or clay; asphalt concrete, driveways, retaining walls, stairwells, stairways, walkways, decks and patios at grade level, and other similar structures.

**Incentive Floor Area Ratio:** The maximum floor area ratio, including all Structures on a Zone Lot, established in the Underlying Zone District to which Structures can be constructed by meeting the additional requirements set forth in the Underlying Zone District.

**Incentive Height:** Additional Building Height permitted above the Base Height for development meeting the additional requirements set forth in the Underlying Zone District or an Incentive Overlay District.

**Industrial Zone District:** The Industrial A ("I-A") and the Industrial B ("I-B") Zone Districts, but not including the Industrial Mixed Use ("I-X" or "M-IMX") Zone Districts established by this Code.

**Involuntary Demolition or Involuntarily Destruction:** The destruction or demolition of a structure caused by natural forces (e.g., accidental fire; flood; tornado) and not by man-made forces.