

**Photo: Southeast elevation** 

#### **IDENTIFICATION:**

1. District Name: La Alma Lincoln Park Historic Cultural District

2. Building/Structure Street Address: 1045 W. 10<sup>th</sup> Ave

**3. Date of Construction**: 1885 **Source**: 1885 City Directory

#### **ARCHITECTURAL - PRIMARY:**

4. Architectural Style/Building type (Ex. Victorian/Residence): Italianate

5. Primary Exterior Wall Material(s): Brick6: Primary Exterior Roof Material(s): Asphalt

- 7. General Architectural Description (Briefly describe property as it exists today, including no. of stories, size, window types and materials, condition, and special design features, such as towers or bay windows):
- 1.5 stories, hipped roof, projecting front gable, Italianate brackets, narrow windows with hood details, Craftsman porch
- **7a. Distinctive Features:** Cornice returns, eaves brackets, in wall chimney, decorative window hoods, decorative brick work, Craftsman porch
- 8: Construction History (Dates of major additions, alterations, demolitions): No major additions Source (If known):
- 9: Landscape or Special Setting Features (Include historic and non-historic features, such as location facing onto parkway, fences, changes to front yard slope, etc.): Concrete walkway flush with sidewalk
- 10: Associated existing buildings, features, or objects (Such as accessory structures, garages, etc.), including approximate dates of construction if known: Detached garage

#### **RECORDING INFORMATION:**

**11. Date Form Completed**: March 2018 **12. Completed by**: Fairhill & Co.

CONTRIBUTING STATUS (Check one only): 

☑ CONTRIBUTING ☐ NON-CONTRIBUTING

HISTORICAL:		
13. Architect (If known):		Source (If known):
14. Builder/Contractor (If	known):	Source (If known):
16. Original/Historic Uses:	Walter S. Leavett Residence Residence	Source (If known): 1880 Census/1887 City Directory
18. Historic Building/Struc	ture Name (Typically first owner/	occupant): Leavett
19. Owner name and addr	ess (If different from street addre	ss):
LEYBA, DAVID		S 70FT OF LTS 15 & 16 22 HUNTS ADD
1880 census; 1887 director	y: tool manufacturer Walter S. Leavitt lived at 276 s 10 <sup>th</sup>	ty, important occupants, historic events, etc.): (1257 Lipan) and moved here in 1885. Addressed as 258 Moose or
254 Moose (West 10 <sup>th</sup> Ave	nue).	
21. Attachments (Historic photos, newspaper articles, other information that is important to this property's history)? ☐ Yes ☐ No If yes, please list and describe attachments and sources:		
REVIEW BOX - TO BE O	COMPLETED BY LANDMARK PR	ESERVATION STAFF – PLEASE DO NOT REMOVE THIS BOX:
Checked by: Summary of Information	Date: Updated on Form:	





Address: 1009 -1011 W 10TH AVE Contributing: ⊠Yes □No Style/Type: Terrace Duplex Name (if known): Accessory structures: no Construction Date: 1895 Additional Information: Building Material: stucco. Building use: ROWHOUSE

Distinctive Features: Stepped brick cornice, full width gable porch on duplex





February 2020



October 2020

Address: 1015 W 10TH AVE	Contributing: □Yes ⊠No
Name (if known):	Style/Type: Front Gable with pop top and large
	addition
Construction Date: 1888	Accessory structures: no

Additional Information: Building Material: stucco. Building use: SINGLE FAMILY. Non-contributing because too many changes have occurred to the original structure (large side addition that is larger than the historic structure), which does not add to the historic integrity of the neighborhood.





Address: 1021 W 10TH AVE Contributing: ⊠Yes □No Style/Type: Queen Anne Cottage Name (if known): Construction Date: 1890 Accessory structures: no

Additional Information: Building Material: stucco. Building use: SINGLE FAMILY Later additions: Side dormer, and porch alterations

Distinctive Features: Arched window opening, door transom, vergeboard









Address: 1037 W 10TH AVE	Contributing: ⊠Yes □No
Name (if known):	Style/Type: Queen Anne
Construction Date: 1880	Accessory structures: yes (noncontributing)

Additional Information: Building Material: brick. Building use: SINGLE FAMILY

Distinctive Features: Turret, Gingerbread porch with spindle columns, arched openings, door transom, decorative brick spandrel panel, dogtooth string coursing






Address: 1043 W 10TH AVE	Contributing: ⊠Yes □No
Name (if known):	Style/Type: Italianate Cottage
Construction Date: 1890	Accessory structures: yes (noncontributing)

Additional Information: Building Material: brick. Building use: SINGLE FAMILY

Distinctive Features: Cornice returns, arched openings, decorative eave brackets, corner porch





Style/Type: Front Gable Accessory structures: no Construction Date: 1886

Additional Information: Building Material: stucco. Building use: SINGLE FAMILY

Distinctive Features: Stucco and decorative fence






Address: 1117 W 10TH AVE	Contributing: ⊠Yes □No	
Name (if known):	Style/Type: Italianate Cottage	
Construction Date: 1900	Accessory structures: yes (noncontributing)	
Additional Information Delilion Metadel Indel Delilion on a CINOLE FAMILY		

Additional Information: Building Material: brick. Building use: SINGLE FAMILY

Distinctive Features: Arched openings, dogtooth string course, half timbering and stucco in gable face, Gingerbread porch, decorative eave brackets





Address: 1123 W 10TH AVE	Contributing: □Yes ⊠No
Name (if known):	Style/Type: Front Gable (major alterations*)
Construction Date: 1884	Accessory structures: no

Additional Information: Building Material: vinyl siding. Building use: SINGLE FAMILY Later addition: metal entry roof; as well as a rear addition.

Alterations: window openings and door

Non-contributing because too many changes have occurred to the original structure, which does not add to the historic integrity of the neighborhood.







Address: 1125 & 1129 W 10TH AVE	Contributing: □Yes ⊠No
Name (if known):	Style/Type: parking lot
Construction Date: 0	Accessory structures: na

Additional Information: Owner: HOUSING AUTHORITY OF THE CITY & COUNTY OF DENVER. Building use: VCNT LAND R-X ZONE. This parking lot consists of the following addresses: 1006 & 1016 N Mariposa St, and 1125 & 1129 W 10<sup>th</sup> Ave.





	Address: 1124 W 11TH AVE	Contributing: ⊠Yes □No
	Name (if known):	Style/Type: Side Gable
	Construction Date: circa 1905	Accessory structures: no

Additional Information: Building Material: Stucco; Building use: SINGLE FAMILY





La Alma Lincoln Park Recreational Center, 1325 W 11th Ave (above)

Address: The Park: 1325 W 11TH Ave	Contributing: ⊠Yes □No
Name (if known): Lincoln Park (historic);	Style/Type: Park, Postmodern (Rec Center)
La Alma Lincoln Park (present)	
Construction Date: First park area created in	Accessory structures: Recreation Center (top
1870, and continued to be a park space	photo); Amphitheater & retaining wall (shown
through the decades	below)

Additional Information: Owner: City and County of Denver.

The La Alma Lincoln Park has been a park space since the permanent settlements began being built around the park on Hunt's Addition homestead in the 1870s. This area of open land remained a park through the decades and has been an important central focal point and gathering space for local residents.

After his 1904 election, Mayor Robert Speer brought new energy to the idea of public park space and a gradual implementation of principles of Denver's City Beautiful movement influenced Lincoln Park beginning in 1908. Construction started here on the City's first outdoor heated pool (non- extant). Separate playgrounds were built for boys and girls, and dedicated by hundreds of children in 1909 and 1910. Also in 1910, a Mission style bathhouse was completed with indoor showers, toilets and 150 lockers. Later in the 20th Century, the Mission style of the bathhouse was a familiar and comforting architectural form to Latino residents. In the 1920s, the City invested \$5,000 for more plantings and landscaping in Lincoln Park (DMF



July-August 1930: 11). In 1926, the childcare facility known as Neighborhood House constructed a new building for their programs on the northeast corner of the Park. This building remains today. The City continued its improvements to Lincoln Park during the Depression with staff initiating a robust outdoor sports program for neighborhood youth featuring swimming, diving, and baseball. An amphitheater was constructed south of the pool and bathhouse, a project of the Works Project Administration (WPA) in 1936. In 1939, a new pool was constructed that was reported to be the largest in the state. The Park was enhanced again in 1962 when a recreation center was built to provide year-round activities. That rec center was demolished for the current rec center that was constructed in the mid-1970s.

The Park is foundational to community identity. The La Alma Lincoln Park was also an integral resource and refuge to the neighborhood, the people and the Chicano Movement during the 1960s through the 1970s. This park was a meeting space for those involved with the West High Blowouts of 1969. Along with the park space itself, the Recreation Center building on the southern wall features an important Chicano Movement Mural from 1978, called *La Alma* designed by Denver's leading Chicano Muralist of the 1960s, Emanuel Martinez. This mural was painted by Emanuel and the community for the community. More details on the park history and the mural history in the Landmark Designation nomination for the La Alma Lincoln Park historic cultural district.

**Rec Center Distinctive Features**: Deeply recessed windows, multi light square windows and accent square windows, mural, Postmodern arcade

See more photos below.



La Alm Lincoln Park Rec Center and La Alma Mural, 1978











Plaque on the La Alma mural



The amphitheater was constructed through Works Project Administration (WPA) in 1936









The retaining wall extends from the amphitheater north along the Osage street side of the park's edge













Neighborhood House in the NE corner of the park

Address: 1265 N Mariposa St.	Contributing: ⊠Yes □No
Name (if known): Neighborhood House	Style: English Norman Cottage
Construction Date: 1927	Accessory structures: no



### 1265 N Mariposa St. - Additional Information:

- 1. District Name: La Alma Lincoln Park Historic Cultural District
- 2. Building/Structure Street Address: 1265 Mariposa (located within the La Alma Lincoln Park
- 3. Date of Construction: 1927 Source (If different from assessor):

Neighborhood House Association History (undated, ca. 1967)

### ARCHITECTURAL - PRIMARY:

- 4. Architectural Style/Building type (Ex. Victorian/Residence): English Norman Cottage
- 5. Primary Exterior Wall Material(s): Wood frame, stucco with brick trim
- 6: Primary Exterior Roof Material(s): Asphalt
- **7. General Architectural Description:** 1 ½ story, 24,957 sqft., massive, steeply pitched hip roof symmetrical façade with 1½-story wings that flank the projecting gable-roofed 1 story centered entry (north elevation). The dark brown brick used in the raised foundation, all window sills, 1<sup>st</sup> story lintels and chimney cap contrasts with the light color of the stucco of the exterior walls.

The main entrance is flanked by double, rectangular 6/6-light, double-hung wood sash windows. Concrete steps lead to main entry flanked by two sets of stuccoed piers with stone caps; 3' piers with brick water table flank the steps and 5' piers at landing. The entry landing is also accessed from the east via a concrete ramp extending across the east half of the main façade, behind 3' retaining wall with brick water table and stone caps and 4' wrought iron railings. Also flanking the main entrance are two gabled dormers, faced in shingles with paired 1/1-light, double-hung wood sash windows with brick sills. (See continuation for details of other elevations.)

The rear elevation (south) of this main block has a 1 story projecting stucco bay with brick cap, a metal-framed glass entrance door with 4-light sidelights, flanked by 8x8-light wood casement windows. Like the main entrance (north elevation), concrete steps lead to the rear entrance flanked by two sets of brick piers with stone caps: 2' piers with brick water table flank the steps with large concrete flower pots atop stone caps and 3' piers at landing. The entry landing is also accessed from the southeast via a concrete ramp extending across the west elevation of the rear portion of the east wing and 4' wrought iron railings.

The east wing has a large projecting chimney on its south façade (facing W. 13<sup>th</sup> Avenue) rising above the peak of the ridgeline. Flanking the chimney are 6/6-light, double-hung wood sash windows. The east façade of this east wing (facing Mariposa Street) has two entries with half-light and wood paneled doors that are accessed via half-flight concrete steps with wrought iron railings. To the north of the north entry are two tall, narrow, 6/6-light double-hung wood sash windows and south of this entry is a single 4/4-light, double-hung wood sash window. The south of the southern entry are two 6/6-light double-hung wood sash windows sited in a wider-spaced configuration than the northern most windows on this east façade.

Per B. Norgren 1980: Neighborhood House is designed in a style reflecting the English cottage influence. It is two stories high, built in a U plan, with the front facade at the bottom



7. General Architectural Description (continued) - 1265 N Mariposa St.: of the U. The arms of the U are connected by the central portion containing the front entrance, main reception hall and a rear door leading out onto a raised open porch and a ground level paved courtyard within the center of the U. The principal materials are wood frame, brick and stucco.

There are also two shed roofed dormers on the south side of the building. The south gable end, facing the street, has a large chimney projecting from the face of the exterior wall and rising above the peak of the gable. On each side of the chimney, at the first floor level, there are rectangular windows. There are also two similar first floor windows on the north gable face and a third window centrally placed on the second floor. Above this window there is Just a hint of vertical half-timbering in the peak of the gable. At the south east side of the building is a fenced playground.

**Neighborhood House Distinctive Features**: Double, rectangular 6/6-light, double-hung wood sash windows, dark brown brick used in the raised foundation, all window sills, decorative chimney, shingles cladding on dormers

- **8: Construction History**: Addition of accessible ramps at both the main and rear entries. Source (If known):
- **9:** Landscape or Special Setting Features: Concrete walkway flush with sidewalk leads to main entry; 5' wrought iron fence attached to west wing at its northwest corner proceeding west for 10' and turns south extending to a point parallel to the southwest corner of the west wing where is joins an 8' chain link fence that encompasses a large yard area to the south and east of the structure.
- **10: Associated existing buildings, features, or objects:** Tuff Shed sited 30' east of and faces the east wing, abutting the chain link fence along Mariposa Street.

### RECORDING INFORMATION:

11. Date Form Completed: March 2018 12. Completed by: Fairhill & Co.

<u>CONTRIBUTING STATUS (Check one only):</u> ⊠ CONTRIBUTING □ NON-CONTRIBUTING

#### HISTORICAL:

13. Architect (If known):

Source (If known):

Source (If known):

,

15. Original Owner: Source (If known):

16. Original/Historic Uses: Day Care Nursery

17: Current Use: Industrial – Misc Recreation

18. Historic Building/Structure Name (Typically first owner/occupant): Neighborhood House Association



19. Owner name and address (If different from street address) - 1265 N Mariposa St.:

CITY & COUNTY OF DENVER 201 W COLFAX AVE 401 DENVER, CO 80202-5330

LINCOLN PARK ALL BLK 16 & 17 & C & ADJ VAC STREETS & ALLEYS HUNTS ADD CONTG 14.95 ACRES

20: Historical background (Describe briefly history of property, important occupants, historic events, etc.):

The land was initially owned by Alexander Cameron Hunt (4<sup>th</sup> Territorial Governor). Although the Denver Assessor Record indicates a construction date of 1981, the cornerstone for the Neighborhood House was laid on January 24, 1927.

A.C. Hunt was Colorado's 4<sup>th</sup> Territorial Governor who bought much of the land south of West Colfax Avenue to West 6<sup>th</sup> Avenue reaching from Santa Fe Drive west to Quivas Street, beginning in 1859. Hunt was the U.S. Marshall for the Colorado Territory, appointed by Abraham Lincoln in 1862. He was one of the incorporators of the Denver & Rio Grande Railroad in 1870. Hunt had a distinguished career in Colorado over the 25 years he lived here, until bankruptcy forced him to sell his property and move away in 1885. The land that was once his homestead became Lincoln Park in 1885.

The northern portion of this block was subdivided into lots when Hunt's Addition was created in 1874 (reaching south to the equivalent of lot 3 and later lot 6, of adjacent blocks). Houses and saloons were constructed here and existed into the early 20<sup>th</sup> Century as seen on the 1905 Baist Map.

In June 1902, the Plymouth Congregational Church of Denver convened a meeting of church representatives about establishing social work on the West Side supported by all the churches in the city with \$5 annual subscriptions. The house at 962 Santa Fe was rented as the first *Neighborhood House*, the fist Settlement House in Denver. 15 years earlier, religious leaders in Denver had founded the Charity Organization Society, the first United Way Society, which planned and coordinated local services and conducted a single fundraising campaign for 22 separate agencies. In 1913, in Ohio, a program to allocate funds was developed that was called Community Chest. This name was widely used for United Way organizations until the 1950s. *Neighborhood House* had become one of the 38 agencies to form the Community Chest in Denver.

Within months of renting the first facility in 1902, activities outgrew this space and Gross Medical College at West 10<sup>th</sup> Avenue and Galapagos was rented. The program continued to expand to include a day nursery, a reading room that served as a branch of the City Public Library, sewing and other industrial work, games and social activities. In 1906, the City created an outdoor playground on Neighborhood House property and then acquired blocks between Galapago and Cherry Creek to convert it into a park and recreation center, which became Sunken Gardens Park.

By 1909, aggregate attendance was 926 with 9 classes and clubs for boys with only 5 classes for girls. A working mother could get childcare for the day and one "good hot meal" for 5¢. A "friendly visiting" committee made calls to 100 of their neighbors.



20: Historical background (continued) - 1265 N Mariposa St.

Total annual day nursery attendance was 8,000, averaging 40 babies per day and employment was found for nearly 100 mothers. The facility was open in the evening as well for use by young working women and young men. Ten resident workers lived at Neighborhood House and anyone interested in social work was invited to move in, paying weekly board. Neighborhood House was operated as part of the settlement house movement that emphasized social reform rather than personal problems as the proper focus of the charity. Funding for Neighborhood House came from the local community chest, a forerunner of the Denver-founded United Way system.

In 1920, a recreation camp was established in Bailey to be open from July until mid-September where children could attend for \$2.50 per week; mothers could join their children for \$5 per week with transportation supplied by the Denver and South Park Railroad. With the City encroaching on the Galapago Street site, it was sold to Denver Public Schools for a playground in 1926 and plans were made to build a new day nursery on the northeast corner of Lincoln Park. By then, City government had expanded their role in providing community services and the schools had taken over classes in home economics, hygiene and athletics. The Neighborhood House's function focused on attending to mothers and their babies.

In 1926, Neighborhood House built a new facility. In the spirit of conservation, bricks, rafters and flooring from the Medical College buildings were used to build the new nursery on the northwest corner of Lincoln Park, at Mariposa Street saving \$15,000. Source: Neighborhood House Association, submitted by Donna Sunken, ca. 1967

Over the years the Neighborhood House has been used as a Mutual Aid Society (mutualistas) office, location of the Boys Club of Denver, housing for a Head Start program, Mile High Childcare Center, and more recently the location for Denver's Bridge Project, an educational program to provide a path for youth in Denver's public housing foster care to go on to college or vocation after high school.

**21. Attachments** (Historic photos, newspaper articles, other information that is important to this property's history)

If yes, please list and describe attachments and sources: Draft application for listing on the National Register, 5DV\_897, 1980 prepared by Barbara Norgren, former keeper of the National Register listings for Colorado.



Photo: West elevation (more photographs on p. 3-4)

#### **IDENTIFICATION:**

1. District Name: La Alma Lincoln Park Historic Cultural District

2. Building/Structure Street Address: 1020 W. 11<sup>th</sup> Avenue

**3. Date of Construction** 1976 **Source (If different from assessor):** Modern Movement

#### **ARCHITECTURAL - PRIMARY:**

4. Architectural Style/Building type (Ex. Victorian/Residence): Pueblo Deco Architecture/Modern movement

5. Primary Exterior Wall Material(s): Stucco
6: Primary Exterior Roof Material(s): Metal

- **7. General Architectural Description:** 2-story, 10,814 sqft., stucco cinderblock monument with sloping walls on north and east elevations as well as 2<sup>nd</sup> story portion of west elevation. Facades accented with glazed-tile, buttresses, deep reveals around small windows with flat and red tile roofs. Recessed entry on west elevation is the only opening and has glazed metal-frame door. Main entry on north elevation has horizontal row of metal framed fixed window on each story proceeding west from entry and a 2-1/2 -story, tiled rectangular tower sited east of this entry. East elevation has three bays divided by buttresses that intersect with 4' stuccoed wall surrounding two of the three bays; the outside two bays contain a one-story, projecting square bay with a red tile shed roof above which is a recessed band of horizontal row of metal-framed, fixed windows at roof line. Center bay of the east elevation is a sloped, 2-story tiled wall with two vertical rows of metal-framed, fixed opaque windows subdividing the sloped surface that, at the 1<sup>st</sup>-story height turns to become a vertical wall.
- **7a. Distinctive Features:** Glazed tile, deep window recesses, decorative relifs in stucco, modern buttresses along Kalamath and alley, clay tile roofing, courtyard along Kalamath, glazing around primary entrance, smooth stucco cladding
- 8: Construction History (Dates of major additions, alterations, demolitions): No major additions Source (If known):
- **9: Landscape or Special Setting Features:** Concrete walkway flush with concrete sidewalk; yard separated by 6' wrought iron fence. Surface parking lot sits in the southwest quardrant of parcel.
- 10: Associated existing buildings, features, or objects (Such as accessory structures, garages, etc.), including approximate dates of construction if known:

#### **RECORDING INFORMATION:**

**11. Date Form Completed:** July 2019 **12. Completed by:** Fairhill & Co. with Historic Denver

CONTRIBUTING STATUS (Check one only): 
☑ CONTRIBUTING ☐ NON-CONTRIBUTING

**HISTORICAL**:

13. Architect (If known): Robert Engelke/Dr. Phil Gallegos

Source (If known): State Inventory Form DV067; Interview with Gregorio Alcaro (2019)

14. Builder/Contractor (If known): Source (If known):

**15. Original Owner:** Denver Health **Source (If known):** 

16. Original/Historic Uses: Health Clinic17: Current Use: Commercial Office

18. Historic Building/Structure Name (Typically first owner/occupant): Mariposa Health Clinic

19. Owner name and address (If different from street address):

GGT PROPERTIES LLC HUNTS ADD B22 L38 TO 41 & N

9FT OF L37

#### 20: Historical background (Describe briefly history of property, important occupants, historic events, etc.):


This lot was initially owned by Alexander Cameron Hunt (4<sup>th</sup> Territorial Governor) beginning in the 1860s. In 1887, the estate of Alexander Thompson was grantee on a transaction for lots 40, 41 and the north 4' of 39. In 1897, Emily F. Adams was grantee on a transaction for portions of lots 38 and 39. Emily F. Adams and Ida B. Thompson were owners of lots 39 to 41 and the north 4' of lot 38 into the 1940s. The 1905 Baist map depicts a single masonry structure on lots 38 through 41.

In 1966, the women of the West Side began offering free services, known as the Mariposa Maternal & Infant Care Center, in the basement of 1172-1178 Mariposa. Co-located in this former residence was the Denver Chapter of the Sociedad Protectora de los Trabajordores Unidos (SPMDTU), the oldest fraternal Latino organization, organized in Antonito Colorado, in 1900.

The former residence served as the Auraria Community Center until relocated to its new facilty at 1212 Mariposa in late 1966. At this time the maternal & infant care center took over the first story space and became the Mariposa Health Clinic. By 1973, the program had outgrown this facility and Denver Health (formerly Denver General Hospital) built this new center at 1020 W. 12<sup>th</sup> Avenue. The clinic operated here for 30 years, until around 2007. In 2012, the site was sold and the proceeds were used to finance a new clinic at 1339 S. Federal Boulevard (How The West Side Won, Phil Goodstein, 2015, page 231). The structure on W. 11<sup>th</sup> Avenue is now privately owned and used as offices to house GGT Properties information technology services company (GrahamGolden Technologies, which is comprised of Jeremy Golden and Ralph Graham).

21. Attachments (Historic photos, newspaper articles, other information that is important to this property's history)?

If yes, please list and describe attachments and sources:



Northeast elevation



North entrance detail



Detail of Mayan inspired architectural detail



East Façade along Kalamath St



Northeast façade at 11<sup>th</sup> Ave and Kalamath

### REVIEW BOX - TO BE COMPLETED BY LANDMARK PRESERVATION STAFF - PLEASE DO NOT REMOVE THIS BOX:

Checked by: Date:

**Summary of Information Updated on Form:** 



March 2019



October 2020

**Photo: South elevation** 

### **IDENTIFICATION:**

District Name: La Alma Lincoln Park Historic Cultural District
 Building/Structure Street Address: 1115 West 11<sup>th</sup> Avenue

3. Date of Construction: after 1915 Source (If different from assessor): City Directories

#### **ARCHITECTURAL - PRIMARY:**

4. Architectural Style/Building type (Ex. Victorian/Residence): One part Commercial Block

5. Primary Exterior Wall Material(s): Brick6: Primary Exterior Roof Material(s): Asphalt

- 7. General Architectural Description (Briefly describe property as it exists today, including no. of stories, size, window types and materials, condition, and special design features, such as towers or bay windows): 1 story 1768 sqft., rectangular building with flat roof & projecting cornice with modillions on frieze, dentil molding. Off-center half-glazed door with concrete ramp to entrance.
- 7a. Distinctive Features: Projecting cornice with modillions on frieze, sign, and mural
- **8:** Construction History (Dates of major additions, alterations, demolitions): Masonry painted; street façade altered eliminating window openings and original doorway; stone sill remains visible; ramped concrete to entrance. Sign added to roof. **Source (If known):** 5DV6054, 1999

<b>9: Landscape or Special Setting Features):</b> Concrete rasetback from sidewalk and alley.	amp at entry sloped up from s	sandstone sidewalk; structure at zero
10: Associated existing buildings, features, or objects	: Residence at 1103 N. Lipan	sits on the eastern portion of this lot.
RECORDING INFORMATION:  11. Date Form Completed: March 2019  1	2. Completed by: Fairhill &	Co.
CONTRIBUTING STATUS (Check one only):	<b>⊠</b> CONTRIBUTING	□ NON-CONTRIBUTING
HISTORICAL:  13. Architect (If known):  14. Builder/Contractor (If known):	Source (If known): Source (If known):	
<ul> <li>15. Original Owner: Walter James McDonald</li> <li>16. Original/Historic Uses: Commercial/grocery store</li> <li>17: Current Use: Commercial/grocery store</li> </ul>	Source (If kn	own): Grantee records
18. Historic Building/Structure Name (Typically first o	wner/occupant): McI	Donald's Grocery
19. Owner name and address (If different from street AMERICAN WAY LLC PO BOX 4299	address): W 52.5FT L 21 BLK	18 HUNTS ADD
BRECKENRIDGE, CO 80424-4299	,, 32.31 1 2 21 DER	101101111011100
20: Historical background (Describe briefly history of	property, important occupan	ts, historic events, etc.):

The lot was initially owned by Alexander Cameron Hunt (4th Territorial Governor) beginning in the 1860s.

In 1901, Walter James McDonald was grantee on a transaction for lot 21, where he lived through 1931, with his wife, Mary at 1103 N. Lipan. Mr. McDonald was listed in years prior to 1915 as President of McDonald Stores located at 325 W. 13<sup>th</sup> Avenue. By 1920, his grocery had moved here, on the western 52 feet of lot 21 (addressed as 1115 W. 11th Avenue). In 1931, Lewis Garrett acquired the parcel. In 1933, Lewis and Elsie H. Garrett are listed as the resident owners of lot 21. Their parents (inlaws) Louis and Nellie Garrett had lived for many years at 1079 Lipan, across 11th Avenue from the McDonald's. Between 1940 and 1948, Elsie Garrett operated this grocery and moved to Nellie's former residence at 1079 Lipan.

In 1999, the grocery store was owned and operated by Muhammed Husni & Amin H. Badwan as the American Way Mart. The grocery has operated for 100 years.

21. Attachments (Historic photos, newspaper articles, other information that is important to this property's history)? ☐ Yes

If yes, please list and describe attachments and sources: 5DV6054, 1999

REVIEW BOX - TO BE COMPLETED BY LANDIN	MARK PRESERVATION STAFF – PLEASE DO NOT REMOVE THIS BOX:
Checked by: Summary of Information Updated on Form:	Date:



**Photo: South Elevation** 

#### **IDENTIFICATION:**

1. District Name: La Alma Lincoln Park Historic Cultural District

2. Building/Structure Street Address: 1121-1123 West 11<sup>th</sup> Avenue

3. Date of Construction: 1911 Source (If different from assessor): Permit #553, #554

#### **ARCHITECTURAL - PRIMARY:**

4. Architectural Style/Building type (Ex. Victorian/Residence): Terrace Duplex

5. Primary Exterior Wall Material(s): Brick6: Primary Exterior Roof Material(s): Asphalt

- 7. General Architectural Description: 1 story, two-unit, 1438 sqft., with flat roof and slightly projecting parapet; blonde brick accents enframe cornice, quoins and double-row of accents at water table and sill level. Units are vertically divided by quoin-like blonde brick accent; centered on this accent is a 4 sqft mural with a figurehead on a white painted background. Raised foundation made of glazed green brick. Each off-center entry is sheltered by projecting, hipped roof porch with full-height column supports, wrought-iron balustrades atop concrete base and steps, which face east/west; 1123 has wooden ramp & railing to porch floor. Each unit has single window opening on south façade. Unit 1121's window is 1/1-light, hopper-style vinyl sash while unit 1123's window is 1/1, double-hung vinyl sash, each with rock-faced stone sills. Three large 1/1-light, double-hung vinyl sash windows are on east and west elevations respectively.
- **7a. Distinctive Features:** Decorative brick work, simple wood frame porches, mural
- **8: Construction History:** Some masonry previously painted & worn off; mural added prior to 1999. Source (If known): 5DV6055, 1999
- 9: Landscape or Special Setting Features: Half-flight of concrete steps separate entry from sandstone sidewalk; no fencing
- 10: Associated existing buildings, features, or objects: Duplex next door at 1127-1129 W. 11<sup>th</sup> was constructed at the same time.

#### RECORDING INFORMATION:

**11. Date Form Completed**: March 2019 **12. Completed by**: Fairhill & Co.

CONTRIBUTING STATUS (Check one only): 

☑ CONTRIBUTING ☐ NON-CONTRIBUTING

19. Owner name and address (If different from str	reet address):	
SHARMA, KAPIL & NAWAL K	L 20 & S 20 FT OF L 19 BLK 18 HUNTS ADD	
2920 RANCH RESERVE LN		
DENVER, CO 80234-2686		
Also owners of 1127-1129 W. 11 <sup>th</sup> Avenue		
20: Historical background (Describe briefly history	y of property, important occupants, historic events, etc.):	
The lot was initially owned by Alexander Cameron Sigler acquired lots 16-19 and 22-25, in Block 18.	Hunt (4 <sup>th</sup> Territorial Governor) beginning in the 1860s. In 1876, George N.	
In 1884, Casper C. Malchus, barber, moved to a frame residence on this parcel addressed as "Deer, ne cor s 9 <sup>th"</sup> , later readdressed as 343 S 9 <sup>th</sup> and then 1100 Mariposa in 1887. He was proprietor of barber shop located at 342 Blake Street. In 1911, records show two permits were issued for this parcel now addressed as 1121-1123 and 1127-1129 W. 11 <sup>th</sup> Avenue respectively. In 1916, Anna Malchus acquired the parcel that, in 1922, was acquired by Bear Pearson from Malchus hiers. In 1936, Clara Lilly Smith was grantee on a quit claim for the parcel.		
In 1999, Joe Perez was the owner of both duplexes	s and lived in unit 1129.	
21. Attachments (Historic photos, newspaper articles, other information that is important to this property's history)?  ☐ Yes  If yes, please list and describe attachments and sources: 5DV6055, 1999		
REVIEW BOX - TO BE COMPLETED BY LAND	MARK PRESERVATION STAFF – PLEASE DO NOT REMOVE THIS BOX:	
Checked by: Summary of Information Updated on Form:	Date:	

Source (If known):

Source (If known):

Source (If known): Grantee records

Prepared by Fairhill & Co.

Page 2

Malchus

**HISTORICAL**:

13. Architect (If known):

15. Original Owner:

17: Current Use:

14. Builder/Contractor (If known):

16. Original/Historic Uses: Residence/Duplex

La Alma Lincoln Park (1121-1123 West 11th Avenue)

**Casper Malchus** 

Residence/Duplex

18. Historic Building/Structure Name (Typically first owner/occupant):



Photo: South elevation

#### **IDENTIFICATION:**

1. District Name: La Alma Lincoln Park Historic Cultural District

2. Building/Structure Street Address: 1127-1129 West 11<sup>th</sup> Avenue

3. Date of Construction: 1911 Source (If different from assessor): Permit #553, #554

#### **ARCHITECTURAL - PRIMARY:**

4. Architectural Style/Building type (Ex. Victorian/Residence): Terrace Duplex

5. Primary Exterior Wall Material(s): Brick6: Primary Exterior Roof Material(s): Asphalt

- **7. General Architectural Description:** 1 story, two-unit, 1438 sqft., with flat roof and slightly projecting parapet; blonde brick accents enframe cornice, quoins and double-row of accents at water table and sill level. Units are vertically divided by quoin-like blonde brick accent; centered on this accent is a 4 sqft mural of figurehead on a white painted background. Raised foundation made of glazed green brick. Each off-center entry is sheltered by projecting, hipped roof porch with full-height column supports, wrought-iron balustrades atop concrete base and steps, which face east/west. Each unit has single window opening on south façade of 1/1, double-hung vinyl sash, each with rock-faced stone sills. Three window openings are sited on the east and west elevations respectively; the southern-most window on the east façade has a reduced opening and new 1/1-light, double-hung vinyl sash window.
- 7a. Distinctive Features: Decorative brick work, simple wood frame porches, mural
- **8: Construction History (Dates of major additions, alterations, demolitions):** Some masonry previously painted & worn off; mural added prior to 1999. **Source (If known):** 5DV6057, 1999
- **9:** Landscape or Special Setting Features: Half-flight of concrete steps separate entry from sandstone sidewalk; wood 6' fence at western property line.
- 10: Associated existing buildings, features, or objects: Duplex next door at 1121-1123 W. 11<sup>th</sup> was constructed at the same time.

#### **RECORDING INFORMATION:**

**11. Date Form Completed**: March 2019 **12. Completed by**: Fairhill & Co.

CONTRIBUTING STATUS (Check one only): 

☑ CONTRIBUTING ☐ NON-CONTRIBUTING

HISTORICAL:			
<ul><li>13. Architect (If known):</li><li>14. Builder/Contractor (If</li></ul>	known):	Source (If known): Source (If known):	
1 ii Daillaci, Communici (ii	anown,		
15. Original Owner:	Casper Malchus	Source (If known): Grantee records	
<ul><li>16. Original/Historic Uses</li><li>17: Current Use:</li></ul>	: Duplex/Residence Duplex/Residence		
17. Current Ose.	Duplex/Residence		
18. Historic Building/Structure Name (Typically first owner/occupant): Malchus			
19. Owner name and address (If different from street address):			
SHARMA, KAPIL & N.	AWAL K		
2920 RANCH RESERV	E LN	L 20 & S 20 FT OF L 19 BLK 18	
DENVER, CO 80234-2	1686	HUNTS ADD	
Also owners of 1121-1123 W. 11th Avenue			
20: Historical background (Describe briefly history of property, important occupants, historic events, etc.): The lot was initially owned by Alexander Cameron Hunt (4 <sup>th</sup> Territorial Governor) beginning in the 1860s. In 1876, George N. Sigler acquired lots 16-19 and 22-25, in Block 18.			
In 1884, Casper C. Malchus, barber, moved to a frame residence on this parcel addressed as "Deer, ne cor s 9 <sup>th"</sup> , later readdressed as 343 S 9 <sup>th</sup> and then 1100 Mariposa in 1887. He was proprietor of barber shop located at 342 Blake Street. In 1911, permit records show two permits were issued for this parcel now addressed as 1121-1123 and 1127-1129 W. 11 <sup>th</sup> Avenue respectively. In 1916, Anna Malchus acquired the parcel that, in 1922, was acquired by Bear Pearson from Malchus hiers. In 1936, Clara Lilly Smith was grantee on a quit claim for the parcel.			
In 1999, Joe Perez was the owner of both duplexes and lived in unit 1129.			
21. Attachments (Historic photos, newspaper articles, other information that is important to this property's history)? x□ Yes			
If yes, please list and describe attachments and sources: 5DV6057, 1999			
REVIEW BOX - TO BE COMPLETED BY LANDMARK PRESERVATION STAFF – PLEASE DO NOT REMOVE THIS BOX:			
Checked by:	Da	ate:	
Summary of Information			



Photo: South elevation

#### **IDENTIFICATION:**

District Name: La Alma Lincoln Park Historic Cultural District
 Building/Structure Street Address: 1027-1031 West 12<sup>th</sup> Avenue

3. Date of Construction: 1890 Source (If different from assessor):

#### **ARCHITECTURAL - PRIMARY:**

4. Architectural Style/Building type (Ex. Victorian/Residence): Terrace Duplex with Italianate details

5. Primary Exterior Wall Material(s): Stuccoed Brick 6: Primary Exterior Roof Material(s): Asphalt

- 7. General Architectural Description (Briefly describe property as it exists today, including no. of stories, size, window types and materials, condition, and special design features, such as towers or bay windows): 1 story, 1116 sqft., rectangular dwelling with flat roof and decorative dogtooth and dentil brickwork on front façade at cornice, at lintel and window surrounds of arched hood molds, and at sill and water table levels. Two center entrances have stuccoed transoms with metal security doors atop concrete stoops and two steps. Unit 1027 has two, tall, narrow, 4/4-light double-hung vinyl sash windows with stone sills and metal security bars. Unit 1031 has one square, 18-light, vinyl slider-style window with one, long stone sill and metal security bars. East façade has one small, double-hung vinyl sash window with arched hood mold surround.
- 7a. Distinctive Features: Arched hood molds, decorative dogtooth and dentil brickwork on front façade at cornice
- **8: Construction History:** Since 1999, stucco covers brick facade, transoms, segmental arched lintels over unit 1027 window openings and both entrances; original large, squared window opening in unit 1031 reduced. Source (If known): 5DV6058, 1999
- 9: Landscape or Special Setting Features: Concrete walkway flush with sandstone sidewalk; no fence
- **10**: **Associated existing buildings, features, or objects**: 1882 two-story residence now addressed as 1035 W. 12<sup>th</sup> Avenue is sited west of the duplex. Three metal sheds separate 2-story residence from duplex.

#### **RECORDING INFORMATION:**

**11. Date Form Completed**: March 2019 **12. Completed by**: Fairhill & Co.

CONTRIBUTING STATUS (Check one only): 

☑ CONTRIBUTING ☐ NON-CONTRIBUTING

13. Architect (If known):		Source (If known):			
14. Builder/Contractor (If known): J.L. Tuttle		Source (If known): 1890 Permit #1377			
16. Original/Historic Uses:	Mrs. J.C. Napheys Residence/Duplex Residence/ Duplex	Source (If known): 5DV6058, 1999			
18. Historic Building/Struc	18. Historic Building/Structure Name (Typically first owner/occupant): Napheys				
19. Owner name and addr	ess (If different from str	eet address):			
MARQUEZ, SELINA N 3355 W 26TH AVE DENVER, CO 80211-4		E OR REAR 40FT OF LTS 19 & 20 BLK 14 HUNTS ADD			
20: Historical background (Describe briefly history of property, important occupants, historic events, etc.):  The lot was initially owned by Alexander Cameron Hunt (4 <sup>th</sup> Territorial Governor) beginning in the 1860s. In 1880, William Merriman granted a warranty deed to Henry Cole for lots 19 and 20, Block 14. The first residential listing found for this properties in 1882 when Mrs. Josephine C. Napheys and John L. Tuttle, carpenter, were listed as residents of 303 s 10 <sup>th</sup> , readdressed 1200 s 10 <sup>th</sup> (Lipan) in 1887 and now addressed as 1035 W. 12 <sup>th</sup> Avenue. Napheys family lived at 1200 N. Lipan through 1907. In 1890, Mrs. J.C. Napheys was listed as owner on a building permit issued for a brick dwelling on lots 19 and 20, estimated to cost \$750. J.L. Tuttle, who lived onsite, was identified as the builder. In 1893, Peter Doerr resided here. He was a painter of the City Cable Railway. In 1907, Thomas C. Brewster acquired the western portion of these lots when he resided at 1135 Lipa and worked as a porter for the Gano-Downs Clothing Co.; in 1911, he resided next door to this duplex at 1200 N. Lipan.  In 1911, the western portion of these lots were conveyed to Joseph Goodman, a shoemaker, who was listed as residing in un 1031 in 1915 and 1920. In October 1921, Bessie Rosenblum was grantee to a warranty deed on this parcel and four days late.					
•	•	rcel was acquired by John E. Gustafson and in 1925 conveyed to Bernhard Varner T. Ball was grantee to an Executors Deed. In 1999, John D. Valdez			
21. Attachments (Historic	nhotos, newsnaner artic	cles, other information that is important to this property's history)?			

REVIEW BOX - TO BE COMPLETED BY LANDMARK PRESERVATION STAFF - PLEASE DO NOT REMOVE THIS BOX:

Date:

**Summary of Information Updated on Form:** 

If yes, please list and describe attachments and sources: 5DV6058, 1999

☐ Yes

Checked by:

**HISTORICAL:** 



**Photo: South elevation** 

#### **IDENTIFICATION:**

1. District Name: La Alma Lincoln Park Historic Cultural District

2. Building/Structure Street Address: 1035 West 12th Avenue/ 1200 Lipan

**3. Date of Construction**: 1882 **Source (If different from assessor):** 1882 City Directory

# **ARCHITECTURAL - PRIMARY:**

4. Architectural Style/Building type (Ex. Victorian/Residence): Italianate

**5. Primary Exterior Wall Material(s):** Stuccoed frame

**6: Primary Exterior Roof Material(s):** Asphalt

**7. General Architectural Description (Briefly describe property as it exists today, including no. of stories, size, window types and materials, condition, and special design features, such as towers or bay windows): 2** stories, 1346 sqft., front gable with bargeboard, overhanging eaves and louvered wood-framed vent on front gable. Tall, narrow, 4/4-light, double-hung vinyl sash windows with architrave wood surrounds flank the centered door openings on both 1<sup>st</sup> and 2<sup>nd</sup> stories. Full-width front porch and 2<sup>nd</sup> story balcony span front façade; balcony has shed roof. Original Italianate-style, slender, full-height wood square columns support deck and balcony roof with spindle and dentil decorative trim, and wood balustrades atop concrete porch deck & steps. Entrance and balcony doors are newer wood paneled. Both north and south elevations have two windows on each 1<sup>st</sup> and 2<sup>nd</sup> stories with architrave wood surrounds. 2' high lattice is attached to porch's west balustrades. Stairway on east elevation accesses 2<sup>nd</sup> story deck.

7a. Distinctive Features: 2-story porch

8: Construction History (Dates of major additions, alterations, demolitions): No major additions

Source (If known): 5DV6058, 1999

9: Landscape or Special Setting Features): Concrete walkway flush with sidewalk; 3' chainlink fence surrounds yard.

**10**: **Associated existing buildings, features, or objects:** 3 detached metal sheds sited in back yard. 1027-1031 W. 12<sup>th</sup> Avenue duplex constructed in 1890 by property owner share lots 19 and 20.

### **RECORDING INFORMATION:**

**11. Date Form Completed**: March 2019 **12. Completed by**: Fairhill & Co.

HISTORICAL:  13. Architect (If known):  14. Builder/Contractor (If known):		Source (If known):	
15. Original Owner:	Mrs. Josephine C. (B.F.) Napheys	<b>Source (If known):</b> 1882 City Directory and 1890 Building Permit	
16. Original/Historic Use 17: Current Use:	es: Residence Residence		
18. Historic Building/Stre	ucture Name (Typically first owner/	occupant): Napheys/Brewster/Hind	
19. Owner name and add TORRES, EDIT M TORRES, JUDY A 151 S ELIOT ST DENVER, CO 80219	OF S/2 (	ADD B14 W 110FT OF L20 &	
The lot was initially owner Merriman granted a war was in 1882 when Mrs. Josephine?) was listed as Broadway. Mr. Tuttle was	ed by Alexander Cameron Hunt (4 <sup>th</sup> 1 ranty deed to Henry Cole for lots 19 osephine C. Napheys and John L. Tut 7. The Napheys family continued to residing here; he was a clerk for the as still residing at 1200 s 10 <sup>th</sup> (Lipan)		
In 1928, Mrs. Brewster w 1135-1139 Lipan, the 189	vas widowed and living here with Wi 90 commercial/residence. In 1933, North was controlled the property was contro	his parcel in 1907, and resided here with his wife, Belle C. Brewster. Iliam F. and Ethel O. Hind. Mr. Hind was the owner/builder of William & Ethel Hind were listed as the resident owners. Ethel O. conveyed to Jesse D. and Mary E. Sanchez via a will and court order	
21 Attachments (Histor	ic photos nowspapar articles othe	r information that is important to this property's history)?	

REVIEW BOX - TO BE COMPLETED BY LANDMARK PRESERVATION STAFF - PLEASE DO NOT REMOVE THIS BOX:

Date:

**Summary of Information Updated on Form:** 

Checked by:

If yes, please list and describe attachments and sources:



**Photo: South elevation** 

#### **IDENTIFICATION:**

1. District Name: La Alma Lincoln Park Historic Cultural District

2. Building/Structure Street Address: 1115-1119 West 12<sup>th</sup> Avenue

3. Date of Construction: 1911 Source (If different from assessor):

#### **ARCHITECTURAL - PRIMARY:**

4. Architectural Style/Building type (Ex. Victorian/Residence): Terrace Duplex

5. Primary Exterior Wall Material(s): Brick6: Primary Exterior Roof Material(s): Asphalt

- **7. General Architectural Description:** 1 story, 1344 sqft., flat roof, corbelled cornice and quoins. Each unit has off-center entry with transom and a large 1/1-light, double-hung vinyl sash windows sheltered by wide, projecting, hipped-roof porch with full-height column supports, wood balustrades, wood floors, and brick bases (partially covered). Between the porches are two narrower, 1/1-light, double-hung vinyl sash windows and square vents above. All windows have segmental arched lintels with molded brick and rock-faced stone sills and secured with wrought iron bars.
- 7a. Distinctive Features: Stepped brick cornice, arched windows, porch form and columns
- **8: Construction History (Dates of major additions, alterations, demolitions):** Masonry painted **Source (If known):** 5DV6059, 1999
- 9: Landscape or Special Setting Features (Include historic and non-historic features, such as location facing onto parkway, fences, changes to front yard slope, etc.): Porch is two-steps off flagstone pad flush with sandstone sidewalk; no fence.
- 10: Associated existing buildings, features, or objects: 1203-1207 N. Lipan occupies eastern portion of lots 21 and 22.

### **RECORDING INFORMATION:**

**11. Date Form Completed**: March 2019 **12. Completed by**: Fairhill & Co.

HISTORICAL: 13. Architect (If known 14. Builder/Contractor	•	Source (If known): Source (If known):
15. Original Owner: 16. Original/Historic U	Pollock ses: Residence/Duplex	Source (If known): Grantee records & City Directories
17: Current Use:	Residence/Duplex	
18. Historic Building/St	tructure Name (Typically first	owner/occupant):
	ddress (If different from stre	et address):
MOON, MATTHEN	N S	W 43.2FT OF LTS 21 & 22 BLK 15

MOON, MATTHEW S

1230 S CLAYTON ST

DENVER, CO 80210-2015

**HUNTS ADD** 

Also owns 1203-1207 N. Lipan

## 20: Historical background (Describe briefly history of property, important occupants, historic events, etc.):

The lot was initially owned by Alexander Cameron Hunt (4<sup>th</sup> Territorial Governor) beginning in the 1860s. On February 19, 1877, he conveyed lots 21 and 22 to John Maxey. In 1881, Nathaniel W. Sample purchased these lots and built his home addressed eventually as 1207 Lipan. Mr. Sample was significant to Denver's history as the General Superintendent of the Denver & Rio Grande railroad (DxRG). In 1871, he accepted the position of foreman of DxRG machine shops, bringing with him the first three engines used by that railroad. In 1876, he became D&RG's Master Mechanic at Burnham Yards. In 1882, Sample was elected to City Council and in 1885, he was elected to the School Board for District #2. Sample also served as the first President of the Burnham Library Association and was associated with the Burnham Church. By 1892, Sample was the general superintendent of the entire D&RG system, embracing more than 1,600 miles of standard and narrow gauge.

On November 26, 1897, Christiana Pollock acquired this property. The Pollock family lived in Sample's house until the early 1920s. In 1911, this duplex was constructed on the western 43 feet of lots 21 and 22. The first resident in unit 1115 appears to have been James J. Embury, foreman for DxRG. The Embury family arrived on the West Side in 1879. The first resident in unit 1119 appears to have been Harvey T. Golden (no occupation). In 1915, Alfred E. Karrer, chef at the Denver Athletic Club resided in unit 1119 and in 1920, George H. Tweedy, who worked at Hungarian Flour Mills, resided in unit 1119.

W.S. (William Sherman) Moore acquired this parcel (lots 21 and 22) on January 8, 1921 and lived in Sample's home with his wife, Elizabeth L. Moore, through 1940. Mr. Moore was associated with an express business. May and Ben Judelovitz acquired the parcel in September 1941, with Ben's half interest sold to Hyman & Lucille Suson in August 1944. The master property record indicates that both structures on lots 21 and 22 were owned as one parcel until 1980, when this duplex was owned by Gregory Williams, separately from the owner of Sample's home. In 1999, this duplex was owned by Montoya Property Investments (who also owned 1110 and 1114 W. 13<sup>th</sup> Avenue). Currently, one person owns both structures on lots 21 and 22.

# 21. Attachments (Historic photos, newspaper articles, other information that is important to this property's history)? ☐ Yes

If yes, please list and describe attachments and sources: 5DV6059, 1999

REVIEW BOX - TO BE COMPLETED BY LANDM	ARK PRESERVATION STAFF – PLEASE DO NOT REMOVE THIS BOX:
Checked by: Summary of Information Updated on Form:	Date:



**Photo: East & North elevations** 

### **IDENTIFICATION:**

- 1. District Name: La Alma Lincoln Park Historic Cultural District
- **2. Building/Structure Street Address:** 1120 1122 West 12<sup>th</sup> Avenue See also: 1178 Mariposa (attached bungalow building along Mariposa)

3. Date of Construction: ca 1900 Source (If different from assessor): No info available

#### **ARCHITECTURAL - PRIMARY:**


- 4. Architectural Style/Building type (Ex. Victorian/Residence): Terrace
- 5. Primary Exterior Wall Material(s): Brick6: Primary Exterior Roof Material(s): Asphalt
- 7. General Architectural Description (Briefly describe property as it exists today, including no. of stories, size, window types and materials, condition, and special design features, such as towers or bay windows): 1 story terrace duplex attached to 1178 Mariposa.
- 7b. Commercial Structure Distinctive Features: Decorative brick work
- **8: Construction History (Dates of major additions, alterations, demolitions):** Addition to west attaching it to 1178 Mariposa after 1954. The interior has been renovated so the building could serve as a social/meeting place and medical clinic. **Source (If known):** Phil Goodstein, How the West Side Won
- 9: Landscape or Special Setting Features (Include historic and non-historic features, such as location facing onto parkway, fences, changes to front yard slope, etc.): Concrete walkway flush with sidewalk
- 10: Associated existing buildings, features, or objects (Such as accessory structures, garages, etc.), including approximate dates of construction if known: Detached garage

#### **RECORDING INFORMATION:**

**11. Date Form Completed**: March 2019 **12. Completed by**: Fairhill & Co.

HISTORICAL: 13. Architect (If known): 14. Builder/Contractor (If known):	Source (If known): Source (If known):
<ul><li>15. Original Owner:</li><li>16. Original/Historic Uses: Residence</li><li>17: Current Use: Industrial/Social Recreation</li></ul>	Source (If known):
18. Historic Building/Structure Name (Typically first owner/o	occupant):
19. Owner name and address (If different from street address	ss):
No info available	
<b>20: Historical background (Describe briefly history of proper</b> The lot was initially owned by Alexander Cameron Hunt (4 <sup>th</sup> T 1122-1124 W. 12 <sup>th</sup> Avenue depicted on 1905 Baist Map	ty, important occupants, historic events, etc.): erritorial Governor) beginning in the 1860s. Duplex addressed as
Became an extension of the Auraria Community Center after	1954.
21. Attachments (Historic photos, newspaper articles, other  ☐ Yes	r information that is important to this property's history)?
If yes, please list and describe attachments and sources: 5D\	/6060, 1999
REVIEW BOX - TO BE COMPLETED BY LANDMARK PR	ESERVATION STAFF – PLEASE DO NOT REMOVE THIS BOX:
Checked by: Date: Summary of Information Updated on Form:	





Address: 1105 - 1107 W 13TH AVE	Contributing: ⊠Yes □No
Name (if known):	Style/Type: Terrace duplex
Construction Date: 1908	Accessory structures: no

Additional Information: Building Material: Brick. Building use: ROWHOUSE

Distinctive Features: Decorative cornice and stepped parapet, wood porch columns, stone porch

wall cap





Address: 1109 - 1111 W 13TH AVE	Contributing: ⊠Yes □No
Name (if known):	Style/Type: Terrace duplex
Construction Date: 1908	Accessory structures: no

Additional Information: Building Material: Brick. Building use: ROWHOUSE

Distinctive Features: Decorative cornice and stepped parapet, wood porch columns, stone porch wall cap





Additional Information: Building Material: Stucco/Brick. Building use: ROWHOUSE

Distinctive Features: Wood porch columns








Distinctive Features: Arched window in gable face





Address: 1125 W 13TH AVE	Contributing: □Yes ⊠No	
Name (if known):	Style/Type: New construction	
Construction Date: 2012	Accessory structures: no	
Additional Information, Duilding Material, New compacts siding partonial, Duilding year CINCLE		

Additional Information: Building Material: New composite siding material. Building use: SINGLE FAMILY





Distinctive Features: Arched window in gable face





Address: 1133 W 13TH AVE
Contributing: ⊠Yes □No

Name (if known):
Style/Type: Italianate Cottage

Construction Date: 1890
Accessory structures: no

Additional Information: Building Material: painted brick. Building use: SINGLE FAMILY

Distinctive Features: Arched window in gable face, decorative window hoods, door transom





Distinctive Features: Arched window in gable face, decorative window hoods



Photo: North elevation

### **IDENTIFICATION:**

1. District Name: La Alma Lincoln Park Historic Cultural District

2. Building/Structure Street Address: 1020 – 1022 W. 13<sup>th</sup> Avenue

3. Date of Construction: 1910 Source (If different from assessor):

## **ARCHITECTURAL - PRIMARY:**

4. Architectural Style/Building type (Ex. Victorian/Residence): Terrace Duplex

5. Primary Exterior Wall Material(s): Brick6: Primary Exterior Roof Material(s): Asphalt

- **7. General Architectural Description:** 1 story, 1408 sqft., red brick rectangular building on raised concrete foundation with flat roof and embellished with contrasting yellow brick corbelled cornice, brackets, quoins, window and door surrounds and red brick segmental arched lintels. Each centered entrance has a paneled and glazed door with security screen that is sheltered by a hipped roof partial-width porch with wood column supports atop solid brick balustrade with concrete trim, concrete and stone steps rising half-story from street. Flanking the entrance are the original 1/1, double-hung wood sash windows with stone sills.
- 7a. Distinctive Features: Stepped brick cornice, wood porches, decorative brick work, arched openings
- **8: Construction History:** Frame shed roof open projection on south (rear addition); painted concrete foundation; west wall stuccoed and window altered to slider style and segmental arched window covered. **Source (If known):** 5DV4823, 1999
- **9: Landscape or Special Setting Features**: Half flight of concrete steps meet sandstone sidewalk with zero setback along street and alley.
- 10: Associated existing buildings, features, or objects (Such as accessory structures, garages, etc.), including approximate dates of construction if known:

#### **RECORDING INFORMATION:**

**11. Date Form Completed**: March 2018 **12. Completed by**: Fairhill & Co.

15. Original Owner: 16. Original/Historic Uses	· Rasidanca	Source (If know	n):
17: Current Use:	Residence		
18. Historic Building/Stru	cture Name (Typically firs	t owner/occupant):	Dugan/Mares
19. Owner name and add	ress (If different from stre	eet address):	
MARES, FRANCES C		W 60 FT OF L 39 & 4 HUNTS ADD	40 BLK 14
In the family since 19	63? Current owner since	1992.	
The lot was initially owned transactions regarding lot July 10 and culminated on	d by Alexander Cameron F s 39 & 40, Block 14 began	Hunt (4 <sup>th</sup> Territorial Governo I when a deed of trust was Murphy granted McKair a	cupants, historic events, etc.): or) beginning in the 1860s. In 1884, a series of granted by John W. Murphy to Jane McKair on warranty deed. The parcel remained vacant at
(see also 1275-1277 Kalan	nath). In 1911, Mr. Willia In February 1912, the pi	ms, President of the Ameri roperty was conveyed to Fr	plexes were constructed on lots 39 & 40 in 1910 ican Printing and Publishing company, was listed rank Dugan, who held ownership for 32 years,
			ervas. Between 1940-1945, Fred R. and Catherine osephine Miera were the owners residing in the
In 1946, the original two-l Avenue) who later that ye	· · · · · ·		the west 60' of these two lots (1020-1022 W. 13 <sup>th</sup>
	es was listed as the owner	living in 1020 W. 13 <sup>th</sup> Aver	nit while Joseph & Frances Hernandez rented 1022 nue. In 1992, Frances C. Mares became the
☐ Yes			at is important to this property's history)?
If yes, please list and desc	ribe attachments and so	urces: 5DV4823, 1999	
REVIEW BOX - TO BE	COMPLETED BY LANDIN	MARK PRESERVATION ST	TAFF – PLEASE DO NOT REMOVE THIS BOX:
Checked by:		Date:	

Source (If known):

Source (If known):

**Summary of Information Updated on Form:** 

**HISTORICAL:** 

13. Architect (If known):

14. Builder/Contractor (If known):



**Photo: West & North elevation** 

#### **IDENTIFICATION:**

1. District Name: La Alma Lincoln Park Historic Cultural District

2. Building/Structure Street Address: 1038 W. 13<sup>th</sup> Avenue

**3. Date of Construction**: 1881 **Source**: 1881 City Directory

#### **ARCHITECTURAL - PRIMARY:**

4. Architectural Style/Building type (Ex. Victorian/Residence): Queen Anne Cottage

5. Primary Exterior Wall Material(s): Brick6: Primary Exterior Roof Material(s): Asphalt

- 7. General Architectural Description: 1 ½ story, 1727 sqft., hipped roof with flat center & overhanging eaves; coarse, rock foundation. North façade has projecting gabled square bay with round arched single-pane window with brick hood mold & stone sill on gable face, projecting porch with original engaged chamfered supports & scroll-sawn brackets, centered entrance with blocked transom, 5- 1/1 windows with segmental arches, keystones & brick sills, concrete deck & steps. East of gabled dormer is a brick gabled dormer with a rectangular 1/1, double-hung vinyl window with similar surrounds as other gable windows. West façade has gabled dormer with window & embellisment similar to north façade; projecting full-width concrete slab porch with similar original supports & brackets as north façade; off-center entrance with slab door & blocked transom sits south of 2 tall, narrow 1/1-light, double-hung vinyl windows with segmental arches, keystones & brick sills. 1 ½ -story rear addition clad in painted vertical composite slats with one rectangular window on first story.
- 7a. Distinctive Features: Arched windows in gables, paired wood porches
- **8: Construction History:** Major 1 ½ -story addition attached to east façade with gable roof that extends above original roofline; painted masonry, altered porch supports & entrance doors. **Source (If known):** 5DV4824, 1999
- **9: Landscape or Special Setting Features:** Concrete walkway steps up from sidewalk on north & west elevations; yard surrounded by 3' wood horizontal slat fencing; square stone pillars with caps flank wood gates
- 10: Associated existing buildings, features, or objects: Detached garage

# **RECORDING INFORMATION:**

**11. Date Form Completed**: March 2018 **12. Completed by**: Fairhill & Co.

13. Architect (If known):	Source (If known):
14. Builder/Contractor (If known):	Source (If known):
<ul> <li>15. Original Owner: Henry C. Ensminger</li> <li>16. Original/Historic Uses: Residence</li> <li>17: Current Use: Residence</li> </ul>	Source (If known): 1881 City Directory
18. Historic Building/Structure Name: Ensminger/Jessie S	Spotswood Bowles
19. Owner name and address (If different from street address RIDDELL, EVAN G LOTS 1	dress): & 2 BLK 14 HUNTS ADD
Olive Street or S. 10 <sup>th</sup> Streets (W. 13 <sup>th</sup> Avenue or Lipan) co the family business of Ensminger & Davis, a foundry and n	date for this residence, however, no listing for this address either on uld be found until the 1881 Directory. Henry C. Ensminger worked in nachine shop located on Larimer, northwest corner of 8 <sup>th</sup> Street, which in 1881, the firm then operated under the name of Denver Foundry
one year. No listing for the residence could be found in 18	ouilt the house at 1038 W. 13 <sup>th</sup> Avenue in 1881 and lived there only 882 but in 1883 John and Sallie Shaman made this their home e residence began to be addressed as 1038 West 13 <sup>th</sup> Avenue. In d with the Jockey Club Wine, Liquor & Cigar Company.
whom she married in 1912. Jessie Bowles, born in Massac widow of Littleton founder Col. Robert J. Spotswood, who	operty and lived here with her second husband, Edward V. Bowles, chusetts in 1864, moved to Evans, Colorado as a child. She was the was a pioneer stage coach operator that created several stagelines in eer, Joseph W. Bowles. Edward Bowles died in 1931 while Jessie lived R.W. Spotswood, Sr.
In 1974, Steven H. Davis lived here and in 1999, the owner	rs were Frank L. and Marie S. Pena who lived on Grove Street.
21. Attachments (Historic photos, newspaper articles, of ☐ Yes  If yes, please list and describe attachments and sources:	ther information that is important to this property's history)?
,, p	· · · · · · - · · · · · · · · · ·
REVIEW BOX - TO BE COMPLETED BY LANDMARK	PRESERVATION STAFF – PLEASE DO NOT REMOVE THIS BOX:

Date:

**Summary of Information Updated on Form:** 

Checked by:

**HISTORICAL:** 



Photo: North elevation

### **IDENTIFICATION:**

District Name: La Alma Lincoln Park Historic Cultural District
 Building/Structure Street Address: 1102 West 13<sup>th</sup> Avenue

3. Date of Construction: 1883 Source (If different from assessor): 1883 City Directory

#### **ARCHITECTURAL - PRIMARY:**

4. Architectural Style/Building type (Ex. Victorian/Residence): Italianate Cottage

5. Primary Exterior Wall Material(s): Brick6: Primary Exterior Roof Material(s): Asphalt

- **7. General Architectural Description:** 1 story 826 sq. ft with flat-topped hip roof with interesecting front gable, barge board and overhanging eaves. Gable face has small segmental arched window with brick hood mold and tooled stone sill. Foundation is covered by concrete with slight water table projection. Off center entrance sits west of two, tall, narrow 1/1 vinyl sash windows with inverted U-shape brick mold with keystone and tooled stone sills. Entry has solid paneled door with glazed transom and comparable hood mold & keystone; uncovered concrete stoop. East elevation has 3, 1/1-light double-hung vinyl sash windows.
- 7a. Distinctive Features: Arched window in gable, decorative window hoods, door transom

8: Construction History: Masonry painted Source (If known):

- 9: Landscape or Special Setting Features (Include historic and non-historic features, such as location facing onto parkway, fences, changes to front yard slope, etc.): Stepping stones one step up from sandstone sidewalk
- **10: Associated existing buildings, features, or objects:** One of 5 houses of comparable style constructed in 1883 (1102-1118 W. 13<sup>th</sup> Avenue)

### **RECORDING INFORMATION:**

**11. Date Form Completed**: March 2019 **12. Completed by**: Fairhill & Co.

14. Builder/Contractor (If known):	Source (If known):	
<ul><li>15. Original Owner:</li><li>16. Original/Historic Uses: Residence</li><li>17: Current Use: Residence</li></ul>	Source (If known):	
18. Historic Building/Structure Name (Typically first owner	er/occupant): Luis Garcia/ Frank Anaya	
19. Owner name and address (If different from street add	dress):	
LE COUTEUR, SIMON JUSTIN CLIVE	E 27.05 FT OF L 38 TO 40 INC BLK 15 HUNTS ADD	
<b>20:</b> Historical background (Describe briefly history of property, important occupants, historic events, etc.): The lot was initially owned by Alexander Cameron Hunt (4 <sup>th</sup> Territorial Governor) beginning in the 1860s. These lots were acquired by Henry Cole from Melissa Hotchkiss in November 1879 and in 1881 conveyed to William G. Evans. The first residential listing was in 1883 when Charles G. George resided at 249 Olive, readdressed in 1887 as 1102 W. 13 <sup>th</sup> Avenue. In 1885-1887, Alfred S. White, candymaker, resided here. The masonry structure was depicted on the 1887 Robinson map although the Denver Assessor record indicates a construction date of 1890.		
Peter Schilling was grantee to a transaction dated Sept. 29, 1913. His family owned lots 38 to 40 until September 1936 when sold to Jackson M. Seawell, who subdivided these lots in October 1946 with 1102's portion acquired by Luis G. Garcia. Mr. Garcia was a resident here since 1940.		
Colorado's Legislature. During his first session as State Rep	4 when he was elected the second youngest lawmaker to serve in presentative for the West Side, he sponsored the bill that created the was selected chairman of the commission in 1965. See attached	
☐ Yes	her information that is important to this property's history)?  5DV.6061, 1999; Anaya biography prepared by Fairhill & Co. (2018)	
REVIEW BOX - TO BE COMPLETED BY LANDMARK	PRESERVATION STAFF – PLEASE DO NOT REMOVE THIS BOX:	
Checked by: Date Summary of Information Updated on Form:	e:	

Source (If known):

**HISTORICAL:** 

13. Architect (If known):



**Photo: North elevation** 

## **IDENTIFICATION:**

1. District Name: La Alma Lincoln Park Historic Cultural District
2. Building/Structure Street Address: 1106 West 13<sup>th</sup> Avenue

**3. Date of Construction**: 1883 **Source (If different from assessor):** 1883 City Directory

## **ARCHITECTURAL - PRIMARY:**

4. Architectural Style/Building type (Ex. Victorian/Residence): Italianate Cottage

5. Primary Exterior Wall Material(s): Brick6: Primary Exterior Roof Material(s): Asphalt

## 7. General Architectural Description:

1 story 560 sq. ft., flat-topped hip roof with interesecting front gable, barge board and overhanging eaves. Gable face has small segmental arched window with brick hood mold and tooled stone sill. Foundation is covered by concrete with slight projection at water table. Off center entrance sits west of two, tall, narrow 1/1 vinyl sash windows with inverted U-shape brick mold with keystone and tooled stone sills. Entry has wood door with offset, narrow, vertical glazing with door surround of comparable hood mold & keystone; uncovered concrete stoop.

7a. Distinctive Features: Arched window in gable, decorative window and door hoods

**8: Construction History (Dates of major additions, alterations, demolitions):** Transom over entry removed. **Source (If known):** 5DV6062

9: Landscape or Special Setting Features: Concrete walkway flush with sidewalk; yard separated by 3' wrought iron fencing

10: Associated existing buildings, features, or objects (Such as accessory structures, garages, etc.), including approximate dates of construction if known: One of 5 houses of comparable style constructed in 1883 (1102-1118 W. 13<sup>th</sup> Avenue)

# **RECORDING INFORMATION:**

**11. Date Form Completed**: March 2019 **12. Completed by**: Fairhill & Co.

HISTORICAL.			
13. Architect (If known	n):	Source (If known):	
14. Builder/Contractor (If known):		Source (If known):	
15. Original Owner:		Source (If known):	
16. Original/Historic U	ses: Residence		
17: Current Use:	Residence		
18. Historic Building/S	tructure Name (Typically first	owner/occupant):	
19. Owner name and a	address (If different from stre	et address):	
DELMAGE, NICC BOWICK, BRIAN		W 24 FT OF E 51.05 FT OF TO 40 INC BLK 15 HUNTS	

### 20: Historical background (Describe briefly history of property, important occupants, historic events, etc.):

The lot was initially owned by Alexander Cameron Hunt (4<sup>th</sup> Territorial Governor) beginning in the 1860s. This parcel is a portion of lots 38 to 40 acquired by Henry Cole from Melissa Hotchkiss in November 1879 and conveyed in 1881 to William G. Evans. The first residential listing found was in 1883 when Mrs. Ellen Berry was residing at 247 Olive that was readdressed in 1887 as 1106 W. 13<sup>th</sup> Avenue. The masonry structure was depicted on the 1887 Robinson map although the Denver Assessor record indicates a construction date of 1890.

Peter Schilling was grantee to a transaction dated Sept. 29, 1913 for lots 38 to 40. His family owned them until September 1936 when sold to Jackson M. Seawell who subdivided these lots in October 1946 with 1106's portion acquired by George A. and Matilda C. Bent in December.

In 1931, Lawrence and Mary Lucero resided here and Theresa Castillo was the resident in 1940. In 1999, the house was owned by Thomas McAlister.

Josie Acosta came to Denver from Pueblo at age 5 years and lived at 1106 W. 13th Avenue. She was active in *Viva Kennedy!* and was an early member of *Los Voluntarios*, for which she was its historian, keeping a scrapbook of events. She was also a founder of the *Crusade for Justice*, Josie Acosta, worked in the neighborhood to provide a better space for seniors. As an adult she moved to other locations around the La Alma Lincoln Park neighborhood. Her efforts led to her greatest honor: the naming of the "Josie Acosta Senior Wing Addition" at the new La Alma Recreation Center located in the Park. Mrs. Acosta was also appointed by Mayor Wellington Webb to the Latino Advisory Council and twice was named *La Reyña* of the Cinco de Mayo Festival, the largest of its kind in the U.S.

21. Attachments (Historic photos, newspaper articles, other information that is important to this property's history)? 

☐ Yes

If yes, please list and describe attachments and sources: 5DV 6062, 1999

REVIEW BOX - TO BE COMPLETED BY LANDMARK PRESERVATION STAFF – PLEASE DO NOT REMOVE THIS BOX:	
Checked by: Summary of Information Updated on Form:	Date:

HISTORICAL .



**Photo: North elevation** 

### **IDENTIFICATION:**

1. District Name: La Alma Lincoln Park Historic Cultural District
2. Building/Structure Street Address: 1110 West 13<sup>th</sup> Avenue

**3. Date of Construction**: 1883 **Source (If different from assessor):** 1883 City Directory

#### **ARCHITECTURAL - PRIMARY:**

4. Architectural Style/Building type (Ex. Victorian/Residence): Italianate Cottage

5. Primary Exterior Wall Material(s): Brick
6: Primary Exterior Roof Material(s): Asphalt

- 7. General Architectural Description: 1 story 560 sq. ft with flat-topped hip roof with interesecting front gable, barge board and overhanging eaves and stone foundation. Gable face has small segmental arched window with brick inverted U-shape hood mold and stone sill. Off center entrance with slab door sits west of large rectangular opening with side-by-side double-hung 6/6-light vinyl sash window with projecting stucco-framed opening, with double row of brick sills atop two stone sills. Uncovered stoop and concrete block and brick balustrade with concrete trim accessed from the east side.
- 7a. Distinctive Features: Arched window in gable
- 8: Construction History (Dates of major additions, alterations, demolitions): Masonry painted. Front façade altered eliminating two, tall, narrow window openings. Transom above entry filled in with brick. Alterations completed prior to 1999. Source (If known): 5DV6063, 1999
- **9: Landscape or Special Setting Features:** Partial sandstone walkway one step up from sidewalk; yard separated by 3' wrought iron fence.
- **10: Associated existing buildings, features, or objects:** One of 5 houses of comparable style constructed in 1883 (1102-1118 W. 13<sup>th</sup> Avenue)

# **RECORDING INFORMATION:**

**11. Date Form Completed**: March 2019 **12. Completed by**: Fairhill & Co.

HISTORICAL:  13. Architect (If known):  14. Builder/Contractor (If known):	Source (If known): Source (If known):		
<ul><li>15. Original Owner:</li><li>16. Original/Historic Uses: Residence</li><li>17: Current Use: Residence</li></ul>	Source (If known):		
18. Historic Building/Structure Name (Typically first owner/	occupant):		
19. Owner name and address (If different from street address	ss):		
MONTOYA PROPERTY INVESTMENTS 720 INCA ST DENVER, CO 80204-4423	W 24 FT OF E 75.05 FT OF L 38 TO 40 INC BLK 15 HUNTS ADD		
lots 38 to 40 were acquired by Henry Cole from Melissa Hotol residential listing was in 1883 when Albert A. Unruh, a carpe	erritorial Governor) beginning in the 1860s. In November 1879,		
Peter Schilling was grantee to a transaction dated Sept. 29, 1913. His family owned lots 38 to 40 until September 1936 when sold to Jackson M. Seawell, who subdivided these lots in November 1946 with 1110's portion acquired by Robert H. & Mildred D. Drennan.			
Property has been owned by Montoya Property Investments since 1995.			
<ul> <li>21. Attachments (Historic photos, newspaper articles, other information that is important to this property's history)?</li> <li>x□ Yes</li> <li>If yes, please list and describe attachments and sources: 5DV6063, 1999</li> </ul>			
REVIEW BOX - TO BE COMPLETED BY LANDMARK PRESERVATION STAFF – PLEASE DO NOT REMOVE THIS BOX:			
Checked by: Date:			

**Summary of Information Updated on Form:** 



**Photo: North elevation** 

#### **IDENTIFICATION:**

District Name: La Alma Lincoln Park Historic Cultural District
 Building/Structure Street Address: 1114 West 13<sup>th</sup> Avenue

**3. Date of Construction**: 1883 **Source (If different from assessor):** 1883 City Directory

# **ARCHITECTURAL - PRIMARY:**

4. Architectural Style/Building type (Ex. Victorian/Residence): Italianate Cottage

5. Primary Exterior Wall Material(s): Brick6: Primary Exterior Roof Material(s): Asphalt

- **7. General Architectural Description:** 1 story 560 sq. ft with flat-topped hip roof with interesecting front gable, barge board and overhanging eaves. Gable face has small segmental arched window with brick hood mold and tooled stone sill. Foundation is covered by concrete with slight projection at water table. Off center entrance sits west of two original, tall, narrow 1/1-light, double-hung, wood sash windows with inverted U-shape brick mold with keystone and tooled stone sills. Entry door with glazing in upper portion and lower portion of paneled wood and original glazed transom with comparable hood mold & keystone and concrete stoop.
- 7a. Distinctive Features: Arched window in gable, decorative window hoods, door transom
- **8: Construction History (Dates of major additions, alterations, demolitions):** Painted masonry **Source (If known):** 5DV6064, 1999
- **9: Landscape or Special Setting Features:** Concrete walkway one step up from sandstone sidewalk; yard separated by 3' chainlink fencing and wrought iron gate.
- **10: Associated existing buildings, features, or objects:** One of 5 houses of comparable style constructed in 1883 (1102-1118 W. 13<sup>th</sup> Avenue)

## **RECORDING INFORMATION:**

**11. Date Form Completed**: March 2019 **12. Completed by**: Fairhill & Co.

HISTORICAL:	
13. Architect (If known):	Source (If known):
14. Builder/Contractor (If known):	Source (If known):
15. Original Owner:	Source (If known):
16. Original/Historic Uses: Residence	
17: Current Use: Residence	
18. Historic Building/Structure Name (Typically first own	ner/occupant):
19. Owner name and address (If different from street ad	ldress):
MONTOYA, SUZAN	W. 2.4 PT OF F 00.05 PT OF L 20
PO BOX 13352	W 24 FT OF E 99.05 FT OF L 38
DENVER, CO 80201-3352	TO 40 INC BLK 15 HUNTS ADD
acquired by Henry Cole from Melissa Hotchkiss in Novem residential listing found was in 1883 when Francis E. Shaf Street to reside at 243 Olive that was readdressed as 111 1887 Robinson map although the Denver Assessor record Peter Schilling was grantee to a transaction dated Sept. 2	4 <sup>th</sup> Territorial Governor) beginning in the 1860s. These lots were ber 1879 and in 1881 conveyed to William G. Evans. The first er, a clerk for the Denver & Rio Grande Railroad moved from Curtis 4 W. 13 <sup>th</sup> Avenue in 1887. The masonry structure was depicted on the I indicates a construction date of 1890.  9, 1913. His family owned lots 38 to 40 until September 1936 when ided these lots with 1114's portion acquired by Mary E. King in
21. Attachments (Historic photos, newspaper articles, other information that is important to this property's history)? x□ Yes  If yes, please list and describe attachments and sources: 5DV6064, 1999	
REVIEW BOX - TO BE COMPLETED BY LANDMARK PRESERVATION STAFF – PLEASE DO NOT REMOVE THIS BOX:  Checked by:  Date: Summary of Information Updated on Form:	



**Photo: North elevation** 

#### **IDENTIFICATION:**

1. District Name: La Alma Lincoln Park Historic Cultural District
2. Building/Structure Street Address: 1118 West 13<sup>th</sup> Avenue

**3. Date of Construction**: 1883 **Source (If different from assessor):** 1883 City Directory

### **ARCHITECTURAL - PRIMARY:**

4. Architectural Style/Building type (Ex. Victorian/Residence): Italianate Cottage

5. Primary Exterior Wall Material(s): Stuccoed Brick 6: Primary Exterior Roof Material(s): Asphalt

- **7. General Architectural Description:** 1 story, 560 sq. ft, flat-topped hip roof with interesecting front gable, barge board and overhanging eaves. Gable face has small blocked window opening with inverted U-shape brick hood mold and stone sill. Foundation is parged by stucco with slight projection at water table. Off center entrance sits west of two, tall, narrow 1/1 wood sash windows with inverted U-shape brick mold with keystone and stone sills. Entry has solid paneled door with comparable hood mold & keystone; concrete stoop. West elevation has 3, 1/1-light double-hung vinyl sash windows.
- 7a. Distinctive Features: Arched window in gable, decorative window hoods
- **8: Construction History (Dates of major additions, alterations, demolitions):** Brick stuccoed, stone painted, transom over entry door stuccoed since 1999. Source (If known): 5DV6065, 1999
- 9: Landscape or Special Setting Features (Include historic and non-historic features, such as location facing onto parkway, fences, changes to front yard slope, etc.): Concrete walkway half-step up from sandstone sidewalk; yard separated by 3' wrought iron fencing.
- **10: Associated existing buildings, features, or objects:** One of 5 houses of comparable style constructed in 1883 (1102-1118 W. 13<sup>th</sup> Avenue)

#### **RECORDING INFORMATION:**

**11. Date Form Completed**: March 2019 **12. Completed by**: Fairhill & Co.

HISTORICAL:  13. Architect (If known):  14. Builder/Contractor (If known):	Source (If known): Source (If known):
<ul><li>15. Original Owner:</li><li>16. Original/Historic Uses: Residence</li><li>17: Current Use: Residence</li></ul>	Source (If known):
18. Historic Building/Structure Name (Typically first own	ner/occupant):
19. Owner name and address (If different from street ad	
	V 25.95 FT OF L 38 TO 40 INC LLK 15 HUNTS ADD
20: Historical background (Describe briefly history of pro	operty, important occupants, historic events, etc.):
acquired by Henry Cole from Melissa Hotchkiss in Novem residential listing found was in 1883 when Harry L. Gilchr	4 <sup>th</sup> Territorial Governor) beginning in the 1860s. Lots 38 to 40 were aber 1879 and in 1881 conveyed to William G. Evans. The first rist, machinist, was listed residing at 241 Olive that was readdressed in as depicted on the 1887 Robinson map although the Denver Assessor
sold to Jackson M. Seawell, who, in October 1946, subdiv	19, 1913. His family owned lots 38 to 40 until September 1936 when wided these lots with 1118s portion acquired by Walter Brink and Iva M. Nielsen acquired this parcel. In 1999, the resident owner was Lucia
<ul> <li>21. Attachments (Historic photos, newspaper articles, ox</li></ul>	other information that is important to this property's history)?

REVIEW BOX - TO BE COMPLETED BY LANDMARK PRESERVATION STAFF - PLEASE DO NOT REMOVE THIS BOX:

Date:

**Summary of Information Updated on Form:** 

Checked by:



Photo: East elevation

#### **IDENTIFICATION:**

1. District Name: La Alma Lincoln Park Historic Cultural District

2. Building/Structure Street Address: 1019 Kalamath

3. Date of Construction: 1870s Source (If different from assessor):

### **ARCHITECTURAL - PRIMARY:**

4. Architectural Style/Building type (Ex. Victorian/Residence): Queen Anne Cottage with an addition

5. Primary Exterior Wall Material(s): Brick6: Primary Exterior Roof Material(s): Asphalt

- 7. General Architectural Description (Briefly describe property as it exists today, including no. of stories, size, window types and materials, condition, and special design features, such as towers or bay windows): Brick Queen Anne Cottage, 1.5 stories, with arched window opening, arched window in gable face, gingerbread porch, with large side addition, and cross gable roof.
- 7a. Distinctive Features: Arched window opening, arched window in gable face, gingerbread porch
- 8: Construction History (Dates of major additions, alterations, demolitions): Large side addition Source (If known):
- 9: Landscape or Special Setting Features (Include historic and non-historic features, such as location facing onto parkway, fences, changes to front yard slope, etc.): Concrete walkway flush with sidewalk
- 10: Associated existing buildings, features, or objects (Such as accessory structures, garages, etc.), including approximate dates of construction if known: Detached garage

# **RECORDING INFORMATION:**

**11. Date Form Completed**: March 2018 **12. Completed by**: Fairhill & Co.

HISTORICAL:  13. Architect (If known):  14. Builder/Contractor (If known):	Source (If known): Source (If known):	
<ul><li>15. Original Owner:</li><li>16. Original/Historic Uses: Residence</li><li>17: Current Use: Residence</li></ul>	Source (If known):	
18. Historic Building/Structure Name (Typically first owner/o	occupant):	
19. Owner name and address (If different from street address	ss):	
GOLDEN MONARCH PROPERTIES LLC.		
20: Historical background (Describe briefly history of property, important occupants, historic events, etc.):  The lot was initially owned by Alexander Cameron Hunt (4 <sup>th</sup> Territorial Governor) beginning in the 1860s. In 1872, Rev. Philip Juhl arrived in Denver and formed a congregation with 40 members of the Methodist persuasion. In January 1873, articlesof incorporation of the German Methodist Church were filed in Denver with a Board of Trustees that included John Evans, Samuel Elbert, and Contrad Frick (note 5). The group established a church and raised \$10,000 to build a church with seating for 350 people. The architect was a Mr. Nicholls, who designed "an edifice of elegant proportions and pleasing appearance" at the northwest corner of Kalamath and West 10 <sup>th</sup> Avenue (now portions of 1019 Kalamath)  21. Attachments (Historic photos, newspaper articles, other information that is important to this property's history)?  □ Yes □ No  If yes, please list and describe attachments and sources:		
Rocky Mountain News, 30 January 1873, p. 4 and 16 May, 1873, p 4)		
REVIEW BOX - TO BE COMPLETED BY LANDMARK PRESERVATION STAFF – PLEASE DO NOT REMOVE THIS BOX:		
Checked by: Date: Summary of Information Updated on Form:		







Photo: North elevation, view SW

#### **IDENTIFICATION:**

1. District Name: La Alma Lincoln Park Historic Cultural District

2. Building/Structure Street Address: 1201 Kalamath

**3. Date of Construction of current building**: 1987 **Source (If different from assessor):** Structure existed on this site

prior to 1887 according to the Robinson Map

#### **ARCHITECTURAL - PRIMARY:**

4. Architectural Style/Building type (Ex. Victorian/Residence): Modern/Remodeled

5. Primary Exterior Wall Material(s): Stucco6: Primary Exterior Roof Material(s): Asphalt

- **7. General Architectural Description:** 1 & 2-story, 4-unit, 8227sqft. dwelling stucco with contrasting quoins on 2<sup>nd</sup> story portion; 1story has flat roof with deck on northern portion while 2<sup>nd</sup> story section has low-slope gable roof; multiple window styles including fixed single glazing, pairs of square 1/1 double-hung vinyl sash & window pairs on 1<sup>st</sup> story portion of south & north elevations have arched fixed transom. 2<sup>nd</sup> story north & east elevations have a sliding door with 3' wrought iron railing across opening. 1<sup>st</sup> story windows have metal security bars.
- **8: Construction History (Dates of major additions, alterations, demolitions):** Considered new by Denver Assessor; if any of original structure under stucco, then brick addition constructed in 1889 at corner. **Source:** Building Permit
- 9: Landscape or Special Setting Features (Include historic and non-historic features, such as location facing onto parkway, fences, changes to front yard slope, etc.): Zero setbacks on east & south elevations, entrances at street level; stuccoed 4' wall across parking lot with 6' piers with wrought iron light fixtures atop & 6' wrought iron swinging gates.
- 10: Associated existing buildings, features, or objects (Such as accessory structures, garages, etc.), including approximate dates of construction if known: Parking lot to north of structure

## **RECORDING INFORMATION:**

**11. Date Form Completed**: March 2018 **12. Completed by**: Fairhill & Co.

HISTORICAL:

13. Architect (If known):

Source (If known):

Source (If known):

**15. Original Owner:** Henry L. Pitzer (building from the 1880s) **Source (If known):** 1880 Census

**16. Original/Historic Uses:** Residence and Grocery **17: Current Use:** Residence, multi-family

18. Historic Building/Structure Name (Typically first owner/occupant): Pitzer

19. Owner name and address (If different from street address):

LOMBARDI, EZIO

4301 PERRY ST

HUNTS ADD B14 L21 TO 24 INC

DENVER, CO 80212-2356

## 20: Historical background (Describe briefly history of property, important occupants, historic events, etc.):

The lot was initially owned by Alexander Cameron Hunt (4<sup>th</sup> Territorial Governor) beginning in the 1860s. One long-time West Sider was the grocer Henry L. Pitzer. In 1871 and 1873, he is listed as living and working at 5<sup>th</sup> & Cherry (Larimer & 12<sup>th</sup> Street), immediately west of the creek. By 1879, his shop has moved across the creek to 296 Holliday but the city directory lists his residence now, south of Colfax, at Pine, corner of 11<sup>th</sup> (W. 12<sup>th</sup> Ave & Kalamath). The 1880 census records him living at 300 So. Tenth with his wife Mary C. and his son Robert C. The 1886 city directory lists Pitzer living at "304" S. Eleventh; in 1887, Pitzer's residence is addressed as 1203 So. Eleventh (Kalamath), along with WilliamH. Pitzer, clerk. The grocery story, sited at the rear of the property, is listed separately in 1886 as "278 Pine" and as 1015 12<sup>th</sup> Ave, west in 1887. In 1889, Pitzer constructed a brick addition on the corner.

A large remodeled residential structure now stands on the lot owned for twenty years in the 19<sup>th</sup> Century by Henry Pitzer.

21. Attachments (Historic photos, newspaper articles, other information that is important to this property's history)? □No

If yes, please list and describe attachments and sources:

REVIEW BOX - TO BE COMPLETED BY LANDMARK PRESERVATION STAFF - PLEASE DO NOT REMOVE	LIC DOV

Checked by: Date:

**Summary of Information Updated on Form:** 



Photo: East elevation

#### **IDENTIFICATION:**

1. District Name: La Alma Lincoln Park Historic Cultural District

2. Building/Structure Street Address: 1219 Kalamath

3. Date of Construction: 1890 Source (If different from assessor):

#### **ARCHITECTURAL - PRIMARY:**

4. Architectural Style/Building type (Ex. Victorian/Residence): Dutch Colonial Revival

5. Primary Exterior Wall Material(s): Brick6: Primary Exterior Roof Material(s): Asphalt

- **7. General Architectural Description:** 2 stories, 1958 sqft., front gambrel roof rectangular dwelling, non-historic horizontal-oriented rectangular metal window on gable face with overhanging eaves with returns. Projecting full-width porch with column supports atop solid stuccoed balustrade and painted stone trim. Off-center entrance with rectangular metal slider-style parlor window south of entry and small octagonal window on south. Stone foundation. 2' high concrete block retaining wall supports stuccoed walls and caps surrounding yard.
- 7a. Distinctive Features: Stucco fence and arched entry gate, wood porch columns, stuccos cladding, cornice returns
- **8: Construction History:** 1903: permit for brick addition & veneer frame in rear (18x22). Front gable was clad in diamond shingles and bands of course shingles in 1999, now stuccoed. South gabled roof dormer added. Octagonal window? **Source (If known):** 5DV6066, 1999
- **9: Landscape or Special Setting Features:** Raised concrete walkway and steps along with 3' high stuccoed wall separating yard from public space with arch and metal gate at walkway.
- 10: Associated existing buildings, features, or objects (Such as accessory structures, garages, etc.), including approximate dates of construction if known: Detached metal garage

# **RECORDING INFORMATION:**

**11. Date Form Completed**: March 2018 **12. Completed by**: Fairhill & Co.

HISTORICAL:			
13. Architect (If known): 14. Builder/Contractor (If known):	Source (If known): Source (If known):		
14. Builder/ Contractor (if known).	Source (II known).		
15. Original Owner:	Source (If known):		
<b>16. Original/Historic Uses:</b> Residence			
17: Current Use: Residence			
18. Historic Building/Structure Name (Typically first owner/occupant): Morton			
19. Owner name and address (If different from s	treet address):		
LOMBARDI, EZIO			
4301 PERRY ST	L 25 BLK 14 HUNTS ADD		
DENVER, CO 80212-2356			
record gives a construction date of 1890, howeve architectural styles did not become popular in De Beginning in 1881, Lyman L. Burbank, a painter fo frame dwelling on the 1887 Robinson map. Prior In December 16, 1884, Henry Cole filed a quit clai Denver and lived on 9 <sup>th</sup> Street in Auraria. Two we grantees to a release deed on this lot from Charle from their office in the Tabor Block, although the	Hunt (4 <sup>th</sup> Territorial Governor) beginning in the 1860s. The Denver Assessor, no permit for this property could be located. Dutch Colonial Revival nover until approximately 1895.  In the Denver & Rio Grande Railroad, resided here in what was depicted as a to 1887 this lot was addressed as 290 s 11 <sup>th</sup> (Kalamath) and was likely a rental mon this lot with William Smitham, et al. Cole owned many lots in West eeks later, on December 29, 1884, William and Lizzie Smitham were the sp. Cobb, of Cobb, Winne & Co., who issued insurance coverage and loans 1880s city directories show that William Smitham never lived at 290 s 11 <sup>th</sup> west side of the 1300 block of s 9 <sup>th</sup> (Lipan) in a residence now demolished or		
· · · · · · · · · · · · · · · · · · ·	reman for F.M. Davis) and George D. Cordingly (plumber) began residing here a 1891, Charles A. Rivers, also foreman for F.M. Davis, resided here. No listing on, a janitor, resided here in 1896.		
Morton also lived here. He was a plumber at the rented in 1933 to Peter H. and Hulda E. Karpen.	ed and lived here at least through 1931 with John C. Morton. In 1924, Harry Ben Cook Company. In October 1932, it was conveyed to Edythe I. Hurst and In 1940, Warren and Alma E. Craft resided here. In June 1943, Ralph A. & sided here through at least 1945. Between 1963 and 1974, Rupert D. Armijo obedo were the resident owners.		
21. Attachments (Historic photos, newspaper ar	ticles, other information that is important to this property's history)?		

REVIEW BOX - TO BE COMPLETED BY LANDMARK PRESERVATION STAFF – PLEASE DO NOT REMOVE THIS BOX:

Checked by: Date:

If yes, please list and describe attachments and sources: 5DV6066, 1999

**Summary of Information Updated on Form:** 



**Photo: East elevation** 

#### **IDENTIFICATION:**

1. District Name: La Alma Lincoln Park Historic Cultural District

2. Building/Structure Street Address: 1223 Kalamath

3. Date of Construction: 1880 Source (If different from assessor):

#### **ARCHITECTURAL - PRIMARY:**

4. Architectural Style/Building type (Ex. Victorian/Residence): Italianate Cottage

5. Primary Exterior Wall Material(s): Brick6: Primary Exterior Roof Material(s): Asphalt

- **7. General Architectural Description:** 1.5 stories, 1438 sqft., front gable with double segmental arch window opening with shared stone sill and a 1/1, double-hung wood sash window; wide barge board and overhanging eaves. Off-center entrance has segmental arch above blocked transom. Projecting full-width porch with shed roof supported by square posts and wood picket balustrade. Entrance is flanked by two tall, narrow segmental arch windows with original 1/1, double-hung wood sashes and rock-faced stone sills. Stone foundation.
- 7a. Distinctive Features: Arched openings, door transom
- **8: Construction History:** Now demolished barn constructed in 1890; front gable window opening modified to a single window. Masonry painted. Newer paneled wood entry door and nonhistoric wood balustrade. Rear shed roofed addition with open porch. **Source (If known):** 1890 Building Permit; 5DV 6067, 1999
- 9: Landscape or Special Setting Features (Include historic and non-historic features, such as location facing onto parkway, fences, changes to front yard slope, etc.): Coursed sandstone retaining wall with 3 steps to sandstone walkway.
- 10: Associated existing buildings, features, or objects (Such as accessory structures, garages, etc.), including approximate dates of construction if known: Stone retaining wall shared with properties 1223 through 1277 Kalamath.

# **RECORDING INFORMATION:**

**11. Date Form Completed**: March 2018 **12. Completed by**: Fairhill & Co.

**HISTORICAL**:

13. Architect (If known):

Source (If known):

Source (If known):

15. Original Owner: Hattie Groves Source (If known): Grantee Records 12/1/1879

16. Original/Historic Uses: Residence17: Current Use: Residence

18. Historic Building/Structure Name (Typically first owner/occupant): Groves /Martinez

19. Owner name and address (If different from street address):

MARTINEZ, ALBERT & MARIE A

1790 S ZUNI ST

L 26 & 27 BLK 14 HUNTS ADD

DENVER, CO 80223-3718

## 20: Historical background (Describe briefly history of property, important occupants, historic events, etc.):

The lot was initially owned by Alexander Cameron Hunt (4<sup>th</sup> Territorial Governor) beginning in the 1860s. 1879 grantee records show these lots were transferred between William Merriman and Henry Cole, who owned numerous lots in Hunt's Addition and may have boarded here in 1880. On December 1, 1879, Hattie Groves purchased these lots from Henry Cole. Her husband, James R. Groves was a significant resident of the West Side in the 1880s. See below for details of Groves' community involvement on the West Side. This property was originally addressed as 294 s 11<sup>th</sup> (now 1223 Kalamath).

After Groves moved north of Colfax in 1883, S. Alexander Lang (mining), resided here with a boarder, Charles E. Brock, a carpenter. In 1884, Anthony V. Herman, also in mining, resided here. No listing was found for 1885 or 1886, due, in part, to directory error that skipped half a dozen residences along the west side of s 11<sup>th</sup> Street in 1886. In 1887, the conversion of the street numbering system created another error listing residents at 1221 s 11<sup>th</sup>. These same residents were listed in 1888 as the residents of 1223 s 11<sup>th</sup>: Clarence, John, and Wilbur McEldowney. Clarence was a machinist for the Union Pacific Railroad, John was a blacksmith for the Denver & Rio Grande Railroad (DxRG) while Wilber was an apprentice for DxRG. These gentlemen lived here at least through 1889.

In 1890, a building permit for a barn was issued to the owner, Virginius Doyle, with the architect as "Clark and Brady"; Zephaniah Brady was also listed as the builder and was listed as a resident here in 1893. Virginius Doyle was a laborer for the Denver Consolidated Electric Co.

The Cole family continued their connection to these lots through Queen V. Cole, as grantee in October 28, 1915, and Albert J. Cole on December 18, 1924. In 1924, Marcus H. and Maria Waltman resided here and in 1929 they were listed as the resident owners. Mr. Walterman continued to reside here at least until 1937. In 1945, William and Rosalie Fahrig were the resident owners with Mrs. Fahrig residing here through 1963. No resident was listed in the 1974 city directory and Albert & Marie Martinez have been the owners since 1992.

-more-

21. Attachments (Historic photos, newspaper articles, other information that is important to this property's history)? ☐ Yes

If yes, please list and describe attachments and sources: 5DV 6067, 1999

REVIEW BOX - TO BE COMPLETED BY LANDMARK PRESERVATION STAFF - PLEASE DO NOT REMOVE THIS BOX:	
Checked by: Summary of Information Updated on Form:	Date:

James R. Groves is listed in the 1873 city directory, living near the Denver Pacific Railroad Junction (near Wynkoop and 16<sup>th</sup>). By 1880, he was a machinist for the Denver & Rio Grande Railroad. The 1880 Census listed Hattie Groves as the wife of James R. Groves who lived at 292 So. 10<sup>th</sup> (Lipan- now demolished), along with Rebecca M., Virgil P. and Rose Anna Groves.

The 1880 City Directory listed James R. Groves as residing at "11<sup>th</sup>, cor Pine" (Kalamath & W. 12<sup>th</sup> Avenue), which coincides with the lots that became addressed as 294 s 11<sup>th</sup>(now 1223 Kalamath) in 1881. The Groves family lived here until 1883 when they moved to 317 10<sup>th</sup>.

Groves worked initially as a foreman for the Denver & Rio Grande Railroad and later was promoted to Master Mechanic, like his neighbor, co-worker and fellow politician, Nathaniel Sample. In 1883, Groves moved north of Colfax Avenue and Hunt's Addition to a house on Tenth Street. Two years later, along with Sample, Groves was elected to School District #2's Board of Education serving on the Education and Supplies Standing Committee with Nienhiser, another neighbor. Groves served on the Board of Education at least until 1888. Later information on Groves' history is limited but, as late as 1893 grantee records show that he still owned property on Block 3 in Hunt's Addition, which he conveyed to a relative.



**Photo: East elevation** 

### **IDENTIFICATION:**

1. District Name: La Alma Lincoln Park Historic Cultural District

2. Building/Structure Street Address: 1229 Kalamath

**3. Date of Construction**: after 1905 **Source (If different from assessor):** 1905 Baist Map

#### **ARCHITECTURAL - PRIMARY:**

4. Architectural Style/Building type (Ex. Victorian/Residence): Terrace

5. Primary Exterior Wall Material(s): Brick6: Primary Exterior Roof Material(s): Asphalt

- 7. General Architectural Description (Briefly describe property as it exists today, including no. of stories, size, window types and materials, condition, and special design features, such as towers or bay windows): 1 story, 900 sqft., flat roof with corbelled brick cornice, quoins and segmental arch above windows composed of lighter shade of brick. Partial-width, hipped roof porch with column supports atop solid brick balustrade and painted stone trim shelters off-center entry with original half glazing and wood panel entry door. Large 1/1-light double-hung wood sash window on main façade.
- 7a. Distinctive Features: Stepped brick cornice, arched openings, door transom, decorative brick work, porch

**8: Construction History:** No major additions **Source (If known):** 5DV4518, 1999

- **9: Landscape or Special Setting Features:** Coursed stone retaining wall shared with neighbors' property and sandstone steps separate yard from sidewalk. 3' Wood slat fence sits atop retaining wall.
- 10: Associated existing buildings, features, or objects (Such as accessory structures, garages, etc.), including approximate dates of construction if known: Detached garage. Stone retaining wall shared with properties 1223 through 1277 Kalamath.

## **RECORDING INFORMATION:**

**11. Date Form Completed**: March 2018 **12. Completed by**: Fairhill & Co.

17: Current Use: Residence		
18. Historic Building/Structure Name (Typic	ally first owner/occupant): Glixman	
19. Owner name and address (If different fr BASQUEZ, LOUIS D. & SA		UNTS ADD
The lot was initially owned by Alexander Can indicate that the lot purchased in 1880 by Ge	istory of property, important occupants, historic eventeron Hunt (4 <sup>th</sup> Territorial Governor) beginning in the 18 orge Embury; his family lived at 1253 Kalamath until 19 n Map and on the 1905 Baist map, although Denver Assucted in 1900.	360s. Grantee records 29. A frame structure was
On July 3, 1920 Hattie Glixman was the grantee on a warranty deed for this lot. In 1923, Harry Glixman was listed then as working as a department manager at G.E Hattie and Harry Glixman were the residents here at least through 1945. No listings were found for this property in the 1963 and 1974 city directories. Sandra L. and Louis D. Basquez have been the resident owners since 1996.		
21. Attachments (Historic photos, newspap ☐ Yes If yes, please list and describe attachments	er articles, other information that is important to this pand sources: 5DV.4518, 1999	oroperty's history)?
REVIEW BOX - TO BE COMPLETED BY	ANDMARK PRESERVATION STAFF – PLEASE DO N	OT REMOVE THIS BOX:
Checked by: Summary of Information Updated on Form	Date:	

Source (If known):

Source (If known):

Source (If known):

**HISTORICAL:** 

13. Architect (If known):

15. Original Owner:

14. Builder/Contractor (If known):

16. Original/Historic Uses: Residence



**Photo: East elevation** 

#### **IDENTIFICATION:**

1. District Name: La Alma Lincoln Park Historic Cultural District

2. Building/Structure Street Address: 1233 Kalamath

## **ARCHITECTURAL - PRIMARY:**

4. Architectural Style/Building type (Ex. Victorian/Residence): Italianate

5. Primary Exterior Wall Material(s): Brick6: Primary Exterior Roof Material(s): Asphalt

- **7. General Architectural Description:** 2-story, 1311 sqft, gable roof with nonhistoric triple-bay windows in gable face with 1/1 double hung vinyl sashes; overhanging eaves. Wrap around front porch sits on concrete porch base with original slender square columns atop wood bases & cut and sawn brackets. Off-center entrance south of single, 1/1 double hung vinyl sash window both with segmental arched brick lintels. Side elevation windows have segmental arches. Flat roof projection on rear.
- 7a. Distinctive Features: Arched openings and wrapped around front porch
- **8: Construction History (Dates of major additions, alterations, demolitions):** Single window on gable face altered to triple bay windows, original 1<sup>st</sup>-story window of 2/2-light wood sash replaced with vinyl. Masonry painted, porch balustrade removed. Porch base now concrete. **Source (If known):** 5DV.4440, 1999
- **9: Landscape or Special Setting Features:** Concrete walkway 4-steps up from sidewalk; stone wall supports horizontal wood slat fencing separates yard from sidewalk.
- 10: Associated existing buildings, features, or objects (Such as accessory structures, garages, etc.), including approximate dates of construction if known: Detached garage. Stone retaining wall shared with properties 1223 through 1277 Kalamath.

#### **RECORDING INFORMATION:**

**11. Date Form Completed**: March 2018 **12. Completed by**: Fairhill & Co.

**HISTORICAL**:

13. Architect (If known):Source (If known):14. Builder/Contractor (If known):Source (If known):

**15. Original Owner:** William J. Gilbert **Source (If known):** Grantee Records 8.26.1880

16. Original/Historic Uses: Residence17: Current Use: Residence

18. Historic Building/Structure Name (Typically first owner/occupant): Gilbert/Herrera

19. Owner name and address (If different from street address):

BERRY, KEVIN

L 29 BLK 14 HUNTS ADD

# 20: Historical background (Describe briefly history of property, important occupants, historic events, etc.):

The lot was initially owned by Alexander Cameron Hunt (4<sup>th</sup> Territorial Governor) beginning in the 1860s. Grantee Records show that William J. Gilbert purchased this property from Henry Cole on August 26, 1880. Henry Cole owned numerous lots in Hunt's Addition in the late 1870s and 1880s. The 1881 City Directory lists William J. Gilbert, boilermaker, living here, then addressed as 288 So. Eleventh. He lived here until 1885. A total of 7 boarders also lived here in 1881 including Matthew Keller, John Wagner, James H. Plunkett, Lafayette Smith, with Jeremiah Thomas, a helper, Louis Spitznagel, a machinist, and John Mackey, a carpenter; three of the boarders worked for the Denver & Rio Grande Railway.

The 1885 City Directory lists Walter O. Richardson as the resident. He was an engineer for the Union Pacific Railroad. In 1886, the City Directory lists as residents, Albert E. Saviers, a carpenter, and Thomas Schoeberlein, Jr., who in 1885 had been living with his family at 256 So. Tenth. The 1893 city directory lists Miss Carrie Pearson, a dressmaker living here.

In August 1908, Edward S. and Mary E. Risley were grantees on a deed on this property. The 1911 city directory listed Edward S. Risley, a conductor, as the resident here. In the 1920s and 1930s, the property was a rental. In 1924, Matt H. and Emma O. Mesch lived here; Mr. Mesch worked as a clerk for the Kistler Stationery Company. In 1931, Jacm and Sanny Maki were listed as residents while George H. and Bendena Campbell lived here in 1940. Mr. Campbell was a laborer. In 1945, the house was rented to Charles S. & Sylvia G. Counts.

On June 16, 1946, Sat and Margaret Herrera were granted a warranty deed on this property, which remained in the family for more than 50 years. Mrs. Herrera was still residing here in 1963. In 1999, the resident owners were Alfredo C. and Juanita P. Herrera.

21. Attachments (Historic photos, newspaper articles, other information that is important to this property's history)? ☐ Yes

If yes, please list and describe attachments and sources: 5DV.4440, 1999

REVIEW BOX - TO BE COMPLETED BY LANDM	ARK PRESERVATION STAFF – PLEASE DO NOT REMOVE THIS BOX:
Checked by: Summary of Information Updated on Form:	Date:



Photo: East elevation

#### **IDENTIFICATION:**

1. District Name: La Alma Lincoln Park Historic Cultural District

2. Building/Structure Street Address: 1239 Kalamath

3. Date of Construction: 1883 Source (If different from assessor):

### **ARCHITECTURAL - PRIMARY:**

4. Architectural Style/Building type (Ex. Victorian/Residence): Front Gable

5. Primary Exterior Wall Material(s): Stuccoed wood

**6: Primary Exterior Roof Material(s):** Asphalt

- **7. General Architectural Description:** 1 story, 1086 sqft., front gable, rectangular frame dwelling; stuccoed foundation. Wraparound hipped roof porch with stuccoed post supports atop a stuccoed stone balustrade with stone cap. Carpeted porch floor. Off-center entrance with new solid panel & metal security door. Tripartite window of single fixed glazing flanked by 1/1 double-hung vinyl sashes south of door. Gable face has new tall narrow single glaze window with wood trim
- **8: Construction History:** 1892 building permit for an outbuilding associated with this residence was taken out by owner "J. Hely" that is not depicted on 1905 Baist map. Walls stuccoed and tripartite window installed prior to 1999. Window opening cut in gable face and porch altered to wrap-around style with shed roof since 1999. **Source (If known):** 5DV6068, 1999
- **9:** Landscape or Special Setting Features: Coarse stone retaining wall; chainlink fence on north; 6' wood fence at house corner connected to house to the north. front; evergreen bushes. Six sandstone steps flanked by course stone retaining walls that separate walkway from sidewalk.
- 10: Associated existing buildings, features, or objects (Such as accessory structures, garages, etc.), including approximate dates of construction if known: New 2-car detached garage. Stone retaining wall shared with 1223 through 1277 Kalamath.

# **RECORDING INFORMATION:**

**11. Date Form Completed**: March 2018 **12. Completed by**: Fairhill & Co.

13. Architect (If known):	Source (If known):	
14. Builder/Contractor (If known):	Source (If known):	
<ul><li>15. Original Owner: John Haley</li><li>16. Original/Historic Uses: Residence</li><li>17: Current Use: Residence</li></ul>	Source (If known): Grantee Records 5.5.1883	
18. Historic Building/Structure Name (Typic	cally first owner/occupant): Haley	
19. Owner name and address (If different f	rom street address):	
Joshua Hathaway	Lot 30, Block 14 Hunt's Addition	
	history of property, important occupants, historic events, etc.): meron Hunt (4 <sup>th</sup> Territorial Governor) beginning in the 1860s.	
On May 5, 1883, John Haley purchased this lot. The 1884 City Directory lists Mr. Haley living at 286 s 11 <sup>th</sup> (1239 Kalamath) working as a coachman at 33 Lincoln avenue. The 1887 Robinson Map depicts a frame dwelling on this lot. A building permit dated 1892 was taken out for an outbuilding associated with this residence by the owner "J. Hely", which is likely a misspelling of Mr. Haley's name. The 1893 city directory indicates that Charles and Susan Haney lived here. Mr. Haney was a teamster. In 1899, it was the residence for the Hopson family: Bert L., a machinest, and Charles M., a painter, both for the Denver & Rio Grande Railroad, and Cliff P. Hopson, a helper for the F.M. Davis Iron Works Company.		
In 1927, John David Haley received a warranty deed for the property. In 1931, Carl L. and Gladys Bevans were house's occupants. Louise P. Irish acquired the property in 1938. In 1941, Everett W. and Emma E. Swank lived here; Mr. Swank was a laborer with the Lock Joint Pipe Company. In 1944, it was acquired by and became the home of James M. and Hazel Barnes.		
In 1974, B.T. Medina resided here. In 1999,	the resident owner was Lawrence and Tillie Trujillo.	
21. Attachments (Historic photos, newspaper articles, other information that is important to this property's history)?  ☐ Yes  If yes, please list and describe attachments and sources: 5DV6068, 1999		
REVIEW BOX - TO BE COMPLETED BY	LANDMARK PRESERVATION STAFF – PLEASE DO NOT REMOVE THIS BOX:	
Checked by: Summary of Information Updated on Form	Date: m:	

**HISTORICAL:** 



Photo: East elevation

### **IDENTIFICATION:**

1. District Name: La Alma Lincoln Park Historic Cultural District

2. Building/Structure Street Address: 1243 Kalamath

3. Date of Construction: 1889 Source (If different from assessor): Building Permit

#### **ARCHITECTURAL - PRIMARY:**

4. Architectural Style/Building type (Ex. Victorian/Residence): Italianate

5. Primary Exterior Wall Material(s): Brick6: Primary Exterior Roof Material(s): Asphalt

- 7. General Architectural Description: 2 story, 1936 sqft., rectangular building with a flat roof stepped down toward the rear. It has an elaborate projecting cornice with corner brackets with ball finials, paneled frieze with brackets, sawtooth and dentil molding. Upper story main façade has two tall, narrow, 1/1-light double-hung vinyl sash windows with segmental arches and lintels with molded brick and a course of decorative brick at lintel and sill level. On the 1st story, the off-center entry door of 1/2 panel and glazing has a transom with Eastlake incised hood sited north of a large, segmental arch parlow window divided into 3 1/1-light, double-hung vinyl sash window sections crowned by a Queen Anne style curved fixed transom with a center portion of small colored divided-lights flanked by clear glazing. Projecting, gabled, full-width porch has open truss, rafter tails, brick pillars, and sold brick balustrade with stone cap.
- 7a. Distinctive Features: Craftsman porch, decorative cornice, arched openings, door transom, sawtooth string course
- **8: Construction History (Dates of major additions, alterations, demolitions):** Porch altered to Craftsman style; painted masonry. **Source (If known):** 5DV6069, 1999
- **9: Landscape or Special Setting Features:** Four sandstone steps lead to **c**oncrete walkway from sidewalk. Low course rock wall with stone caps repaired with brick separates yard from sidewalk.
- **10**: **Associated existing buildings, features, or objects:** Newer 2-car detached garage. Stone retaining wall shared with 1223 through 1277 Kalamath.

## **RECORDING INFORMATION:**

**11. Date Form Completed**: March 2018 **12. Completed by**: Fairhill & Co.

15. Original Owner: 16. Original/Historic Us	Hanna Haley es: Residence	Source (If known): Building Permit
17: Current Use:	Residence	
18. Historic Building/St	ructure Name (Typicall	y first owner/occupant):
19. Owner name and ac	ddress (If different fron	n street address):
MARTINEZ, CHRIS	TINA	L 31 BLK 14 HUNTS ADD
_	· ·	story of property, important occupants, historic events, etc.): ron Hunt (4 <sup>th</sup> Territorial Governor) beginning in the 1860s.
1890, at a cost of \$2000 as the resident. In 1893 Burnett, carpenter; Cou	<ol> <li>No listing for Hanna Ha</li></ol>	Hanna Haley to erect among the largest residences in the neighborhood prior to Haley could be found but in 1890, the City Directory lists J.J. Bradley, stonecutter come a boarding house with nine residents: John Burger, bricklayer; George enry Marshall, stonemason; James McBain, granite cutter; Ernest Nolan, lawyer; on, carpenter; and Michael Winters, carpenter.
Lenorea M. Buirgy acqu and Ralph C. and Belle L Lawrence H. and B. Luci	ired the property. In 1 aird. In 1933, Edith and lle Bucher. The propert	acquired lots 30 & 31 in Block 13, Hunt's Addition. On November 22, 1916, .924, the residence was shared by C. Edward and Morna Nix (Mr. Nix was a miner) d Robert M. Rockoff are listed as the resident owners who share the home with ty was rented out in 1937. Contrary to the 1933 city directory records, eph M. Buirgy on September 16, 1941.
Isabelle Montoya was the were the owners who li		Leonard J. Varoz resided here in 1974. In 1999, Janelle A.and Donald L. O'Brien
· · · · · · · · · · · · · · · · · · ·	oric photos, newspaper	articles, other information that is important to this property's history)?
☐ Yes If yes, please list and de	escribe attachments an	ad sources: 5DV6069, 1999
REVIEW BOX - TO E	SE COMPLETED BY LA	NDMARK PRESERVATION STAFF – PLEASE DO NOT REMOVE THIS BOX:
Checked by: Summary of Informati	on Updated on Form:	Date:

Source (If known):

Source (If known): Building Permit

Prepared by Fairhill & Co.

Page 2

**HISTORICAL:** 

13. Architect (If known):

La Alma Lincoln Park (1243 Kalamath)

14. Builder/Contractor (If known): Spicer Brothers



**Photo: East elevation** 

#### **IDENTIFICATION:**

1. District Name: La Alma Lincoln Park Historic Cultural District

2. Building/Structure Street Address: 1245 Kalamath

**3. Date of Construction**: 1881 **Source (If different from assessor):** City Directory

# **ARCHITECTURAL - PRIMARY:**

4. Architectural Style/Building type (Ex. Victorian/Residence): Front Gable
 5. Primary Exterior Wall Material(s): Woodframe clad with vinyl lap siding

6: Primary Exterior Roof Material(s): Asphalt

- **7. General Architectural Description:** 1.5 stories, 998 sqft., front gable with one tall, narrow, 1/1, double-hung vinyl sash window & overhanging eaves. New, tall, narrow, 1/1, double-hung vinyl sash windows are sited north of off-center entrance with half light/paneled door & covered transom. All windows have shutters. Full-width front porch with shed roof & original wood, turned porch supports, new picket railing.
- **8: Construction History:** One-story rear projection on north. Retaining wall constructed in 1904. Windows replaced after 1999. Rolled asphalt siding replaced with vinyl. Source (If known): 5DV6070, 1999
- **9: Landscape or Special Setting Features:** 3' tall sandstone retaining wall & 5 steps separate yard from sidewalk. 3' chainlink fence sits atop retaining wall.
- 10: Associated existing buildings, features, or objects: Stone retaining wall shared with 1223 through 1277 Kalamath.

#### **RECORDING INFORMATION:**

**11. Date Form Completed**: March 2018 **12. Completed by**: Fairhill & Co.

<ul><li>15. Original Owner:</li><li>16. Original/Historic Use</li><li>17: Current Use:</li></ul>	Charles Asp es: Residence Residence	Source (If known): 1881 City Directory
18. Historic Building/Str	ucture Name (Typically first owner	r <b>/occupant):</b> Asp/Taylor
19. Owner name and ad	dress (If different from street addr	ress):
HOLLAND, YASAMIN E HOLLAND, JAMES T	MAN	L 32 BLK 14 HUNTS ADD
The lot was initially owner	ed by Alexander Cameron Hunt (4 <sup>th</sup> nver & Rio Grande Railroad, moved	erty, important occupants, historic events, etc.): Territorial Governor) beginning in the 1860s. In 1881, Charles Asp, I from 11 <sup>th</sup> Street to 282 s 11 <sup>th</sup> (now 1245 Kalamath) before he
located then at 429 S. 11 Charles Ramus still living	L <sup>th</sup> , a few blocks south of Ramus' res	yed through 1887. He was co-owner of <i>Ramus &amp; Halverson</i> grocery sidence and later at 425 & 427 s 11 <sup>th</sup> . The 1887 City Directory lists purchased this lot on December 29, 1886. The 1888 city directory e grocery store to West 9 <sup>th</sup> Avenue.
Mrs. Mary Taylor lived at 1245 s 11 <sup>th</sup> in 1888 with Miss Mary F. Taylor, a dressmaker. These two women had lived at 2050 Delgany in 1887. In 1893, Mrs. Mary E. Taylor resided here with William Taylor, who worked as a clerk for Daniels and Fisher department store. A 1904 building permit for repairs and construction of a wall, possibly the stone reatinin wall, was issued to Mary Taylor, as the owner. A Mary L. Taylor crossed the plains to Colorado in a covered wagon with her parents, Mr. and Mrs. S.M. Waggoner, in 1869. The family first settled in Pueblo where Mrs. Taylor attended school. She married William Taylor in 1886. The Taylor's lived in Pueblo and Howard, Colorado until moving to Denver. Mr. Taylor was associated with the Denver stockyards. He died in Denver about 1935 and Mrs. Taylor died in 1936.		
Company. In 1931, Gold	=	as, who was identified as a carpet maker for the Joslin Dry Good ., lived here. As of 1940 through at least 1948, Louis E. and Bell B.
		of Mr. and Mrs. Steve Benavidez, who's daughter, Elaine Marie, was 0). In 1974, Larry Arellano lived here. In 1999, the resident owners

Source (If known):

Source (If known):

REVIEW BOX - TO BE COMPLETED BY LANDMARK PRESERVATION STAFF - PLEASE DO NOT REMOVE THIS BOX:

21. Attachments (Historic photos, newspaper articles, other information that is important to this property's history)?

Checked by: Date:

If yes, please list and describe attachments and sources: 5DV6070, 1999

**Summary of Information Updated on Form:** 

were Theresa A. and Leroy Martinez.

**HISTORICAL**:

13. Architect (If known):

14. Builder/Contractor (If known):



**Photo: East elevation** 

## **IDENTIFICATION:**

1. District Name: La Alma Lincoln Park Historic Cultural District

2. Building/Structure Street Address: 1251 Kalamath

3. Date of Construction: 1883 Source (If different from assessor): 1883 City Directory

## **ARCHITECTURAL - PRIMARY:**

4. Architectural Style/Building type (Ex. Victorian/Residence): Italianate

5. Primary Exterior Wall Material(s): Brick6: Primary Exterior Roof Material(s): Asphalt

- 7. General Architectural Description (Briefly describe property as it exists today, including no. of stories, size, window types and materials, condition, and special design features, such as towers or bay windows): 1 story, 1441 sqft., flat roof with cornice and frieze of decorative brickwork. Off-center entrance with blocked transom sited north of two double-hung, 1/1 vinyl sash windows all with segmental aches of inverted U-shaped brick hood molds with keystones, and stone sills. Side elevation windows have no hood molds. Two concrete steps lead from walkway to entrance with perhaps the original entry door.
- 7a. Distinctive Features: Decorative window hoods, arched opening, decorative cornice
- **8: Construction History (Dates of major additions, alterations, demolitions):** 400 sqft addition to rear; north façade stuccoed; masonry painted, front porch removed. **Source (If known):** 5DV6071, 1999
- **9: Landscape or Special Setting Features:** Six sandstone steps flanked by course stone retaining walls separate walkway from sidewalk; retaining wall has been painted and north portion has deteriorating stucco.
- 10: Associated existing buildings, features, or objects (Such as accessory structures, garages, etc.), including approximate dates of construction if known: Detached garage. Stone retaining wall shared with properties 1223 through 1277 Kalamath.

#### **RECORDING INFORMATION:**

**11. Date Form Completed**: March 2018 **12. Completed by**: Fairhill & Co.

#### **HISTORICAL**:

13. Architect (If known):

Source (If known):

Source (If known):

**15. Original Owner:** William Merriman **Source (If known):** 1880 Grantee Records

16. Original/Historic Uses: Residence17: Current Use: Residence

18. Historic Building/Structure Name (Typically first owner/occupant): Daniels/Tormey

19. Owner name and address (If different from street address):

**ENCINIAS, SANTIAGO** 

L 33 BLK 14 HUNTS ADD

# 20: Historical background (Describe briefly history of property, important occupants, historic events, etc.):

The lot was initially owned by Alexander Cameron Hunt (4<sup>th</sup> Territorial Governor) beginning in the 1860s. On March 23, 1880, William Merriman granted a warranty deed to Henry Cole, who that November 19 conveyed the lot to Samuel Morgan, who in turned conveyed it to George Embury (who also owned lot 34, 1253 Kalamath) who conveyed it to Michael A. Lockvoic. In May 1884, Michael A. Lockvoic released a deed to Gustave C. Bartels and granted a Trust Deed to Ann T. McElvoy the same day. None of the parties to these transactions appeared to have lived at this address.

Denver Assessor records indicate a construction date of 1890, although 1883 was the first year a residence was listed at this address when Webster Daniels, car builder for Denver & Rio Grande Railroad, was listed as living 280 S. 11th, now addressed as 1251 Kalamath. In 1885, Mr. Daniels had moved and John W. Conrad, a switchman for the Union Pacific Railway, was listed as the resident; also listed was William T. Phillips, a miner, as residing at the rear of 280 S. 11<sup>th</sup> that year. In 1887, Charles A. Shriver, a tinner was listed as the resident while Joseph Tormey, a machinist, was listed as living in the rear. The 1887 Robinson Map depicts only a masonry structure while the 1905 Baist map also shows a frame structure sited near the rear of the lot.

In 1893, the city directory lists Lorenzo D.Bell, an engineer, as the house's occupant. In 1910, members of the Tormey family acquired the lot, which remained under family ownership through 1938. The residence was rented by Clarence and Nartha Richardson in 1924 and by Frieda Willmore, widow of Chester Willmore, beginning in 1929 through at least 1945. It appears that after 1937 Mrs. Willmore married William Hoffman but, by 1940 she had been widowed again. No listing for this residence was found either in 1963 or 1974.

In 1998, Celina Benavidez was the owner at the time she represented north Denver in the Colorado House of Representatives. She is a Chicana who was very active in Denver's Chicano Movement in the late 1960s and 1970s. She walked the picket lines to boycott lettuce and grapes on behalf of The United Farm Workers, she participated in the student walkouts in March 1969 that had been precipitated by the West High School Blowout. (see next page)

21. Attachments (Historic photos, newspaper articles, other information that is important to this property's history)? ☐ Yes

If yes, please list and describe attachments and sources: 5DV6071, 1999

REVIEW BOX -	TO BE COMPLETED BY	LANDMARK PRESERVATION	N STAFF – PLEASE DO NO	T REMOVE THIS BOX:

Checked by: Date:

**Summary of Information Updated on Form:** 

## 20: Historical background (continued)

Both she and her twin sister, Cecelia Garcia, worked for the Neighborhood Youth Corps, a program of *Denver Opportunity*, Denver's effort on the 1960s War on Poverty. Ms. Benavidez was the daughter-in-law of Waldo and Betty Benavidez who were instrumental on Denver's West Side opposed to the creation of the Auraria Higher Education Center. They established the Committee to Preserve the West Side that evolved into the West Side Coalition. Ms. Benavidez worked for the Coalition along side Richard Castro and her twin sister, Cecelia Garcia. As Secretary for the West Side Coalition, Ms. Benavidez helped create a campaign to combat the high infant mortality rate in the neighborhood due to strep throat. Ms. Benavidez and Ms. Garcia went door-to-door asking parents to bring their children to the Mariposa Health Clinic to get a throat culture. Those who did, received a coloring book featuring an imaginary *Strep Throat Aztec* god, designed by local artist John Flores, given both as a reward and as an expression of cultural affirmation. The initiative proved very successful and soon the incidences of strep throat in the community were drastically reduced.

In October 1998, Ms. Benavidez was party to a quit claim transaction with Santiago Encinias, the current owner.



**Photo: East elevation** 

#### **IDENTIFICATION:**

1. District Name: La Alma Lincoln Park Historic Cultural District

2. Building/Structure Street Address: 1253 Kalamath

3. Date of Construction: 1880 Source (If different from assessor):

#### **ARCHITECTURAL - PRIMARY:**

4. Architectural Style/Building type (Ex. Victorian/Residence): Front Gable5. Primary Exterior Wall Material(s): Wood clad with asbestos siding

6: Primary Exterior Roof Material(s): Asphalt

- **7. General Architectural Description:** 2 stories, 1066 sqft., front gable with one 1/1, double-hung vinyl sash window on gable face & overhanging eaves. Full width porch with shed roof and original spindle supports on concrete deck with flat wood panel balustrade. Off center, paneled door with transom sited south of single 2/2-light double-hung sash window. On north façade, upper story is one 1/1-light double-hung sash window with pediment. First story windows on north façade have architrave lintels while on the south façade have pediments.
- 7a. Distinctive Features: Door transom
- **8: Construction History (Dates of major additions, alterations, demolitions):** One-story rear section and short shed projection on south. **Source (If known):** 5DV4372, 1999
- **9: Landscape or Special Setting Features:** Five concrete steps flanked by stuccoed stone retaining walls separate walkway from sidewalk; retaining wall capped by 3' chainlink fence and half-round concrete panels.
- 10: Associated existing buildings, features, or objects (Such as accessory structures, garages, etc.), including approximate dates of construction if known: Detached garage. Stone retaining wall shared with properties 1223 through 1277 Kalamath.

# **RECORDING INFORMATION:**

**11. Date Form Completed**: March 2018 **12. Completed by**: Fairhill & Co.

15. Original Owner: 16. Original/Historic Use 17: Current Use:	George Embury s: Residence Residence	Source (If known): Grantee Records
18. Historic Building/Stru	ucture Name (Typically first owner/	<b>'occupant):</b> Embury
19. Owner name and add	dress (If different from street addre	ess):
PEDRAZA, GARF	TIELD & LAURA	LOT 34 BLK 14 HUNTS ADD
20: Historical background (Describe briefly history of property, important occupants, historic events, etc.): The lot was initially owned by Alexander Cameron Hunt (4 <sup>th</sup> Territorial Governor) beginning in the 1860s. In March 1880, William Merriman granted a warranty deed to Henry Cole for this lot (and lots 19, 20, & 33). George Embury then acquired this lot in April 1880 and built this residence where he lived at least through at least 1915. The Embury family lived here for 55+ years. George Embury, the father, worked as a carpenter for the Denver & Rio Grande Railway. His wife, Rebecca Embury, was born in Nova Scotia in 1848 and came to Denver with her husband in 1879. She was the grantee on an administrative deed on July 6, 1921.		
Mrs. Embury lived here until her death in 1931. She was the last surviving charter member of the nearby Judson Baptist Church, which was organized in 1883. A daughter, Edith M. Embury acquired the property in 1930, where she lived for a half-dozen years with her husband, John G. Crane. Edith Crane was the assistant supervisor of nurses for Denver Public Schools. The Emburys also had two sons, William and George, who attended West High School.		
In 1937, George E. and Aleatha S. Madden resided here. From 1940 to 1945, Ira G. and Mary J. Gwinnup rented here. In 1963, Glynn Gerald resided here. In 1974, Johnnie Gardino lived here. In 1999, the resident owners were Edward & Laura Muniz.		
21. Attachments (Historic photos, newspaper articles, other information that is important to this property's history)?  ☐ Yes If yes, please list and describe attachments and sources: 5DV4372		
REVIEW BOX - TO BE	COMPLETED BY LANDMARK PR	RESERVATION STAFF – PLEASE DO NOT REMOVE THIS BOX:
Checked by: Summary of Informatio	Date: n Updated on Form:	

Source (If known):

Source (If known):

**HISTORICAL:** 

13. Architect (If known):

14. Builder/Contractor (If known):



**Photo: East elevation** 

#### **IDENTIFICATION:**

1. District Name: La Alma Lincoln Park Historic Cultural District

2. Building/Structure Street Address: 1259 Kalamath

**3. Date of Construction**: 1890 **Source (If different from assessor):** 1890 City Directory

#### **ARCHITECTURAL - PRIMARY:**

4. Architectural Style/Building type (Ex. Victorian/Residence): Queen Anne Cottage

5. Primary Exterior Wall Material(s): Brick6: Primary Exterior Roof Material(s): Asphalt

- 7. General Architectural Description: 1 story, 1576 sqft., pyramidal hipped roof with overhanging eaves and intersecting gables on south and front on a raised foundation; façade has course of decorative brickwork at lintels & brick course at sill. Two 1/1-light, double-hung vinyl sash windows sited south of off-center entry are embellished with inverted U-shaped Eastlake-incised center medalion hood molds with transoms of Queen Anne style colored glass. Entry has original paneled and glazed door with transom above. The projecting front gable is clad in aluminum lap siding with wood barge board. A projecting, square, brick bay with gable roof on south façade has two tall narrow 1/1-light, double-hung sash windows and full-height brick chimney with decorative sawtooth brickwork. Projecting full-width front porch in a Craftsman style with shallow gable roof is supported by brick piers with stone capitals & solid brick balustrade with stone caps and concrete steps.
- 7a. Distinctive Features: Craftsman porch form, door transom
- 8: Construction History: Two rear additions; painted masonry; porch style altered. Source (If known): 5DV6072, 1999
- **9: Landscape or Special Setting Features:** Four stone steps flanked by 2' high stone retaining walls separate walkway from sandstone sidewalk.
- **10**: **Associated existing buildings, features, or objects:** Detached garage. Stone retaining wall shared with 1223 through 1277 Kalamath. Architectural style comparable to 1267 and 1271 Kalamath and 1114 Mariposa Streets.

## **RECORDING INFORMATION:**

**11. Date Form Completed**: March 2018 **12. Completed by**: Fairhill & Co.

HISTORICAL: 13. Architect (If known):		Source (If know	n):	
14. Builder/Contractor (If	known):	Source (If know	•	
<ul><li>15. Original Owner:</li><li>16. Original/Historic Uses</li><li>17: Current Use:</li></ul>	William H. Whitaker : Residence Residence	Source	(If known): 1890 City Directory	
18. Historic Building/Struc	cture Name (Typically fir	st owner/occupant):	Whitaker/Francis	
19. Owner name and add	ress (If different from str	reet address):		
RAMIREZ, OSWALDO		HUNTS ADD 05041 I S 1/3 OF L36	B14 L35 &	
20: Historical background (Describe briefly history of property, important occupants, historic events, etc.): The lot was initially owned by Alexander Cameron Hunt (4 <sup>th</sup> Territorial Governor) beginning in the 1860s. Although the Denver Assessor record indicates a construction date of 1929, the 1890 city directory lists William H. Whitaker, a druggist, moving here from 1108 California, where he had been listed in the 1888 and 1889 city directories.				
In 1893, Albert F. Cook, w of Weicker Bros & Cliff Tra			ent here. In 1899, Ambrose C. Weicker, presiden	t
is grantee of lots 35, 36 & M. Francis on October 18, widowed and had begun t	So 16-2/3 <sup>rd</sup> ' of 37, which 1924. Mr. Francis was a o operate <i>Francis Curtair</i>	n includes this parcel. 1259 probation officer with the J In Cleaners from the residence	illiams, as residents in the year that Amie Benson Kalamath was then conveyed to Charles F. and Iduvenile Court. By 1945, Mrs. Francis was ce. In 1963, Charline R. Francis was the resident s Lace Cleaners, a period of 50 years.	а
In 1999, the resident own	er was James E. Vaubel, J	r.		
21. Attachments (Historic photos, newspaper articles, other information that is important to this property's history)?  ☐ Yes If yes, please list and describe attachments and sources: 5DV6072, 1999				
REVIEW BOX - TO BE	COMPLETED BY LAND	MARK PRESERVATION ST	TAFF – PLEASE DO NOT REMOVE THIS BOX:	
Checked by: Summary of Information	Updated on Form:	Date:		



**Photo: East elevation** 

## **IDENTIFICATION:**

1. District Name: La Alma Lincoln Park Historic Cultural District

2. Building/Structure Street Address: 1267 Kalamath

**3. Date of Construction**: 1888 **Source (If different from assessor):** 1888 City Directory

## **ARCHITECTURAL - PRIMARY:**

4. Architectural Style/Building type (Ex. Victorian/Residence): Queen Anne Cottage

5. Primary Exterior Wall Material(s): Brick6: Primary Exterior Roof Material(s): Asphalt

- 7. General Architectural Description: 1 story, 1572 sqft., pyramidal hipped roof with overhanging eaves and intersecting gables on south and front on a raised foundation; wood clad projecting front gable has wide trim board, paired brackets and gable ornament with spindles and pendant and the gable face has small, narrow, vertical window with elaborate crown; off-center entry with security screen and transom above. Large parlor window south of entry has an elliptical arch with hoold mold and brick course at sill. On south façade, a projecting square brick bay with gable roof has two tall narrow 1/1-light, double-hung sash windows with hood molds and full-height brick chimney with decorative sawtooth brickwork. Projecting full-width front porch in a Craftsman style with gable roof and open truss is supported by brick piers with stone capitals & solid brick balustrade with stone caps and concrete steps
- 7a. Distinctive Features: Arched windows, door transom, decorative eave brackets, Craftsman porch
- 8: Construction History: Masonry painted; porch altered to Craftsman style. Source (If known): 5DV6073, 1999
- **9: Landscape or Special Setting Features:** Four stone steps flanked by 2' high course stone retaining walls separate walkway from sandstone sidewalk. 3' chainlink fence sits atop retaining wall.
- **10: Associated existing buildings, features, or objects:** Detached garage. Stone retaining wall shared with properties 1223 through 1277 Kalamath. Architectural style comparable to 1259 and 1271 Kalamath and 1114 Mariposa Streets.

# **RECORDING INFORMATION:**

**11. Date Form Completed**: March 2018 **12. Completed by**: Fairhill & Co.

13. Architect (If known): 14. Builder/Contractor (If k	nown):	Source (If known): Source (If known):	
16. Original/Historic Uses:	Warren K. Knapp Residence Residence	Source (If known): 1888 City Directory	
18. Historic Building/Struct	cure Name (Typically first owner/	occupant): Knapp/Martinez	
19. Owner name and addre	ess (If different from street addre	ss):	
MARTINEZ, LEC	DNARD J. & DIANA A.	N 2/3 OF L 36 & S 2/3 OF L 37 BLK 14 HUNTS ADD	
20: Historical background (Describe briefly history of property, important occupants, historic events, etc.): The lot was initially owned by Alexander Cameron Hunt (4 <sup>th</sup> Territorial Governor) beginning in the 1860s. Although the Denver Assessor record indicates a construction date of 1885, no structure is depicted on the 1887 Robinson map on this lot nor is their a listing for this address prior to 1888.			
In 1888, Warren E. Knapp, principal at the former Franklin School (Colfax Avenue between Lipan & Mariposa Streets), was listed as the resident here. By 1896, Samuel B. Matson, who worked as a clerk for the Jendrie & Bolthoff Manufacturing Co., lived here. By 1900 he had moved to 1009 W. 10 <sup>th</sup> Avenue. In 1905, Amie Benson was grantee of lots 35, 36 & So 16-2/3 <sup>rd</sup> ' of 37; she continued as owner at least through 1921 when Pearl Krug acquired the lots associated with this residence. Harry Krug was a molder. The Krug family resided here at least through 1948. W. C. Tipton lived here between 1963 and 1974.			
The current owners have be	een the resident owners since befo	ore 1999.	
21. Attachments (Historic photos, newspaper articles, other information that is important to this property's history)?  ☐ Yes			
	ibe attachments and sources: 5D\	/6073, 1999	
REVIEW BOX - TO BE C	OMPLETED BY LANDMARK PR	ESERVATION STAFF – PLEASE DO NOT REMOVE THIS BOX:	
Checked by: Summary of Information I	Date: Updated on Form:		

**HISTORICAL:** 



**Photo: East elevation** 

#### **IDENTIFICATION:**

1. District Name: La Alma Lincoln Park Historic Cultural District

2. Building/Structure Street Address: 1271 Kalamath

3. Date of Construction: 1889 Source (If different from assessor): 1889 City Directory

#### **ARCHITECTURAL - PRIMARY:**

4. Architectural Style/Building type (Ex. Victorian/Residence): Queen Anne Cottage

5. Primary Exterior Wall Material(s): Stuccoed Brick6: Primary Exterior Roof Material(s): Asphalt

- 7. General Architectural Description: 1 story, 987 sqft., pyramidal hipped roof with overhanging eaves and intersecting gables on south and front facades on a raised foundation; projecting front gable has ornamented barge board, coffered paneled face and one window framed with pilasters and with decorative crown. Off-center entry has non-original paneled and glazed door with hood mold. Main façade has paired tall narrow 1/1-light, double-hung vinyl sash windows with hood mold with inscribed floral ornament with pilaster between windows. On south façade, a projecting square brick bay with gable roof has two tall narrow 1/1-light, double-hung sash windows with hood molds; full-height brick chimney has sawtooth decorative brickwork. Projecting full-width front porch in a Craftsman style with gable roof and open truss and exposed rafters is supported by stuccoed brick piers with stone capitals & solid stuccoed balustrade with stone caps and concrete steps
- 7a. Distinctive Features: Fence and arched entry gate, Craftsman porch, door transom, decorative gable end
- 8: Construction History: Façade stuccoed; porch altered to Craftsman style Source (If known): 5DV4514, 1999
- **9: Landscape or Special Setting Features:** Four stone steps flanked by 2' high course stone retaining walls that separate walkway from sandstone sidewalk. 2' brick wall sits atop retaining wall with 4' brick pillars with ball finials spaced every 4' with wrought iron spiked pickets ranging in height from 2' to 4' between pillars.
- **10**: **Associated existing buildings, features, or objects:** Detached garage. Stone retaining wall shared with properties 1223 through 1277 Kalamath. Architectural style comparable to 1259 and 1267 Kalamath and 1114 Mariposa Streets.

#### **RECORDING INFORMATION:**

**11. Date Form Completed**: March 2018 **12. Completed by**: Fairhill & Co.

HISTORICAL: 13. Architect (If known): 14. Builder/Contractor (If known):	Source (If known): Source (If known):	
<ul> <li>15. Original Owner: Erastus F. Bradford</li> <li>16. Original/Historic Uses: Residence</li> <li>17: Current Use: Residence</li> </ul>	Source (If known): 1889 City Directory	
18. Historic Building/Structure Name (Typically fire	st owner/occupant): Bradford/Buck/Molina	
19. Owner name and address (If different from str	reet address):	
Martha Ofelia O. Molina	L38 & N 8-1/3 ft of L37 Blk 14, Hunt's Add	
The lot was initially owned by Alexander Cameron Brecords indicate that this house was constructed in lot 34 in Block 14. In 1887, Erastus F. Bradford was (Mariposa) and the 1888 City Directory skips several Bradford residing at 1271 S. 11 <sup>th</sup> (Kalamath).  In 1893, the city directory lists Anton M. Bartels, a general content of the co	r of property, important occupants, historic events, etc.): Hunt (4 <sup>th</sup> Territorial Governor) beginning in the 1860s. Denver Assessor 1885, however, the 1887 Robinson map shows no structures built north of a machinist working for Denver & Rio Grand Railroad lived at 944 S. 9 <sup>th</sup> al pages near the "Bradford" name. In 1889, the City Directory lists Mr.  grocer, living here with an employee, Arthur Vandeman, a clerk with A.M. m Schimmel, shoemaker working from 1360 Larimer.	
railroad for many years. He was described as a "pic	e property. Mr. Buck was a brakeman with the Denver & Rio Grande Western oneer Denver resident and father of Police Surgeon George Buck." He died 133. George's widow Carrie was still living here in 1948.	
In 1963, it was home to Betty J. Haxton and Freda C Ramon Molina and remains in the Molina family to	O. Stanton. In 1974, Abdul Wali lived here. In 1999, the home was owned by day.	
21. Attachments (Historic photos, newspaper articles, other information that is important to this property's history)?  ☐ Yes  If yes, please list and describe attachments and sources: 5DV4514, 1999		
REVIEW BOX - TO BE COMPLETED BY LANDI	MARK PRESERVATION STAFF – PLEASE DO NOT REMOVE THIS BOX:	
Checked by: Summary of Information Updated on Form:	Date:	



Photo: East elevation

#### **IDENTIFICATION:**

District Name: La Alma Lincoln Park Historic Cultural District
 Building/Structure Street Address: 1275 - 1277 Kalamath

3. Date of Construction: 1910 Source (If different from assessor):

# **ARCHITECTURAL - PRIMARY:**

4. Architectural Style/Building type (Ex. Victorian/Residence): Terrace Duplex

5. Primary Exterior Wall Material(s): Brick6: Primary Exterior Roof Material(s): Asphalt

- **7. General Architectural Description:** 1 story, 846 sqft. per side, flat roof, rectangular duplex with corbelled brick cornice with central bracket dividing units and an inset central section on rear; brick sill course and stuccoed water table. Segmental arched entrances sited at each end of the building are sheltered by projecting partial—width hipped roof porches with classical columns atop brick balustrades with stone trim. Adjacent to porches are large 1/1, double-hung original wood sash windows with segmental arches, arched lintels with molded brick and rock-faced stone sills.
- 7a. Distinctive Features: Decorative cornice, arched openings, porches, decorative brickwork
- **8: Construction History (Dates of major additions, alterations, demolitions):** Painted masonry, nonhistoric doors **Source (If known):** 5DV6074, 1999
- **9: Landscape or Special Setting Features:** Sandstone walkway and steps rise 4 steps off sidewalk; yard separated by concrete block retaining wall and 3' wrought iron railing. Retaining wall shared by properties from 1223 Kalamath to 1277 Kalamath.
- **10: Associated existing buildings, features, or objects:** This duplex was constructed on the same parcel at the same time as 1020-1022 W. 13<sup>th</sup> Avenue.

# **RECORDING INFORMATION:**

**11. Date Form Completed**: March 2018 **12. Completed by**: Fairhill & Co.

HISTORICAL:  13. Architect (If known):  14. Builder/Contractor (If known):	Source (If known): Source (If known):	
<ul><li>15. Original Owner: John Redmond Williams</li><li>16. Original/Historic Uses: Residence</li><li>17: Current Use: Residence</li></ul>	Source (If known): 1911 City Directory	
18. Historic Building/Structure Name (Typically first o	owner/occupant): Williams/Dugan	
19. Owner name and address (If different from street	t address):	
KLEIN, JENNIFER D: owner of 1275 1245 UINTA ST DENVER, CO 80220-3334	HUNTS ADD BLK 14 E 90FT OF L 39 & 40 EXC N 23.7FT THEREOF	
STEPHENS, MATTHEW C: owner of 1277 PO BOX 11710 DENVER, CO 80211-0710	HUNTS ADD BLK 14 N 23.7FT OF E 90FT OF L40	
The lot was initially owned by Alexander Cameron Hur transactions regarding lots 39 & 40, Block 14 began w	property, important occupants, historic events, etc.): nt (4th Territorial Governor) beginning in the 1860s. In 1884, a series of when a deed of trust was granted by John W. Murphy to Jane McKair on urphy granted McKair a warranty deed. The parcel remained vacant at p.	
(see also 1020-1022 W. 13 <sup>th</sup> Avenue). In 1911, Mr. W	omeowner when two duplexes were constructed on lots 39 & 40 in 1910 filliams, President of the American Printing and Publishing company, was the property was conveyed to Frank Dugan, who held ownership for 32 uplex was rented.	
In 1944, the parcel was conveyed several times eventually owned by Alice I. Zervas. The 1945 city directory listed Mrs. Thelma L. Simpson as residing at 1275 and 1277 was then owned by and the residence of Anna & Joey T. Romero. In 1946, the original parcel was subdivided. The east 90' of these lots (1275-1277 Kalamath) were conveyed to Ralph & Mildred B. Marshall who later conveyed it to Lena Lundquist. Simona Ulibarri acquired the west 60' of these two lots (see 1020-1022 W. 13 <sup>th</sup> Avenue) who later that year conveyed it to Ernest Martin Ulibarri.		
In 1974, Inez Quintana resided at 1275 Kalamath whil identified as the resident owner of 1275 Kalamath.	le Fred L. Ruiz lived at 1277 Kalamath. In 1999, Arthur H. Marsh is	
21. Attachments (Historic photos, newspaper article ☐ Yes	s, other information that is important to this property's history)?	
If yes, please list and describe attachments and source	ces: 5DV6074, 1999	
REVIEW BOX - TO BE COMPLETED BY LANDMA	ARK PRESERVATION STAFF – PLEASE DO NOT REMOVE THIS BOX:	
Checked by:	Date:	

**Summary of Information Updated on Form:** 





Additional Information: Building Material: brick. Building use: APT W/2 UNITS

Distinctive Features: Purlins, exposed rafter tails





Additional Information: Building Material: brick. Building use: SINGLE FAMILY

Distinctive Features: Corner quoins, character windows including leaded glass and divided lights, bay window, dentils, columns, kicked eaves





Address: 1037 N KALAMATH ST	Contributing: □Yes ⊠No
Name (if known):	Style/Type: New construction
Construction Date: 1890 (unclear if it is	Accessory structures: yes (noncontributing)
new consturction or heavily modified)	**

Additional Information: Building Material: stucco & brick veneer. Building use: SINGLE FAMILY Non-contributing because too many changes (large side addition and heavily modified) have occurred to the original structure, which does not add to the historic integrity of the neighborhood.





Construction Date: 1895 Accessory structures: no

Additional Information: Building Material: stucco & brick. Building use: SINGLE FAMILY

Distinctive Features: Half timbering and stucco in gable ends, purlins





Address: 1049 N KALAMATH ST	Contributing: □Yes ⊠No
Name (if known):	Style/Type: Front Gable (with alterations)
Construction Date: 1890	Accessory structures: yes (noncontributing)

Additional Information: Building Material: stucco. Building use: SINGLE FAMILY
The original window openings have been altered as well as possible door placement. Possible porch removed, although front porch stoop remains. Non-contributing because too many changes have occurred to the original structure, which does not add to the historic integrity of the neighborhood.









Address: 1061 N KALAMATH ST	Contributing: ⊠Yes □No
Name (if known):	Style/Type: Queen Anne
Construction Date: 1890	Accessory structures: yes (noncontributing)

Additional Information: Building Material: brick. Building use: SINGLE FAMILY

Distinctive Features: Arched openings on the ground floor, distinctive window patterning, sunburst detail, vergeboards and distinctive gable pattern, decorative gable brackets, half width porch, columns, string courses, decorative in wall chimney



**Photo: East elevation** 

#### **IDENTIFICATION:**

1. District Name: La Alma Lincoln Park Historic Cultural District

2. Building/Structure Street Address: 1103 Lipan

3. Date of Construction: 1887 Source (If different from assessor): 1887 City Directory

#### **ARCHITECTURAL - PRIMARY:**

4. Architectural Style/Building type (Ex. Victorian/Residence): Italianate Cottage

5. Primary Exterior Wall Material(s): Brick6: Primary Exterior Roof Material(s): Asphalt

- **7. General Architectural Description:** 1 story, 882 sqft., shallow, clipped gable-roof, with front and side gables with decorative verge boards and ornamented gable faces; overhanging eaves. Vinyl windows are tall, narrow, 1/1, double-hung sashes with arched hood molds. Full-width front porch with hip roof has solid brick balustrade supporting partial-height, slender wood columns. Transom over paneled, encised wood front door with decorative screen door.
- 7a. Distinctive Features: Porch, clippged gables, decorative vergeboard, door transom, arched openings
- **8: Construction History (Dates of major additions, alterations, demolitions):** No major additions **Source (If known):** 5DV6075, 1999
- 9: Landscape or Special Setting Features (Include historic and non-historic features, such as location facing onto parkway, fences, changes to front yard slope, etc.): Concrete walkway flush with sidewalk with yard separated by 3' wrought iron fencing along east and south property lines.
- 10: Associated existing buildings, features, or objects: 1115 West 11<sup>th</sup> Avenue (grocery store) is sited in the west 52 feet of the lot.

# **RECORDING INFORMATION:**

**11. Date Form Completed**: March 2019 **12. Completed by**: Fairhill & Co.

	13. Architect (If known):	Source (If known):	
	14. Builder/Contractor (If known):	Source (If known):	
	15. Original Owner:	Source (If known):	
	16. Original/Historic Uses: Residence		
	17: Current Use: Residence		
	18. Historic Building/Structure Name (Typically first	owner/occupant): Greenlee/McDonald	
19. Owner name and address (If different from street address):			
	KUCHARCZYK, KELLY	L 21 EXC W 52.5FT BLK 18 HUNTS	
		ADD	
	The lot was initially owned by Alexander Cameron H 21 to Henry Cole who owned numerous lots on the	f property, important occupants, historic events, etc.): Int (4 <sup>th</sup> Territorial Governor) beginning in the 1860s. In 1884, Hunt sold lot Vest Side. The Denver Assessor record indicates an 1885 construction date, Villiam W. Hall resided here through 1889 at 1103 S. 10 <sup>th</sup> (Lipan). In 1890, To 1209 Lipan.	
	<u>Side Won</u> , Phil Goodstein, page 292). In 1889, he wa resided at 1146 S. 11 <sup>th</sup> (Kalamath). In 1890, Greenle In 1891, Greenlee became Superintendent of School 1902 Denver's multiple school districts were combin	City, Nebraska where he'd served as school superintendent ( <u>How The West</u> s a teacher at the Elmwood School (now the site of DelPueblo School) and be became the school's second principal and moved to 1103 S. 10 <sup>th</sup> (Lipan). District #2. By 1892, Lewis Greenlee had moved to 549 S. Tremont. In ed into Denver Public Schools by a vote of the citizens. Greenlee was istrict until 1904, when he successed Aaron Gove as Superintendent of the	

In 1908, Greenlee was elected City Treasurer and in 1915 as Commissioner of Property, when Denver was governed by a five-member City Commission, which served as both the City's legislative and executive branches (1913 and 1916). Later, Greenlee became President of the Interstate Trust Company, a banking establishment. Greenlee also lived at 549 Elati, which was demolished when the playing fields at Baker Middle School were expanded. Greenlee lived in east side of Denver at the time of his death in January 1926.

In 1901, Walter James McDonald was grantee on a transaction for lot 21, where he lived through 1931, with his wife, Mary. Mr. McDonald was listed in 1915 as President of McDonald Stores located at 325 W. 13<sup>th</sup> Avenue. By 1920, his grocery had moved to the rear of this lot (addressed as 1115 W. 11<sup>th</sup> Avenue). In 1931, Lewis Garrett acquired the parcel. In 1933, Lewis and Elsie H. Garrett were listed as the resident owners. Their parents (in-laws), Louis and Nellie Garrett had lived for many years at 1079 Lipan, across 11<sup>th</sup> Avenue from the McDonald's. Between 1940 and 1948, Elsie Garrett operated the grocery after moving to Nellie's house at 1079 Lipan. John F. Vallegos lived here in 1963. In 1999, it was owned by Clayton P. and Elizabeth E. Craig.

21. Attachments (Historic photos, newspaper articles, other information that is important to this property's history)? ☐ Yes

If yes, please list and describe attachments and sources: 5DV6075, 1999

REVIEW BOX - TO BE COMPLETED BY LANDMARK PRESERVATION STAFF – PLEASE DO NOT REMOVE THIS BOX:	
Checked by: Summary of Information Updated on Form:	Date:

newly consolidated school district.

**HISTORICAL**:



**Photo: East elevation** 

## **IDENTIFICATION:**

1. District Name: La Alma Lincoln Park Historic Cultural District

2. Building/Structure Street Address: 1107 Lipan

3. Date of Construction: After 1905, likely 1911 Source (If different from assessor): City Directories

#### **ARCHITECTURAL - PRIMARY:**

4. Architectural Style/Building type (Ex. Victorian/Residence): Queen Anne Cottage

5. Primary Exterior Wall Material(s): Brick6: Primary Exterior Roof Material(s): Asphalt

- **7. General Architectural Description:** 1 story, 871 sqft., gabled roof on a raised foundation with overlapping nested gables & paneled verge boards; upper gable has rectangular 1/1 double-hung wood sash window with original wood trim & clad with fishscale shingles and louvered vent while the lower and porch gable faces are paneled & have dentil molding. Off-center entry has blocked transom sheltered by partial-width gable roofed porch with brick supports & balustrade atop concrete deck & steps. South of entry is a parlor window with original 1/1 wood sash with a rock-faced stone lintel & sill; below parlor window are bands of brick.
- 7a. Distinctive Features: Decorative gable ends, stone lintel and sill, original porch roof, vergeboard
- **8: Construction History (Dates of major additions, alterations, demolitions):** No major additions; painted masonry, porch supports altered and non-historic entry door. Source (If known): 5DV6076, 1999
- **9: Landscape or Special Setting Features:** Concrete walkway sits 4 steps below entry level and is flush with sidewalk. Yard is separated by 3' chainlink fence from side walk.
- 10: Associated existing buildings, features, or objects (Such as accessory structures, garages, etc.), including approximate dates of construction if known: Shed; built in conjunction with 1111 & 1115 Lipan by original owner of 1117 Lipan.

#### **RECORDING INFORMATION:**

**11. Date Form Completed**: March 2018 **12. Completed by**: Fairhill & Co.


14. Builder/Contractor (If known):	Source (If known):			
<ul><li>15. Original Owner: M.E. Carroll</li><li>16. Original/Historic Uses: Residence</li><li>17: Current Use: Residence</li></ul>	Source (If known): 1893 Grantee Records			
18. Historic Building/Structure Name (Typically first owner/occupant): Carroll				
19. Owner name and address (If different from street addre	ess):			
ROME, FRANK A				
4080 DUDLEY ST	LOT 22 BLK 18 HUNTS ADD			
WHEAT RIDGE, CO 80033-4332				
20: Historical background (Describe briefly history of property, important occupants, historic events, etc.): The lot was initially owned by Alexander Cameron Hunt (4 <sup>th</sup> Territorial Governor) beginning in the 1860s. This home is part of a quartet of Queen Anne Cottages on lots 22-25 (1107, 1111, 1115 and 1117 Lipan) that City Assessor records indicate were constructed in 1900. No dwelling appears on this lot on the 1905 Baist map and no listing for this address was located until 1911.				
Beginning in December 1893 through July 1934, these lots were owned by M.E. Carroll, later identified as Margaret E. Carroll (Mrs. Thomas F. Carroll). Mrs. Carroll was the wife of Thomas Frank Carroll, occupation "real estate", who lived at 1117 Lipan (lot 25) beginning in 1899. Grantee records show that lots 22 & 24 were conveyed to Max Barshop on July 11, 1934.				
From city directories, this house at 1107 Lipan Street was constructed in 1911 when H. Myers is listed as living here. In 1924, Frank T. and Evelyn Cavanaugh rented here; Mr. Cavanaugh was a fireman with the Denver & Rio Grande railroad. In 1928 and 1929, D. Worth & Alice M. La Crone rented here. In 1931, the house was vacant and from 1940 to at least 1948, the resident owners were Mary C. and Peter A. Helt (or Heidt). In 1963, the resident was Michael Degi and Jennie Martin lived here in 1974. In 1999, the property was owned by the Secretary of Veterans Affairs.				
21. Attachments (Historic photos, newspaper articles, other information that is important to this property's history)?  ☐ Yes If yes, please list and describe attachments and sources: 5DV6076, 1999				
REVIEW BOX - TO BE COMPLETED BY LANDMARK PR	RESERVATION STAFF – PLEASE DO NOT REMOVE THIS BOX:			
Checked by: Date:				

Source (If known):

**Summary of Information Updated on Form:** 

**HISTORICAL:** 

13. Architect (If known):





**Photo: East elevation** 

## **IDENTIFICATION:**

1. District Name: La Alma Lincoln Park Historic Cultural District

2. Building/Structure Street Address: 1111 Lipan

**3. Date of Construction**: After 1905, likely 1911 **Source**: 1905 Baist Map; city directories

## **ARCHITECTURAL - PRIMARY:**

4. Architectural Style/Building type (Ex. Victorian/Residence): Queen Anne Cottage

5. Primary Exterior Wall Material(s): Brick6: Primary Exterior Roof Material(s): Asphalt

**7. General Architectural Description**: 1 story, 871 sqft., front gable roof with raised foundation and overlapping gables, plain verge boards. Top half of upper gable clad with fishscale shingles & a rectangular blocked window trimmed in wood while

bottom portion has wide horizontal planks. Lower gable face is paneled & has dentil molding. Off-center entry has slab door with heavy stone lintel. Porch base and wall facing porch clad with Permastone sheltered by a corrugated fiberglass shed roof, partial-width porch with wrought iron supports, balustrade & railing atop concrete deck & steps. Large parlor, vinyl window with fixed plate glass is sited south of entry with rock-faced stone lintel & sill & brick banding below parlor window.

- 7a. Distinctive Features: Stone lintel and sill, mid-century porch, Permastone
- **8: Construction History (Dates of major additions, alterations, demolitions):** Large pop-top under construction, permastone clads entrance façade, original porch roof removed; painted masonry, parlor window altered. Wood 1-story rear addition with enclosed back porch. **Source:** 5DV6077, 1999
- 9: Landscape or Special Setting Features (Include historic and non-historic features, such as location facing onto parkway, fences, changes to front yard slope, etc.): Concrete walkway sits 4 steps below entry level & flush with sidewalk; 3' wrought iron fencing separates yard from sidewalk & north property line.
- 10: Associated existing buildings, features, or objects (Such as accessory structures, garages, etc.), including approximate dates of construction if known: None; built in conjunction with 1107 & 1115 Lipan by original owner of 1117 Lipan.

### **RECORDING INFORMATION:**

**11. Date Form Completed**: March 2018 **12. Completed by**: Fairhill & Co.

## CONTRIBUTING STATUS (Check one only): ☐ CONTRIBUTING ☒NON-CONTRIBUTING

## **HISTORICAL:**

13. Architect (If known):

Source (If known):

Source (If known):

**15. Original Owner:** Margaret E. Carroll **Source (If known):** 1893 Grantee Records

16. Original/Historic Uses: Residence17: Current Use: Residence

18. Historic Building/Structure Name (Typically first owner/occupant): Carroll/Calomino

19. Owner name and address (If different from street address):

CZAJKOWSKI, CATHERINE LOT 23 BLK 18 HUNTS ADD

## 20: Historical background (Describe briefly history of property, important occupants, historic events, etc.):

The lot was initially owned by Alexander Cameron Hunt (4<sup>th</sup> Territorial Governor) beginning in the 1860s. This home is part of a quartet of Queen Anne Cottages on lots 22-25 (1107, 1111, 1115 and 1117 Lipan) that City Assessor records indicate were constructed in 1900. Beginning in December 1893 through July 1934, these lots were owned by M.E. Carroll, later identified as Margaret E. Carroll (Mrs. Thomas F. Carroll). From city directories, this house at 1111 Lipan Street was constructed in 1911. Mrs. Carroll was the wife of Thomas Frank Carroll, occupation "real estate", who lived at 1117 Lipan (lot 25) beginning in 1899.

No dwelling appears on this lot on the 1905 Baist map and no listing for this address was located until 1911. There is no listing for this address in the 1907 city directory. In 1911, John S. Krum, no occupation, is listed as living here but he is not listed in either the 1907 or the 1915 city directories.

In 1924, this home was rented to Blanche B. & Wilbur H. Scott. In 1929, the house was vacant but in 1931, William H. & Bessie E. Dunagan lived here. According to Grantee records, in 1934 this lot (23) was conveyed to Frank B. and Nellie M. Young

G. Trujillo. In 1999, it was owned by Anthony M. Montero.		
21. Attachments (Historic photos, newspaper articles, other information that is important to this property's history)? ☐ Yes If yes, please list and describe attachments and sources: 5DV6077, 1999		
REVIEW BOX - TO BE COMPLETED BY LANDMARK PRESERVATION STAFF – PLEASE DO NOT REMOVE THIS BOX:		
Checked by: Date: Summary of Information Updated on Form:		

(daughter to Margaret E. Carroll). In 1940, it was owned by and the home of Fred C. & Amelia C. Calomino where they lived at least through 1948. Mr. Calamino was a laborer for the Colorado & Southern Railway. In 1963 and 1974, the resident was Lena



**Photo: East elevation** 

Source: 1905 Baist Map; city directories

#### **IDENTIFICATION:**

1. District Name: La Alma Lincoln Park Historic Cultural District

2. Building/Structure Street Address: 1115 Lipan3. Date of Construction: After 1905, likely 1911

## **ARCHITECTURAL - PRIMARY:**

4. Architectural Style/Building type (Ex. Victorian/Residence): Queen Anne Cottage

5. Primary Exterior Wall Material(s): Brick6: Primary Exterior Roof Material(s): Asphalt

- 7. General Architectural Description: 1 story, 1384 sqft., gabled roof on a raised foundation with overlapping nested gables, paneled verge boards with ornaments at apex of gable; upper gable clad with wide stained horizontal planks while the lower gable and porch gable faces are paneled & have dentil molding. The off-center entry has blocked transom sheltered by partial-width, gable roofed porch with wrought iron supports & balustrade atop concrete deck & steps. South of entry is a vinyl, hopper style parlor window with rock-faced stone lintel & sill, bands of brick below parlor window. Upper front gable has rectangular 1/1 double-hung vinyl sash window with no trim.
- **7a. Distinctive Features:** Decorative gable ends in the porch roof and nested gable, stone lintel and sill, original porch roof, vergeboard
- 8: Construction History (Dates of major additions, alterations, demolitions): Potential rear addition (unknown date); painted masonry, wrought iron porch supports & balustrade, fishscale shingles replaced by stained wood planks.

  Source:5DV6078, 1999
- **9: Landscape or Special Setting Features:** Concrete walkway sits 4 steps below entry level & flush with sidewalk; 3' wrought iron fence separates yard from sidewalk.
- 10: Associated existing buildings, features, or objects (Such as accessory structures, garages, etc.), including approximate dates of construction if known: Shed; built in conjunction with 1107 & 1111 Lipan by original owner of 1117 Lipan.

## **RECORDING INFORMATION:**

**11. Date Form Completed**: March 2018 **12. Completed by**: Fairhill & Co.

HISTORICAL:  13. Architect (If known):  14. Builder/Contractor (If known):		Source (If known): Source (If known):	
<ul><li>15. Original Owner: M.E. Car</li><li>16. Original/Historic Uses:</li><li>17: Current Use:</li></ul>	roll Residence Residence	Source (If know	<b>(n):</b> 1893 Grantee Records
18. Historic Building/Structure Nar	me (Typically first owner	r/occupant): Carroll	
19. Owner name and address (If di	fferent from street add	ress):	
CUMELLA, Nathan P. a	nd Stephen	L 24 BLK	X 18 HUNTS ADD
quartet of Queen Anne Cottages or	ander Cameron Hunt (4 <sup>th</sup> n lots 22-25 (1107, 1111,	Territorial Governor) begir 1115 and 1117 Lipan) that	historic events, etc.): nning in the 1860s. This home is part of a City Assessor records indicate were ting for this address was located until
= =	directories, this house a pation "real estate", who	at 1115 Lipan Street was con o had lived next door at 111	
Joseph J. "helper", lived at 728 S. 19	0 <sup>th</sup> (Lipan).  George's bro cated at 1451 S. 11 <sup>th</sup> (Ka	ther, Theodore Hackethal, lamath – now demolished);	l, an apprentice with the Denver Post, and owned and operated Hackethal & Ireson, both men were listed as residing at 1451 from 1451 Kalamath.
listed as residing at 1115 Lipan. Ge indicate the house was rented to Ja Barshop. From 1940-1945, it was c	orge P. Hackethal conting ac & Ida Diamond; Mr. Di owned by and the home ent was Roy Phillips and	nued to reside at 728 Lipan. iamond was a shoe repairm of Margaret & Louis S. Italia	of Hackethal Brothers, undertakers, are From 1924 through 1931, city directories from 1919 through 1931, city directories from In July 1934, this lot was sold to Maxano; Mr. Italiano was a tailor with a shop been vacant in 1963 and 1974. In 1999, it
21. Attachments (Historic photos, ☐ Yes If yes, please list and describe atta			ortant to this property's history)?

REVIEW BOX - TO BE COMPLETED BY LANDMARK PRESERVATION STAFF - PLEASE DO NOT REMOVE THIS BOX:

Date:

**Summary of Information Updated on Form:** 

Checked by:



Photo: East elevation

#### **IDENTIFICATION:**

1. District Name: La Alma Lincoln Park Historic Cultural District

2. Building/Structure Street Address: 1117 Lipan

**3. Date of Construction**: 1899 **Source (If different from assessor):** 1899 City Directory

### **ARCHITECTURAL - PRIMARY:**

4. Architectural Style/Building type (Ex. Victorian/Residence): Queen Anne Cottage

5. Primary Exterior Wall Material(s): Brick
6: Primary Exterior Roof Material(s): Asphalt

**7. General Architectural Description:** 1 story, 1006 sqft., front gable roof with raised foundation & overlapping nested gables. The upper gable face has single, fixed glazing with original wood trim & is clad with fishscale painted shingles while the lower gable and porch gable faces are paneled & have dentil molding with paneled verge boards. The off-center entry has tooled stone threshold. The gable roofed, partial-width porch has spindle frieze and spindle supports atop solid brick balustrade with stone trim on concrete base & steps. South of entry are paired 1/1 double-hung vinyl windows, rock-faced stone lintel & stone sill with banded brick below. Upper front gable has small rectangular fixed-light window trimmed in wood.

7a. Distinctive Features: Decorative gable ends, vergboards, stone lintel and sill, original porch columns and gingerbread detail

**8: Construction History:** 1-story, concrete block rear addition; masonry painted, parlor window altered, wood over window sill; non-original door. **Source:** 5DV1875, 1999

**9: Landscape or Special Setting Features:** Concrete walkway sits 4 steps below entry level and is flush with sidewalk; 3' wrought iron fence sepatates yard from sidewalk; 4' chainlink fence along north property line.

10: Associated existing buildings, features, or objects (Such as accessory structures, garages, etc.), including approximate dates of construction if known: Detached concrete-block single-car garage; original owner also built 1107, 1111 & 1115 Lipan.

## **RECORDING INFORMATION:**

**11. Date Form Completed**: March 2018 **12. Completed by**: Fairhill & Co.

19. Owner name and address (If different from street address):	
SNYDER, Wendi Kathleen & William Dana	L 25 BLK 18 HUNTS ADD
<b>20:</b> Historical background (Describe briefly history of property, imp The lot was initially owned by Alexander Cameron Hunt (4 <sup>th</sup> Territoric quartet of Queen Anne Cottages on lots 22-25 (1107, 1111, 1115 and constructed in 1900. Beginning in December 1893 through July 1934 Margaret E. Carroll (Mrs. Thomas F. Carroll). From city directories, the	ial Governor) beginning in the 1860s. This home is part of a d 1117 Lipan) that City Assessor records indicate were 4, these lots were owned by M.E. Carroll, later identified as
Between 1893 and 1898, Mrs. M. Carroll was living with her family a Avenue. One son, John S., was a bartender, then a clerk, and eventu Another son, Jerry Carroll, worked as a mailing clerk for the Denver Toaniels & Fisher Department Store.	ually an inspector with the Joslins Dry Goods Company.
In 1893, M.E. Carroll's husband, Thomas Frank Carroll was living at 1 Henry Pitzer's home and grocery in the 1880s. Henry Pitzer's son, Ro Barnard Block and worked on West 8 <sup>th</sup> Avenue, at the northeast corr real estate with George N. Stein of Carroll & Stein, located at 4 Jacob	obert C., stayed on the West Side but had moved to 334 ner of S. 11 <sup>th</sup> (Kalamath). Thomas Frank Carroll worked in
In 1896, the city directory listed "T. Frank Carroll" living at 1211 S. 11 Carroll had moved to 1117 S. $10^{\rm th}$ (Lipan). In 1900, Mrs. Margaret Cafter that, no separate listing for Mrs. Margaret Carroll is found until Lipan.	arroll and family were still living at 324 West 12 <sup>th</sup> Avenue but
The 1924 City Directory refers to Margaret E. Carroll as the widow of least 1933. Grantee records show that lots 22-25 were sold in 1934; Carroll's daughter Nellie (now Mrs. Frank Young) was conveyed lot 2 & Roy C. Hyskell; Mr. Hyskell was a photographer. 1945-1948, the re Adolfo M. Bermudez resided here. In 1999, the home was owned by	this lot (25) was then conveyed to Mary E. Hill. M.E. 23 (1111 Lipan). In 1940, 1117 Lipan was the home of Lael H. esident owners were Jerry & Rose Carpinella. In 1963,
21. Attachments (Historic photos, newspaper articles, other inform ☐ Yes	
If yes, please list and describe attachments and sources: 5DV1875, REVIEW BOX - TO BE COMPLETED BY LANDMARK PRESERVA	
MENIEW DOX - TO DE COIVIPLETED DE LANDIVIARE PRESERVA	ATTOM STAFF - PLEASE DO MOT KENNOVE THIS BOX:

Date:

Source (If known):

Source (If known):

Source (If known): 1893 Grantee records

Carroll

**Summary of Information Updated on Form:** 

Checked by:

**HISTORICAL:** 

13. Architect (If known):

16. Original/Historic Uses:

17: Current Use:

14. Builder/Contractor (If known):

**15. Original Owner:** M. E. Carroll

Residence

esidence

18. Historic Building/Structure Name (Typically first owner/occupant):



**Photo: East elevation** 

#### **IDENTIFICATION:**

1. District Name: La Alma Lincoln Park Historic Cultural District

2. Building/Structure Street Address: 1127 Lipan

3. Date of Construction: 1880 Source (If different from assessor): 1880 City Directory

## **ARCHITECTURAL - PRIMARY:**

4. Architectural Style/Building type (Ex. Victorian/Residence): Front Gable

5. Primary Exterior Wall Material(s): Asbestos siding

6: Primary Exterior Roof Material(s): Asphalt

- **7. General Architectural Description:** 1 ½ story, 1508 sqft., front gable, overhanging eaves, walls clad with asbestos shingle siding. Gable-roofed dormers on north & south roof slopes. 1<sup>st</sup> story has a single original, tall, narrow, 2/2, double-hung wood sash window with architrave lintel south of centered entrance with original paneled & glazed door & newer metal screen/storm door. Front gable face has fiberglass lap siding & a full-gable height, 1/1 double-hung wood sash window with architrave lintel & dentilled cornice. Full-width front porch has hipped roof supported by two wrought iron piers & two original encased wood turned columns and brackets on a concrete pad. Wood lattice serves as north end 2' balustrade & full height screen at south end of the porch. Gable-roofed dormers on north and south facades.
- **8: Construction History:** A likely 1<sup>st</sup>-story window opening north of entrance now obscured by cladding. 2 dormers added, asbestos siding & metal porch supports. Rear 1-story shed-roofed, asbestos-clad addition with 2/2-light, double-hung wood sash windows & entry door with transom. **Source:** 5DV6079, 1999
- 9: Landscape or Special Setting Features: Concrete walkway flush with sidewalk, chainlink fence across front yard.
- 10: Associated existing buildings, features, or objects (Such as accessory structures, garages, etc.), including approximate dates of construction if known: Detached brick garage

## **RECORDING INFORMATION:**

**11. Date Form Completed**: March 2018 **12. Completed by**: Fairhill & Co.

HISTORICAL: 13. Architect (If known): 14. Builder/Contractor (I	f known):	Source (If known): Source (If known):
15. Original Owner: 16. Original/Historic Use: 17: Current Use:	Adam Kline (Klein) s: Residence Residence	Source (If known): 1880 City Directory
18. Historic Building/Stru	acture Name (Typically first owner/	occupant): Klein Family
<b>19. Owner name and add</b> SANCHEZ, EVELY	dress (If different from street addre	ss):
PO BOX 40857 DENVER, CO 8020	4-0857	HUNTS ADD B18 L26 & 27
, 5 5 30 20	•	
20: Historical background (Describe briefly history of property, important occupants, historic events, etc.):  The lot was initially owned by Alexander Cameron Hunt (4 <sup>th</sup> Territorial Governor) beginning in the 1860s. Adam Kline is listed in the 1880 city directory as a carpenter for the Denver & Rio Grande Railway who resides here, addressed as "Tenth between Pine and Deer" (Lipan between West 11 <sup>th</sup> and 12 <sup>th</sup> Avenues). The 1881 through 1886 directories list his address as "332 S. Tenth". In 1887, the address converts to 1127 So. Tenth (Lipan). John Klein, apprentice, is also listed as living here in 1887. The City Assessor record indicates an 1885 construction date.  The 1893 directory indicates that Adam Klein works with Tendell & Bair while John Klein is a machinist with Denver & Rio Grande Railroad, and Miss Louisa Klein, a teacher and Simeon Klein, a machinist with the Atchison, Topeka & Santa Fe railroad also live here. By 1924, Louise Klein is now Mrs. William J Weishaupl. Mr. Weishaupl is an unloader with the Ford Motor Company. They were still residing here in 1931. This information suggests that this residence was in the Kline extended family for 50 years. In 1940, it was the home of Peter H. & Hulda E. Karpen. In 1945, the resident owners were Angeline & John J. Murphy and by 1948, the resident owners were Charles C. and Gertrude A. McDonaki.  Louie Sanchez resided here in 1963 and 1974. In 1999, the resident owners were Jerry and Angelo D. Sanchez.		
☐ Yes	ic photos, newspaper articles, othe cribe attachments and sources: So	

REVIEW BOX - TO BE COMPLETED BY LANDMARK PRESERVATION STAFF - PLEASE DO NOT REMOVE THIS BOX:

Date:

**Summary of Information Updated on Form:** 

Checked by:



**Photo: East elevation** 

#### **IDENTIFICATION:**

1. District Name: La Alma Lincoln Park Historic Cultural District

2. Building/Structure Street Address: 1131 Lipan

3. Date of Construction: 1883 Source: 1883 City Directory

#### **ARCHITECTURAL - PRIMARY:**

4. Architectural Style/Building type (Ex. Victorian/Residence): Front Gable
5. Primary Exterior Wall Material(s): Wood, asbestos cladding

**6: Primary Exterior Roof Material(s):** Asphalt

- **7. General Architectural Description:** 1 story, 1051 sqft., intact wood frame front gable with overhanging eaves, original tall, narrow, 2/2-light, double-hung wood windows with wood architrave surrounds sited south of off-center entrance with paneled & glazed door surmounted by transom. Projecting, partial-width front porch shelters entrance with hip roof & original wood square porch supports, dentilled frieze & new solid balustrade painted to look as if cut out, topped by stone cap. Front gable has small louvered vent with wood architrave trim. Rear gable (west facing) has two double-hung wood windows.
- **8: Construction History (Dates of major additions, alterations, demolitions):** Rear, 1-story shed-roofed addition; asbestos shingle siding; metal security storm/screen door. **Source:** 5DV6080, 1999
- 9: Landscape or Special Setting Features: Concrete walkway flush with sidewalk; yard surrounded by chainlink fence.
- 10: Associated existing buildings, features, or objects (Such as accessory structures, garages, etc.), including approximate dates of construction if known: Detached garage

## **RECORDING INFORMATION:**

**11. Date Form Completed**: March 2018 **12. Completed by**: Fairhill & Co.

HISTORICAL: 13. Architect (If known): 14. Builder/Contractor (If	known):	Source (If known): Source (If known):	
<ul><li>15. Original Owner:</li><li>16. Original/Historic Uses</li><li>17: Current Use:</li></ul>	John A. Leullen : Residence Residence	Source: 1883 City Directory	
18. Historic Building/Strue	cture Name (Typically first owner/o	occupant): Luellen /Osborne/Gutierrez	
19. Owner name and add	ress (If different from street addres	ss):	
GUTIERREZ, VA	ALENTIN R	L 28 BLK 18 HUNTS ADD	
20: Historical background (Describe briefly history of property, important occupants, historic events, etc.): The lot was initially owned by Alexander Cameron Hunt (4 <sup>th</sup> Territorial Governor) beginning in the 1860s. Although the City Assessor record indicates a construction date of 1890, the 1883 the City Directory lists John A. Luellen as living at 330 S. Tenth, which became 1131 Lipan. Mr. Luellen, a carpenter for Denver & Rio Grande Railroad boarded at 440 15 <sup>th</sup> in 1882; no listing for "330 S. Tenth" could be located that year or earlier.			0 S. Tenth,
In 1884, Samuel Boies, ba Morris resided here.	rkeeper at Collander's was the occu	ipant; in 1885, the occupant was Miss Jennie West; in 18	886, Joseph
in 1890. He was a machin	e hand and lived here with Bert S. C	rding to the city directory. Henry B. Osborne acquired th Osborne, an upholsterer, and Miss Sarah A. Osborne, a c n this property. In 1893, Henry & Burritt S. Osborne wer	dressmaker.
In 1921, Harry Morse Osborne inherited the property and Anna Sorensen acquired the property 10 days later. On November 5, 1924, Edward D. & Margaret Carroll acquired the property and rented it to Herman & Pearl J. Osterkamp. Mr. Osterkamp was a car repairer with the Union Pacific Railroad; Dean & Effie Shannup also lived here. By 1928, Margaret E. & Edward D. Carroll were the resident owners. In 1940, Olive M. & William H. Snyder lived here. Mr. Snyder was a helper with the Colorado & Southern Railway. In 1945, Mary E. Rutherford, widow of Joseph J. Rutherford, rented here.			
In 1948, Mary T. and Chris resident owner as of 2018		ers. Valentin Gutierrez lived here as early as 1963 and r	emains the
□Yes	c photos, newspaper articles, other	r information that is important to this property's histor	ry)?

REVIEW BOX - TO BE COMPLETED BY LANDMARK PRESERVATION STAFF - PLEASE DO NOT REMOVE THIS BOX:

Date:

**Summary of Information Updated on Form:** 

Checked by:



**Photo: East elevation** 

## **IDENTIFICATION:**

1. District Name: La Alma Lincoln Park Historic Cultural District
2. Building/Structure Street Address: 1135-1137-1139 Lipan

3. Date of Construction: 1890 Source(If different from assessor):

### **ARCHITECTURAL - PRIMARY:**

4. Architectural Style/Building type (Ex. Victorian/Residence): 19th Century Commercial

5. Primary Exterior Wall Material(s): Brick6: Primary Exterior Roof Material(s): Asphalt

- **7. General Architectural Description:** 2 story, 2952 sqft., rectangular commercial/residential building with flat roof; cornice of molded brick with projecting piers at roof; 2<sup>nd</sup> story has stone sill course & brick lintel course; stone foundation. Upper story of front façade has the original 5 tall, narrow, 1/1-light double-hung wood sash windows with segmental arches & shutters. 1<sup>st</sup> story has a continuous metal lintel above 3 storefronts, two with inset entrances flanked by pairs of large, plate-glass display windows with transoms. Center entrance is flush with display windows but has a transom. Entrance doors are painted wood 3-panel. Display windows are flanked with square, paneled & fluted pilasters & have wood kickplates on stone bases. Round & segmental arch windows on south & north elevations.
- **7a. Distinctive Features:** Arched openings, storefront transoms, storefront, stepped cornice, recessed bay rhythms adjacent to central door, string courses
- **8: Construction History:** Rear, 2-story wood deck & stairs. Property intact except for painted masonry; entrance doors' top panel's glazing replaced with wood. **Source:** 5DV757, 1999
- **9: Landscape or Special Setting Features:** Flagstone stoops at entrances 1-step up from sandstone sidewalk that have an 18" setback from sidewalk. 6' modern wrought iron is attached to the south façade.
- 10: Associated existing buildings, features, or objects: None

### **RECORDING INFORMATION:**

**11. Date Form Completed**: March 2018 **12. Completed by**: Fairhill & Co.


CONTRIBUTING STATUS (Check one only): 

CONTRIBUTING NON-CONTRIBUTING

## **HISTORICAL:**

13. Architect (If known): Source (If known):

14. Builder/Contractor (If	known): Peter Hanson	Source (If known): Building Permit
16. Original/Historic Uses	William Hind : Residence/Commercial Residencial, 4 thru 8 units	Source: Denver Assessor Records
18. Historic Building/Struc	cture Name (Typically first owner	/occupant): Hind
19. Owner name and add	ress (If different from street addr	ess):
HOOPER, JILL HADI	LEY	
2111 W 31ST AVE		HUNTS ADD B18 L29 & 30
DENVER, CO 80211-	3812	
The lot was initially owned William Hind purchased lo transaction on January 29, 57 Lipan). The property was In 1890, William Hind filed for Halleck Lumber Co., an in the 1135 portion of this Peter J. Howard, salesman McPhee & McGinnity. In 1945, 1135 was listed as	I by Alexander Cameron Hunt (4 <sup>th</sup> ts 29, 30, 31 & S/2 of 32 Block 18, 1928, who at the same time also as still owned by the Hind family, at a building permit for a two-story d living next door at 1133 S. 10 <sup>th</sup> (building. The 1893 city directory is; Charles Moris, clerk; and Andrew 1924, O.E. & Mary Finni operated as a "store room" while 1137 was li	Perty, important occupants, historic events, etc.): Territorial Governor) beginning in the 1860s. On April 9, 1888, Hunt's Addition. William's wife, Jane S. Hind was grantee on a acquired lots 34 & the S/2 of 35, to the north of this building (1155- along with the Lillian Wildt family, until 1948, a period of 60 years.  brick store to cost \$4,000 when he was working as a mantelmaker (Lipan – demolished). In 1892, the city directory lists Mr. Hind living indicates that this building also housed Stuart S. Robinson, grocer; w Weber, laborer. William Hind was listed then as a stairbuilder for a grocery here. In 1931 – 1940, Charles H. Hill had a grocery here.  sted as "Apartments". In 1948, 1135 & 1137 were rented as In 1963 and 1974, only 1135 was listed and occupied by Al's
Plumbing & Heating and Jo	ohnson Plumbing & Heating. BD P	artnership, LLP was the owner in 1999.  er information that is important to this property's history)?
□ Yes	ribe attachments and sources: 50	
REVIEW BOX - TO BE	COMPLETED BY LANDMARK P	RESERVATION STAFF – PLEASE DO NOT REMOVE THIS BOX:
Checked by: Summary of Information	Date: Updated on Form:	



**Photo: East elevation** 

#### **IDENTIFICATION:**

1. District Name: La Alma Lincoln Park Historic Cultural District

2. Building/Structure Street Address: 1141-1145 Lipan

**3. Date of Construction**: 1906 **Source:** Assessor Records & Building Permit

#### **ARCHITECTURAL - PRIMARY:**

4. Architectural Style/Building type (Ex. Victorian/Residence): Terrace duplex (now listed as triplex)

5. Primary Exterior Wall Material(s): Brick6: Primary Exterior Roof Material(s): Asphalt

- **7. General Architectural Description:** 2-story, 2196 sqft., flat roof dwelling with raised foundation & a projecting cornice, brackets & dentil moulding; under the cornice are a series of louvered vents with garland surrounds. Above the 2<sup>nd</sup> story windows is a course of molded brick; foundation is coursed, rock-face rhyolite. Full-width projecting, hipped roof porch with slender classical columns atop paneled brick balustrade with stone trim. A pair of off-centered entrance doors sit at south end of 1<sup>st</sup> story, with the original paneled & glazed doors & transoms; north of entrances are original, two large unadorned double-hung wood sash windows with tooled-stone sills. On 2<sup>nd</sup> story, above entrances is a "Juliet" balcony with a wrought iron balustrade and original entry door & transom; north of balcony are 3 unadorned double-hung wood sash windows with awnings. Side elevations windows have segmental arches.
- 7a. Distinctive Features: Cornice, louvered vents with garland surrounds, door transoms, porch
- **8: Construction History:** Painted masonry on front façade. Two, 1-story rear additions, one brick & one concrete block. Enclosed sleeping porch with deck. Metal awnings & metal security doors & window bars. Source (If known): 5DV6081, 1999
- **9: Landscape or Special Setting Features:** Half flight of concrete porch steps to concrete walkway flush with sidewalk. Sidewalk boundary has 3' wrought iron fence while chainlink follows the north property line.
- 10: Associated existing buildings, features, or objects: Detached brick garage

### **RECORDING INFORMATION:**

**11. Date Form Completed**: March 2018 **12. Completed by**: Fairhill & Co.

#### HISTORICAL:

13. Architect (If known): Source (If known):

**14. Builder/Contractor (If known):** H.D. Ward **Source (If known):** Building Permit

**15. Original Owner:** William S. Hind **Source (If known):** Grantee Records

16. Original/Historic Uses: Residence, duplex17: Current Use: Residential tri-plex

- 18. Historic Building/Structure Name (Typically first owner/occupant):
- 19. Owner name and address (If different from street address):

DELMENDO, LOURDES A.

L 31 & S/2 OF L 32 BLK 18, Hunt's Add

## 20: Historical background (Describe briefly history of property, important occupants, historic events, etc.):

The lot was initially owned by Alexander Cameron Hunt (4<sup>th</sup> Territorial Governor) beginning in the 1860s. On April 9, 1888, William Hind purchased lots 29, 30, 31 & S/2 of 32 Block 18, Hunt's Addition. On lots 29& 30, William Hind built the commercial structure next door, at 1135-1139 Lipan in 1890. He was also grantee to a second transaction for these lots on January 6, 1904. Hind's wife, Jane S. Hind acquired these lots on January 29, 1928, and at the same time she also acquired lots 34 & the S/2 of 35, north of this property (1155-57 Lipan). The property was still owned by the Hind family, along with the Lillian Wildt family, until 1948, a period of 60 years.

In 1907, Joel Anderson, woodworker for J.P. Paulson resided here although no listing for 1145 Lipan could be located. In 1911, it was the home of Charles M. Wildt, a clerk for Donaldson & Howard Com Co. and later he was the proprietor of the C.M. Wildt Produce Co. who lived at 1244 Lipan.

In 1924, it was the home of Violet E. & Jallet W. Green; Mr Green was a fireman with the Denver & Rio Grande Western Railroad. In 1940, it was the home of Connie E. & Ross E. Johnson as well as Elizabeth E. & Godfrey Reha, who operated a grocery. Mr. Johnson was an employee of the Denver Sanitary Laundry.

In 1946, a series of quit claim deeds and a District Court decree named as owners: Charles M., Ellis and Charles M., Jr. Wilddt and Laverne Romaine. The Lillian Wildt family were part-owners of the property next door, 1135-1139 Lipan, until 1948. In 1945, unit 1141 was occupied by David E. & Hazel L. Romines and Ellis L. & Ruth C. Wildt. Unit 1145 was occupied by Charles M. and Leila Wildt.

In 1948, the property was acquired by Anna S. & Clarence Niswonger. The current owner, Lourdes A. Delmendos, has owned the property since at least 1999.

21. Attachments (Historic photos,	newspaper articles,	other information	that is important t	to this property's h	istory)?
□ Yes					

If yes, please list and describe attachments and sources: 5DV6081, 1999

REVIEW BOX - TO BE COMPLETED BY LANDMARK PRESERVATION STAFF – PLEASE DO NOT REMOVE THIS BOX:		
Checked by: Summary of Information Updated on Form:	Date:	



**Photo: East elevation** 

### **IDENTIFICATION:**

1. District Name: La Alma Lincoln Park Historic Cultural District

2. Building/Structure Street Address: 1149 Lipan

**3. Date of Construction**: 1903 **Source (If different from assessor):** Building Permit

## **ARCHITECTURAL - PRIMARY:**

4. Architectural Style/Building type (Ex. Victorian/Residence): Foursquare

5. Primary Exterior Wall Material(s): Brick6: Primary Exterior Roof Material(s): Asphalt

- **7. General Architectural Description:** 2-story, 1980sqft., hipped roof dwelling with overhanging eaves, raised foundation & hipped roof front dormer with two small boarded windows; brick sill courses on 1<sup>st</sup> & 2<sup>nd</sup> story front façade. A partial-width, projecting hipped roof porch has Doric columns with no balustrade on a concrete pad sheltering the off-center entrance with segmental arched lintel & one of the two 1<sup>st</sup> story windows, which are 1/1 double-hung vinyl with segmental arched lintels of molded brick & rock-faced stone sills while the 2<sup>nd</sup> story has three evenly spaced segmental arched 1/1 double-hung vinyl windows & rock-faced stone sills.
- 7a. Distinctive Features: Arched openings, porch column and roof, offset entrance
- **8: Construction History (Dates of major additions, alterations, demolitions):** 1-story brick rear addition with segmental arches over doors & windows. Rear porch now enclosed & stuccoed; new paneled entrance door, original sash & transom parlor 1<sup>st</sup> story windows replaced with double-hung sash style. Painted masonry. **Source:** 5DV5464 (was 5DV6082, 1999)
- 9: Landscape or Special Setting Features (Include historic and non-historic features, such as location facing onto parkway, fences, changes to front yard slope, etc.): Half-round concrete steps lead from raised porch to concrete walkway flush with sidewalk. 3' chainlink fence surrounds grass yard.
- 10: Associated existing buildings, features, or objects (Such as accessory structures, garages, etc.), including approximate dates of construction if known: Newer detached 2-car garage.

## **RECORDING INFORMATION:**

**11. Date Form Completed**: March 2018 **12. Completed by**: Fairhill & Co.

14. Builder/Contractor (I	<b>f known):</b> H.D. Ward	Source (If known): Building Permit
15. Original Owner: 16. Original/Historic Use: 17: Current Use:	Sarah McGregor s: Residence Residence	Source (If known): Building Permit
18. Historic Building/Stru	ucture Name (Typically first owner	r/occupant): McGregor/Hartman
19. Owner name and add	dress (If different from street add	ress):
Stephen K. Chang	g & Jill A. Fattor	
		HUNTS ADD B18 L33 & N/2 OF L32
The lot was initially owne McGregor filed a building laborer, was listed as the "Three Rules" and lived h	ed by Alexander Cameron Hunt (4 <sup>th</sup> g permit for a brick residence to co resident of 1149 s 10 <sup>th</sup> (Lipan). Al	erty, important occupants, historic events, etc.):  Territorial Governor) beginning in the 1860s. In 1903 Sarah st \$2,000. H.D. Ward was the builder. In 1905, John McGregor, a so living here in 1905 was Miss Nellie Brown, who was a buyer for he was listed as a roomer. On July 9, 1906, Mary McGregor Baird
listed Minnie E. Hartman,	· · · · · · · · · · · · · · · · · · ·	e on a warranty deed. The city directories between 1924 – 1963 the home's occupants. Mr. Hartman was a salesman with the William H. Snyder.
In 1974, Frances Roybal li	ived here and in 1999, the residen	t owner was Georgia Carrillo.
21. Attachments (Histori	ic photos, newspaper articles, oth	er information that is important to this property's history)?
	scribe attachments and sources: 5	DV5464 (was 5DV6082, 1999)
REVIEW BOX - TO BE	COMPLETED BY LANDMARK P	PRESERVATION STAFF – PLEASE DO NOT REMOVE THIS BOX:
Checked by:	Date	:
Summary of Information	n Opdated on Form:	

Source (If known):

**HISTORICAL:** 

13. Architect (If known):



**Photo: East elevation** 

### **IDENTIFICATION:**

1. District Name: La Alma Lincoln Park Historic Cultural District

2. Building/Structure Street Address: 1155-1157 Lipan

3. Date of Construction: 1963 Source (If different from assessor):

## **ARCHITECTURAL - PRIMARY:**

4. Architectural Style/Building type (Ex. Victorian/Residence): Minimal Traditional Duplex

5. Primary Exterior Wall Material(s): Brick6: Primary Exterior Roof Material(s): Asphalt

- 7. General Architectural Description (Briefly describe property as it exists today, including no. of stories, size, window types and materials, condition, and special design features, such as towers or bay windows): 1 story, 1638 sqft., low-pitch roof, overhanging eaves, with south elevation entries. Windows are small, rectangular, vinvyl sliders with black painted shutters set under the eaves.
- 8: Construction History (Dates of major additions, alterations, demolitions): No major additions Source (If known):
- 9: Landscape or Special Setting Features (Include historic and non-historic features, such as location facing onto parkway, fences, changes to front yard slope, etc.): Concrete walkway flush with sidewalk; yard surrounded by chainlink fence.
- 10: Associated existing buildings, features, or objects (Such as accessory structures, garages, etc.), including approximate dates of construction if known: None

## **RECORDING INFORMATION:**

**11. Date Form Completed**: March 2018 **12. Completed by**: Fairhill & Co.

**CONTRIBUTING STATUS (Check one only): ☒ CONTRIBUTING** 

HISTORICAL:  13. Architect (If known):  14. Builder/Contractor (If known):	Source (If known): Source (If known):		
<ul> <li>15. Original Owner: Denver Housing Authority</li> <li>16. Original/Historic Uses: Residence</li> <li>17: Current Use: Residence</li> </ul>	Source (If known):		
18. Historic Building/Structure Name (Typically first	owner/occupant):		
19. Owner name and address (If different from street HOUSING AUTHORITY OF Denver PO BOX 40305 DENVER, CO 80204-0305	LOT 34 & S 1/2 OF LOT 35 BLK 18 HUNTS ADD		
<b>20: Historical background (Describe briefly history of</b> The lot was initially owned by Alexander Cameron Hu	f property, important occupants, historic events, etc.): nt (4 <sup>th</sup> Territorial Governor) beginning in the 1860s.		
In 1916, Robert McAfee acquired the lots then in 1923, William Hind acquired them from Anna M. Tammany. In 1928, Hind's wife Jane S. Hind, acquired these lots. William Hind was also owner and builder of 1135-1139 Lipan, a few doors to the south. William F. Hind and Lillian J. Wildt shared ownership of these lots from 1936/1937 at least through 1950.			
The first listing found for this address is for Joe A. Roc	lriguez at 1157 in 1974.		
21. Attachments (Historic photos, newspaper articles, other information that is important to this property's history)? □No If yes, please list and describe attachments and sources:			
REVIEW BOX - TO BE COMPLETED BY LANDMA	ARK PRESERVATION STAFF – PLEASE DO NOT REMOVE THIS BOX:		
Checked by: Summary of Information Updated on Form:	Date:		





Photo: East elevation 2017 Photo: East elevation, view SW 1999

#### **IDENTIFICATION:**

1. District Name: La Alma Lincoln Park Historic Cultural District

2. Building/Structure Street Address: 1165 Lipan

3. Date of Construction: Pre-1873 Source: 1873 City Directory

#### **ARCHITECTURAL - PRIMARY:**

4. Architectural Style/Building type (Ex. Victorian/Residence): Dutch Colonial Revival

**5. Primary Exterior Wall Material(s):** Stuccoed Frame

**6: Primary Exterior Roof Material(s):** Asphalt

7. General Architectural Description: 1 ½ stories, 1889 sqft., rectangular flat topped hip roof dwelling with centered, intersecting front gable with overhanging eaves. Front gablel face has paired 1/1 double-hung vinyl sash windows with shared wood surround. Projecting, hipped roof front porch centered over entrance of non-historic door with full-height column supports and stick balustrade at the southern end of porch extension with wood porch deck and steps on concrete foundation. Flanking the centered entrance are paired 1/1-light double-hung vinyl sash windows trimmed in wood. Projecting stucco lintellevel soldier course. Enclosed projecting extension on north façade.

7a. Distinctive Features: Porch

**8: Construction History:** Asphalt siding added prior to 1999, now exterior walls are stuccoed. North porch enclosed. 1-story rear addition along west façade with shed roof. **Source:** 5DV6083, 1999

9: Landscape or Special Setting Features (Include historic and non-historic features, such as location facing onto parkway, fences, changes to front yard slope, etc.): Concrete walkway flush with sidewalk. Yard surrounded by chainlink fence.

10: Associated existing buildings, features, or objects (Such as accessory structures, garages, etc.), including approximate dates of construction if known: Newer detached garage & shed.

#### **RECORDING INFORMATION:**

**11. Date Form Completed**: March 2018 **12. Completed by**: Fairhill & Co.

**HISTORICAL**:

13. Architect (If known):

Source (If known):

Source (If known):

**15. Original Owner:** Edwin H. Kellogg **Source (If known):** 1873 City Directory **16. Original/Historic Uses:** Residence 1878 Willitts Farm Map

17: Current Use: Residence

18. Historic Building/Structure Name (Typically first owner/occupant): Kellogg / Ahlstead

19. Owner name and address (If different from street address):

SPRAGUE, CHRISTINE L L 36 & 37 & N 1/2 OF LT 35 & S 5 FT OF LT 38 BLK 18 HUNTS ADD

## 20: Historical background (Describe briefly history of property, important occupants, historic events, etc.):

The lot was initially owned by Alexander Cameron Hunt (4<sup>th</sup> Territorial Governor) beginning in the 1860s. On October 2, 1876, Mary Kellogg (relation to Edwin H. Kellogg) was conveyed lots 35 and 36 of Block 18, Hunt's Addition that is now addressed 1165 Lipan. No futher record of Mary Kellogg was located. Edwin H. Kellogg may have arrived in Denver in 1859, perhaps with his sister and brother-in-law, Ellen Kellogg Hunt & AC Hunt, however, he is not included in the 59er's list and no definitive record could be located of when he arrived in Denver. He is first listed in city directories in 1866. In 1868, Kellogg was a witness to the Ute Treaty signed by AC Hunt as Colorado's 4<sup>th</sup> Territorial Governor. This was a very important treaty for the Ute nation as it was the first to give land and water rights to an indigineous tribe.

E.H. Kellogg's profession was as a cartographer, civil engineer and surveyor. In 1869, he was commissioned to survey the San Luis Valley for the U.S. government (RMN....) Kellogg is credited with mapping Denver, Arapahoe County in 1872 with J.B. Bonsall. The 1873 City Directory lists Kellogg's residence as "Cheyenne avenue (later So. Ninth, now Mariposa), between Olive (now W. 13<sup>th</sup> Avenue and Deer (now W. 11<sup>th</sup> Avenue) West Denver. Between 1875 & 1880, his residence is usually listed as "Pine, corner of 10th" (today this is W. 12<sup>th</sup> Avenue, corner of Lipan), the approximate location of today's 1165 Lipan. In 1877, Kellogg was elected Arapahoe County Surveyor (Smiley:540). At this time his residence is listed as "Hunt's Addition, southwest limits" along with Mrs. A.E. Kellogg (his and Ellen Hunt's mother). An 1878 Willetts Farm map, depicts only two residences south of Colfax -- AC Hunt's homestead, now Lincoln Park, and Kellogg's, at the approximate location of 1165 Lipan. In 1882, Kellogg was serving as Denver's City Engineer, when both the City Hall and the Arapahoe County Courthouse were under construction. According to the 1887 City Directory, Kellogg is continued living at what is addressed as "1165 So. Tenth" (Lipan). Denver Assessor records provide an 1886 date for the construction of this home. The 1887 Robinson map depicts a dwelling at this address. In the 1892 Ballenger City Directory E.H. Kellogg, still a civil engineer, is now living at 1261 Venice (now Emerson Street). See more on page 3.

21. Attachments (Historic photos, newspaper articles, other information that is important to this property's history)? ☐ Yes

If yes, please list and describe attachments and sources: 5DV6083, 1999

REVIEW BOX - TO BE COMPLETED BY LANDIN	IARK PRESERVATION STAFF – PLEASE DO NOT REMOVE THIS BOX:
Checked by: Summary of Information Updated on Form:	Date:

## 20: Historical background (continued)

The 1893 City Directory lists this as the home of Edwin S. Hall, no occupation given, as well as George Kesson, a painter. In 1909, lots 36 through 40, and the north half of lot 35 were conveyed to Anton Geeck. Nellie Richards acquired lots 36, 37 & the north half of lot 35 on December 8, 1919 that were conveyed to August A. Ahlstead on December 8, 1922, plus the south 5' of lot 38 conveyed by Anton Geeck.

The 1924-1948 directories list August A. and Mary Ahlstead as the home's resident owners. Mr. Ahlstead was a laborer. In 1963, Catalina Cisneros lived here and the property was not listed in 1974. In 1999, the property was owned by Leonora J. Jacobs who lived elsewhere.





Photo: West elevation Photo: North elevation, view SW

## **IDENTIFICATION:**

1. District Name: La Alma Lincoln Park Historic Cultural District

2. Building/Structure Street Address: 1175 Lipan

3. Date of Construction: 1928 Source (If different from assessor):

## **ARCHITECTURAL - PRIMARY:**

4. Architectural Style/Building type (Ex. Victorian/Residence): Bungalow

5. Primary Exterior Wall Material(s): Brick6: Primary Exterior Roof Material(s): Asphalt

- **7. General Architectural Description:** 1 story, 1170 sqft., side gable with front stucco-faced attic gable, prominent brick front porch with shallow shed roof, brick piers & solid balustrade, concrete porch floor & steps, overhanging eaves. Light brick walls with contrasting brick foundation, balustrade caps & window sills. Original wood windows with metal screens/storms; newer entry door.
- 7a. Distinctive Features: Decorative brickwork
- **8: Construction History (Dates of major additions, alterations, demolitions):** No major additions, fiberglass & wrought iron awnings over windows & west facade. **Source:** 5DV6084, 1999
- 9: Landscape or Special Setting Features (Include historic and non-historic features, such as location facing onto parkway, fences, changes to front yard slope, etc.): Concrete walkway flush with sidewalk; chainlink fence along east & south property lines; original 3' wrought iron fence along north property line.
- 10: Associated existing buildings, features, or objects (Such as accessory structures, garages, etc.), including approximate dates of construction if known: None

## **RECORDING INFORMATION:**

**11. Date Form Completed**: March 2018 **12. Completed by**: Fairhill & Co.

HISTORICAL:  13. Architect (If known):  14. Builder/Contractor (If known):	Source (If known): Source (If known):	
15. Original Owner: Colomino 16. Original/Historic Uses: Residence 17: Current Use: Residence	Source (If known):	
18. Historic Building/Structure Name (Typically first owner/o	occupant): Colomino/Benavidez	
19. Owner name and address (If different from street address	ss):	
C & R LIMITED LIABILITY PO BOX 40417 DENVER, CO 80204	L 39 & 40 & N 20 FT OF L 38 BLK 18 HUNTS ADD	
20: Historical background (Describe briefly history of property, important occupants, historic events, etc.): The lot was initially owned by Alexander Cameron Hunt (4 <sup>th</sup> Territorial Governor) beginning in the 1860s. In 1909, lots 36 through 40, and the north half of lot 35 were conveyed to Anton Geeck. On April 13, 1923, M.J. VanHousen acquired these lots amd conveyed them to F.D. Harris six months later on December 1, 1923, who in turn, conveyed them to David L. Alstatt two weeks later on December 15.		
In 1926, Joe & Carmine Calomino acquired these lots and by 1928, this was the home of Joseph and Jennie Colomino. In 1931, the home was shared with Carl and Marion E. Colomino who were conveyed the property in August 1940. Mr. Carl Calomino worked as a representative for Fontinus Shoe Company. In August 1943, the property was acquired by Andrew J. & Esther C. Bathaur, who lived here until October 1945 when the property was acquired by Harold W. & Pearl Plue. The Plue's sold the property in 1947 to Pete & Adele Garcia, who resided here at least through 1963.		
In 1973-1974, this was the home of Waldo and Betty Benavidez when Betty was elected as Colorado's first Latina in the Legislature, as a State Representative (1971-1974). It has been said that "nothing is ever done by just one person, except Betty," who was born and raised on the West Side. Betty's first husband was a decendent of one of the first two Spanish surnamed representatives (Barela) to serve in Colorado's First Territorial Legislature in 1861. See page 3 for more history.		
21. Attachments (Historic photos, newspaper articles, other information that is important to this property's history)? ☐ Yes If yes, please list and describe attachments and sources: 5DV6084, 1999		
REVIEW BOX - TO BE COMPLETED BY LANDMARK PR  Checked by: Date: Summary of Information Updated on Form:	ESERVATION STAFF – PLEASE DO NOT REMOVE THIS BOX:	

## 20: Historical background (continued)

Waldo Benavidez, Betty's second husband, was called the "conscience" of the West Side. Waldo spearheaded the organization of the *West Side Coalition*, which at one time, served as an umbrella for 136 organizations serving the population living on the West Side. The West Side Coalition, with the help of other organizations like the American GI Forum, the West Side Improvement Association and members of the West Side Action Council (a program of the War on Poverty), the neighbors worked to keep the Byers Branch Library open, keep pornographic theaters off Santa Fe, preventd the Greyhound Bus terminal from moving to West Colfax, resisted a City effort to convert 11<sup>th</sup> and 12<sup>th</sup> Avenues to one-way street couplet, spearheaded downzoning effort that (altho it failed, thwarted the redevelopment of this predominantly 19<sup>th</sup> Century single-family residences. Under Waldo's leadership, student housing for the new Auraria Higher Education Center was prevented from drifting south of West Colfax Avenue, Lincoln Park was cleaned up, West Side residents and other Chicanos began to be elected to the Colorado Legislature, and a parking permit system for West Denver residents living south of West Colfax Avenue was instituted that has remained in effect 45 years later.





East façade, view to west, 2017

East and south façade, view to northwest, 1999

## **IDENTIFICATION:**

1. District Name: La Alma Lincoln Park Historic Cultural District

2. Building/Structure Street Address: 1203-1207 Lipan

**3. Date of Construction**: 1881 **Source**: 1881 City Directory

### ARCHITECTURAL:

4. Architectural Style/Building type (Ex. Victorian/Residence): Italianate

5. Primary Exterior Wall Material(s): Brick, Stone, Wood

6. Primary Exterior Roof Material(s): Asphalt

- **7. General Architectural Description:** 2-story brick , 2604 sq ft, hipped roof with overhanging bracketed eaves, coarse, rock foundation; projecting full-width, flat-roofed porch with original chamfered square columns and trim. Two tall, narrow 1/1-light, double-hung vinyl sash windows with hooded surrounds & stone sills are flanked by two entrances with newer doors. Second story windows flank a single glazed & wood paneled door with transom & new metal horizontal balcony railing. South façade has 2-story bay with beveled walls.
- 7a. Distinctive Features: Porch, decorative window hoods, cornice and decorative brackets, side porch
- **8. Construction History:** Converted to duplex by 1928; original address of 1207 Lipan; painted & stuccoed masonry **Source:** 5DV6085, 1999
- **9. Landscape or Special Setting Features:** Walkway flush with sidewalk; yard surrounded by chain-link fence. Entrances have metal security screen doors.
- **10. Associated existing buildings, features, or objects:** Duplex constructed in 1911 on west 42 feet of lot 21 and 22 addressed as 1115-1119 West 12<sup>th</sup> Avenue (same owner as this residence).

**RECORDING INFORMATION:** 

**11. Date Form Completed:** March 2018 **12. Completed by:** Fairhill & Co.

CONTRIBUTING STATUS (Check one only): 
☑ CONTRIBUTING ☐ NON-CONTRIBUTING

**HISTORICAL**:

13. Architect (If known): Source (If known):
14. Builder/Contractor (If known): Source (If known):

**15. Original Owner:** Nathaniel W. Sample **Source:** 1881 Corbett & Ballenger City Directory

16. Original/Historic Uses: Residence

**17. Current Use:** Residence, now a duplex

18. Historic Building/Structure Name (Typically first owner/occupant): Sample/Pollock

19. Owner name and address (If different from street address):

MOON, MATTHEW S

L 21 & 22 EXC W 43.2FT BLK 15

1230 S CLAYTON ST HUNTS ADD

DENVER, CO 80210-2015

### 20. Historical background (Describe briefly history of property, important occupants, historic events, etc.):

The lot was initially owned by Alexander Cameron Hunt (4<sup>th</sup> Territorial Governor) beginning in the 1860s. On February 19, 1877, he conveyed lots 21 and 22 to John Maxey. In 1881, Nathaniel W. Sample purchased these lots and built his home. Denver Assessor records indicate a construction date of 1888 although a masonry dwelling is depicted on the 1887 Robinson map and the 1881 City Directory indicates that Mr. Sample had moved to this property.

Mr. Sample was General Superintendent of the Denver & Rio Grande railroad. He was described as "a skillful mechanic and gallant soldier." He was born in Lancaster County, Pa., in 1843. At the age of 16 he went to work for the Baldwin Locomotive works of Pennsylvania, where he gained the skills of a master railroad mechanic. He served as a Union soldier during the Civil War. In 1871, he accepted the position of foreman of the Denver & Rio Grande (DxRG) machine shops, bringing with him the first three engines used by that railroad. He was employed in the original machine shops of the D&RG, and in 1876, he became Master Mechanic of D&RG's railroad shops erected at Burnham. In 1880, he became superintendent of machinery.

In 1881, Sample moved to a new home at "10<sup>th</sup>, nw cor Pine" and was elected to City Council in 1882, serving a two-year term. Sample also served as the first President of the Burnham Library Association. In 1885, Sample was elected to the School Board for District #2 along with his co-worker and former neighbor, James R. Groves. Sample was also associated with the Burnham Church. In 1888 he was appointed superintendent of the D&RGW and in 1890 superintendent of machinery of the DRGS. In 1892 he was appointed general superintendent of the entire D&RG system, embracing more than 1,600 miles of standard and narrow gauge. The 1893 city directory lists Sample still living at 1207 S. Tenth with Miss Florence E. Austin, who worked as a teacher at Central School, which was one block south of this residence.

-see below-

21. Attachments (Historic photos, newspaper articles, other information that is important to this property's history)?

Yes

If yes, please list and describe attachments and sources: 5DV8072, 1999

REVIEW BOX - TO BE COMPLETED BY LANDMARK PRESERVATION STAFF – PLEASE DO NOT REMOVE THIS BOX:		
Checked by: Summary of Information Updated on Form:	Date:	

#### **20. Historical background** (continued)

Also from the 1881 through 1883, the city directories listed Charles E. Smith as a resident here. He was a clerk for the DxRG who boarded at 292 s 10<sup>th</sup> (1227 Lipan – demolished) in 1884.

On November 26, 1897, Christiana Pollock acquired this property. The Pollock family lived in Sample's house until the early 1920s. The 1900 City Directory lists the Pollock family as the residents: Alexander, occupation of hay and feed at 743 West Colfax; Miss Eliza Pollock, cashier for Ordway, Snow & Addition; and Miss Emma E. Pollock, teacher at Sheridan School.

In 1911, they constructed a duplex on the western 43 feet of lots 21 and 22 (1115-1119 W. 12<sup>th</sup> Avenue). In March 1917, the parcel was conveyed to Alexander Pollock. Between 1915 and 1920, Sample's house was converted to two units with Alexander and Miss Emma Pollock residing at 1203 Lipan while Mrs. Lena Haley resided at 1207 Lipan in 1920.

W.S. (William Sherman) Moore acquired this property on January 8, 1921 and lived at 1207 with his wife, Elizabeth L. Moore through 1940. Mr. Moore was associated with an express business.

May and Ben Judelovitz acquired the property in September 1941, with Ben's half interest sold to Hyman & Lucille Suson in August 1944. From 1945 to 1948, Fred J. and Mary E. Ward were the resident owners living in 1207 and rented unit 1203 to Mrs. Beatrice E. Daniels. In 1963, Alfred Lovato was residing at 1207 Lipan. In 1974, Simonita Madril lived at 1203 and Jesse Juarez lived at 1207 Lipan.

The master property record indicates that both structures on lots 21 and 22 were owned as one parcel until 1980, when Reynolds D. Stanley and Raymond G. March, from Boulder, owned Sample's house. The Carney family acquired Sample's house in 1983. In 1999, the resident owner of 1203-1207 N. Lipan was Peter Mark Marcinkowski.



**Photo: West elevation** 

## **IDENTIFICATION:**

1. District Name: La Alma Lincoln Park Historic Cultural District

2. Building/Structure Street Address: 1208 Lipan

3. Date of Construction 1881 Source: 1881 City Directory

#### **ARCHITECTURAL - PRIMARY:**

- 4. Architectural Style/Building type (Ex. Victorian/Residence): Front Gable
- 5. Primary Exterior Wall Material(s): Pebble dashed stucco cladding with concrete foundation
- 6: Primary Exterior Roof Material(s): Asphalt
- **7. General Architectural Description:** 1 story, 774 sqft., stuccoed front gable with wood triangular vent at peak; overhanging eaves; tall narrow 1/1, double-hung vinyl windows with original architrave lintels flank the centered newer front wood door with transom above; projecting, Craftsman-inspired full-width gable roofed porch with exposed rafters, stucco & half-timbering in gable end, & tapered stuccoed pier supports and solid balustrade.
- 7a. Distinctive Features: Door transom, Craftsman porch, stucco,
- **8: Construction History (Dates of major additions, alterations, demolitions):** Façade and porch stuccoed with pebble-dash. Non-historic porch alteration with Craftsman-inspired gable detailing. Metal screen/storm door.

**Source:** 5DV6086, 1999

- 9: Landscape or Special Setting Features: Concrete walkway flush with sidewalk. Grass yard surrounded with chainlink fencing.
- 10: Associated existing buildings, features, or objects (Such as accessory structures, garages, etc.), including approximate dates of construction if known:

### **RECORDING INFORMATION:**

**11. Date Form Completed**: March 2018 **12. Completed by**: Fairhill & Co.

HISTORICAL:	6 (11)		
13. Architect (If known): 14. Builder/Contractor (If known):	Source (If known): Source (If known):		
<ul><li>15. Original Owner:</li><li>16. Original/Historic Uses: Residence</li><li>17: Current Use: Residence</li></ul>	Source:		
18. Historic Building/Structure Name (Typically	first owner/occupant): Angerman/Evenson		
19. Owner name and address (If different from	street address):		
ABELA, MARIO	L 18 & N 1/2 OF THE W 110 FT		
ABELA, TRACEY	OF L 19 BLK 14 HUNTS ADD		
20: Historical background (Describe briefly history of property, important occupants, historic events, etc.): The lot was initially owned by Alexander Cameron Hunt (4 <sup>th</sup> Territorial Governor) beginning in the 1860s. Although the Denver			
Assessor record indicates a construction date of 1890, the first listing found for 299 s 10 <sup>th</sup> (now 1208 Lipan) was 1881 when Marion G. Wilson had moved to this residence. He was the proprietor of a feedstore <i>M.G. Wilson</i> that also sold coal, wood and hay operating on Larimer Street. He shared the residence with Smith Wilson, a driver for the store. In 1882, no listing was found for M.G. Wilson but Smith Wilson had moved to Glenarm Street			
Residing at 299 s 10 <sup>th</sup> in 1882 were Charles W. Stone, Fred A. Taylor, a helper with Denver & Rio Grande Railroad and M.B. Taylor, a laborer. In 1883, James Pollock, a gardener was the resident while no listing was found for any resident in 1884. In 1885, Daniel P. Ford, a stonecutter, resided here. The 1886 and 1887 City Directories indicate Mathias Roos was the resident. By 1893, the directory listed Mrs. Frances A. Oakes and Willard A. Oakes, a druggist, at this address.			
Grantee records indicate that Charles Fred Angerman acquired the property on July 26, 1897 with a second transaction noted on March 15, 1913. The 1899 city directory lists Charles F. Angerman as a harnessmaker with a shop at 1136 Larimer. The Angerman family resided here through 1945 with Agnes M. Angerman listed then as a widow. During this time, Mr. Angerman changed careers to eventually work as an electrician with Edwards Electric Company.			
In 1948, the resident owners were Verda I. and Warner M. Evenson. Mrs. Evenson was the owner/resident through 1999.			
21. Attachments (Historic photos, newspaper articles, other information that is important to this property's history)?  ☐ Yes If yes, please list and describe attachments and sources: 5DV6086, 1999			
REVIEW BOX - TO BE COMPLETED BY LANDMARK PRESERVATION STAFF – PLEASE DO NOT REMOVE THIS BOX:			
Checked by: Summary of Information Updated on Form:	Date:		



Photo: East elevation, 2017

#### **IDENTIFICATION:**

1. District Name: La Alma Lincoln Park Historic Cultural District

2. Building/Structure Street Address: 1209-1215 Lipan

3. Date of Construction 1889 Source (If different from assessor):

#### **ARCHITECTURAL - PRIMARY:**

4. Architectural Style/Building type (Ex. Victorian/Residence): Queen Anne Duplex with Romanesque details

5. Primary Exterior Wall Material(s): Brick, Stone6: Primary Exterior Roof Material(s): Asphalt

- **7. General Architectural Description:** 2 story, 3963 sqft, 12 bedroom/4 bath duplex has original wood windows that are 1/1 double-hung that on the 1<sup>st</sup> story are large Richardsonian Romanesque arched style & 2<sup>nd</sup> story has rectangular windows with arched transoms, all with brick courses at sill level. Two story central projecting bay on front (east) facade with angled side walls & stone courses under eaves; stone water table & raised mostly ryolite foundation. Entrance doors sited in the angled side walls are paneled wood & glazed with rectangular transoms & thick stone lintels. 1<sup>st</sup> story tall, narrow windows sit on central bay, ornamented with spandrels panels & paneled crowns with decorative keystone and brickwork while 2<sup>nd</sup> story windows are small & square, also ornamented with spandrels panels.
- **7a. Distinctive Features:** ornamental spandrel panels, arched openings, stone lines, over hanging eaves, door and window transoms, decorative brick work
- **8: Construction History:** Painted masonry, unknown; non-historic small wood deck & steps at entrances. Two rear 1-story brick additions with original windows with segmental arches and stone sills. **Source:** 5DV6087, 1999
- 9: Landscape or Special Setting Features (Include historic and non-historic features, such as location facing onto parkway, fences, changes to front yard slope, etc.): Walkway flush with sidewalk, chainlink fence surrounds grass yard
- 10: Associated existing buildings, features, or objects (Such as accessory structures, garages, etc.), including approximate dates of construction if known: None

## **RECORDING INFORMATION:**

**11. Date Form Completed**: March 2018 **12. Completed by**: Fairhill & Co.

HISTORICAL:		
13. Architect (If known): 14. Builder/Contractor (If known	A).	Source (If known): Source (If known):
16. Original/Historic Uses: Resid	n W. Hall lence, duplex ence, duplex	Source (If known): 1890 City Directory
18. Historic Building/Structure N	ame (Typically first owner/o	occupant): Hall
19. Owner name and address (If COTTLE, MICHAEL J.	different from street addres	ss):
12101 E 2ND AVE 203	Н	UNTS ADD B15 L23 & 24
AURORA, CO 80011		
20: Historical background (Describe briefly history of property, important occupants, historic events, etc.):  The lot was initially owned by Alexander Cameron Hunt (4 <sup>th</sup> Territorial Governor) beginning in the 1860s. In 1890, William W. Hall, an engineer for the Union Pacific Railway was the first resident listed living at 1209 Lipan. Between 1884 and 1889, he resided at 3 different residences on Lipan Street (254 S. 10 <sup>th</sup> (1323 Lipan) in 1884; 292 S. 10 <sup>th</sup> (1227 Lipan- now demolished) in 1885; in 1886, he lived with Mrs. Mary S. Hall along with 6 other residents; and between 1887 and 1889, he resided at 1103 S. 10 <sup>th</sup> (Lipan). In 1893, in unit one (1209?) was Willis J.Cooper, of the W.J. Cooper & Company, druggist and Lucian A. Cooper, an apprentice with Denver & Rio Grande Railroad. Living in 2 <sup>nd</sup> unit were William Thompson, a carpenter and James S. Thompson, a student.		
C.& Mabel Beck; Mr. Beck was a Schaefer; he was affiliated with S	warehouseman with Morey I schaefer Dye Works. In 1928	action regarding these lots. In 1924, this was the home of Arthur Mercantile Co. Also living here were Margaret B. & Christian J. B and 1929, they were the only residents listed here, in 1209 Lipan. The Schaefer's were also listed as the owners/residents next door at
In 1936, George Heinrich and S.A. Snyder were grantees on two transactions regarding these lots and conveyed to Mary I. Snyder by court decree in 1939. In 1940 & 1948, Eugene Mikesell, a driver with North Denver Transport and Mary Mikesell occupied 1209. In 1945, Mrs. Lena Hubschman rented unit 1209; Jess L. & Etta M. Starks rented unit 1213; and in unit 1215, the renters were Hannah & Isaac Runyan who remained through 1948. Also in 1948, Ernest B.E. & Inez M. Snyder lived in 1211.		
	•	gel; and in 1213 was Tito Anaya. In 1974, only 1209 was occupied towner who lived in 1209 and remains the current owner.
21. Attachments (Historic photos, newspaper articles, other information that is important to this property's history)? ☐ Yes If yes, please list and describe attachments and sources: 5DV6087, 1999		

Checked by:

**Summary of Information Updated on Form:** 

Date:

REVIEW BOX - TO BE COMPLETED BY LANDMARK PRESERVATION STAFF - PLEASE DO NOT REMOVE THIS BOX:



Photo: West elevation, 2017

## **IDENTIFICATION:**

1. District Name: La Alma Lincoln Park Historic Cultural District

2. Building/Structure Street Address: 1212 Lipan

**3. Date of Construction** 1885 **Source:** 1885 City Directory

## **ARCHITECTURAL - PRIMARY:**

4. Architectural Style/Building type (Ex. Victorian/Residence): Italianate Cottage

**5. Primary Exterior Wall Material(s):** Wood & vinyl lap siding

6: Primary Exterior Roof Material(s): Asphalt

- **7. General Architectural Description:** 1 story, 785 sqft, largely intact front gable clad with narrow wood lap siding while 1<sup>st</sup> story has vinyl siding & overhanging eaves; tall narrow 1/1, double-hung vinyl windows with architrave trim sit north of the off set new front door topped by original transom with the address lettered in glazing & a decorative screen door sheltered by a full-width front porch with shed roof & original wood turned spindle supports, decorative cut out brackets & new wood railing. On south façade are two tall narrow 1/1, double-hung vinyl windows with architrave trim.
- 7a. Distinctive Features: Porch, door transom
- **8: Construction History (Dates of major additions, alterations, demolitions):** Windows & door replaced. Porch balustrade & flooring non original as is front door & screen. **Source (If known):** 5DV 6088, 1999
- 9: Landscape or Special Setting Features: Concrete walkway flush with sidewalk, grass yard surrounded by chainlink fencing
- 10: Associated existing buildings, features, or objects: None

## **RECORDING INFORMATION:**

**11. Date Form Completed**: March 2018 **12. Completed by**: Fairhill & Co.

HISTORICAL:  13. Architect (If known):  14. Builder/Contractor (If known):	Source (If known): Source (If known):		
<ul><li>15. Original Owner: Michael G. Ruppert</li><li>16. Original/Historic Uses: Residence</li><li>17: Current Use: Residence</li></ul>	Source: 1885 City Directory		
18. Historic Building/Structure Name (Typically first owner	er/occupant): Ruppert/Wachter/Mayoral		
19. Owner name and address (If different from street add	dress):		
FRANSIOLI, FRANK F & MCGINNITY, EILEEN S	LOT 17 BLK 14 HUNTS ADD		
20: Historical background (Describe briefly history of property, important occupants, historic events, etc.): The lot was initially owned by Alexander Cameron Hunt (4 <sup>th</sup> Territorial Governor) beginning in the 1860s. On February 4, 1884, Anita A. Webb conveyed this lot to Henry Cole who owned numerous other lots in Hunt's Addition. On April 12 <sup>th</sup> that year, he conveyed the lot to M.G. Ruppert, a lawyer. In 1885, Michael G. Ruppert moved from 502 Lawrence to "297 S. 10 <sup>th</sup> ", which became 1212 Lipan although the Denver Assessor record indicates a construction date of 1890. Michael Ruppert lived here at least through 1888. By 1889, Mr. Ruppert had become a deputy sheriff and had moved to 853 11 <sup>th</sup> .			
The 1892 the City Directory lists Joseph Wachter, an expressman, residing here while the following year the 1893 directory shows that Mrs. Annie Ruppert lived here as well as Joseph Wachter. On July 14, 1910, Joseph J. Wachter was the grantee on a transaction on this property and the 1924 city directory listed Joseph J. and Margaret G. Wachter the house's occupants (son?). In 1931, Margaret Wachter, now a widow, was the resident owner who remained here at least through 1948.			
In 1963, E.M. Mayoral was the resident and in 1999, the resident owner was Rosella C. Mayoral.			
21. Attachments (Historic photos, newspaper articles, other information that is important to this property's history)? ☐ Yes If yes, please list and describe attachments and sources: 5DV 6088, 1999			
REVIEW BOX - TO BE COMPLETED BY LANDMARK	PRESERVATION STAFF – PLEASE DO NOT REMOVE THIS BOX:		
Checked by: Date Summary of Information Updated on Form:	e:		



**Photo: West elevation** 

## **IDENTIFICATION:**

1. District Name: La Alma Lincoln Park Historic Cultural District

2. Building/Structure Street Address: 1216 Lipan

3. Date of Construction 2000 Source (If different from assessor):

#### **ARCHITECTURAL - PRIMARY:**

4. Architectural Style/Building type (Ex. Victorian/Residence): New construction

5. Primary Exterior Wall Material(s): Vinyl siding6: Primary Exterior Roof Material(s): Asphalt

- 7. General Architectural Description (Briefly describe property as it exists today, including no. of stories, size, window types and materials, condition, and special design features, such as towers or bay windows): 1 story, 1780 sqft, front gable, square 1/1 vinyl windows, vinyl lap siding, panel metal front door with half glazing; projecting covered 2<sup>nd</sup> story deck with half glazing metal panel door, cedar railing & pickets above front porch supported by 3 square wood piers with cedar decking, steps, railing & square spindles.
- 8: Construction History (Dates of major additions, alterations, demolitions): No major additions Source (If known):
- 9: Landscape or Special Setting Features (Include historic and non-historic features, such as location facing onto parkway, fences, changes to front yard slope, etc.): Concrete walkway flush with sidewalk. Grass yard surrounded by 3' cedar fencing of flat picketsr
- 10: Associated existing buildings, features, or objects (Such as accessory structures, garages, etc.), including approximate dates of construction if known: Detached garage

## **RECORDING INFORMATION:**

**11. Date Form Completed**: March 2018 **12. Completed by**: Fairhill & Co.

CONTRIBUTING STATUS (Check one only): 

NON-CONTRIBUTING

HISTORICAL:	Course (16 lus ours).	
13. Architect (If known): 14. Builder/Contractor (If known):	Source (If known): Source (If known):	
15. Original Owner: 16. Original/Historic Uses:	Source (If known):	
17: Current Use:		
18. Historic Building/Structure Name (Typically first owner,	/occupant):	
19. Owner name and address (If different from street addre	ess):	
LOGAN, MARC M	L 16 BLK 14 HUNTS ADD	
20: Historical background (Describe briefly history of prope		
·	Territorial Governor) beginning in the 1860s. Original structure	
demolished.		
21. Attachments (Historic photos, newspaper articles, other	er information that is important to this property's history)?	
☐ Yes ☐ No		
If yes, please list and describe attachments and sources:		
REVIEW BOX - TO BE COMPLETED BY LANDMARK PRESERVATION STAFF – PLEASE DO NOT REMOVE THIS BOX:		
Checked by: Date: Summary of Information Updated on Form:		
Summary of information opuated on Form.		



**Photo: East elevation** 

## **IDENTIFICATION:**

1. District Name: La Alma Lincoln Park Historic Cultural District

2. Building/Structure Street Address: 1219 Lipan

3. Date of Construction 1889 Source (If different from assessor): Building Permit

#### **ARCHITECTURAL - PRIMARY:**

4. Architectural Style/Building type (Ex. Victorian/Residence): Italianate Cottage

5. Primary Exterior Wall Material(s): Brick6: Primary Exterior Roof Material(s): Asphalt

- **7. General Architectural Description:** 1 story, largely intact, 1405 sqft., brick front gable with overhanging eaves, tall narrow 1/1, double-hung vinyl windows projecting full-width front porch with hipped roof supported by square, fluted, chamfered columns with capitals and bases. Cut and sawn spandrels with arched undersides, star cut-outs, pilaster-like brackets, dental trim frieze; transom over off-centered front door of half glazing and wood panels & metail storm door. Brick on east façade embellished with water table course and dog tooth pattern at frieze. Small, 1/1 square, double hung vinyl window in front gable face with architrave trim.
- 7a. Distinctive Features: Door transom, dog tooth string course,
- **8: Construction History (Dates of major additions, alterations, demolitions):** Masonry painted, new windows & front door **Source:** 5DV6089, 1999
- **9: Landscape or Special Setting Features:** Concrete walkway flush with sidewalk 3' flat picket wood fence surrounding grass yard.
- 10: Associated existing buildings, features, or objects (Such as accessory structures, garages, etc.), including approximate dates of construction if known: Detached brick garage

## **RECORDING INFORMATION:**

**11. Date Form Completed**: March 2018 **12. Completed by**: Fairhill & Co.

HISTORICAL:  13. Architect (If known):  14. Builder/Contractor (If known):	Source (If known): Source (If known):	
<ul><li>15. Original Owner: W. H. Doll</li><li>16. Original/Historic Uses: Residence</li><li>17: Current Use: Residence</li></ul>	Source: Building Permit	
18. Historic Building/Structure Name (Typically first owner,	<b>/occupant):</b> Doll /Schaefer	
19. Owner name and address (If different from street address	ess):	
HILL, TRAVIS J.	HUNTS ADD B15 L25	
20: Historical background (Describe briefly history of property, important occupants, historic events, etc.):  The lot was initially owned by Alexander Cameron Hunt (4 <sup>th</sup> Territorial Governor) beginning in the 1860s. A building permit was taken out by W.H. Doll in 1889 for a one-story brick dwelling costing \$1700 although the Denver Assessor record indicates a construction date of 1890. The 1891 City Directory lists Oliver J. Carlson, a carpenter with the Denver & Rio Grande railroad residing here with James W. Reynolds, a telephone operator for the Union Pacific Railway. Carlson was joined by James G. Shields, an engineer as a resident in 1893.		
On January 25, 1912, W.T. Ravenscroft was the grantee on a transaction on this lot. In 1923, Christ Jacob Schaefer was granted a deed to this property. Between 1924 and 1948, city directories list Christian J. and Marie Schaefer as resident owners. Mr. Schaefer was affliated with Schaefer Dye Works. The Schaefer's are also listed as living next door.during these years, at 1209 Lipan.		
In 1974, Marie Olgin lived here. In 1999, the resident owner was Pedro Salas-Serrano.		
21. Attachments (Historic photos, newspaper articles, other information that is important to this property's history)? ☐ Yes If yes, please list and describe attachments and sources: 5DV6089, 1999		
REVIEW BOX - TO BE COMPLETED BY LANDMARK PRESERVATION STAFF – PLEASE DO NOT REMOVE THIS BOX:		
Checked by: Date: Summary of Information Updated on Form:		



**Photo: West elevation** 

#### **IDENTIFICATION:**

1. District Name: La Alma Lincoln Park Historic Cultural District
2. Building/Structure Street Address: 1220 Lipan

3. Date of Construction 1880 Source: 1880 Census

## **ARCHITECTURAL - PRIMARY:**

4. Architectural Style/Building type (Ex. Victorian/Residence): Italianate Cottage

**5. Primary Exterior Wall Material(s):** Wood frame Stucco

6: Primary Exterior Roof Material(s): Asphalt

- **7. General Architectural Description:** 1 story, 749 sqft., front gable with overhanging eaves, one tall narrow 1/1, double-hung vinyl window to north of centered metal clad front door. South of door is modern tripartite window. Projecting full-width front porch with hip roof with original slender, square, chamfered columns, decorative brackets & spandrels with star-shaped cut outs; new wood railing, transom over with decorative screen door.
- 7a. Distinctive Features: Porch
- **8: Construction History (Dates of major additions, alterations, demolitions):** Frame cladding stuccoed, new windows, one remodeled window opening and new front door. **Source:** 5DV6090, 1999
- 9: Landscape or Special Setting Features (Include historic and non-historic features, such as location facing onto parkway, fences, changes to front yard slope, etc.): Concrete walkway flush with sidewalk with chainlink fence surrounding grass yard.
- 10: Associated existing buildings, features, or objects (Such as accessory structures, garages, etc.), including approximate dates of construction if known:

#### **RECORDING INFORMATION:**

**11. Date Form Completed**: March 2018 **12. Completed by**: Fairhill & Co.

HISTORICAL: 13. Architect (If known):	Source (If known):	
14. Builder/Contractor (If known):	Source (If known):	
<ul><li>15. Original Owner:</li><li>16. Original/Historic Uses: Residence</li><li>17: Current Use: Residence</li></ul>	Source:	
18. Historic Building/Structure Name (Typically first owner/o	occupant): Moore	
19. Owner name and address (If different from street address	ss):	
HERR, ERIC & L LAMBOY, JENNIFER	15 BLK 14 HUNTS ADD	
<b>20: Historical background (Describe briefly history of proper</b> The lot was initially owned by Alexander Cameron Hunt (4 <sup>th</sup> T	erritorial Governor) beginning in the 1860s. The 1880 Census	
because Benjamin F. Moore was listed in the 1881 city director	n error and should have been 293 s 10 <sup>th</sup> , which became 1220 Lipan, bry as living at 293 s 10 <sup>th</sup> , with an occupation of mining. Listed in aghter), Mary E. Moore and John Moore. In 1882, Benjamin Moore J. Holtzman.	
After B.F. Moore moved, the following men were listed in the city directories as residing at 293 s 10 <sup>th</sup> (1220 Lipan): 1882: Charles M. Day, draughtsman, Denver & Rio Grande Railway; 1883:Joseph W. Coughenour; 1884-1885: George W. Ridgway, engineer, DxRG; and 1886: Andrew J. Johnson. The 1887 City Directory lists Samuel G. Champlin, laborer living here, who by 1893 was a conductor for the Union Pacific railway.		
On September 13, 1906, Auguste Zacheis acquired lots 14 and 15 in Block 14. In 1924, it was the home of John R. McCluskey, a foreman with Western Steel Products Company and Mayme McCluskey. In 1931, it was the home of Floyd B. and Ruth L. Reese. Elsa O. Seerie and Marie Rea acquired these lots in 1934, which were conveyed to L.A. Messner in June 1946.		
A few weeks later, on July 15, 1946, E.D. Overlin acquired this property, on lot 15. He had been residing here with his wife Vieva since 1940 and remained here at least through 1948. Frank Lopez lived here in 1963 and in 1999, William Lee Dominguez owned this property.		
21. Attachments (Historic photos, newspaper articles, other ☐ Yes  If yes, please list and describe attachments and sources: 5D\		
ii yes, picase list and describe attachments and sources. 3DV	, 565, 1333	
REVIEW BOX - TO BE COMPLETED BY LANDMARK PR	ESERVATION STAFF – PLEASE DO NOT REMOVE THIS BOX:	
Checked by: Date: Summary of Information Updated on Form:		



**Photo: East elevation** 

## **IDENTIFICATION:**

1. District Name: La Alma Lincoln Park Historic Cultural District

2. Building/Structure Street Address: 1223 Lipan

**3. Date of Construction** 1885 **Source:** 1885 City Directory

## **ARCHITECTURAL - PRIMARY:**

4. Architectural Style/Building type (Ex. Victorian/Residence): Front Gable

5. Primary Exterior Wall Material(s): Masonry, stucco clad

6: Primary Exterior Roof Material(s): Asphalt

- **7. General Architectural Description:** 1 story, 798 sqft., stuccoed front gable with one, tall, narrow single-light fixed window with hood mold surround and overhanging eaves; full-width projecting, Craftsman-inspired front porch with gable roof & open trusses, stuccoed pier supports and no balustrade. New metal clad, off centered, front door of 9-lights over half panel. Small fixed glazing window in gable face with thick stucco arch surround.
- 7a. Distinctive Features: Arched window in gable face
- **8: Construction History (Dates of major additions, alterations, demolitions):** Porch altered. Thick stucco cladding obscures original front door transom and U-shape hood molds over door and windows. **Source:** 5DV6091, 1999
- **9: Landscape or Special Setting Features:** Concrete walkway flush with sidewalk. 3' flat-slatted wood fencing surrounds grass yard.
- 10: Associated existing buildings, features, or objects (Such as accessory structures, garages, etc.), including approximate dates of construction if known: Shed

## **RECORDING INFORMATION:**

**11. Date Form Completed**: March 2018 **12. Completed by**: Fairhill & Co.

13. Architect (If known): 14. Builder/Contractor (		Source (If known): Source (If known):
<ul><li>15. Original Owner:</li><li>16. Original/Historic Use</li><li>17: Current Use: Reside</li></ul>		Source: Grantee Records
18. Historic Building/Str	ucture Name (Typically first owner/	<b>/occupant):</b> Ridgeway/Heffron
19. Owner name and ad	dress (If different from street addre	ess):
PHILLIPPS, RALPH	J JR	L 26 & S 1/2 OF L 27 BLK 15 HUNTS ADD
20: Historical background (Describe briefly history of property, important occupants, historic events, etc.):  The lot was initially owned by Alexander Cameron Hunt (4th Territorial Governor) beginning in the 1860s. In February 1881, Fred Federlin conveyed Lot 26, Block 15 to Gustave Bartels. In 1884, George W. Ridgeway, an engineer for Denver & Rio Grande Railway was listed as residing at 293 s 10th (now 1220 Lipan), which may have been an error because in 1885, Ridgway was listed living across the street, at 294 s. 10th (1223 Lipan). This is the first listing found for this address although the City Assessor records indicate a construction date of 1891.  In 1886, Edward Heffron, who operated a barber shop at 1028 15th, moved into "294 s 10th". By 1893, his barber shop had moved to 1104 Santa Fe. In 1911, lot 26 was convey to Hulda Krueger and in 1917 she was grantee on a warranty deed for the south half of lot 27, which in 1902 had been owned by the Peniel Trust Association. In 1920, the property was conveyed to Rose Sackowitz. In 1924, this was the home of Gertrude Sachs, widow of Maurice. By 1928, it was owned and the home of Martin & Rosie Sanders. In 1934, The Realty Syndicate Inc., acquired the property.  Beginning in 1941, Mason and Nina Clark rented here but in 1946, they acquired the residence and remained here at least through 1948. No listing could be found for this address in either 1963 or 1974. In 1999, the property was owned by Rainbow Properties Co.		
21. Attachments (Historic photos, newspaper articles, other information that is important to this property's history)?  ☐ Yes If yes, please list and describe attachments and sources: 5DV6091, 1999		
REVIEW BOX - TO B	E COMPLETED BY LANDMARK PR	RESERVATION STAFF – PLEASE DO NOT REMOVE THIS BOX:
Checked by: Summary of Information	Date: on Updated on Form:	

**HISTORICAL:** 



Photo: West elevation

#### **IDENTIFICATION:**

1. District Name: La Alma Lincoln Park Historic Cultural District

2. Building/Structure Street Address: 1226-1228 Lipan

**3. Date of Construction** 1890 **Source:** Building Permit

#### **ARCHITECTURAL - PRIMARY:**

4. Architectural Style/Building type (Ex. Victorian/Residence): Italianate

5. Primary Exterior Wall Material(s): Brick6: Primary Exterior Roof Material(s): Asphalt

- **7. General Architectural Description:** 2 story, 2118 sqft., rectangular brick duplex with flat roof stepped down toward rear. Projected, heavily ornamented cornice with corner brackets (north one has finial), paneling, bracketed eaves, sawtooth and dentil moldings. Brick courses at sill & lintel level. Foundation covered with concrete. Projecting, hip roof porch supported by 3 metal piers and engaged wood spindles visible on both porch ends atop concrete deck. Metal porch railing at north end. Side-by-side, off-center entrances at south end with wood paneled & glazed doors, transoms, and segmental arched lintels. Two tall, narrow, 1/1 double-hung sash wood windows with segmental arches, dogtooth brick lintels, & rock-faced stone sills on 1st story. Two similar windows on upper story with dogtooth lintels but with brick soldier course & sills sit in the north 2/3rds of façade with a single door to the south with segmental arched lintel centered above 1st story entrances.
- 7a. Distinctive Features: Cornice, door transoms, arched openings, dog tooth string course
- 8: Construction History (Dates of major additions, alterations, demolitions): Aluminum storm/screen window/doors added; 2<sup>nd</sup> story balcony railing removed. Source (If known):
- **9: Landscape or Special Setting Features :** Concrete walkway one step up from sidewalk with historic wrought iron fence along sidewalk. Painted 6' wood slate fencing at north end of façade parallel to street.
- 10: Associated existing buildings, features, or objects (Such as accessory structures, garages, etc.), including approximate dates of construction if known: Detached garage

## **RECORDING INFORMATION:**

**11. Date Form Completed**: March 2018 **12. Completed by**: Fairhill & Co.

<ul><li>13. Architect (If known):</li><li>14. Builder/Contractor (If known)</li></ul>	n):	Source (If known): Source (If known):
15. Original Owner: Danie 16. Original/Historic Uses: 17: Current Use:	l Himmelheber Residence (duplex) Residence (duplex)	Source: Building Permit
18. Historic Building/Structure N	lame (Typically first owner	/occupant): Himmelheger/Hagemann
19. Owner name and address (If		ess):
BLANNING, WILLIAM F	& NANCY L	HUNTS ADD B14 L13 & 14
The lot was initially owned by Ale Himmelheber, a carpenter, took continued to live on South Wate	exander Cameron Hunt (4 <sup>th</sup> out a building permit for a fraction of the street.	erty, important occupants, historic events, etc.): Territorial Governor) beginning in the 1860s. In 1890, Daniel two-story brick dwelling on this lot to cost \$3,000, after which, he and Walker S. Mitchell, a brakeman for the Denver & Rio Grande
railroad as the building's residents. In 1900, Philip Radke, a laborer for Neef Brothers Brewing Co., resided here. In September 1906, Auguste Zacheis acquired lots 14 and 15, which were conveyed to Elsa O. Seerie via quit claim in 1934. Between 1924 and 1945, Gustave and Martha J. Hagemann lived at 1226; he worked as a painter. In 1929, Fred and Ada B. Romero rented 1228 Lipan and in 1945, Arnold H. and Nathell Willingham rented here.		
In 1946, L.A. Messner acquired lot 14, which 3 weeks later was conveyed to Mary S. Zinns. In August that same year, L.A. Messner acquired lot 13. In January of 1947, Henry A. & Irene M. Henshaw acquired lot 14 from Mary Zinns, without a title and, in September 1947, Pantalion & Caroline Martinez were grantees on a deed for lot 13. By November that year, 4 other transactions between lots 13 and 14 transpired with Rupert D. Armijo owning lot 13 and Jean I. & Glen O. Sparks owning lot 14.		
In 1948, the Sparks' were the resident owners of 1226 and Rupert Armijo was the resident owner of 1228. Since before 1999, Nancy L. and William F. Blanning have been the property's owners residing in 1226 Lipan.		
21. Attachments (Historic photos, newspaper articles, other information that is important to this property's history)? ☐ Yes If yes, please list and describe attachments and sources: Source: 5DV6092, 1999		
REVIEW BOX - TO BE COMP	PLETED BY LANDMARK P	RESERVATION STAFF – PLEASE DO NOT REMOVE THIS BOX:
Checked by: Summary of Information Upda	Date: ted on Form:	

**HISTORICAL:** 



**Photo: East elevation** 

#### **IDENTIFICATION:**

1. District Name: La Alma Lincoln Park Historic Cultural District

2. Building/Structure Street Address: 1229 Lipan

3. Date of Construction 1923 Source (If different from assessor): 1923 City Directory

#### **ARCHITECTURAL - PRIMARY:**

4. Architectural Style/Building type (Ex. Victorian/Residence): Front Gable Bungalow with Craftsman details

5. Primary Exterior Wall Material(s): Brick6: Primary Exterior Roof Material(s): Asphalt

- **7. General Architectural Description:** 1 story, 1092 sqft., clipped front gable with overhanging eaves & exposed rafters, (Craftsman details). Brick front porch inset under eaves has stucco & half-timbering in gable end, thick brick piers & solid brick balustrade, concrete stairs with brick side walls & stone trim. Center entrance flanked by two square single-light windows with brick sills.
- 7a. Distinctive Features: Porch, clipped gable
- **8: Construction History (Dates of major additions, alterations, demolitions):** No major additions; windows covered with security bars and metal storm door added. **Source (If known):** 5DV5834, 1999
- 9: Landscape or Special Setting Features (Include historic and non-historic features, such as location facing onto parkway, fences, changes to front yard slope, etc.): Concrete walkway flush with sidewalk; grass yard surrounded by chainlink fencing.
- 10: Associated existing buildings, features, or objects (Such as accessory structures, garages, etc.), including approximate dates of construction if known: None

#### **RECORDING INFORMATION:**

**11. Date Form Completed**: March 2018 **12. Completed by**: Fairhill & Co.

HISTORICAL: 13. Architect (If known): 14. Builder/Contractor (If known):	Source (If known): Source (If known):
<ul><li>15. Original Owner: Luther F. Alstatt</li><li>16. Original/Historic Uses: Residence</li><li>17: Current Use: Residence</li></ul>	Source (If known): City Directories
18. Historic Building/Structure Name (Typically first owner/	occupant): Alstatt / Rivera
19. Owner name and address (If different from street addre	ss):
Maria Louisa Rivera (death cert 1/30/2018)	
	HUNTS ADD B15 L28 & N/2 OF L27
20: Historical background (Describe briefly history of property, important occupants, historic events, etc.):  The lot was initially owned by Alexander Cameron Hunt (4 <sup>th</sup> Territorial Governor) beginning in the 1860s. In 1902, these lots were owned by The Peniel Trust Association. In November 1917, the lots were conveyed to Minnie Gajefsky and in January 1919, Luther F. Alstatt acquired the lots.  City directories beginning in 1923 list this as the home of Luther F. and Stella A. Alstatt although City Assessor records indicate a construction date of 1926. Mr. Alstatt worked in an ice house. Before moving here, Luther Alstatt had lived at 1255 Lipan. In 1929, Stella Alstatt was listed as a widow who lived here (1229 Lipan) for 50 years, through 1974. Also in 1945, Vatice L. & Lillie M. Swerling were listed as renting 1229 ½ Lipan.  In 1999, it was owned and the residence of Herman Gilbert & Maria Rivera. Mrs. Rivera passed away early in 2018.  21. Attachments (Historic photos, newspaper articles, other information that is important to this property's history)?  □ Yes  If yes, please list and describe attachments and sources: 5DV5834, 1999	
REVIEW BOX - TO BE COMPLETED BY LANDMARK PRESERVATION STAFF – PLEASE DO NOT REMOVE THIS BOX:	
Checked by: Date: Summary of Information Updated on Form:	



**Photo: West elevation** 

## **IDENTIFICATION:**

1. District Name: La Alma Lincoln Park Historic Cultural District

2. Building/Structure Street Address: 1232 Lipan

3. Date of Construction After 1893 Source (If different from assessor): City Directories

#### **ARCHITECTURAL - PRIMARY:**

4. Architectural Style/Building type (Ex. Victorian/Residence): Queen Anne Cottage

5. Primary Exterior Wall Material(s): Brick6: Primary Exterior Roof Material(s): Asphalt

- **7. General Architectural Description:** I story, 1009 sqft., pyramidal hipped roof with projecting front gable with eave returns on raised foundation; gable clad with fishscale painted shingles with small rectangular single light window with architrave trim. Projecting partial-width front porch with shed roof & pediment over the entrance, spindled frieze and spindle supports with brackets on concrete base. Porch concrete base extended full-width of façade. Large 1/1 segmental arched parlor vinyl window on main facade.
- 7a. Distinctive Features: Cornice returns, porch, stone sill
- 8: Construction History: Painted brick; window replacement. No major additions Source (If known): 5DV6093, 1999
- 9: Landscape or Special Setting Features (Include historic and non-historic features, such as location facing onto parkway, fences, changes to front yard slope, etc.): Sandstone walkway flush with sidewalk. Grass yard fenced with historic 3' wrought iron along sidewalk with 4' wood slate fencing on south property line.
- 10: Associated existing buildings, features, or objects: Shed

## **RECORDING INFORMATION:**

**11. Date Form Completed**: March 2018 **12. Completed by**: Fairhill & Co.

HISTORICAL:		
13. Architect (If known):	Source (If known):	
14. Builder/Contractor (If known):	Source (If known):	
<ul><li>15. Original Owner:</li><li>16. Original/Historic Uses: Residence</li><li>17: Current Use: Residence</li></ul>	Source (If known):	
18. Historic Building/Structure Name (Typically first owner/	occupant): Kraemer/Plank	
19. Owner name and address (If different from street addre	ess):	
ABOUD, LAUREN L 12	2 BLK 14 HUNTS ADD	
<b>20:</b> Historical background (Describe briefly history of property, important occupants, historic events, etc.): The lot was initially owned by Alexander Cameron Hunt (4 <sup>th</sup> Territorial Governor) beginning in the 1860s. Denver Assessor records indicate a construction date of 1886, however, no dwelling is depicted on the 1887 Robinson map nor is there a listing for this address found before 1899 when Jacob H. Kraemer, apprentice for the Denver & Rio Grande Railroad, and Peter J. Kraemer, carpenter also for DxRG, were listed as living at 1232 s 10 <sup>th</sup> (Lipan).		
deed for this property. In 1924, Laura Plank and Pardon W. owner living here in 1928 through at least 1948. Grace Plank	ne 16, 1911. In 1922, Grace A. Plank was the grantee on a warranty Terry were listed as the residents. Grace A. Plank is listed as the had lived at 1343 s. 9 <sup>th</sup> (Mariposa – now demolished) in the 1890s W. Plank, was a long-time grocer at 1451 s. 9 <sup>th</sup> (Mariposa – now	
No listing was found for this address in either 1963 or 1974.	In 1999, the resident owner was Phyllis I. Flores.	
21. Attachments (Historic photos, newspaper articles, other information that is important to this property's history)? ☐ Yes If yes, please list and describe attachments and sources: 5DV6093, 1999		
REVIEW BOX - TO BE COMPLETED BY LANDMARK PRESERVATION STAFF – PLEASE DO NOT REMOVE THIS BOX:		
Checked by: Date: Summary of Information Updated on Form:		



Photo: East elevation

#### **IDENTIFICATION:**

1. District Name: La Alma Lincoln Park Historic Cultural District

2. Building/Structure Street Address: 1233 Lipan

**3. Date of Construction** 1882 **Source:** 1882 City Directory

## **ARCHITECTURAL - PRIMARY:**

4. Architectural Style/Building type (Ex. Victorian/Residence): Italianate Cottage

5. Primary Exterior Wall Material(s): Brick6: Primary Exterior Roof Material(s): Asphalt

- **7. General Architectural:** 1 story, 882 sqft., front gable with overhanging eaves. Front gable has a small single pane window. All windows and entrance have segmental arches with hood molds. Two, tall narrow 1/1, double-hung wood windows sit south of the off-center entrance with transom atop metal screen/storm door. Projecting, Craftsman-inspired full-width gable roofed front porch with overhanging eaves, exposed rafters, & open trusses. Porch has brick piers and solid brick balustrade & is partially enclosed at the north end.
- 7a. Distinctive Features: Arched openings, door transom
- **8: Construction History (Dates of major additions, alterations, demolitions):** Altered front porch; enclosed rear porch. Painted brick, nonoriginal front door. **Source:** 5DV6094, 1999
- 9: Landscape or Special Setting Features (Include historic and non-historic features, such as location facing onto parkway, fences, changes to front yard slope, etc.): Concrete walkway flush with sidewalk. Landscaped yard surrounded by newer 3' wrought iron fencing
- 10: Associated existing buildings, features, or objects: Shed

#### **RECORDING INFORMATION:**

**11. Date Form Completed**: March 2018 **12. Completed by**: Fairhill & Co.

HISTORICAL: 13. Architect (If known): 14. Builder/Contractor (If	f known):	Source (If known): Source (If known):
<ul><li>15. Original Owner:</li><li>16. Original/Historic Uses</li><li>17: Current Use: Resider</li></ul>		Source (If known): 1881 Grantee Records
18. Historic Building/Stru	cture Name (Typically first owner/o	occupant): Gray / Parkhurst
19. Owner name and add	ress (If different from street addres	ss):
WIERSZALOWSKI,	SARAH JANE	
13119 VENICE BLV	D	LOT 29 BLK 15 HUNTS ADD
LOS ANGELES, CA	90066-3513	
20: Historical background (Describe briefly history of property, important occupants, historic events, etc.):  The lot was initially owned by Alexander Cameron Hunt (4 <sup>th</sup> Territorial Governor) beginning in the 1860s. In 1881, grantee records indicate that Queen V. Cole was conveyed this lot, originally addressed as "288 s. 10 <sup>th"</sup> , now 1233 Lipan. She was related to Henry Cole who owned numerous lots in Hunt's Addition and West Denver. City Assessor records indicate a 1902 construction date, however, a masonry dwelling appears on 1887 Robinson Map on this lot.  In 1882: James W. Gray, carbuilder for the Denver & Rio Grande railroad (DxRG) was listed as the resident.  1883: Mrs. T. Grady  1884: Peter P. Egan, machinist (who in 1883 lived next door at 286 S. 10 <sup>th</sup> )  1885, John T. Fitch, fireman for DxRG lived here and "Fitch" a fireman for DxRG.		
John T. Fitch and Elijah J. Hall lived in Denver in the early 1880s. John T. Fitch was a fireman for the Denver & Rio Grande Railway and in 1885 moved to 288 s. 10 <sup>th</sup> . The following year, in 1886, Fitch traded residences with Elijah J. Hall, an engineer for the coal department at the Union Pacific Railway, who had resided at 325 s. 11 <sup>th</sup> (1130 Kalamath) in 1885. In 1887, two new residents are listed: Mrs. B. Jones and Charles W. McCabe, laborer. In 1893, Theodore J. Smith is listed as the resident. He was a clerk with Struby-Estabrook.		
The 1924, the property was conveyed to Albert J. Cole and the City Directory listed Percy L. and Bozena Parkhurst as the house's occupants. Mr. Parkhurst was a machinist for the Denver & Rio Grande railroad. By 1928, Bozena Parkhurst, now a widow, continued to live here until at least 1948. In 1931, she was the grantee of a warranty deed on this property.		
Jacob Ortiz was the reside	ent in 1963 and in 1999, Leopold M.	Ortiz was the owner and resident of 1233 Lipan.
☐ Yes	c photos, newspaper articles, other	information that is important to this property's history)? /6094, 1999
REVIEW BOX - TO BE	COMPLETED BY LANDMARK PR	ESERVATION STAFF – PLEASE DO NOT REMOVE THIS BOX:

Date:

Summary of Information Updated on Form:

Checked by:



Photo: West elevation

#### **IDENTIFICATION:**

1. District Name: La Alma Lincoln Park Historic Cultural District

2. Building/Structure Street Address: 1236 Lipan

3. Date of Construction 1897 Source (If different from assessor):

## **ARCHITECTURAL - PRIMARY:**

4. Architectural Style/Building type (Ex. Victorian/Residence): Classic Cottage

5. Primary Exterior Wall Material(s): Brick6: Primary Exterior Roof Material(s): Asphalt

- 7. General Architectural Description: 1.5 story, 1326 sqft., with hipped roof & flared, widely overhanging eaves and dentil molding. Front dormer has hipped roof & flared eaves with shaped rafters & shingle siding containing paired 1/1 double-hung windows with 3 fluted pilasters. South façade has hipped roof dormer over curved façade wall. Brick course at water table level. Projecting partial front porch with hip roof supported by wood columns with capitals, and side railings with concrete porch pad & steps. South of the entrance is a large parlor window of a single plate glass topped by a 2-light transom with mullion and wide stone lintel, a stone soldier course at lintel height and stone sill.
- 7a. Distinctive Features: Dormer with flared eave, stone sill and lintels, string course
- **8: Construction History:** No major additions. Painted masonry. Wood porch deck & steps replaced with concrete. Aluminum half light screen door added. Parlor window modified. **Source:** 5DV6095, 1999
- **9: Landscape or Special Setting Features: C**oncrete walkway flush with sidewalk. Historic 3' wrought iron fencing along sidewalk and chainlink at side property lines enclose grass yard.
- 10: Associated existing buildings, features, or objects (Such as accessory structures, garages, etc.), including approximate dates of construction if known: None

#### **RECORDING INFORMATION:**

**11. Date Form Completed**: March 2018 **12. Completed by**: Fairhill & Co.

HISTORICAL:			
13. Architect (If known):	: known).	Source (If known):	
14. Builder/Contractor (If	known):	Source (If known):	
<ul><li>15. Original Owner:</li><li>16. Original/Historic Uses</li><li>17: Current Use:</li></ul>	Joseph H. Berry :: Residence Residence	Source (If	known): City Directory
18. Historic Building/Stru	cture Name (Typically first owner/	occupant):	erry/Hernandez
19. Owner name and add	ress (If different from street addre	ss):	
GALLEGOS,ELIZABE	TH J. L 11 BLK 14 HUNTS	SADD	
20: Historical background (Describe briefly history of property, important occupants, historic events, etc.): The lot was initially owned by Alexander Cameron Hunt (4 <sup>th</sup> Territorial Governor) beginning in the 1860s. The 1899 city directory lists Joseph H. Berry, an engineer, living here. In 1908, Ellen A. Berry was the grantee on a transaction on this property. City Directories through 1940 indicate that this continued to be the family home.			
In 1945 and 1948, George J. and Mary Zigler were renting here. In 1963, the resident was Barbara Rock. In 1999, it was owned and the residence of Elizabeth G. Hernandez.			
21. Attachments (Histori	c photos, newspaper articles, other	r information that is	s important to this property's history)?
☐ Yes			,, ,
If yes, please list and des	cribe attachments and sources: 5D\	V6095, 1999	
REVIEW BOX - TO BE	COMPLETED BY LANDMARK PR	ESERVATION STAI	FF – PLEASE DO NOT REMOVE THIS BOX:
Checked by: Summary of Information	Date: n Updated on Form:		



**Photo: East elevation** 

#### **IDENTIFICATION:**

1. District Name: La Alma Lincoln Park Historic Cultural District

2. Building/Structure Street Address: 1239 Lipan

3. Date of Construction 1883 Source: 1883 City Directory

### **ARCHITECTURAL - PRIMARY:**

4. Architectural Style/Building type (Ex. Victorian/Residence): Front Gable

**5. Primary Exterior Wall Material(s):** Masonry, with vinyl siding on gable face

**6: Primary Exterior Roof Material(s):** Asphalt

- **7. General Architectural Description: 2-**story, 1450 sqft., front gable brick house with overhanging eaves. Tall front gable is clad with lap siding and contains a single, tall, narrow 1/1 double-hung sash window with brick hood mold. Projecting, full-width, hipped roof porch with wrought iron supports and balustrade on a concrete porch deck and steps. Original spindle supports in place on façade. Off center entrance with blocked transom has inverted U-shaped brick hood mold & sits south of single, large plate glass square window.
- **8: Construction History (Dates of major additions, alterations, demolitions):** Original 1<sup>st</sup> story windows removed and façade altered to accommodate single large square window. Painted brick. Front gable clad with nonhistoric siding. Porch deck & steps now concrete; original porch supports replaced with metal. **Source:** 5DV6096, 1999
- **9: Landscape or Special Setting:** Sandstone slab walkway flush with sidewalk. 3' wrought iron fence surrounds landscaped yard.
- 10: Associated existing buildings, features, or objects: Detached garage

### **RECORDING INFORMATION:**

**11. Date Form Completed**: March 2018 **12. Completed by**: Fairhill & Co.

14. Builder/Contractor (If known):	Source (If known):	
<ul><li>15. Original Owner: John Blaesi</li><li>16. Original/Historic Uses: Residence</li><li>17: Current Use: Residence</li></ul>	Source (If known): Grantee Records	
18. Historic Building/Structure Name (Typically first owner/o	ccupant): Egan/Vasquez	
19. Owner name and address (If different from street address	s):	
VASQUEZ, BENNIE JOSEPH SR, since 1963 or earlier	L 30 BLK 15 HUNTS ADD	
indicates that this house was constructed in 1890, but the 188	erritorial Governor) beginning in the 1860s. City Assessor record 17 Robinson Map depicts a masonry dwelling on this lot and city was originally addressed as 286 s 10 <sup>th</sup> . In December 1884, John	
In 1883, Peter P. Egan, a machinist for the Union Pacific Railro Mr. Egan moved next door to 288 s $10^{\rm th}$ (1233 Lipan). No listing	had was listed living here, at 286 S. 10 <sup>th</sup> (now 1239 Lipan). In 1884, ang for this address could be found for 1885.	
In 1886, Luther H. Wygant and his family moved here from Sto The 1887 City Directory lists three residents: Harry L. Adams, a machinist. The 1893 city directory indicates that William A. Ra Grande railroad. On October 22, 1912, this lot 30, and lots 31 Frederick F. Schaaf in December 1920, who lived her with his v rented here.	a machinist and Joseph W. Ake, a clerk, and Jay G. Weise, a andow lived here who worked as a fireman for the Denver & Rio & 32, were conveyed to Maggie Blaesi. She sold lot 30 to	
In 1938, Louise Weishaupl acquired the property and lived here with her husband William J. Weishaupl at least through 1948. Mr. Weishaupl worked as a laborer with the post office.		
In 1963, Bennie Vasquez lived here with his wife, Ida, and continues as the resident owner in 2018.		
21. Attachments (Historic photos, newspaper articles, other information that is important to this property's history)?  ☐ Yes If yes, please list and describe attachments and sources: 5DV6096, 1999		
REVIEW BOX - TO BE COMPLETED BY LANDMARK PRE	SERVATION STAFF – PLEASE DO NOT REMOVE THIS BOX:	
Checked by: Date: Summary of Information Updated on Form:		

Source (If known):

**HISTORICAL:** 

13. Architect (If known):



**Photo: West elevation** 

## **IDENTIFICATION:**

1. District Name: La Alma Lincoln Park Historic Cultural District

2. Building/Structure Street Address: 1240 Lipan

**3. Date of Construction** 1884 **Source:** 1884 City Directory

#### **ARCHITECTURAL - PRIMARY:**

4. Architectural Style/Building type (Ex. Victorian/Residence): Italianate Cottage

5. Primary Exterior Wall Material(s): Stuccoed Brick

6: Primary Exterior Roof Material(s): Asphalt

- **7. General Architectural Description:** 1 story, 990 sqft., front gable with overhanging eaves, tall narrow 1/1, double-hung vinyl windows; full-width projecting front porch with hipped roof & wood doric columns porch supports with stick balustrade atop concrete block base and steps. Off center entrance to north with paneled & glazed door with transom. Entrance & windows have Italianate inspired stuccoed hood molds. Diamond-shaped wood louvered vent on gable face.
- 7a. Distinctive Features: Door transom

**8: Construction History (Dates of major additions, alterations, demolitions):** Windows replaced since 1998 and dwelling stuccoed. **Source:** 5DV6097, 1999

- **9: Landscape or Special Setting Features:** Concrete walkway flush with sidewalk with 4 steps to front porch; grass yard separated by modern 3' wrought iron fence.
- 10: Associated existing buildings, features, or objects (Such as accessory structures, garages, etc.), including approximate dates of construction if known: Detached brick garage

#### **RECORDING INFORMATION:**

**11. Date Form Completed**: March 2018 **12. Completed by**: Fairhill & Co.

14. Builder/Contractor (If known):	Source (If known):	
<ul><li>15. Original Owner: Charles Cheesewright</li><li>16. Original/Historic Uses: Residence</li><li>17: Current Use: Residence</li></ul>	Source: Grantee Records	
18. Historic Building/Structure Name (Typically first owner/	occupant): Zink	
19. Owner name and address (If different from street address	ess):	
BOE, GEORGE W REV TRUST BOE, POLLY E REV TRUST	HUNTS ADD B14 L10	
records indicate an 1890 construction date, however, a mass Davison, a painter for the Denver & Rio Grande Railroad was Max Gutman, a peddler resided here and William Nelson, no	Territorial Governor) beginning in the 1860s. Denver Assessor onry structure is depicted on the 1887 Robinson map. In 1884, John listed as the resident at "277 s 10 <sup>th</sup> ", now 1240 Lipan. In 1885, occuation, was the resident in 1886. No listing for this address directories list George B. Riddell, an engineer with Denver & Rio	
The 1892 city directory shows this is the home of some of the Zink Family who remain residents here for 70 years, at least through 1963. Charles, a carpenter for G.N. Billings Co. and Joseph F., a press feeder with T.C. Egan & Co., a printing firm, are the first to be listed as residing here in 1892. The following year, they are joined by Frank, a plumber with W.M. Reilly Co.; Joseph now a porter with P.S. Hessler & Company in 1893.		
The 1924 city directory listed Charles & Lizzie Zink as the residents. Charles Zink was a machine operator for McPhee & McGinnety. The couple was living here in 1931; and in 1940, the directory indicates it is the home of Herbert F. and Eva P. Zink. Herbert Zink was a gas station attendant for the Public Service Company. Eva lived here at least until 1963.		
Verne Richardson lived here in1974 and in 1999, the owner and resident was David S. Strunk.		
21. Attachments (Historic photos, newspaper articles, other information that is important to this property's history)? ☐ Yes If yes, please list and describe attachments and sources: 5DV6097, 1999		
REVIEW BOX - TO BE COMPLETED BY LANDMARK PR	RESERVATION STAFF – PLEASE DO NOT REMOVE THIS BOX:	
Checked by: Date: Summary of Information Updated on Form:		

Source (If known):

**HISTORICAL:** 

13. Architect (If known):



Photo: East elevation

#### **IDENTIFICATION:**

1. District Name: La Alma Lincoln Park Historic Cultural District

2. Building/Structure Street Address: 1243 Lipan

**3. Date of Construction** 1881 **Source:** 1881 City Directory

### **ARCHITECTURAL - PRIMARY:**

4. Architectural Style/Building type (Ex. Victorian/Residence): Front Gable

5. Primary Exterior Wall Material(s): Stucco Masonry

6: Primary Exterior Roof Material(s): Asphalt

- **7. General Architectural Description:** 1 ½ story, 1390 sqft., front gable with overhanging eaves; rectangular tripartite vinyl slider wndow; full-width front porch with hip roof with wrought iron supports atop solid balustrade clad with Permastone. South half of 1<sup>st</sup> story façade clad in Permastone. Off center entrance to south. 2<sup>nd</sup> story has tall, narrow 1/1 sash vinyl window with Italianate-inspired stuccoed hood mold.
- 7a. Distinctive Features: Mid-century porch, Permastone, picture window, arched window in the gable face
- **8: Construction History (Dates of major additions, alterations, demolitions):** 1st story façade altered by addition of stucco & Permastone on south half covering transom; window opening altered to accommodate rectangular tripartite vinyl slider window. Concrete porch base; balustrade clad with Permastone. **Source:** 5DV6098, 1999
- 9: Landscape or Special Setting Features (Include historic and non-historic features, such as location facing onto parkway, fences, changes to front yard slope, etc.): Concrete walkway flush with sidewalk; grass yard surrounded by 4' chainlink fence.
- 10: Associated existing buildings, features, or objects (Such as accessory structures, garages, etc.), including approximate dates of construction if known: Detached double garage

#### **RECORDING INFORMATION:**

**11. Date Form Completed**: March 2108 **12. Completed by**: Fairhill & Co.

HISTORICAL:  13. Architect (If known):  14. Builder/Contractor (If known):	Source (If known): Source (If known):	
<ul> <li>15. Original Owner: Edward C. Wolcott</li> <li>16. Original/Historic Uses: Residence</li> <li>17: Current Use: Residence</li> </ul>	Source: Grantee Records	
18. Historic Building/Structure Name (Typically first owner/	occupant): Blaesi	
19. Owner name and address (If different from street addre	ss):	
PASCAL, JOHN		
1244 MARIPOSA ST DENVER, CO 80204-3508	L 31 BLK 15 HUNTS ADD	
indicates a 1890 construction date, however, this masonry d	Territorial Governor) beginning in the 1860s. City Assessor record welling appears on the 1887 Robinson map and Austin Banks is 2. Mr. Banks operated his own business as a shoemaker at 247	
In 1883, John W. Harlan, clerk for A.J. Thompson lived here but previously boarded at 230 s 10 <sup>th</sup> . In 1884, Frank M. Fritchman, an engineer with the Denver & Rio Grande Railroad (DxRG) lived here having previously boarded at 261 s 11 <sup>th</sup> . In 1885, the McEldowney family, John, a blacksmith with the DxRG, along with Clarence & W.E. McEldowney, were helpers also at the DxRG.		
In 1884, John Blaesi, a car repairer, was the grantee to a transaction on lots 30 and 31 on December 6, 1884. He was listed living here in 1887 through 1893 per the City Directories. On October 22, 1912, this lot 30, and lots 31 & 32, were conveyed to Maggie Blaesi. She sold lot 31 to Charles G. and Anna B. Francis on September 24, 1921, who then resold the property the next year to M.N. Fegan, on December 26, 1922.		
On April 9, 1923, Albert A. Albasini, a laborer, acquired the property and lived here with his wife, Josephine. She was listed living here in 1931 as Albert's widow. In 1933, James M. Albasini was the resident owner.		
In 1940, George H. Bone, a pipefitter, lived here. In 1945, the resident owners were John & Augusta Lee. Joseph C. Chacon was the resident owner in 1948.		
Since 2008, John Pascal has owned this property.		
21. Attachments (Historic photos, newspaper articles, other information that is important to this property's history)? ☐ Yes If yes, please list and describe attachments and sources: 5DV6098, 1999		
REVIEW BOX - TO BE COMPLETED BY LANDMARK PRESERVATION STAFF – PLEASE DO NOT REMOVE THIS BOX:		
Checked by: Date: Summary of Information Updated on Form:		



**Photo: West elevation** 

#### **IDENTIFICATION:**

1. District Name: La Alma Lincoln Park Historic Cultural District

2. Building/Structure Street Address: 1244 Lipan

3. Date of Construction 1907 Source (If different from assessor):

#### **ARCHITECTURAL - PRIMARY:**

4. Architectural Style/Building type (Ex. Victorian/Residence): Queen Anne Cottage

5. Primary Exterior Wall Material(s): Brick6: Primary Exterior Roof Material(s): Asphalt

- **7. General Architectural Description:** 1.5 stories, 1423 sqft., front gable & overhanging eaves with return on raised foundation; front gable face clad in varegated shingles; sliding vinyl window in gable end with molded lintel; projecting full-width hipped roof front porch with doric columns atop solid brick balustrade. Brick stair end-walls with painted stone trim flank concrete steps. Off-center entrance to north of 1/1 double-hung wood sash window with molded lintel.
- 7a. Distinctive Features: Cornice returns
- **8: Construction History (Dates of major additions, alterations, demolitions):** Front gable window altered to slider; painted stone; replacement front door with security screen/storm.

  Source: 5DV6099, 1999
- **9: Landscape or Special Setting Features: Raised foundation & porch with** concrete walkway flush with sidewalk. Grass yard surrounded by historic wrought iron fence
- 10: Associated existing buildings, features, or objects (Such as accessory structures, garages, etc.), including approximate dates of construction if known: Detached frame garage

## **RECORDING INFORMATION:**

**11. Date Form Completed**: March 2018 **12. Completed by**: Fairhill & Co.

HISTORICAL:  13. Architect (If known):  14. Builder/Contractor (If known):	Source (If known): Source (If known):	
<ul><li>15. Original Owner:</li><li>16. Original/Historic Uses: Residence</li><li>17: Current Use: Residence</li></ul>	Source (If known):	
18. Historic Building/Structure Name (Typically first own	er/occupant): Wildt	
19. Owner name and address (If different from street ad	dress):	
ALLEN, CHANDLER K L 9	BLK 14 HUNTS ADD	
1884, American Building & Loan was the grantee on a tra	4 <sup>th</sup> Territorial Governor) beginning in the 1860s. On December 30, nsaction with Charles Cheesewright and a release deed where Mr. 189 permit for a barn on this property was taken out by Joseph Wachter	
Denver Assessor records provides a 1907 construction date of this dwelling, however no listing could be found until 1915 when Charles M. Wildt is listed as the resident. In 1911, Mr. Wildt had been living at 1141 Lipan. Charles M. & Lillian J. Wildt were the grantees on a transaction on this lot in 1913. They were listed as the residents here in 1915. Lillian Wildt was grantee on quit claim on August 28, 1916. By 1924 Charles M. Wildt was the proprietor of the C. M. Wildt Produce Co. The Wildt's still lived here in 1933.		
By 1940, Ellis L. and Ruth C. Wildt lived here. Mr. Ellis Wildt was a tinner with W.F. Hind. The property stayed in family ownership until February 1946 when it was acquired by Conse J. & Katherine L. Spahn who resided here in1948.		
Between 1963 and 1974, I.J. Apodaca lived here. In 1999, the resident owner was Michelle D. Ortiz.		
21. Attachments (Historic photos, newspaper articles, other information that is important to this property's history)? ☐ Yes If yes, please list and describe attachments and sources: 5DV6099, 1999		
REVIEW BOX - TO BE COMPLETED BY LANDMARK	PRESERVATION STAFF – PLEASE DO NOT REMOVE THIS BOX:	
Checked by: Dar Summary of Information Updated on Form:	te:	



**Photo: East elevation** 

#### **IDENTIFICATION:**

1. District Name: La Alma Lincoln Park Historic Cultural District

2. Building/Structure Street Address: 1247 Lipan

3. Date of Construction 1890 Source:

### **ARCHITECTURAL - PRIMARY:**

4. Architectural Style/Building type (Ex. Victorian/Residence): Queen Anne Cottage

5. Primary Exterior Wall Material(s): Brick6: Primary Exterior Roof Material(s): Asphalt

- **7. General Architectural Description:** 1 ½ story, 1426 sqft., nested front gables clad in painted shingles. Projecting porch over off-centered entrance with shed roof & shingled pediment supported by orginal wood spindles. Entrance door is an original wood paneled Queen Anne style with upper half glazed with rectangular clear glass surrounded by small, colored, square divided lights. A large round arched parlor window is centered on 1st story projecting gable to the south of the entrance that has an arched painted brick lintel and painted stone sill. Upper story has 2 rectangular windows that are 1/1-light double-hung wood sash; the window over the arched parlow window is a large while the window over the entrance is a tall & narrow. Brick soldier course at 1<sup>st</sup> story window lintel and 2<sup>nd</sup> story window sills.
- 7a. Distinctive Features: Arched opening, decorative gable end, porch columns
- **8: Construction History (Dates of major additions, alterations, demolitions):** No major additions. Painted masonry; porch slad concrete with stone slabs laid along front façade. **Source (If known):** 5DV6100, 1999
- 9: Landscape or Special Setting Features (Include historic and non-historic features, such as location facing onto parkway, fences, changes to front yard slope, etc.): Concrete walkway flush with sidewalk; historic 3' wrought iron fence along sidewalk; propterty sidelines have chainlink fencing.
- 10: Associated existing buildings, features, or objects (Such as accessory structures, garages, etc.), including approximate dates of construction if known: Detached double garage

**RECORDING INFORMATION:** 

**11. Date Form Completed**: March 2018 **12. Completed by**: Fairhill & Co.

## HISTORICAL:

13. Architect (If known):

Source (If known):

Source (If known):

**15. Original Owner:** Mrs. Katie Graney **Source: 1887 City Directory** 

16. Original/Historic Uses: Residence

17: Current Use: Residence

18. Historic Building/Structure Name (Typically first owner/occupant): Graney/ Emily Griffith

19. Owner name and address (If different from street address):

FITZSIMMONS, MARK

L 32 BLK 15 HUNTS ADD

### 20: Historical background (Describe briefly history of property, important occupants, historic events, etc.):

The lot was initially owned by Alexander Cameron Hunt (4<sup>th</sup> Territorial Governor) beginning in the 1860s. Richard & Katie Graney lived at 282 s 10<sup>th</sup> from 1885 through 1891, which became 1247 Lipan. The 1887 Robinson Map of Denver depicts a frame structure on this lot. The City Assessor Office record gives construction date of 1890 for this brick dwelling.

The 1893 directory lists three residents: Joseph W. Ake, a car repairer with the Union Pacific Railway; Maxwell K. Fay, a carpet layer with J. Jay Joslin & Son; and William T. Schomberg, occupation unknown. In 1896, Andrew W. Griffith, a missionary (later a real estate agent and then a lawyer) and Miss Emily Griffith, a teacher at Central School had moved here. They remained here until sometime after 1900.

"For all those who wish to learn." These words of Ms. Emily Griffith's uncle inspired her to begin an "Opportunity School" in Denver in 1916 located at 1250 Welton Street. Since its founding, the Emily Griffith Opportunity School has helped 1.5 million adults and young people of varying ages, races and incomes gain skills and education that improve their job prospects to find success in American society. Griffith believed that the public school system should provide all residents with opportunities to learn and improve themselves (Denver Landmark nomination, March 31, 2016: 6). The school has earned a national and international reputation for vocational and contining education.

After Ms. Griffith arrived in Denver in 1894, she moved to the West Side and taught at Central School, near her home at 1247 Lipan Street. She later lived at 1162 Lipan Street, now demolished for Greenlee Elementary School. She also taught at the 24<sup>th</sup> Street School, another school that served a working class and immigrant population. Ms. Griffith began night classes to teach English to parents and children alike. Despite having only an 8<sup>th</sup> grade education herself, in 1904 she was appointed Colorado's Deputy Superintendent of Schools with an office in the State Capitol. Later, her position as Colorado's Deputy State Superintendent of Instruction put her in the position to direct how all Colorado students were taught. After Ms. Griffith retired, she moved from Denver.

In September 1920, Joseph Hasler acquired the lot and lived here with his wife Marguerite Hasler through 1948. Mr. Hasler worked for the Denver Club. A.K. Serumgard lived here between 1963 and 1974.

## 21. Attachments (Historic photos, newspaper articles, other information that is important to this property's history)? ☐ Yes

If yes, please list and describe attachments and sources: 5DV6100, 1999

REVIEW BOX - TO BE COMPLETED BY LANDMARK PRESERVATION STAFF – PLEASE DO NOT REMOVE THIS BOX:	
Checked by: Summary of Information Updated on Form:	Date:



Photo: West elevation

#### **IDENTIFICATION:**

1. District Name: La Alma Lincoln Park Historic Cultural District

2. Building/Structure Street Address: 1248 Lipan

3. Date of Construction Source: 1883 City Directory

## **ARCHITECTURAL - PRIMARY:**

4. Architectural Style/Building type (Ex. Victorian/Residence): Italianate Cottage

5. Primary Exterior Wall Material(s): Stucco **Asphalt** 6: Primary Exterior Roof Material(s):

- 7. General Architectural Description: 1 story, 1082 sqft., front gable with overhanging eaves with paired wood brackets; painted stone water table course. Off center entrance with transom sheltered by projecting, hip roof porch with tapered column supports atop solid stuccoed balustrade with painted stone caps; porch has concrete pad & steps with metal railing; gable face has narrow single glazing window with inverted U-shaped hood mold of painted stone & sill. North of entrance is hipped roof 1story bay window with tall, narrow, 1/1-light double-hung sash vinyl windows. Entrance & 1-story windows also have inverted U-shaped hood mold of painted stone & sill.
- 7a. Distinctive Featres: Decorative brackets, decorative window hoods, door transom
- 8: Construction History: Walls stuccoed, stone painted, replacement windows & front, storm/screen door; porch supports altered. **Source:** 5DV6101, 1999
- 9: Landscape or Special Setting Features: Concrete walkway flush with sidewalk; wood slat board on board 3' fence along sidewalk; chainlink fence along north property line; 3' wrought iron fence along south property line.
- 10: Associated existing buildings, features, or objects: Detached garage

#### **RECORDING INFORMATION:**

11. Date Form Completed: March 2018 12. Completed by: Fairhill & Co.

<ol> <li>Architect (If known):</li> <li>Builder/Contractor (If known):</li> </ol>	Source (If known): Source (If known):
15. Original Owner: 16. Original/Historic Uses: Residence 17: Current Use: Residence	Source (If known):
18. Historic Building/Structure Name (Typicall	y first owner/occupant): Pultz
19. Owner name and address (If different fror	n street address):
INTREPID DREAMS	
391 S PEORIA CIR	HUNTS ADD B14 L8
AURORA, CO 80012-2245	
Assessor records indicate an 1890 construction equates to "273 s 10 <sup>th</sup> " where, in 1883, Stephe machinist for Water Works. Stephen M. Pultz resided here: Ira Harper, William Jackson, a color The 1887 City Directory lists George Eavenson 1889, Eavenson had moved to Kalamath. The 1 Denver Electric III. Co., as the resident here. O and 8; Mr. Handysides lived next door at 1252 On December 20, 1920, John P. Andre was the wife Maggie Andre until 1929; Mr. Andre was a to Elizabeth Baumgartner in April 1930.	grantee on transactions on this property and it became his residence with his plasterer. The property was acquired by Robert Lorenz in March 1929 and sold
	rented here. In 1945, Harold D. and Lottie M. Tuttle rented here. In 1948, the Baygal. In 1963, J.S. Schonborg lived here and in 1974, Velva V. Farrow resided
21. Attachments (Historic photos, newspaper  ☐ Yes	articles, other information that is important to this property's history)?
<b>–</b> 163	
If yes, please list and describe attachments an	d sources: 5DV6101, 1999

Date:

**Summary of Information Updated on Form:** 

Checked by:



Photo: East elevation

#### **IDENTIFICATION:**

District Name: La Alma Lincoln Park Historic Cultural District
 Building/Structure Street Address: 1251-1253 Lipan

**3. Date of Construction** 1900 **Source**:

#### **ARCHITECTURAL - PRIMARY:**

4. Architectural Style/Building type (Ex. Victorian/Residence): Two-story Terrace duplex

5. Primary Exterior Wall Material(s): Brick/Stone6: Primary Exterior Roof Material(s): Asphalt

- **7. General Architectural Description:** 2 story, 1980 sqft., rectangular brick duplex with flat roof. Ornamented cornice with corbelled brackets of contrasting brick courses with stone caps, also molded brick and decorative brickwork in shape of cross; contrasting brick quoins, contrasting brick soldier courses at lintel and sills; painted rock-faced, stone foundation. Projecting, partial-width, off center flat roofed porch with balcony supported by classical columns atop solid full-width balustrade with stuccoed walls and stone base. Balcony has wrought iron baluastrade. Side-by-side entrances at north end of 1<sup>st</sup> story each with original wood paneled & oval glazed doors & single-glaze transom. Upper story balcony accessed by double original wood paneled Queen Anne-style doors with upper half glazed with rectangular clear glass surrounded by small, colored, square divided lights topped by a single transom of true divided lights. Each story has a large, 1/1 double-hung wood sash window sited south of the porch have painted rock-faced stone lintels & sills.
- 7a. Distinctive Features: Cornice and decorative brickwork, quoins, door transoms, stone lintels and sills, and string courses
- **8: Construction History:** Stone painted; porch & balcony altered by stuccoed side walls & non-historic iron railings, added concrete porch pad & steps. Source: 5DV6102, 1999
- 9: Landscape or Special Setting Features: Sandstone walkway flush with sidewalk, sandstone slabs across façade, no fence.
- 10: Associated existing buildings, features, or objects: None

#### **RECORDING INFORMATION:**

**11. Date Form Completed**: March 2018 **12. Completed by**: Fairhill & Co.

HISTORICAL: 13. Architect (If known): 14. Builder/Contractor (If known):	Source (If known): Source (If known):	
<ul> <li>15. Original Owner: Gus C. Nehring</li> <li>16. Original/Historic Uses: Duplex</li> <li>17: Current Use: Duplex</li> </ul>	Source (If known):	
18. Historic Building/Structure Name (Typically first o	owner/occupant): Nehring/ Stanchina	
19. Owner name and address (If different from street	address):	
GULL, DARIUS K	HUNTS ADD B15 L33	
20: Historical background (Describe briefly history of property, important occupants, historic events, etc.): The lot was initially owned by Alexander Cameron Hunt (4 <sup>th</sup> Territorial Governor) beginning in the 1860s. The current residence replaced an 1881 frame dwelling on this lot as depicted on The 1887 Robinson Map instead of the brick one that stands today. Beginning in 1881, Andrew Mcbreen, a stone mason, was the resident here, now as 1251. The 1892 city directory indicates that McBreen moved to 1317 S. Ninth St. (Mariposa) and was working for E.S. Barker. Denver Assessor records indicate that the current building was built in 1900.		
Gus C. Nehring lived here in 1900. He was a cigarmaker for Fritz Thies Merchandise Co. but, moved to West 14 <sup>th</sup> Avenue by 1905. No listing for 1253 Lipan could be located. On April 28, 1891, John Blaesi acquired this property, which was conveyed to Mary Blaesi Jackson in August 1918.		
In July 1921, the property was conveyed to Dominic & Louisa Stanchina, who lived in 1253. Mr. Stanchina was a yardman for the D.G. & Electric Co. In 1924 Emil F. & Emma F. Plambeck rented 1251 Lipan; Mr. Plambeck was a mail carrier for the post office.		
The Stanchina's continued to reside here through the 1940s. In 1943, other family members inherited the property: Elvira Stanchina Nikol, Lila Stanchina and Julia Stanchina Sturdivant. In 1945, Elvira Nikol, the widow of Carl C. Nikol, was the resident owner who lived in unit 1253, at least through 1948.		
In 1963, Helen P. Martinez lived at 1251 and Adolph Pa	acheco lived at 1253.	
21. Attachments (Historic photos, newspaper articles ☐ Yes If yes, please list and describe attachments and source	s, other information that is important to this property's history)?	
REVIEW BOX - TO BE COMPLETED BY LANDMA	RK PRESERVATION STAFF – PLEASE DO NOT REMOVE THIS BOX:	

Date:

**Summary of Information Updated on Form:** 

Checked by:



**Photo: West elevation** 

## **IDENTIFICATION:**

1. District Name: La Alma Lincoln Park Historic Cultural District

2. Building/Structure Street Address: 1252 Lipan

**3. Date of Construction** 1887 **Source:** 1887 City Directory

## **ARCHITECTURAL - PRIMARY:**

4. Architectural Style/Building type (Ex. Victorian/Residence): Italianate Cottage

5. Primary Exterior Wall Material(s): Stuccoed brick6: Primary Exterior Roof Material(s): Asphalt

- **7. General Architectural Description:** 1 story, 1400 sqft., front gable with overhanging eaves with paired wood brackets; stuccoed brick facade. Off center entrance, with blocked transom with unpainted brick inverted U-shaped hood mold, is sheltered by partial, projecting, shed roof porch with squared column supports atop concrete pad & step. Stuccoed gable face has a single narrow, double-hung vinyl sash window with inverted unpainted brick U-shaped hood mold with wood trim & sill. North of entrance is a projecting 1-story, hipped roof, angled bay with eave brackets & 3 tall, narrow, 1/1-light double-hung vinyl sash windows embellished with unpainted brick inverted U-shaped hood molds. Small shed roof dormer on south roof slope.
- 7a. Distinctive Featres: Decorative brackets, decorative window hoods
- **8: Construction History:** Stuccoed brick walls; porch columns altered; entrance transom glazing replaced with wood. **Source (If known):** 5DV6103, 1999
- **9: Landscape or Special Setting Features:** Concrete walkway flush with sidewalk; landscaped yard enclosed with 3' unpainted wood slate fence; 3' chainlink fencing along property sidelines
- 10: Associated existing buildings, features, or objects (Such as accessory structures, garages, etc.), including approximate dates of construction if known: Detached garage

#### **RECORDING INFORMATION:**

**11. Date Form Completed**: March 2018 **12. Completed by**: Fairhill & Co.

HISTORICAL: 13. Architect (If known):	Source (If known):	
14. Builder/Contractor (If known):	Source (If known):	
<ul><li>15. Original Owner:</li><li>16. Original/Historic Uses: Residence</li><li>17: Current Use: Residence</li></ul>	Source (If known):	
18. Historic Building/Structure Name (Typically first owner/occupant): Handysides		
19. Owner name and address (If different from street address):  MARES, ERNEST A. & ROSE D. L 7 BLK 14 HUNTS ADD		
<b>20:</b> Historical background (Describe briefly history of property, important occupants, historic events, etc.): The lot was initially owned by Alexander Cameron Hunt (4 <sup>th</sup> Territorial Governor) beginning in the 1860s. A masonry house appears on this lot on the 1887 Robinson map although the Denver Assessor record indicates a construction date of 1890. No listing for a residence on this lot could be found before the 1887 City Directory that lists Edward Handysides, a blacksmith for the Denver & Rio Grande Railroad, who lived here through 1893. Mr. Handyside was the grantee on a transaction for lots 7 and 8 on April 10, 1896.		
On December 20, 1920, Karl Wankmuller was the grantee on an administrative deed and quit claim deed on lot 7. This was home to Karl & Marie Wankmueller until 1925. Mr. Wankmueller was a baker. In April 1925, Jacob and Minna M. Hasler (Hessler) acquired the property and lived here. Henry J. & Clara Hasler were the owner/residents between 1931 and 1945. Charles A. and Barbara H. Wood were the resident owners in 1948. Sirjo Archuletta lived here in 1974.		
In 1999, Ernest A. and Rose D. Mares have been the property owners since 1986.		
21. Attachments (Historic photos, newspaper articles, other information that is important to this property's history)? ☐ Yes If yes, please list and describe attachments and sources: 5DV6103, 1999		
REVIEW BOX - TO BE COMPLETED BY LANDMARK PRESERVATION STAFF – PLEASE DO NOT REMOVE THIS BOX:		
Checked by: Date: Summary of Information Updated on Form:		



**Photo: East elevation** 

#### **IDENTIFICATION:**

1. District Name: La Alma Lincoln Park Historic Cultural District

2. Building/Structure Street Address: 1255 Lipan

3. Date of Construction 1881 Source: 1881 City Directory

## **ARCHITECTURAL - PRIMARY:**

4. Architectural Style/Building type (Ex. Victorian/Residence): No style due to major alterations (flat top hip roof)

**5. Primary Exterior Wall Material(s):** Frame with vinyl lap siding

6: Primary Exterior Roof Material(s): Asphalt

- **7. General Architectural Description:** 2 story, 1200 sqft., rectangular frame dwelling clad with wide vinyl lap siding on a concrete foundation, overhanging eaves & hip roof with flat center section. Off center entrance with reconfigured transom & concrete stoop. North of door on 1<sup>st</sup> & 2<sup>nd</sup> stories are very wide vinyl windows with wood surrounds; 1<sup>st</sup> story window is single glazing while 2<sup>nd</sup> story windows are 1/1 double-hung sash windows. Transom is narrow, fixed and lettered with address.
- **8: Construction History (Dates of major additions, alterations, demolitions):** The 1929 Sanborn map shows an off-center front porch, now demolished. Other major alterations to front façade include the addition of nonhistoric siding, widening of two window openings and nonhistoric entrance door. Rear 2-story addition. Source: 5DV6104, 1999
- 9: Landscape or Special Setting: Concrete walkway 1 step off sidewalk; 3' wood slate fencing along north property line.
- 10: Associated existing buildings, features, or objects (Such as accessory structures, garages, etc.), including approximate dates of construction if known: Detached garage

## **RECORDING INFORMATION:**

**11. Date Form Completed**: March 2018 **12. Completed by**: Fairhill & Co.

14. Builder/Contractor (I	f known):	Source (If known):		
15. Original Owner: 16. Original/Historic Uses 17: Current Use:	Charles A. Miller s: Residence Residence	Source (If known): 1881 City Directory		
18. Historic Building/Structure Name (Typically first owner/occupant): Miller				
19. Owner name and add	dress (If different from street ad	dress):		
HIGDON,ROBE		LDLIK AS LILINITO ADD		
	L 3 <sup>2</sup>	BLK 15 HUNTS ADD		
20: Historical background (Describe briefly history of property, important occupants, historic events, etc.): The lot was initially owned by Alexander Cameron Hunt (4 <sup>th</sup> Territorial Governor) beginning in the 1860s. From 1881 through 1885, Charles A. Miller was listed as residing at 278 s 10 <sup>th</sup> , now 1255 Lipan. He and Anna Miller were listed in the 1880 Census living on South Ninth (Mariposa) at the corner of Pine (West 12 <sup>th</sup> Avenue. In 1883, Jospeh W. Ake also lived at 278 S. 10 <sup>th</sup> ; he was a car builder for Denver &Rio Grande Railway who by 1887 had moved a few doors away to 1239 Lipan. In 1885, Mr. Ake had become a grocer. In 1886, Mr. Miller moved to 407 s 9 <sup>th</sup> (930 Mariposa).				
In 1886, Robert W. Branston was listed as the only resident here; he worked as a clerk for the city physician in City Hall. The 1887 City Directory listed this house's residents as: Charles H. Wright, a teacher and Mrs. Mary Wright, Mrs. Elizabeth Beeson, and Miss Emeline F. Mchenry. In 1893, Emeline F. McHenry is still listed as residing here along with the returning Robert W. Branston, who then worked as a clerk. In 1900, Miss Clara E. McHenry resided here with Robert Branston.				
On June 26, 1911, Minnie McChesney was the grantee on a transaction of lot 34 and the city directory listed Orville D. McChesney residing here; occupation was listed as "picture show 3701 Downing." In 1920, it was the home of Luther Alstatt before he moved a few doors away to 1229 Lipan in 1923.				
In 1924, George & Alice Brown lived here. Hugo and Emma C. Dollman rented here between 1928 and 1933. In 1936, Rolla E. Alstatt acquired the property. In 1940, it was the home of Claude & Clarice Sandage; Mr. Sandage was a painter. In 1945, the resident owners were Lester F. and Lois L. Carlson and in 1948, Ralph O. and MillieM. Morris were the resident owners. In 1974, Nancy C.Hernandez resided here.				
21. Attachments (Historic photos, newspaper articles, other information that is important to this property's history)?  ☐ Yes If yes, please list and describe attachments and sources: 5DV6104, 1999				
REVIEW BOX - TO BE COMPLETED BY LANDMARK PRESERVATION STAFF — PLEASE DO NOT REMOVE THIS BOX:  Checked by:  Date: Summary of Information Updated on Form:				

Source (If known):

**HISTORICAL:** 

13. Architect (If known):



**Photo: West elevation** 

#### **IDENTIFICATION:**

1. District Name: La Alma Lincoln Park Historic Cultural District

2. Building/Structure Street Address: 1256 Lipan

3. Date of Construction: 1887 Source (If different from assessor): 1887 City Directory

#### **ARCHITECTURAL - PRIMARY:**

4. Architectural Style/Building type (Ex. Victorian/Residence): Italianate Cottage

5. Primary Exterior Wall Material(s): Stuccoed Brick

6: Primary Exterior Roof Material(s): Asphalt

- **7. General Architectural Description:** 1 story, 1385 sqft., front gable with overhanging eaves. Gable face stuccoed with horizontal metal slider window. North of off-centered entrance is a projecting 1-story, hipped roof, angled bay with 3 1/1 double-hung vinyl sash windows with course stone lintels & sills. Partial-width open front porch with hip roof shelters entrance with transom supported by stuccoed squared piers & solid stuccoed balustrade with stone caps. Metal entrance storm/ screen door.
- 7a. Distinctive Features: Door transom, stone lintels and sills
- **8: Construction History (Dates of major additions, alterations, demolitions):** A.D. Ebert took out a building permit in 1892 to add bay window & open porch adding Italianate detailing; Now stuccoed. **Source:** 1892 Building Permit; 5DV6105, 1999
- 9: Landscape or Special Setting Features: Sandstone slab walkway flush with sidewalk
- 10: Associated existing buildings, features, or objects (Such as accessory structures, garages, etc.), including approximate dates of construction if known: Detached garage

## **RECORDING INFORMATION:**

**11. Date Form Completed**: March 2018 **12. Completed by**: Fairhill & Co.

HISTORICAL:  13. Architect (If known):  14. Builder/Contractor (If known):	Source (If known): Source (If known):		
<ul><li>15. Original Owner:</li><li>16. Original/Historic Uses: Residence</li><li>17: Current Use: Residence</li></ul>	Source (If known):		
18. Historic Building/Structure Name (Typically first owner/	occupant): Ebert/McCormick		
19. Owner name and address (If different from street addre	ss):		
HOLLIS, NOLAN G L 6 BLK 14 HUNTS AD	D		
20: Historical background (Describe briefly history of property, important occupants, historic events, etc.): The lot was initially owned by Alexander Cameron Hunt (4 <sup>th</sup> Territorial Governor) beginning in the 1860s. This lot was conveyed from William Merriman to Henry Cole in October 1879 (lots 4, 5, 6 & 23 to 29). This dwelling appears on the 1887 Robinson map and the 1887 City Directory is the first to list this address with John King, a clerk for the Denver& Rio Grande Railroad, residing here. The Denver Assessor record indicates an 1898 construction date.			
In 1890, Arthur D. Ebert, an engineer for the Denver & Rio Grande Railroad, resided here. In 1892, he filed a building permit to add a bay window and an open portch. He resided here until at least 1900. In 1913, the property was conveyed to Bridget McCormick who owned the property until May 1949, when it was conveyed to James and Margaret D. Tafoya.			
In 1924, Nora E. O'Connor rented this home. In 1931, Viola M. Marsh was the renter of the house. In 1940, John & Minnie Breda rented here. Mr. Breda was a laborer.			
In 1999, the resident owners were Ernest A. and Rose Mares; live.	they are also the long-term owners of 1252 Lipan, where they now		
21. Attachments (Historic photos, newspaper articles, other information that is important to this property's history)?  ☐ Yes If yes, please list and describe attachments and sources: 5DV6105, 1999			
REVIEW BOX - TO BE COMPLETED BY LANDMARK PRESERVATION STAFF – PLEASE DO NOT REMOVE THIS BOX:			
Checked by: Date: Summary of Information Updated on Form:			



Photo: East elevation

### **IDENTIFICATION:**

1. District Name: La Alma Lincoln Park Historic Cultural District

2. Building/Structure Street Address: 1257 Lipan

**3. Date of Construction**: 1880 **Source**: 1880 Census / 1881 City Directory

## **ARCHITECTURAL - PRIMARY:**

4. Architectural Style/Building type (Ex. Victorian/Residence): Italianate

5. Primary Exterior Wall Material(s): Masonry, stucco

**6: Primary Exterior Roof Material(s):** Asphalt

- **7. General Architectural Description:** 2 story, 1738 sqft., rectangular dwelling with flat roof; wide board trim at corniceline. Symmetrical façade of evenly-spaced narrow, 1/1 double-hung vinyl sash windows with achitrave wood trim. Off-center entrance to north has newer wood door with decorative oval light glass above paneling with architrave wood trim.
- 7a. Distinctive Features: Narrow window openings
- **8: Construction History (Dates of major additions, alterations, demolitions):** Stocco added, window trim altered, door transom covered or removed

Source (If known): 5DV6106, 1999

- 9: Landscape or Special Setting Features (Include historic and non-historic features, such as location facing onto parkway, fences, changes to front yard slope, etc.): Concrete walkway flush with sidewalk, yard surrounded by 3' wood slate fence on three sides.
- 10: Associated existing buildings, features, or objects (Such as accessory structures, garages, etc.), including approximate dates of construction if known: Detached garage

### **RECORDING INFORMATION:**

**11. Date Form Completed**: March 2018 **12. Completed by**: Fairhill & Co.

HISTORICAL: 13. Architect (If known): 14. Builder/Contractor (I	f known):	Source (If known): Source (If known):
15. Original Owner: 16. Original/Historic Use 17: Current Use:	Walter S. Leavitt s: Residence Residence	Source (If known): 1880 Census
18. Historic Building/Stru	ucture Name (Typically firs	t owner/occupant): Leavitt
19. Owner name and add	dress (If different from stre	eet address):
BUCHHOLTZ, MA BUCHHOLTZ, RY		LOT 35 BLK 15 HUNTS ADD
The lot was initially owner Directory lists Walter S. I Walter S. Leavitt living or Leavitt living at 276 s 10 <sup>th</sup> Leavitt owns and operate he moved to 224 8 <sup>th</sup> and i In 1885, Edward and Patr	ed by Alexander Cameron Heavitt, a stone tool maker, a South 10 <sup>th</sup> (no number) with (1257 Lipan) along with Cles a tool manufacturing bus in 1886, he moved to 254 Norick F. Leavy, "tel operators	of property, important occupants, historic events, etc.): Hunt (4 <sup>th</sup> Territorial Governor) beginning in the 1860s. The 1880 City I, living at 317-1/2 Larimer while the 1880 Census taken in June records In Adrefs and James D. Leavitt. The 1881 City Directory lists Walter S. Is hase F. Leavitt who works for his father/brother as a tool maker. Walter S. Is siness located at 271 13 <sup>th</sup> . He continued to live at 276 s 10 <sup>th</sup> until 1885 wher Is Moose (1045 West 10 <sup>th</sup> Avenue).
		he family moved to 3423 Larimer. The 1887 Robinson Map depicts a ssessor record indicates a construction date of 1890.
		an with the Union Pacific railway, and Patrick J.Donovan, a helper with the le was the grantee on an April 2, 1915 transaction for this lot.
7, 1927. On the same da	te, Edward A. and Mae L. P	Rowe who were grantees on a warranty deed for this property on November adia were grantees on a warranty deed for this property and lived here ranted a quit claim deed to this property.
		r. Spahn was a molder with the Magnus Company. Between 1945 and 1948 cher. In 1963, Chris Jaramillo lived here. In 1999, Jimmy Lee Brown was the
☐ Yes	ic photos, newspaper artic	cles, other information that is important to this property's history)?  urces: 5DV6106, 1999

REVIEW BOX - TO BE COMPLETED BY LANDMARK PRESERVATION STAFF - PLEASE DO NOT REMOVE THIS BOX: Checked by:

Date:

**Summary of Information Updated on Form:** 



**Photo: West elevation** 

## **IDENTIFICATION:**

1. District Name: La Alma Lincoln Park Historic Cultural District

2. Building/Structure Street Address: 1260 Lipan

3. Date of Construction: 1887 Source (If different from assessor): 1887 City Directory

### **ARCHITECTURAL - PRIMARY:**

4. Architectural Style/Building type (Ex. Victorian/Residence): Front gable

5. Primary Exterior Wall Material(s): Masonry, stucco

6: Primary Exterior Roof Material(s): Asphalt

- **7. General Architectural Description:** 1 story, 1197 sqft., front gable with overhanging eaves & scalloped verge boards. Gabled dormer on south. Gable face has paired 6-light casement window with thin shutters. Off-center entrance to north with paneled door sheltered by gable roof porch with open truss & scalloped verge boards & stuccoed balustrade. Rectangular 1/1 double-hung vinyl sash window on front façade with wide shutters.
- 8: Construction History (Dates of major additions, alterations, demolitions): Addition on rear, stuccoed walls, window & porch alterations, addition of scalloped verge boards. Source (If known): 5DV6107, 1999
- 9: Landscape or Special Setting Features (Include historic and non-historic features, such as location facing onto parkway, fences, changes to front yard slope, etc.): Curved sandstone walkway flush with sidewalk; 3' wrought iron fence along sidewalk, 3' & 4' wood slate fences along propert y lines.

10: Associated existing buildings, features, or objects (Such as accessory structures, garages, etc.), including approximate dates of construction if known: Detached garage

### **RECORDING INFORMATION:**

**11. Date Form Completed**: March 2018 **12. Completed by**: Fairhill & Co.

HISTORICAL: 13. Architect (If known): 14. Builder/Contractor (If known):	Source (If known): Source (If known):	
<ul><li>15. Original Owner:</li><li>16. Original/Historic Uses: Residence</li><li>17: Current Use: Residence</li></ul>	Source (If known):	
18. Historic Building/Structure Name (Typically first owner/	occupant): Roberts	
19. Owner name and address (If different from street addre	ess):	
RICHWINE, DIRK A RICHWINE, MARJORIE K	L 5 BLK 14 HUNTS ADD	
20: Historical background (Describe briefly history of property, important occupants, historic events, etc.): The lot was initially owned by Alexander Cameron Hunt (4 <sup>th</sup> Territorial Governor) beginning in the 1860s. Initially, this residence was addressed as "1262 s 10 <sup>th"</sup> (now 1260 Lipan). A masonry dwelling appears on this lot on the 1887 Robinson Map and the 1887 City Directory lists William Jackson, conductor, as the occupant, although the Denver Assessor record indicates a construction date of 1890. The 1888 city directory lists George E. Roberts, a railway mail agent as the resident, now addressed as "1260 S. 10 <sup>th"</sup> (Lipan).		
In 1893, George E. Roberts was joined by Mrs. Carrie Schimpfky residing here. John and Mary Ann Donovan were the grantees on a transaction for this property on March 11, 1898. The 1900 city directory identifies Joseph A.Bessa, cigarmaker for the Joint Stock Cigar Co., as the occupant.		
In 1920, James W. Springer acquires the property that is resold to Frank E. and Hazel D. McComb (McCoumb) on December 4, 1923. They resided here until 1931. LeRoy & Margaret Ellsworth acquired the property in February 1931 from M.A. Shoemaker who owned it for one month. The Ellsworth lived here until 1945; Mr. Ellsworth was a carman with the Union Pacific railroad. LeRoy Ellsworth, Jr., also lived here and worked at Boulevard Motor Company. From 1933 through at least 1945.		
Frank F.and Sarah F. Millard acquired the property in April 1949. It was not owner occupied in 1999.		
21. Attachments (Historic photos, newspaper articles, other information that is important to this property's history)? ☐ Yes If yes, please list and describe attachments and sources: 5DV6107, 1999		
REVIEW BOX - TO BE COMPLETED BY LANDMARK PR	ESERVATION STAFF – PLEASE DO NOT REMOVE THIS BOX:	
Checked by: Date: Summary of Information Updated on Form:		



**Photo: West elevation** 

#### **IDENTIFICATION:**

1. District Name: La Alma Lincoln Park Historic Cultural District

2. Building/Structure Street Address: 1261 Lipan

**3. Date of Construction**: 1881 **Source:** 1881 City Directory

### **ARCHITECTURAL - PRIMARY:**

4. Architectural Style/Building type (Ex. Victorian/Residence): Italianate Cottage

5. Primary Exterior Wall Material(s): Wood Frame6: Primary Exterior Roof Material(s): Asphalt

- **7. General Architectural Description:** 1 story, 736 sqft., intact front gable with overhanging eaves, narrow wood lap siding & louvered wood-framed vent on front gable. The original tall narrow, 2/2 double-hung wood sash windows with architrave wood surrounds flank the centered front door with transom. Full-width front porch with shed roof & original Italianate-style, slender wood square columns with chamfered edges atop wood bases & decorative brackets on wood porch deck & steps with no railing. Entrance door is newer wood paneled with square clear glazing on top half.
- 7a. Distinctive Features: Door transom and porch columns

**8: Construction History (Dates of major additions, alterations, demolitions):** No major additions **Source (If known):** 5DV6108, 1999

- 9: Landscape or Special Setting Features (Include historic and non-historic features, such as location facing onto parkway, fences, changes to front yard slope, etc.): Concrete walkway flush with sidewalk
- 10: Associated existing buildings, features, or objects (Such as accessory structures, garages, etc.), including approximate dates of construction if known: Shed

## **RECORDING INFORMATION:**

**11. Date Form Completed**: March 2018 **12. Completed by**: Fairhill & Co.

HISTORICAL:			
13. Architect (If known):		Source (If known)	
14. Builder/Contractor (If	known):	Source (If known)	:
_	Henry Cole	Source (I	f known): Grantee Records
16. Original/Historic Uses			
17: Current Use:	Residence		
18. Historic Building/Struc	cture Name (Typica	ally first owner/occupant):	Sander / Miller
19. Owner name and add	ress (If different fro	om street address):	
BJORNSON, AMY			
12293 W GREENFIELD			
LANSING, MI 48917-9			
	1	L 36 BLK 15 HUNTS ADD	
The lot was initially owned the lot via Treasurer Deed	l by Alexander Cam on June 10, 1880 w		) beginning in the 1860s. Henry Cole acquired binet maker, was listed as residing at 274 S.
in 1884, John H. Walton, n E. Shepherd and J.O. Strat	nachinist, lived here ton were the occup	e with boarder Alexander Rankin, la	Brown & Bro.; in 1883, Benjamin F. McFarland; aborer; in 1885: John J. Price; and in 1886, Elmer Frank Harper, a mill hand with the Mouat pera House was the occupant.
	etween \$200,000 ar		and 37. Henry Cole turned over his entire sociation, an adjunct of Methodist Episcopal
In 1916, Thomas W. Howell acquired lots 36 and 37 and two weeks later conveyed them to Katherine Miller who continued to own the property as through 1949. John J. & Ella L. Freuden rented here between 1924 and 1929. In 1931, George & Elizabeth Oberst lived here while in 1940, Matt & Dollie Dreitz were the home's occupants. Mr. Deitz was a chipper with the Western Iron Foundry. In 1945, the widow of Charles O. Marquess, Mary E. Marquess rented here.			
☐ Yes			is important to this property's history)?
ii yes, piease iist and desc	i ive attaciiments a	and sources: 5DV6108, 1999	
REVIEW BOX - TO BE	COMPLETED BY L	ANDMARK PRESERVATION STA	AFF – PLEASE DO NOT REMOVE THIS BOX:
Checked by: Summary of Information	Updated on Form:	Date:	



Photo: West elevation

### **IDENTIFICATION:**

1. District Name: La Alma Lincoln Park Historic Cultural District

2. Building/Structure Street Address: 1264 Lipan

**3. Date of Construction**: 1887 **Source:** 1887 Robinson Map & 1887 City Directory

### **ARCHITECTURAL - PRIMARY:**

4. Architectural Style/Building type (Ex. Victorian/Residence): Italianate

5. Primary Exterior Wall Material(s): Brick6: Primary Exterior Roof Material(s): Asphalt

- **7. General Architectural Description:** 2-story, 1200 sqft, flat topped hip roof with overhanging eaves; projecting full-width, flat-roofed porch with post supports, cut out brackets & no balustrade atop concrete floor & steps. Porch is topped by full-width balcony with stick balustrade. On 1<sup>st</sup> story, two tall, narrow 1/2-light, double-hung wood window frames with brick hood molds, incised lintels & stone sills sit south of the off-center entrance with solid wood panel door surmounted by transom of colored, beleveled, etched glass with street number. Two, 2nd story windows match 1<sup>st</sup> story style but flank a wood paneled door with clear-glass transom.
- 7a. Distinctive Features: Door transoms, arched openings, decorative window hoods, and two-story porch
- **8: Construction History (Dates of major additions, alterations, demolitions):** Painted masonry, porch supports altered; newtransom glass; 1<sup>st</sup> story stick balustrade removed. **Source:** 5DV6109, 1999
- **9: Landscape or Special Setting Features:** Sandstone slab walkway flush with sidewalk, grass yard fenced with 4' modern wrought iron & wood slate 3' fencing along property lines.
- 10: Associated existing buildings, features, or objects (Such as accessory structures, garages, etc.), including approximate dates of construction if known: Shed

# **RECORDING INFORMATION:**

**11. Date Form Completed**: March 2018 **12. Completed by**: Fairhill & Co.

HISTORICAL:		
13. Architect (If known):	Source (If known):	
14. Builder/Contractor (If known):	Source (If known):	
<ul><li>15. Original Owner: Henry Cole</li><li>16. Original/Historic Uses: Residence</li><li>17: Current Use: Residence</li></ul>	Source (If known):	
18. Historic Building/Structure Name (Typically first owner	er/occupant): Jeffries	
19. Owner name and address (If different from street add	lress): since 1999 or earlier	
PASCAL, JOHN WILLIAM		
1244 MARIPOSA ST	L 4 BLK 14 HUNTS ADD	
DENVER, CO 80204-3508		
,		
acquired this lot among lots 5, 6 and 23 to 27 from William the resident although the Denver Assessor record indicate:	Derty, important occupants, historic events, etc.):  th Territorial Governor) beginning in the 1860s. In 1879, Henry Cole of Merriman. The 1887 City Directory lists Rev. Cyreneus D. Jeffries, as s a construction date of 1890. In 1888, the Stephen Pultz family of the same of the sam	
used as a rental throughout 1920s and 1930s until 1948. C	ot 4. In 1924, Sarah A. & William R. Cribbs lived here with the house On August 4, 1931, an administrative deed was granted to Salvatore ober 6,1937. It appears she remained the owner through 1948 when	
Since 1992, the owner has been John Pascal who continues	s to live at 1244 Mariposa.	
21. Attachments (Historic photos, newspaper articles, other information that is important to this property's history)?  ☐ Yes  If yes, please list and describe attachments and sources: 5DV6109, 1999		
REVIEW BOX - TO BE COMPLETED BY LANDMARK	PRESERVATION STAFF – PLEASE DO NOT REMOVE THIS BOX:	
Checked by: Date Summary of Information Updated on Form:	<b>∋</b> :	



**Photo: East elevation** 

### **IDENTIFICATION:**

1. District Name: La Alma Lincoln Park Historic Cultural District

2. Building/Structure Street Address: 1267 Lipan

**3. Date of Construction**: 1881 **Source**: 1881 City Directory

### **ARCHITECTURAL - PRIMARY:**

4. Architectural Style/Building type (Ex. Victorian/Residence): Front Gable

5. Primary Exterior Wall Material(s): Frame6: Primary Exterior Roof Material(s): Asphalt

- **7. General Architectural Description:** 1 story, 641 sqft., clapboard, front gable dwelling with overhanging eaves & small louvered vent in gable face; tall, narrow 1/1, double-hung wood window frames with wood surrounds flank the entrance; projecting, full-width front porch with shed roof, wood post supports, decorative brackets & wood railing on concrete deck with brick steps; center entrance with transom surrounded by jambs that extend outward at sill & lintel level similar to window surrounds. Two tall, narrow windows on north façade with architrave lintel. Metal storm/screen door at entrance.
- 7a. Distinctive Features: Door transom
- **8: Construction History (Dates of major additions, alterations, demolitions):** Non-original porch supports & doors **Source:** 5DV6110, 1999
- 9: Landscape or Special Setting Features: Laid brick & concrete walkway flush with sidewalk. 3' chainlink fence surrounds yard.
- 10: Associated existing buildings, features, or objects (Such as accessory structures, garages, etc.), including approximate dates of construction if known: Shed

### **RECORDING INFORMATION:**

**11. Date Form Completed**: March 2018 **12. Completed by**: Fairhill & Co.

### **HISTORICAL:**

13. Architect (If known):

Source (If known):

Source (If known):

**15. Original Owner:** Henry Cole **Source (If known):** Grantee Records

16. Original/Historic Uses: Residence17: Current Use: Residence

18. Historic Building/Structure Name (Typically first owner/occupant): Halleron/Miller

19. Owner name and address (If different from street address):

SANCHEZ, TERESA ARCOS S, JUAN

L 37 BLK 15 HUNTS ADD

### 20: Historical background (Describe briefly history of property, important occupants, historic events, etc.):

The lot was initially owned by Alexander Cameron Hunt (4<sup>th</sup> Territorial Governor) beginning in the 1860s. Henry Cole acquired the lot via Treasurer Deed on June 10, 1880 with lot 36. Beginning in 1881 the Thomas Halleron (Holleran) family began to live at 272 s 10<sup>th</sup>, which became 1267 Lipan, although the Denver Assessor record indicates a construction date of 1890. Thomas Halleron's worked for a time for both the Denver & Rio Grande Railroad and the Union Pacific Railway; one as a carpenter and the other a carbuilder. The 1887 City Directory the property listed the property as 1265 s. 10<sup>th</sup> (Lipan). By 1893, the Halleron family had moved to West 6<sup>th</sup> Avenue.

Thomas Schoeberlein moved here in 1893 when the address changed to 1267 s 10<sup>th</sup> (Lipan). Schoeberlein was a helper with the Denver & Rio Grande Railroad who had lived elsewhere in Hunt's Addition including at 1378 S. Ninth (Mariposa).

In 1902, The Peniel Trust Association acquired this property with lots 4, 27, 28, and 36 from Henry Cole who turned over his entire Denver property, worth between \$200,000 and \$400,000 to The Peniel Trust Association, an adjunct of Methodist Episcopal Church of Denver for its "evangellistic work." In 1916, Thomas W. Howell acquired lots 36 and 37 and two weeks later conveyed them to Katherine Miller who continued to own the property as through 1949.

The residence was a rental for much of its 140 years of existence. In 1924, this was the home of Jospeh & Catherine Miller. Lela K. & Harry E. Davey lived here in 1931. Cecil & Margaret E. Locke lived here in 1941. Mr. Locke was a laborer. In 1945, Otto G. and Agatha Kirchenstoner rented here. In 1974, Matilde Lopez lived here.

# 21. Attachments (Historic photos, newspaper articles, other information that is important to this property's history)? ☐ Yes

If yes, please list and describe attachments and sources: 5DV6110, 1999

REVIEW BOX - TO BE COMPLETED BY LANDMARK PRESERVATION STAFF – PLEASE DO NOT REMOVE THIS BOX:		
Checked by: Summary of Information Updated on Form:	Date:	



**Photo: West elevation** 

### **IDENTIFICATION:**

1. District Name: La Alma Lincoln Park Historic Cultural District

2. Building/Structure Street Address: 1268 Lipan

3. Date of Construction: 1887 Source: 1887 City Directory

### **ARCHITECTURAL - PRIMARY:**

4. Architectural Style/Building type (Ex. Victorian/Residence): Victorian Cottage

5. Primary Exterior Wall Material(s): Stucco6: Primary Exterior Roof Material(s): Asphalt

- **7. General Architectural Description:** 1 story, 1029 sqft., flat topped hip roof rectanglar dwelling with overhanging eaves, large gable on front roof slope with small vent. Off-centered entrance of a wood paneled door sheltered by full-width projecting porch with hip roof, wood turned porch supports & balustrade & likely-original engaged square columns with brackets on concrete deck. South of entrance a single large metal slider window.
- **8: Construction History (Dates of major additions, alterations, demolitions):** Porch columns replaced, window opening & façade altered, walls stuccoed, nonhistoric door. **Source:** 5DV6111, 1999
- 9: Landscape or Special Setting Features (Include historic and non-historic features, such as location facing onto parkway, fences, changes to front yard slope, etc.): Concrete walkway flush with sidewalk, 3' wide-slated wood fence surrounds yard.
- 10: Associated existing buildings, features, or objects (Such as accessory structures, garages, etc.), including approximate dates of construction if known: Detached garage

### **RECORDING INFORMATION:**

**11. Date Form Completed**: March 2018 **12. Completed by**: Fairhill & Co.

HISTORICAL: 13. Architect (If known): 14. Builder/Contractor (If	known):	Source (If know Source (If know		
15. Original Owner: 16. Original/Historic Uses 17: Current Use:	Charles Eymann :: Residence Residence	Source	e (If known): Grantee Records 12/12/1887	
18. Historic Building/Stru	cture Name (Typically first	t owner/occupant):	Eymann Family	
19. Owner name and add	ress (If different from stre	et address):		
REHR, WHITNI	EY A	L 3 BLK 14 HUNTS ADD		
The lot was initially owned	d by Alexander Cameron H	lunt (4 <sup>th</sup> Territorial Govern	ccupants, historic events, etc.): nor) beginning in the 1860s. The Denver Assesson ess could be found before 1887.	r
directory lists Mr. Eymanr	n as boarding at 333 Hollad	day (Market) and in 1887, I	t no residence was listed. In 1886, the city he was listed as residing at 1449 8 <sup>th</sup> . On Decemb The 1887 Robinson Map depicts a masonry	eı
			ver & Rio Grande Railroad, as the resident of 126.0b, a grocer, lived at 1268 s 10 <sup>th</sup> .	8
No. 1. Edward Eymann al	so lived here, who was a h	ydrant man with the Ame	as then a captain with Hook and Ladder Compan rican Water Works Company. Maria Eymann wa ember, Mary Eymann, was listed still at this	-
	ado Lumber Company. In :		Edward R. Sager lived here; Mr. Sager was a ees of a warranty deed for this property. Mrs.	
☐ Yes	c photos, newspaper artic	•	at is important to this property's history)?	

REVIEW BOX - TO BE COMPLETED BY LANDMARK PRESERVATION STAFF - PLEASE DO NOT REMOVE THIS BOX:

Date:

**Summary of Information Updated on Form:** 

Checked by:



Photo: East elevation

### **IDENTIFICATION:**

1. District Name: La Alma Lincoln Park Historic Cultural District

2. Building/Structure Street Address: 1311 Lipar

**3. Date of Construction** 1887 **Source (If different from assessor):** Grantee Records

### **ARCHITECTURAL - PRIMARY:**

4. Architectural Style/Building type (Ex. Victorian/Residence): Front Gable
5. Primary Exterior Wall Material(s): Stuccoed masonry/permastone

6: Primary Exterior Roof Material(s): Asphalt

- 7. General Architectural Description (Briefly describe property as it exists today, including no. of stories, size, window types and materials, condition, and special design features, such as towers or bay windows): 1.5 stories, 1335 sqft., front gable with door to new deck, wood front porch with flat roof supported by wood columns on concrete pad & steps; overhanging eaves
- 7a. Distinctive Features: Permastone, decorative window hood, two-story proch
- **8: Construction History (Dates of major additions, alterations, demolitions):** Front façade altered: window in gable face converted to door; 1<sup>st</sup> story has new slider window configuration; new entrance door; permastone clad on 1<sup>st</sup> story; older rear brick addition **Source (If known):**
- 9: Landscape or Special Setting Features (Include historic and non-historic features, such as location facing onto parkway, fences, changes to front yard slope, etc.): Concrete walkway flush with sidewalk; wrought iron fence along sidewalk and wood fences along side property lines.
- 10: Associated existing buildings, features, or objects (Such as accessory structures, garages, etc.), including approximate dates of construction if known: Detached garage

### **RECORDING INFORMATION:**

**11. Date Form Completed**: **12. Completed by**: Fairhill & Co.

HISTORICAL:  13. Architect (If known):  14. Builder/Contractor (If known):	Source (If known): Source (If known):	
<ul> <li>15. Original Owner: Mrs. America Anderson</li> <li>16. Original/Historic Uses: Residence</li> <li>17: Current Use: Residence</li> </ul>	Source (If known): Grantee Records 11/19/1886	
18. Historic Building/Structure Name (Typically first owner/	occupant): Anderson	
19. Owner name and address (If different from street address HARRIS,CHAD R  L 23 B  1311 LIPAN ST	ss): LK 10 HUNTS ADD	
<b>20:</b> Historical background (Describe briefly history of property, important occupants, historic events, etc.):  Mrs. Anderson purchased in 1886 but 1887 directory lists only males in the household: Archer R., a porter; Charles H., clerk; and James W., no occupation given. Included in West Side National Register Historic District.		
21. Attachments (Historic photos, newspaper articles, other information that is important to this property's history)?  ☐ Yes ☐ No If yes, please list and describe attachments and sources:		
REVIEW BOX - TO BE COMPLETED BY LANDMARK PRESERVATION STAFF – PLEASE DO NOT REMOVE THIS BOX:		
Checked by: Date: Summary of Information Updated on Form:		



**Photo: East elevation** 

### **IDENTIFICATION:**

1. District Name: La Alma Lincoln Park Historic Cultural District

2. Building/Structure Street Address: 1315 Lipan

3. Date of Construction 1886 Source (If different from assessor):

## **ARCHITECTURAL - PRIMARY:**

4. Architectural Style/Building type (Ex. Victorian/Residence): Front Gable

5. Primary Exterior Wall Material(s): Brick6: Primary Exterior Roof Material(s): Asphalt

- 7. General Architectural Description (Briefly describe property as it exists today, including no. of stories, size, window types and materials, condition, and special design features, such as towers or bay windows): 1 story, 945 sqft., front gable with trimmed opening, overhanging eaves, partial wood porch with shed roof over entrance on brick pad, original front door; original 2/1 wood windows.
- 7a. Distinctive Features: Door transom, arched openings, decorative window arches, and porch
- **8: Construction History (Dates of major additions, alterations, demolitions):** No major alterations, painted brick **Source (If known):**
- 9: Landscape or Special Setting Features (Include historic and non-historic features, such as location facing onto parkway, fences, changes to front yard slope, etc.): Tree lawn, concrete yard 1-step off sidewalk, fenced with wrought iron
- 10: Associated existing buildings, features, or objects (Such as accessory structures, garages, etc.), including approximate dates of construction if known: Detached garage

### **RECORDING INFORMATION:**

**11. Date Form Completed**: **12. Completed by**: Fairhill & Co.

HISTORICAL:  13. Architect (If known):  14. Builder/Contractor (If known)	<b>)</b> :	Source (If known): Source (If known):
<ul><li>15. Original Owner:</li><li>16. Original/Historic Uses:</li><li>17: Current Use:</li></ul>	Residence Residence	Source (If known):
18. Historic Building/Structure Na	ame (Typically first owner/	occupant):
19. Owner name and address (If o	different from street addre	ess):
20: Historical background (Descri	be briefly history of prope	rty, important occupants, historic events, etc.):
Included in West Side Natio	onal Register Historic Distric	ct.
21. Attachments (Historic photos ☐ Yes ☐ No	s, newspaper articles, othe	er information that is important to this property's history)?
If yes, please list and describe att	achments and sources:	
REVIEW BOX - TO BE COMPI	ETED BY LANDMARK PR	RESERVATION STAFF – PLEASE DO NOT REMOVE THIS BOX:
Checked by: Summary of Information Update	Date: ed on Form:	



**Photo: East elevation** 

### **IDENTIFICATION:**

1. District Name: La Alma Lincoln Park Historic Cultural District

2. Building/Structure Street Address: 1323 Lipan

**3. Date of Construction**: 1881/1890 **Source (If different from assessor):** 1881 City Directory

### **ARCHITECTURAL - PRIMARY:**

4. Architectural Style/Building type (Ex. Victorian/Residence): Front Gable

5. Primary Exterior Wall Material(s): Brick6: Primary Exterior Roof Material(s): Asphalt

- 7. General Architectural Description (Briefly describe property as it exists today, including no. of stories, size, window types and materials, condition, and special design features, such as towers or bay windows): 1.5 stories, 1868 sqft., front gable with lap siding in top half of gable, brick front porch with shed roof, overhanging eaves
- **8: Construction History (Dates of major additions, alterations, demolitions):** Stucco added, windows replaced, gable end siding altered **Source (If known):**
- 9: Landscape or Special Setting Features (Include historic and non-historic features, such as location facing onto parkway, fences, changes to front yard slope, etc.): Concrete walkway up 2 steps from sidewalk low concrete block wall topped with 3' wrought iron fence separating yard from public space.
- 10: Associated existing buildings, features, or objects (Such as accessory structures, garages, etc.), including approximate dates of construction if known: Detached garage

### **RECORDING INFORMATION:**

**11. Date Form Completed**: March 2018 **12. Completed by**: Fairhill & Co.

HISTORICAL:  13. Architect (If known):		Source (If known):	
14. Builder/Contractor (I	t known):	Source (If known):	
15. Original Owner: 16. Original/Historic Uses 17: Current Use:	William Fisher s: Residence Residence	Source (If known): 1881 (	City Directory
18. Historic Building/Stru	icture Name (Typically first owner/	occupant): Fisher	rebuilt in 1890?
19. Owner name and add	lress (If different from street addre	ss):	
MACKINNON, JAM	IES T		
MACKINNON, NAD	DIA S	L 26 BLK 10 HUNT	S ADD
	d (Describe briefly history of proper		nistoric events, etc.): have lived at 279 California in 1882).
			ner laborer, John Purdy, and H.D. Rice,
helper, reside here in 188		,	, ,
1882: Mrs. L. Church resides here (254 S. 10 <sup>th</sup> ) while Frank H. Hall, carpenter for DxRG boards here at 254 S. 10 <sup>th</sup> (1323 Lipan) [no Frank H. Hall in 1881 directory.] Harry C. Arnold (no occupation) also boards here this year.			
1884: William W. Hall, en	gineer, U.P. Ry, r 254 S. 10 <sup>th</sup> (1323 I	Lipan) [1883: W.W. Hall, lis	ted as engineer, DxRG, no residence.]
In 1885 William W. Hall m	noved to 292 S. 10 <sup>th</sup> (1227 Lipan) and	d in 1887, William W. Hall,	engineer, moved to 1103 S. 10 <sup>th</sup> (Lipan)
In 1886, Edward J. Copeland is listed as the resident.			
21. Attachments (Historic photos, newspaper articles, other information that is important to this property's history)?  ☐ Yes ☐ No If yes, please list and describe attachments and sources:			
REVIEW BOX - TO BE	COMPLETED BY LANDMARK PR	ESERVATION STAFF – PL	EASE DO NOT REMOVE THIS BOX:
Checked by:	Date:		
Summary of Information			



Photo: East elevation

### **IDENTIFICATION:**

1. District Name: La Alma Lincoln Park Historic Cultural District

2. Building/Structure Street Address: 1331 Lipan

3. Date of Construction 1888 Source (If different from assessor):

## **ARCHITECTURAL - PRIMARY:**

4. Architectural Style/Building type (Ex. Victorian/Residence): Italianate

5. Primary Exterior Wall Material(s): Brick6: Primary Exterior Roof Material(s): Asphalt

- 7. General Architectural Description (Briefly describe property as it exists today, including no. of stories, size, window types and materials, condition, and special design features, such as towers or bay windows): Two stories, 1530 sqft., flat roof, no eaves, new windows, decorative corbel
- 7a. Distinctive Features: Decorotive cornice, brickwork, decorative window surrounds
- 8: Construction History (Dates of major additions, alterations, demolitions): No major additions; 1<sup>st</sup> story window sills of damaged sandstone parged; painted brick; windows replaced Source (If known):
- 9: Landscape or Special Setting Features (Include historic and non-historic features, such as location facing onto parkway, fences, changes to front yard slope, etc.): tree lawn, concrete walkway 2-step up from public walk, 3' wrought iron fence along east & north property lines
- 10: Associated existing buildings, features, or objects (Such as accessory structures, garages, etc.), including approximate dates of construction if known: Detached garage

### **RECORDING INFORMATION:**

**11. Date Form Completed**: **12. Completed by**: Fairhill & Co.

HISTORICAL:			
13. Architect (If known):		Source (If known):	
14. Builder/Contractor (If known):		Source (If known):	
15. Original Owner:		Source (If known):	
16. Original/Historic Uses:	Residence		
17: Current Use:	Residence		
18. Historic Building/Structure Na	me (Typically first owner/	occupant):	
19. Owner name and address (If d	ifferent from street addre	ss):	
20: Historical background (Describ	e briefly history of proper	ty, important occupants, historic events, etc.):	
Included in West Side National Reg	gister Historic District		
The 1975 National Register Nomina stones and an elaborate cornice and		ce as "Brick bay-front "townhouse" with window arches that have key	
21. Attachments (Historic photos	, newspaper articles, othe	r information that is important to this property's history)?	
If yes, please list and describe atta	achments and sources:		
REVIEW BOX - TO BE COMPL	ETED BY LANDMARK PR	ESERVATION STAFF – PLEASE DO NOT REMOVE THIS BOX:	
Checked by:	Date:		
Summary of Information Update	d on Form:		



**Photo: East elevation** 

### **IDENTIFICATION:**

- 1. District Name: La Alma Lincoln Park Historic Cultural District
- 2. Building/Structure Street Address: 1353 Lipan

3. Date of Construction: 1875 Source (If different from assessor):

## **ARCHITECTURAL - PRIMARY:**

- 4. Architectural Style/Building type (Ex. Victorian/Residence): Cottage
- 5. Primary Exterior Wall Material(s): Brick6: Primary Exterior Roof Material(s): Asphalt
- **7. General Architectural Description:** 1 story, 877 sqft., front gable, overhanging eaves. Partial modified roof line to hip form, 1/1 double-hung vinyl sash, segmental arch with molded brick & stone sills. Partial-width front porch with stuccoed piers & solid balustrade.
- 7a. Distinctive Features: Decorative header above window, string courses
- **8: Construction History (Dates of major additions, alterations, demolitions):** Roof line altered to hip roof masking front gable; painted masonry; windows replaced. **Source (If known):**
- 9: Landscape or Special Setting Features (Include historic and non-historic features, such as location facing onto parkway, fences, changes to front yard slope, etc.): Sanstone walkway flush with sidewalk; 3' wrought iron fence along front & north property lines.
- 10: Associated existing buildings, features, or objects (Such as accessory structures, garages, etc.), including approximate dates of construction if known: Detached garage

### **RECORDING INFORMATION:**

**11. Date Form Completed**: March 2018 **12. Completed by**: Fairhill & Co.

HISTORICAL: 13. Architect (If known): 14. Builder/Contractor (If known):	Source (If known): Source (If known):	
L5. Original Owner: L6. Original/Historic Uses: Residence L7: Current Use: Residence	Source (If known):	
18. Historic Building/Structure Name (Typically first owner/	occupant):	
9. Owner name and address (If different from street addre	ess):	
CROSBY, JENNIFER L	L 34 BLK 10 HUNTS ADD	
20: Historical background (Describe briefly history of propers 1353 So. Tenth listed in the 1887 City Directory but in the		
A Gustave Groskreutz was listed at 1355 So. Tenth on the o iquors, ${\bf r}$ 1353 ${\bf s}$ 10th	only lot that could be addressed as 1353. In 1888, James M. Collins,	
1889: Erastus De Wolf moved here from 1258 S. 9 <sup>th</sup> (Mariposa) after residing with the Backensto family in 1888. He was a clerk in the advertising department for the D.T. & Ft. Worth RR, r 1353 S. 10th		
21. Attachments (Historic photos, newspaper articles, other information that is important to this property's history)? ☐ Yes ☐No f yes, please list and describe attachments and sources:		
REVIEW BOX - TO BE COMPLETED BY LANDMARK PR	RESERVATION STAFF – PLEASE DO NOT REMOVE THIS BOX:	
Checked by: Date: Summary of Information Updated on Form:		







Photo: View North east of north elevation

### **IDENTIFICATION:**

1. District Name: La Alma Lincoln Park Historic Cultural District

2. Building/Structure Street Address: 1371 Lipan

3. Date of Construction: 1885 Source (If different from assessor):

### **ARCHITECTURAL - PRIMARY:**

4. Architectural Style/Building type (Ex. Victorian/Residence): Front Gable (with alterations)

**5. Primary Exterior Wall Material(s):** Wood, vinyl cladding

6: Primary Exterior Roof Material(s): Asphalt

- 7. General Architectural Description (Briefly describe property as it exists today, including no. of stories, size, window types and materials, condition, and special design features, such as towers or bay windows): 1 ½ story, 900 sqft., front gable, overhanging eaves; east elevation 1<sup>st</sup> story has vinyl double-casement, 8 by, 8 window with shutters & 2<sup>nd</sup> story has horizontal, 6/6 double-hung vinyl window. North elevation has two vinyl slider windows; Partial gable-roof projecting porch over off-center entrance supported by square wood piers on concrete pad & steps; rear shed roofed addition
- **8: Construction History (Dates of major additions, alterations, demolitions):** Shed roof addition to rear, vinyl cladding, remodeled front elevation, new windows. Non-contributing because too many changes have occurred to the original structure, which does not add to the historic integrity of the neighborhood.

Source (If known):

- 9: Landscape or Special Setting Features (Include historic and non-historic features, such as location facing onto parkway, fences, changes to front yard slope, etc.): Concrete walkway flush with sidewalk, 3' wrought iron fence along sidewalk & 6' chainlink along north property line & 3' chainlink along south property line.
- 10: Associated existing buildings, features, or objects (Such as accessory structures, garages, etc.), including approximate dates of construction if known: Detached garage

### **RECORDING INFORMATION:**

**11. Date Form Completed**: March 2018 **12. Completed by**: Fairhill & Co.

HISTORICAL:	
13. Architect (If known):	Source (If known):
14. Builder/Contractor (If known):	Source (If known):
15. Original Owner:	Source (If known):
16. Original/Historic Uses: Residence	
17: Current Use: Residence	
18. Historic Building/Structure Name (Typically first	t owner/occupant):
19. Owner name and address (If different from stre	eet address):
DELGANEY SHOP LLC	
1560 BLAKE ST 801	L 38 BLK 10 HUNTS ADD
DENVER, CO 80202-5996	
	n Map but no listing is given in the 1887 City Directory.
21. Attachments (Historic photos, newspaper artic ☐ Yes ☒No	cles, other information that is important to this property's history)?
If yes, please list and describe attachments and sou	urces:
REVIEW BOX - TO BE COMPLETED BY LANDIN	MARK PRESERVATION STAFF – PLEASE DO NOT REMOVE THIS BOX:
Checked by:	Date:
Summary of Information Updated on Form:	





Address: 1009 N LIPAN ST	Contributing: ⊠Yes □No
Name (if known):	Style/Type: Terrace duplex
Construction Date: 1900	Accessory structures: no

Additional Information: Building Material: brick. Building use: APT W/3 UNITS

Distinctive Features: Stepped brick cornice, porch with gingerbread detail, columns, arched window openings





Address: 1014 N LIPAN ST -1016	Contributing: ⊠Yes □No
Name (if known):	Style/Type: Italianate
Construction Date: 1910	Accessory structures: no

Additional Information: Building Material: brick. Building use: SINGLE FAMILY

The original Italianate building has been altered within the period of significance with a projecting porch consturcted shortly after 1910, with a later enclosure of the porch, and a 2<sup>nd</sup> story porch above.

Distinctive Features: Stepped brick cornice





Address: 1017 -1021 N LIPAN ST	Contributing: ⊠Yes □No
Name (if known):	Style/Type: Terrace with Gambrel roof addition
Construction Date: 1906	Accessory structures: yes (noncontributing)

Additional Information: Building Material: brick. Building use: ROWHOUSE Row house Terrace form with a later Gambrel roof addition, built within the period of significance.

Distinctive Features: Cornice returns, porch with gingerbread detail, columns, decorative shingles, arched window openings









Additional Information: Building Material: vinyl siding. Building use: APT W/2 UNITS

The original Italianate building has been altered within the period of significance with a vinyl siding and a second story porch.

Distinctive Features: Overhanging eaves, door transom, tall narrow window openings





Additional Information: Building Material: stucco. Building use: SINGLE FAMILY

Distinctive Features: Cornice returns





Additional Information: Building Material: Wood siding. Building use: APT W/2 UNITS Original structure was built in 1885, while the original Italianate detail including window openings and porch.

Distinctive Features: Overhanging eaves, door transom, tall narrow window openings





Additional Information: Building Material: brick. Building use: SINGLE FAMILY

Distinctive Features: Cornice returns





Additional Information: Building Material: stucco. Building use: SINGLE FAMILY Most of the original structure exists, although the projecting porch may have been altered within of period of significance along with the projecting bay window next to the entry.

Distinctive Features: Eave brackets, front façade bay window





Construction Date: 1890 Accessory structures: yes (noncontributing)

Additional Information: Building Material: brick. Building use: SINGLE FAMILY

Distinctive Features: Decorative window hoods, Craftsman porch





Construction Date: 1886 Accessory structures: no Additional Information: Building Material: brick. Building use: SINGLE FAMILY

Distinctive Features: Eave brackets





Address: 1042 N LIPAN ST	Contributing: ⊠Yes □No
Name (if known):	Style/Type: Queen Anne Cottage
Construction Date: circa 1894-95	Accessory structures: detached garage
	(noncontributing)
A LEG LL C C B DE BA C LL L	

Additional Information: Building Material: brick. Building use: SINGLE FAMILY

Distinctive Features: Sunburst, door transom, stone header and sill on gable face window, decorative fence with integrated planter

## **Historical Background:**

The home at 1042 Lipan is in the Hunt's Addition subdivision, block 22, Lot 10. The assessor date is listed as 1890, but Sanborn maps do not show it in 1890 so it is possible it was built a year or two later. No building permit could be located, so we do not know the architect and could not identify the original owner with this level of research. Homes in adjacent lots were built in the 1890s and ranged about \$2200-\$2400 at the time. At the time of construction Lipan St. was known as S. 10<sup>th</sup> Street, and therefore the original address was 1042 S. 10<sup>th</sup> Street. In the early years the property was sold with lot 9 next door. Ownership can be traced back to 1896 as follows:



#### 1042 N LIPAN ST Continued:

#### Lots 9&10 Elizabeth and Henry Bowman purchased 5/14/1896

Based on census records and Henry's will from 1908, the Bowmans were not married but brother and sister in-law. They were both from England. Henry (aka Harry) was a miner, and it appears that both lots 9 & 10 were valued at \$1400 in his will to Elizabeth. Henry was born around 1842 and Elizabeth c. 1855. The 1900 census lists them both living at 1042 Lipan (then S. 10<sup>th</sup> St) and indicates that Elizabeth was widowed. Henry died in 1908 and Elizabeth married fellow Englishman Robert Brayton in 1911 in Denver.

#### Lots 9&10 Robert Brayton inherited 3/31/1916

Elizabeth Bowman Brayton's died 1915 at her home at 1042 Lipan. She left the property to her husband Robert. It is unknown what his occupation was, but he likely didn't reside in the residence after this, as census records and city directories show him living at 1533 Fillmore with his sister, also named Elizabeth Brayton. Robert died in 1925 and willed the house to Elizabeth Brayton (sister).

#### Lots 9&10 Elizabeth Brayton inherited 5/14/1925

Elizabeth continued living on Fillmore and rented the Lipan house out. During the 1920s the home was likely split into rented rooms, as several residents appear on city directories. Residents included:

- -Al Bailey, 1922
- -Vern Carroll, Fireman, 1923
- -Anne Genty, 1923
- -Minnie Hunsburer, 1928
- -Alf and Carrie Williams late 1920s, and Grace Williams in 1929 who posted an advert for her lost dog

Elizabeth Brayton died in 1936 and the two lots were sold to William Maxham on 1/28/1937 but then split up and sold separately the same day.

#### Lot 10 Clarence and Bertha Sandidge 1/28/1937

#### Lot 10 Kenneth S. and Elaine M. Benson 12/28/1937

The Bensons owned the home for 12 years and appeared to have resided there. The 1940 census showed they lived there with their 8-year old daughter. Just a couple of years earlier in 1935 they were living just a couple doors down at 1052 Lipan, although it is possible this is a typo in the city directory and the family had, in fact, been renting the 1042 Lipan before purchasing it. In the 1940 census Kenneth was listed in the census as a "cookkeeping machine driver", and Elaine did not have an occupation listed.

#### Lot 10 James H. Pierce 3/28/1949 and William F. Vortmeier 4/21/1949

William Vortmeier resided in the home until 1953

#### Lot 10 Harold F. Jordan and Clara Jordan 4/17/1953 and again 3/3/1970

The Jordans owned the property twice, first in the 1950s and again for a couple of years in the 1970s. For at least the latter part of their ownership they resided elsewhere and likely rented the house out. Harold was listed in city directories as a mechanic for the Denver & Rio Grande Railroad



#### 1042 N LIPAN ST Continued:

#### Lot 10 Ludwig and Marie (Marion) Huegel 5/28/1964

The Huegels resided in the home through most of the 1960s and Ludwig was listed in city directories as a laborer for Colorado Fur & Tanning. They sold to the Jordans in 1970

### Lot 10 Leslie J. and Gladys L. Kalanquin

The Kalanquins were from Wisconsin and resided at 1423 Lipan. Leslie was listed in his early life as a salesman, and later was a self-employed remodel contractor and involved in real estate. 1042 was likely an investment property for them. They owned the home until 1992.

# Recent Ownership:

Lot 10 Mary Jane Riesecker 1992-1995

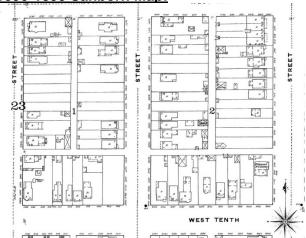
Lot 10 Charles McKinivan 1995-1998

Lot 10 Shane Carver 1998

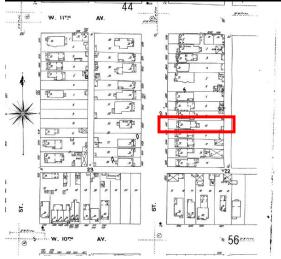
Lot 10 Melinda R. Talcott 1998-2016

Lot 10 2016-Current Stephanie Strum & Scott Tuttle

#### 1890-1893 Sanborn Map:



#### 1903 Sanborn Map (red outline is lot 10):








Address: 1043 N LIPAN ST	Contributing: ⊠Yes □No
Name (if known):	Style/Type: Queen Anne with Craftsman details
Construction Date: 1887	Accessory structures: yes (noncontributing)

Additional Information: Building Material: brick. Building use: SINGLE FAMILY Most of the original structure exists, although some alterations have occurred over the time including a side dormer addition and a small projecting side addition.

Distinctive Features: Cornice returns, eave brackets, decorative gable face window, in wall chimney, Craftsman porch






Address: 1044 N LIPAN ST	Contributing: ⊠Yes □No
Name (if known):	Style/Type: Italianate Cottage with Craftsman detials
Construction Date: 1890	Accessory structures: no
LATER THE R. B. T. P. A. C. C. L. C. L.	D TE OINOLE EARMEN

Additional Information: Building Material: brick. Building use: SINGLE FAMILY

Distinctive Features: Decorative window hoods, Craftsman porch





Address: 1048 N LIPAN ST	Contributing: ⊠Yes □No
Name (if known):	Style/Type: Italianate
Construction Date: 1891	Accessory structures: no
Additional Information: Duilding Material: brief	2 four wood ciding Duilding upo: CINCLE EAMILY

Additional Information: Building Material: brick & faux wood siding. Building use: SINGLE FAMILY Most of the original structure still exits with a projecting two-story entry.

Distinctive Features: Cornice, character windows including arched openings and divided lights, stone window headers and sills






Address: 1049 N LIPAN ST	Contributing: ⊠Yes □No
Name (if known):	Style/Type: Queen Anne Cottage
Construction Date: 1900	Accessory structures: yes (noncontributing)
A LEG LIC C BULL BACK LILLS	L D III ONLOLE EARMLY

Additional Information: Building Material: brick. Building use: SINGLE FAMILY

Distinctive Features: Gingerbread porches, vergeboards with sunburst, stone header and sill on gable face window





Address: 1052 N LIPAN ST	Contributing: ⊠Yes □No
Name (if known):	Style/Type: Front Gable
Construction Date: 1885	Accessory structures: no
Additional Information: Building Material: brick	Building use: SINGLE FAMILY

Distinctive Features: Segmental arch opening in gable face





	The state of the s
Address: 1055 N LIPAN ST	Contributing: ⊠Yes □No
Name (if known):	Style/Type: Queen Anne Cottage
Construction Date: 1898	Accessory structures: yes (noncontributing)

Additional Information: Building Material: brick. Building use: SINGLE FAMILY

Distinctive Features: Sunburst, eave brackets, gingerbread porch columns, stone header and sill on windows





Address: 1059 N LIPAN ST	Contributing: ⊠Yes □No
Name (if known):	Style/Type: Italianate Cottage
Construction Date: 1885	Accessory structures: no

Additional Information: Building Material: stucco. Building use: SINGLE FAMILY

Distinctive Features: Eave brackets, front façade bay window, arched window in gable face, porch columns, stone windowsills, door transom

The original address was 1059 S. 10th Street.

<u>Year</u>	<u>Owner</u>
bef. 1887	George W. Thatcher
1887	Thomas F. and Mary C. Carroll (owned lots 32, 33)
1931	Thomas F. Carroll (owned lots 32, 33)
1935	Walter P. and Alvina D. Rutger (owned lots 32, 33)
1955	Walter P. Rutger (owned lots 32, 33)
1968	United Housing Development Corp. (owned lots 32, 33)
1969	John Prieto Sr. & Helen R. Prieto (lot 33 only)

Thomas F. Carroll, owner of 1059 Lipan in 1887, was born in Amboy, Illinois, and came to Denver as a young man. He was a member of the pioneer hook and ladder company from 1876-1881. He continued volunteering at the fire department, and for sixty years he



was the treasurer of the Veteran Volunteer Firemen's association. While living at 1059 Lipan Carroll took a paid position in the City's Public School system until 1924 when he retired. He died in his home in September 1934, and was buried in Riverside cemetery (Denver Post, Oct. 1, 1934).

John and Helen Prieto bought the property from the United Housing Development Corporation in 1969. Prior to their purchase, the property also included the lot to the south. John was a veteran of WWII and purchased the house with his VHA loan. John and Helen's daughter Cathy Prieto currently owns the house in 2021. Cathy and Helen were very active in the Chicano Movement through a variety of ways including protesting police brutality at the Denver Capitol. They also volunteered at the Auraria Community Center, helping with the day care and early education programs. Helen volunteered throughout the community translating for Hispanic community members that did not speak English in a variety of capacities. Cathy walked out during the West High Blowouts, and marched to Lincoln Park in March 1969. Cathy continued to support the Movement through her involvement in the Brown Berets, as well as marching in protests in Denver and L.A. with Caesar Chavez. Helen was a bi-lingual teacher at Baker elementary and worked as an LPN at the Little Sisters of the Poor. Cathy raised her family here as well, while working at Denver Health as a surgical technician.





Address: 1060 N LIPAN ST	Contributing: ⊠Yes □No
Name (if known):	Style/Type: Queen Anne (with additions)
Construction Date: 1890, with	Accessory structures: yes (noncontributing)
contemporay additions and changes	

Additional Information: Building Material: stucco. Building use: SINGLE FAMILY
The building was constructed in 1890, changes have occurred during the period of signficance such as the second story porch.

Distinctive Features: Double height porch





	A STATE OF THE PROPERTY OF THE
Address: 1064 N LIPAN ST	Contributing: ⊠Yes □No
Name (if known):	Style/Type: Front Gable with Italianate details
Construction Date: 1890	Accessory structures: no

Additional Information: Building Material: stucco. Building use: SINGLE FAMILY





Address: 1065 N LIPAN ST	Contributing: ⊠Yes □No
Name (if known):	Style/Type: Italianate
Construction Date: 1885	Accessory structures: no
A LEC LLC C DUE MAILE	D TE ONIOLE EARNES

Additional Information: Building Material: stucco. Building use: SINGLE FAMILY

Distinctive Features: Decorative window hoods, eave brackets, arched openings, distinct porch

form, door transom







Address: 1066 N LIPAN ST	Contributing: □Yes ⊠No
Name (if known):	Style/Type: New construction
Construction Date: 1983	Accessory structures: no

Additional Information: Building Material: vinyl siding. Building use: SINGLE FAMILY







Address: 1070 N LIPAN ST	Contributing: □Yes ⊠No
Name (if known):	Style/Type: parking lot
Construction Date: 0	Accessory structures: no

Additional Information: Owner: SCHOOL DISTRICT NO 1. Building use: VCNT LAND R-X ZONE





Address: 1071 N LIPAN ST	Contributing: ⊠Yes □No
Name (if known):	Style/Type: Italaniate Cottage
Construction Date: 1885	Accessory structures: no
Additional Information: Building Material: brick. Building use: SINGLE FAMILY	

Distinctive Features: Eave brackets, front façade bay window, arched window in gable face, porch columns, stone windowsills, door transom






Construction Date: 1885 Accessory structures: no

Additional Information: Building Material: stucco. Building use: SINGLE FAMILY

Distinctive Features: Arched openings, door transom, stucco, decorative fence, decorative cross

bracing in gable faces





Address: 1314 N LIPAN ST	Contributing: ⊠Yes □No
Name (if known):	Style/Type: Italianate
Construction Date: 1886	Accessory structures: yes (noncontributing)

Additional Information: Building Material: Brick. Building use: SINGLE FAMILY

In 1894 Joe Donovan (an Irish Immigrant) moved to Denver with his wife (also an Irish Immigrant) and daughter to find opportunity out West. With the equivalent of an 8th grade education, he began working as a laborer at Union Pacific Railway Company, and immediately settled into a house at 1257 10th Ave (not in the district), down the block from the rowdy Buckhorn Exchange. Within a year at Union Pacific, John was made foreman. A residential building boom was filling the northern end of neighborhood with brick, single-family homes. The Donovans purchased a 5-bedroom, Italianate style house at 1314 N Lipan St.

Distinctive Features: Cornice, Gingerbread porch, arched window on ground floor, leaded glass window on second floor, string courses





Address: 1319 N LIPAN ST	Contributing: ⊠Yes □No
Name (if known):	Style/Type: Italianate Cottage
Construction Date: 1886	Accessory structures: yes (noncontributing)

Additional Information: Building Material: Brick. Building use: SINGLE FAMILY
This was the home of Paul Martinez, who helped organize and became the first president of the Lincoln Chapter of the GI Forum. Paul and his wife Delfie lived at 1319 Lipan. GI Forum members met at the Martinez residence as well as the Auraria Community Center at 1178 Mariposa. Delfie (Paul's wife) sheltered 36 people after the 1965 flood of the S. Platte, in their home.

Distinctive Features: Decorative window hoods, door transom, arched window in gable face





Address: 1322 N LIPAN ST	Contributing: ⊠Yes □No
Name (if known):	Style/Type: Queen Anne
Construction Date: 1886	Accessory structures: yes (noncontributing)

Additional Information: Building Material: Stucco. Building use: SINGLE FAMILY

Distinctive Features: Double height porch with spindle columns and railings, door transom

Into the 1970s, the descendants of Alfonso Martinez continued to take leadership positions within the community. Paul Martinez' brother, Lawrence, also grew up at 1378 Mariposa and later lived at 1324 Lipan with his wife, Ramona, a West High graduate. For six years they lived in half the duplex that was 1324-1326 Lipan (today it is likely 1322 Lipan).

Lawrence helped start and served as the President of the Colorado Chapter of the Labor Council for Latin American Advancement (LCLAA) in 1972. LCLAA was formed to gain union recognition in the workplace for Chicanos and to advocate in Congress on issues effecting families. This grassroots organization works to secure job rights and protections and gives voice to improving justice and change in Latino communities. After Lawrence and his wife, Ramona, moved out of the West Side, Ramona was elected to Denver's City Council. Eventually, she was appointed by President William Clinton to serve as an Atlarge member of the Democratic National Committee where she served for 16 years on the Hispanic Caucus, two years as its President.





Address: 1325 N LIPAN ST	Contributing: ⊠Yes □No
Name (if known):	Style/Type: Queen Anne
Construction Date: 1896	Accessory structures: yes (noncontributing)
Additional Information: Building Material: Brick. Building use: SINGLE FAMILY	

Distinctive Features: Intact porch, distinctive gable face detailing





Address: 1326 N LIPAN ST Contributing: ⊠Yes □No Name (if known): Style/Type: Terrace

Construction Date: 1885 Accessory structures: yes (noncontributing)
Additional Information: Building Material: Stucco. Building use: SINGLE FAMILY





Additional Information: Building Material: Brick. Building use: SINGLE FAMILY

Distinctive Features: Ornamental concrete block porch supports, arched window opening, gingerbread porch detailing





Additional Information: Building Material: Stucco. Building use: SINGLE FAMILY

Distinctive Features: Cornice, arched openings, door transom






Contributing: ⊠Yes □No
Style/Type: Terrace duplex
Accessory structures: yes (noncontributing)

Additional Information: Building Material: Brick. Building use: APT W/2 UNITS

Distinctive Features: Stepped parapet, Craftsman porch, arched vents with roof covering, leaded glass character windows





Accessory structures: yes (noncontributing) Construction Date: 1886

Additional Information: Building Material: Stucco. Building use: SINGLE FAMILY

Distinctive Features: Arched openings, door transom





Address: 1342 N LIPAN ST	Contributing: ⊠Yes □No
Name (if known):	Style/Type: Queen Anne Cottage
Construction Date: 1885	Accessory structures: yes (noncontributing)
Additional Information: Building Material: Stucco, Building use: SINGLE FAMILY	

Additional Information: Building Material: Stucco. Building use: SINGLE FAMILY

Distinctive Features: Arched openings, door transom





Address: 1345 N LIPAN STContributing: ⊠Yes □NoName (if known):Style/Type: Italianate CottageConstruction Date: 1886Accessory structures: no

Additional Information: Building Material: Brick. Building use: SINGLE FAMILY

Original structure had a side dormer addition

Distinctive Features: Front façade bay window, arched window in gable face, stone windowsills, decorative window hoods





Address: 1346 N LIPAN ST	Contributing: ⊠Yes □No
Name (if known):	Style/Type: Queen Anne Cottage
Construction Date: 1885	Accessory structures: yes (noncontributing)
Additional Information: Building Material: Stucco & Wood shingle. Building use: SINGLE FAMILY	

Distinctive Features: Arched openings, door transom





Address: 1349 N LIPAN ST	Contributing: ⊠Yes □No
Name (if known):	Style/Type: Front Gable
Construction Date: 1890	Accessory structures: no

Additional Information: Building Material: Brick. Building use: SINGLE FAMILY





Distinctive Features: Arched openings, dog tooth string course





Address: 1354 N LIPAN ST	Contributing: □Yes ⊠No
Name (if known):	Style/Type: New construction
Construction Date: 2001	Accessory structures: yes (noncontributing)

Additional Information: Building Material: vinyl siding. Building use: SINGLE FAMILY





Address: 1359 - 1361 N LIPAN ST	Contributing: □Yes ⊠No
Name (if known):	Style/Type: New construction
Construction Date: 2013	Accessory structures: yes (noncontributing)
Additional Information Deliation Metadali Oteana at an accompany deal addition Deliation and	

Additional Information: Building Material: Stucco, stone veneer; vinyl siding. Building use:

ROWHOUSE





Address: 1356 & 1362 N LIPAN ST	Contributing: ⊠Yes □No
Name (if known):	Style/Type: Queen Anne Cottage
Construction Date: 1885	Accessory structures: yes (noncontributing)

Additional Information: Building Material: Brick. Building use: ROWHOUSE Based on sanborn map research this structure has historically been a duplex.

Distinctive Features: Door transom, arched openings, partial width porches






Address: 1367 N LIPAN ST	Contributing: ⊠Yes □No
Name (if known):	Style/Type: Front Gable
Construction Date: 1890	Accessory structures: no

Additional Information: Building Material: Wood siding. Building use: SINGLE FAMILY Front Gable with an enclosed porch added likely within the period of significance.





Address: 1373 N LIPAN ST	Contributing: □Yes ⊠No
Name (if known):	Style/Type: Park
Construction Date: 0	Accessory structures: na
Additional Information, Jorn Martinez Family mamorial park Owner, HOLISING ALITHO	

Additional Information: Jerry Martinez Family memorial park. Owner: HOUSING AUTHORITY OF THE CITY & COUNTY OF DENVER. Building use: VCNT LAND R-X ZONE



# INVENTORY TABLE - LA ALMA LINCOLN PARK HISTORIC DISTRICT



Northwest corner of the property

Address: 1364, 1374 & 1394 Lipan St;	
1030, 1040, 1050 W 14 <sup>th</sup> Ave	Contributing: ⊠Yes □No
Name (if known):	Style/Type: Romanesque
Construction Date: 1890	Accessory structures: no

Additional Information: Building Material: painted brick. Building use: MULTI -FAMILY

The 1890 permit for this terrace lists the owner as David M. Hyman, the carpenters and builders as Down & Ashton, and the architects as Miller & Janisch. The estimated cost to build was \$24,000.

The owner, Hyman, was a financer and attorney from New York City, who made his way to Colorado in the late 19<sup>th</sup> century. He made his fortune in the early days of Colorado's mining industry, as a joint owner of the Smuggler and Durant mines near Aspen. Here's a profile we put together for Miller & Janisch for Discover Denver:

Architects Wenzel J. Janisch and J. Edwin Miller worked together for just a few years, but designed some of Denver's most notable buildings in the late 19<sup>th</sup> and early 20<sup>th</sup> century. Their work includes local landmark South Broadway Christian Church (5DV.730, 1890), the National Register-listed Tallmadge and Boyer Block (5DV.663), and the Ochiltree Block (5DV.2101.116), located in the National Register-listed Highland Park Historic District. Janisch was a native of Austria where he completed his schooling at the Academy of Architecture in Vienna. He immigrated to the United States in 1885, and practiced architecture in Chicago and Omaha before moving to Denver in 1889 and partnering with Miller, who he bought out in 1892. Miller left Denver after 1892 and Janisch after 1893.



Distinctive Features: Arched openings, stone headers, string courses, articulated corner bays, decorative cornice/parapet, decorative stone headers, door transoms, decorative porch entablature with Romanesque detail surrounds



1364 -1394 Lipan St



North façade along 14th Ave





1030 - 1050 W 14th Ave



**Photo: West elevation** 

#### **IDENTIFICATION:**

1. District Name: La Alma Lincoln Park Historic Cultural District

2. Building/Structure Street Address: 1026 Mariposa

**3. Date of Construction**: 1886 Source (If different from assessor):

## **ARCHITECTURAL - PRIMARY:**

4. Architectural Style/Building type (Ex. Victorian/Residence): Queen Anne

5. Primary Exterior Wall Material(s): Brick6: Primary Exterior Roof Material(s): Asphalt

- 7. General Architectural Description (Briefly describe property as it exists today, including no. of stories, size, window types and materials, condition, and special design features, such as towers or bay windows): 2 story, 1784 sqft., front gable, overhanging eaves, decorative vergeboard and brackets, door transom, decorative window arches, stone sills, decorative paired windows on first floor
- **7a. Distinctive Features:** Decorative vergeboard and brackets, door transom, decorative window arches, stone sills, decorative paired windows on first floor, chimeny
- 8: Construction History (Dates of major additions, alterations, demolitions): Front porch altered Source (If known):
- 9: Landscape or Special Setting Features (Include historic and non-historic features, such as location facing onto parkway, fences, changes to front yard slope, etc.): Concrete walkway flush with sidewalk
- 10: Associated existing buildings, features, or objects (Such as accessory structures, garages, etc.), including approximate dates of construction if known: Detached garage

## **RECORDING INFORMATION:**

**11. Date Form Completed**: March 2018 **12. Completed by**: Fairhill & Co.

HISTORICAL: 13. Architect (If known): 14. Builder/Contractor (If known):	Source (If known):		
<ul><li>15. Original Owner:</li><li>16. Original/Historic Uses: Residence</li><li>17: Current Use: Residence</li></ul>	Source (If known):		
18. Historic Building/Structure Name (Typically first owner/	occupant):		
19. Owner name and address (If different from street addrest TASHKIN, JONATHAN S 5971 DUNRAVEN CT GOLDEN, CO 80403-2041	ss): L 14 & S1/2 OF L 13 BLK 23 HUNTS ADD		
20: Historical background (Describe briefly history of property, important occupants, historic events, etc.):			
21. Attachments (Historic photos, newspaper articles, other information that is important to this property's history)? ☐ Yes ☐ No If yes, please list and describe attachments and sources:			
REVIEW BOX - TO BE COMPLETED BY LANDMARK PR	ESERVATION STAFF – PLEASE DO NOT REMOVE THIS BOX:		
Checked by: Date: Summary of Information Updated on Form:			



**Photo: West elevation** 

### **IDENTIFICATION:**

1. District Name: La Alma Lincoln Park Historic Cultural District

2. Building/Structure Street Address: 1034 Mariposa

3. Date of Construction: 1881 Source (If different from assessor):

# **ARCHITECTURAL - PRIMARY:**

4. Architectural Style/Building type (Ex. Victorian/Residence): Front Gable

5. Primary Exterior Wall Material(s): Stucco6: Primary Exterior Roof Material(s): Asphalt

- 7. General Architectural Description (Briefly describe property as it exists today, including no. of stories, size, window types and materials, condition, and special design features, such as towers or bay windows): 1 story, 1223 sqft.,
- 7a. Distinctive Features: door transoms
- **8: Construction History (Dates of major additions, alterations, demolitions):** Stucco added and multiple rear additions **Source (If known):**
- 9: Landscape or Special Setting Features (Include historic and non-historic features, such as location facing onto parkway, fences, changes to front yard slope, etc.): Concrete walkway flush with sidewalk
- 10: Associated existing buildings, features, or objects (Such as accessory structures, garages, etc.), including approximate dates of construction if known: Detached garage

## **RECORDING INFORMATION:**

**11. Date Form Completed**: March 2018 **12. Completed by**: Fairhill & Co.

HISTORICAL: 13. Architect (If known): 14. Builder/Contractor (If	f known):	Source (If known): Source (If known):	
15. Original Owner: 16. Original/Historic Uses 17: Current Use:	John Connor s: Residence Residence	Source (If kr	nown): Grantee Records
18. Historic Building/Stru	cture Name (Typically first owne	er/occupant): Cor	nnor
19. Owner name and add	lress (If different from street add	lress):	
CHAVEZ, RONALD J.	AMES	L 12 & N1/2 OF L HUNTS ADD	13 BLK 23
On November 11, 1881, J	d (Describe briefly history of propontion of propontion Connor purchased these lots ling is depicted on the 1887 City	. The 1887 City Directory	nts, historic events, etc.): y lists John Connor, a policeman, living at this
21. Attachments (Historic photos, newspaper articles, other information that is important to this property's history)?  ☐ Yes ☐ No If yes, please list and describe attachments and sources:			
REVIEW BOX - TO BE	COMPLETED BY LANDMARK	PRESERVATION STAFF	– PLEASE DO NOT REMOVE THIS BOX:
Checked by: Summary of Information	Daten Updated on Form:	e:	



Photo: West elevation

#### **IDENTIFICATION:**

- 1. District Name: La Alma Lincoln Park Historic Cultural District
- 2. Building/Structure Street Address: 1062 Mariposa

3. Date of Construction: 1884 Source (If different from assessor):

## **ARCHITECTURAL - PRIMARY:**

- 4. Architectural Style/Building type (Ex. Victorian/Residence): Italianate Cottage
- 5. Primary Exterior Wall Material(s): Wood6: Primary Exterior Roof Material(s): Asphalt
- 7. General Architectural Description (Briefly describe property as it exists today, including no. of stories, size, window types and materials, condition, and special design features, such as towers or bay windows: 1-story, 764 sqft., front gable, door transoms
- 7a. Distinctive Features: door transoms
- 8: Construction History (Dates of major additions, alterations, demolitions): Porch roof altered, rear additions
  Source (If known): 5DV6116, 1999
- 9: Landscape or Special Setting Features (Include historic and non-historic features, such as location facing onto parkway, fences, changes to front yard slope, etc.): Concrete walkway flush with sidewalk
- 10: Associated existing buildings, features, or objects (Such as accessory structures, garages, etc.), including approximate dates of construction if known: Detached garage

## **RECORDING INFORMATION:**

**11. Date Form Completed**: March 2018 **12. Completed by**: Fairhill & Co.

13. Architect (If known): 14. Builder/Contractor (If I	known):	Source (If know	
16. Original/Historic Uses:	Commodore P. Harris Residence Residence		Source (If known):
18. Historic Building/Struct	ture Name (Typically first owner/o	occupant):	Harris
19. Owner name and addre	ess (If different from street addre	ss):	
10262 MONTEREY ON NORTHGLENN, CO		L 5 BI	LK 23 HUNTS ADD
_	(Describe briefly history of proper by Alexander Cameron Hunt (4 <sup>th</sup> T		
Commodore P. Harris, an engineer is listed in the 1887 City Directory as living here. The 1887 Robinson map depicts an L-shaped wood frame structure on this lot. In 1893, the city directory lists Edward J. O'Connor, a brakeman for the Union Pacific Railroad, as the home's occupant. In 1924, this was the home of Clarence G. and Laura A. Wells. Mr. Wells was an upholsterer. George and Lena Knaub lived here in 1940.			
In 1945, Francis Montez, the widow of Joseph, was the property's owner and resident through at least 1999.			
21. Attachments (Historic photos, newspaper articles, other information that is important to this property's history)?  ☐ Yes  If yes, please list and describe attachments and sources: 5DV6116, 1999			
REVIEW BOX - TO BE O	COMPLETED BY LANDMARK PR	FSFRVATION ST	AFF – PLEASE DO NOT REMOVE THIS BOX:
Checked by: Summary of Information	Date:		TENDE DO NOT REMOVE THIS BOX.

**HISTORICAL:** 



**Photo: West elevation** 

### **IDENTIFICATION:**

1. District Name: La Alma Lincoln Park Historic Cultural District

2. Building/Structure Street Address: 1070 Mariposa

3. Date of Construction: 1882 Source (If different from assessor):

## **ARCHITECTURAL - PRIMARY:**

4. Architectural Style/Building type (Ex. Victorian/Residence): Italianate Cottage

5. Primary Exterior Wall Material(s): Stucco6: Primary Exterior Roof Material(s): Asphalt

- 7. General Architectural Description (Briefly describe property as it exists today, including no. of stories, size, window types and materials, condition, and special design features, such as towers or bay windows): 1 story, 1073 sqft. front gable, overhanging eaves, arched openings, decorative window hoods, door transom
- 7a. Distinctive Features: Arched openings, decorative window hoods, door transom
- 8: Construction History (Dates of major additions, alterations, demolitions): Stucco added, rear addition Source (If known): 5DV 4913,
- 9: Landscape or Special Setting Features (Include historic and non-historic features, such as location facing onto parkway, fences, changes to front yard slope, etc.): Concrete walkway
- 10: Associated existing buildings, features, or objects (Such as accessory structures, garages, etc.), including approximate dates of construction if known: Detached garage

## **RECORDING INFORMATION:**

**11. Date Form Completed**: March 2018 **12. Completed by**: Fairhill & Co.

HISTORICAL:  13. Architect (If known):  14. Builder/Contractor (If known)		Source (If known): Source (If known):
16. Original/Historic Uses: Re	a M. Harris esidence sidence	Source (If known): Grantee Records 1882
18. Historic Building/Structur	e Name (Typically first owner/o	ccupant): Harris
19. Owner name and address	(If different from street address	5):
VIGIL,MANUEL J &	: PALMA	L 3 BLK 23 HUNTS ADD
<ul> <li>20: Historical background (Describe briefly history of property, important occupants, historic events, etc.):</li> <li>The lot was initially owned by Alexander Cameron Hunt (4<sup>th</sup> Territorial Governor) beginning in the 1860s. See 1076 Mariposa.</li> <li>Ellla M. Harris purchased lots 1-3 of Block 23 October 1882. It appears that Ella and her husband Minarrh lived here from 1882 until the late 1880s. They then moved one house north to what is now addressed as 1076 Mariposa.</li> <li>The 1887 Directory lists Minarrh M. Harris, a machine hand, living at 1070 S. Ninth.</li> <li>In 1945, Peter J. and Catherine J. Eberly were renters here. Manuel and Palma Vigil have been the owners since before 1999.</li> <li>21. Attachments (Historic photos, newspaper articles, other information that is important to this property's history)?</li> </ul>		
☐ Yes If yes, please list and describe	e attachments and sources:	5DV 4913, 1999
REVIEW BOX - TO BE CO	MPLETED BY LANDMARK PRE	SERVATION STAFF – PLEASE DO NOT REMOVE THIS BOX:
Checked by: Summary of Information Up	Date: odated on Form:	



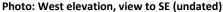




Photo: West elevation, 2017

### **IDENTIFICATION:**

1. District Name: La Alma Lincoln Park Historic Cultural District

2. Building/Structure Street Address: 1076 Mariposa

3. Date of Construction: 1887 Source (If different from assessor):

### **ARCHITECTURAL - PRIMARY:**

4. Architectural Style/Building type (Ex. Victorian/Residence): Queen Anne Cottage

5. Primary Exterior Wall Material(s): Brick6: Primary Exterior Roof Material(s): Asphalt

- 7. General Architectural Description (Briefly describe property as it exists today, including no. of stories, size, window types and materials, condition, and special design features, such as towers or bay windows): 1 story, 1400 sqft, flat-topped hip roof with projecting front gable with elaborate Eastlake bargeboard. Projecting hip roof partial width front porch with pediment over the entrance, spindled frieze and spindle supports with brackets on concrete base. Recessed windowd opening on west slope of hip roof with vinyl slider style window sash. On lst sotry, side-by-side replacement, 1/1 double-hung vinyl sash windows with new brick sills and decorative hoods of incised Eastlake ornamentation. There are two brick projecting bays: on the west (main) façade is a squared bay with pedimented gable roof sited south of the entrance and on the south façade is a round brick bay under the roof eaves with segmental arched windows. Elaborate Eastlake ornamentation embellishes barge boards and under eaves on all facades.
- **7a. Distinctive Features**: Front porch, elaborate bargeboard, door transom and side lites, arched openings, decorative window hoods, string courses
- **8: Construction History:** In 1891, a one-story brick rear addition was constructed. Prior to 1999, a recessed second-story window was added in the hipped roof of the west (main) façade but determined to "not substantially impair the structure's integrity" per undated State inventory form. At an unknown date, the original sandstone windows sills were replaced with brick, the original chimney height has been lowered and the front door and sidelight were replaced per State inventory form. After 2001, the west façade's twooriginal tall, narrow, wood, 12/12 light, double-hung sash windows replaced. Top row of upper sashes had colored lights. Cast iron fencing along porch roof ridge line removed per undated State inventory form.

**Source:** 5DV 2107, 2001

- **9:** Landscape or Special Setting Features: Concrete walkway flush with sidewalk; 3' wood flat slate picket fence surrounding yard; between 1999 and 2001, a 3' chain-link fence was replaced with an unpainted, wood-slate, 4' fence along perimeter. Current fencing at perimeter is 4', painted picket-fence. Flanking north and south facades are painted, wood, 6' fencing sited a few feet east of west façade.
- 10: Associated existing buildings, features, or objects: Detached garage

RECORDING INFORMATION 11. Date Form Completed	<del></del>	. Completed by: F	Fairhill & Co.	
CONTRIBUTING STAT	US (Check one only):	<b>⊠</b> CONTRIBUT	ING	□ NON-CONTRIBUTING
HISTORICAL: 13. Architect (If known): 14. Builder/Contractor (I	f known):	Source (If kn Source (If kn	-	
15. Original Owner: 16. Original/Historic Uses 17: Current Use:	Ella M. Harris s: Residence Residence	Source: Gran	ntee Records	October 25, 1882/November 4, 1882
18. Historic Building/Stru	cture Name (Typically first ow	ner/occupant):	Harris	
19. Owner name and add	lress (If different from street a	address):		
SHAPIRO,SARA EL	IZABETH		EXC REAL	R 45FT BLK
20: Historical background (Describe briefly history of property, important occupants, historic events, etc.): In October 1882, The lot was initially owned by Alexander Cameron Hunt (4 <sup>th</sup> Territorial Governor) beginning in the 1860s. Ellla M. Harris purchased lots 1-3 of Block 23. The 1887 Directory lists Richard B. Hind living at 1078 S. 9 <sup>th</sup> , currently addressed as 1076 Mariposa. Mr. Hind worked as a fireman for the Denver & Rio Grande Railway. The 1887 Robinson map depicts a large masonry dwelling on these lots with a masonry structure at the rear of lot 1. [By 1888, Richard Hind had moved to 1018 S. 9 <sup>th</sup> (Mariposa) now demolished.] In 1891, a one-story brick rear addition was constructed by the owner Minarrh Harris. He is listed in the 1893 City Directory working as a machine hand for the Union Pacific Railroad. Mrs. Jane Marion is also listed as living at this address in1893. Minarrh's widow, Mrs. Ella M. Harris, was listed living here through October 1940, when the property was sold.				
21. Attachments (Historic photos, newspaper articles, other information that is important to this property's history)?  ☐ Yes ☐ No If yes, please list and describe attachments and sources: 5DV 2107, 2001				
REVIEW BOX - TO BE	COMPLETED BY LANDMAR	K PRESERVATION	N STAFF – PL	LEASE DO NOT REMOVE THIS BOX:
Checked by: Summary of Information		ate:		



**Photo: West elevation** 

### **IDENTIFICATION:**

1. District Name: La Alma Lincoln Park Historic Cultural District

2. Building/Structure Street Address: 1110 Mariposa

3. Date of Construction: 1890 Source (If different from assessor):

## **ARCHITECTURAL - PRIMARY:**

4. Architectural Style/Building type (Ex. Victorian/Residence): Queen Anne

5. Primary Exterior Wall Material(s): Brick6: Primary Exterior Roof Material(s): Asphalt

- **7. General Architectural Description:** 1 story, 1014 sqft., two overlapping front gables, one with original paneled verge board with arched cutouts. Gable faces have fishscale shingles and sections of paneled painted wood. Original parlor window opening converted to entrance with unpainted brick surround and stuccoed facade. Lowest projecting gable is enclosed with a quartet of tall, narrow, 1/1 double-hung vinyl windows on west façade. Front gable has new small single light window surrounded with wood pilasters and entablature. Foundation is painted large blocks of coursed rock-faced stone with some covered by concrete.
- 7a. Distinctive Features: Decorative gable ends
- **8: Construction History:** Masonry painted; front porch enclosed (Historic). Parlor window with stone sill removed & opening converted to entrance since 1999, façade stuccoed. Decorative elements removed include verge board from two of three gables, sunburst gable ornament on upper gable and spindle gable ornament on lower gable. **Source (If known):** 5DV2918, 1999
- 9: Landscape or Special Setting Features (Include historic and non-historic features, such as location facing onto parkway, fences, changes to front yard slope, etc.): Concrete walkway flush with sidewalk, yard surrounded by new 3' wrought iron fence.
- 10: Associated existing buildings, features, or objects (Such as accessory structures, garages, etc.), including approximate dates of construction if known: Detached garage

### **RECORDING INFORMATION:**

**11. Date Form Completed**: March 2018 **12. Completed by**: Fairhill & Co.

HISTORICAL:	
13. Architect (If known):	Source (If known):
14. Builder/Contractor (If known):	Source (If known):
	,
15. Original Owner:	Source (If known):
16. Original/Historic Uses: Residence	· · ·
17: Current Use: Residence	
18. Historic Building/Structure Name (Typicall	y first owner/occupant): Sleath/Robtoay
19. Owner name and address (If different fron	n street address):
BAER, PETER	L 18 & N 5 FT OF 19 BLK 18
BAER, SHARON	HUNTS ADD
DAER, SHARON	HUNTS ADD
The lot was initially owned by Alexander Camer	story of property, important occupants, historic events, etc.): ron Hunt (4 <sup>th</sup> Territorial Governor) beginning in the 1860s. In 1890, the city cing school at 1415 Larimer, as the resident of 1110 s 9 <sup>th</sup> (Mariposa). No listing for 90.
	d as the resident here after living elsewhere in previous years. In 1893, the city g as a motorman for the Denver Tramway Company.
In 1924, this was the home of Peter A. and Chr	ristina Robtoay who lived here at least through 1945.
21. Attachments (Historic photos, newspaper ☐ Yes	articles, other information that is important to this property's history)?
If yes, please list and describe attachments an	nd sources: Colorado State Inventory Form #5DV 2918, 1999
REVIEW BOX - TO BE COMPLETED BY LA	NDMARK PRESERVATION STAFF – PLEASE DO NOT REMOVE THIS BOX:
Checked by: Summary of Information Updated on Form:	Date:



**Photo: West elevation** 

### **IDENTIFICATION:**

1. District Name: La Alma Lincoln Park Historic Cultural District

2. Building/Structure Street Address: 1110 Mariposa

3. Date of Construction: 1890 Source (If different from assessor):

## **ARCHITECTURAL - PRIMARY:**

4. Architectural Style/Building type (Ex. Victorian/Residence): Queen Anne

5. Primary Exterior Wall Material(s): Brick6: Primary Exterior Roof Material(s): Asphalt

- **7. General Architectural Description:** 1 story, 1014 sqft., two overlapping front gables, one with original paneled verge board with arched cutouts. Gable faces have fishscale shingles and sections of paneled painted wood. Original parlor window opening converted to entrance with unpainted brick surround and stuccoed facade. Lowest projecting gable is enclosed with a quartet of tall, narrow, 1/1 double-hung vinyl windows on west façade. Front gable has new small single light window surrounded with wood pilasters and entablature. Foundation is painted large blocks of coursed rock-faced stone with some covered by concrete.
- **7a. Distinctive Features:** Decorative gable ends
- **8: Construction History:** Masonry painted; front porch enclosed (Historic). Parlor window with stone sill removed & opening converted to entrance since 1999, façade stuccoed. Decorative elements removed include verge board from two of three gables, sunburst gable ornament on upper gable and spindle gable ornament on lower gable. **Source (If known):** 5DV2918, 1999
- 9: Landscape or Special Setting Features (Include historic and non-historic features, such as location facing onto parkway, fences, changes to front yard slope, etc.): Concrete walkway flush with sidewalk, yard surrounded by new 3' wrought iron fence.
- 10: Associated existing buildings, features, or objects (Such as accessory structures, garages, etc.), including approximate dates of construction if known: Detached garage

## **RECORDING INFORMATION:**

**11. Date Form Completed**: March 2018 **12. Completed by**: Fairhill & Co.

HISTORICAL: 13. Architect (If known): 14. Builder/Contractor (If known):	Source (If known): Source (If known):
<ul><li>15. Original Owner:</li><li>16. Original/Historic Uses: Residence</li><li>17: Current Use: Residence</li></ul>	Source (If known):
18. Historic Building/Structure Name (Typicall	ly first owner/occupant): Sleath/Robtoay
19. Owner name and address (If different from	n street address):
BAER, PETER BAER, SHARON	L 18 & N 5 FT OF 19 BLK 18 HUNTS ADD
The lot was initially owned by Alexander Came	story of property, important occupants, historic events, etc.): ron Hunt (4 <sup>th</sup> Territorial Governor) beginning in the 1860s . In 1890, the city cing school at 1415 Larimer, as the resident of 1110 s 9 <sup>th</sup> (Mariposa). No listing for 90.
	d as the resident here after living elsewhere in previous years. In 1893, the city g as a motorman for the Denver Tramway Company.
In 1924, this was the home of Peter A. and Chr	ristina Robtoay who lived here at least through 1945.
21. Attachments (Historic photos, newspaper ☐ Yes If yes, please list and describe attachments an	r articles, other information that is important to this property's history)?  Ind sources: Colorado State Inventory Form #5DV 2918, 1999
REVIEW BOX - TO BE COMPLETED BY LA	NDMARK PRESERVATION STAFF – PLEASE DO NOT REMOVE THIS BOX:
Checked by: Summary of Information Updated on Form:	Date:



**Photo: West elevation** 

## **IDENTIFICATION:**

1. District Name: La Alma Lincoln Park Historic Cultural District

2. Building/Structure Street Address: 1114 Mariposa

**3. Date of Construction**: 1889 **Source (If different from assessor):** Building Permit

## **ARCHITECTURAL - PRIMARY:**

4. Architectural Style/Building type (Ex. Victorian/Residence): Queen Anne Cottage

5. Primary Exterior Wall Material(s): Brick6: Primary Exterior Roof Material(s): Asphalt

- 7. General Architectural Description (Briefly describe property as it exists today, including no. of stories, size, window types and materials, condition, and special design features, such as towers or bay windows): 1 story, 1133 sqft., pyramidal hipped roof with projecting front gable, overhanging eaves; brick walls with courses of decorative brickwork. Projecting partial-width front porch with shed roof & small pediment above entrance has brick pier supports with stone capitals & solid brick balustrade with stone caps. Large round arched parlor window has a lintel of molded brick & a stone sill. Hipped dormers on north & south
- 7a. Distinctive Features: arched window, dog tooth string courses
- **8: Construction History (Dates of major additions, alterations, demolitions):** Front gable decorative shingles & wood ornament removed. Source (If known): 5DV6118, 1999
- 9: Landscape or Special Setting Features (Include historic and non-historic features, such as location facing onto parkway, fences, changes to front yard slope, etc.): Concrete walkway flush with sidewalk & chainlink fence surrounds landscaped yard.
- 10: Associated existing buildings, features, or objects (Such as accessory structures, garages, etc.), including approximate dates of construction if known: Shed

## **RECORDING INFORMATION:**

**11. Date Form Completed**: March 2018 **12. Completed by**: Fairhill & Co.

<ul><li>15. Original Owner: Dominic Lino</li><li>16. Original/Historic Uses: Residence</li><li>17: Current Use: Residence</li></ul>	Source (If known): Building Permit		
18. Historic Building/Structure Name (Typically first or	wner/occupant): Lino		
19. Owner name and address (If different from street HODGES,GERALDINE	address): L 17 BLK 18 HUNTS ADD		
Assessor record indicates a construction date of 1890,	property, important occupants, historic events, etc.): t (4 <sup>th</sup> Territorial Governor) beginning in the 1860s. Although the City L.E. Forbes filed for a building permit in 1889 to build this one-story brick endent for the Rosenfeld Construction Company and lived at 2232		
In 1889, Dominick Lino lived two blocks north of this house at 1323 S. 9 <sup>th</sup> (Mariposa). In 1890, this became Dominick Lino's home. He operated a barber shop at the Union Depot. He and his wife Theresa lived here at least until 1940. In 1945, Eustaquio Herrera and his wife Josephine R. owned and lived here.			
Geraldine Hodges has been the resident owner here since 1990.			
21. Attachments (Historic photos, newspaper articles ☐ Yes If yes, please list and describe attachments and source	es: 5DV6118, 1999		
REVIEW BOX - TO BE COMPLETED BY LANDMA	RK PRESERVATION STAFF – PLEASE DO NOT REMOVE THIS BOX:		
Checked by: Summary of Information Updated on Form:	Date:		

Source (If known):

Source (If known): 1889 Building Permit

**HISTORICAL:** 

13. Architect (If known):

14. Builder/Contractor (If known): L.E. Forbes



Photo: West elevation

#### **IDENTIFICATION:**

1. District Name: La Alma Lincoln Park Historic Cultural District

2. Building/Structure Street Address: 1118 Mariposa

3. Date of Construction: 1889 Source (If different from assessor): 1889 City Directory

#### **ARCHITECTURAL - PRIMARY:**

4. Architectural Style/Building type (Ex. Victorian/Residence): Terrace with alterations

5. Primary Exterior Wall Material(s): Brick6: Primary Exterior Roof Material(s): Asphalt

- 7. General Architectural Description (Briefly describe property as it exists today, including no. of stories, size, window types and materials, condition, and special design features, such as towers or bay windows): 1 story, 967 sqft., rectangular form with flat roof, projecting full-width front porch with flat roof supported by square brick pillars with brick caps. No historic fabric visible. Off-center entrance with paneled door. Side façade window openings are arched.
- **8: Construction History (Dates of major additions, alterations, demolitions):** By 1999 no historic materials visible: original porch demolished, walls stuccoed; nonoriginal door and, window alterations. Since then, stucco has been removed Source (If known): 5DV6119, 1999
- 9: Landscape or Special Setting Features (Include historic and non-historic features, such as location facing onto parkway, fences, changes to front yard slope, etc.): Concrete walkway flush with sidewalk. Yard separated by 3' brick wall that rises to 4' at gate with wrought iron spikes that range in height, which are interspersed between 4' brick piers.
- 10: Associated existing buildings, features, or objects (Such as accessory structures, garages, etc.), including approximate dates of construction if known: Detached garage

# **RECORDING INFORMATION:**

**11. Date Form Completed**: March 2018 **12. Completed by**: Fairhill & Co.

13. Architect (If known) 14. Builder/Contractor (		Source (If known): Source (If known):	
15. Original Owner: 16. Original/Historic Use 17: Current Use:	Henry P. Slater		e (If known): 1889 City Directory
18. Historic Building/Str	ucture Name (Typically first c	owner/occupant):	Slater
19. Owner name and ad	dress (If different from street	t address):	
RIBOTA, S	SERGIO L 16 BL	K 18 HUNTS ADD	
20: Historical background (Describe briefly history of property, important occupants, historic events, etc.): The lot was initially owned by Alexander Cameron Hunt (4 <sup>th</sup> Territorial Governor) beginning in the 1860s. In 1889, Harry P. Slater, a printer, for the Rocky Mountain News moved to this residence although the City Assessor record indicates a construction date of 1890. In 1893, it was the home of Charles R. and William H. Smith, who were bricklayers. From 1924-1945, city directories list that this was the home of Hugo and Jennie Kochs. Also living here during some of that time was Hughrene Kochs, a music teacher.			
Bertha Ribota was the re	esident owner here in 1999.		
21. Attachments (Historic photos, newspaper articles, other information that is important to this property's history)? ☐ Yes If yes, please list and describe attachments and sources: 5DV6119, 1999			
REVIEW BOX - TO B	E COMPLETED BY LANDMA	ARK PRESERVATION S	TAFF – PLEASE DO NOT REMOVE THIS BOX:
Checked by: Summary of Information	on Updated on Form:	Date:	

**HISTORICAL:** 



**Photo: West elevation** 

# **IDENTIFICATION:**

- 1. District Name: La Alma Lincoln Park Historic Cultural District
- 2. Building/Structure Street Address: 1122 Mariposa

**3. Date of Construction**: 1887 **Source (If different from assessor)**: 1887 City Directory

### **ARCHITECTURAL - PRIMARY:**

4. Architectural Style/Building type (Ex. Victorian/Residence): Front Gable

5. Primary Exterior Wall Material(s): Brick6: Primary Exterior Roof Material(s): Asphalt

- **7. General Architectural Description:** 1 story, 812 sqft., brick front gable with overhanging eaves, off-center entrance north of original parlor window, projecting Craftsman-inspired full-width gable-roofed porch with open trusses & exposed rafters, stuccoed pier supports and solid balustrade with painted stone caps. Side elevations have 1/1 double-hung sash windows with segmental arches. 1st story of façade stuccoed.
- 7a. Distinctive Features: arched window opening, Craftsman porch
- **8: Construction History (Dates of major additions, alterations, demolitions):** 1st story of façade stuccoed, masonry painted, porch style altered to Craftsman style. **Source (If known):** 5DV1573, 1999
- 9: Landscape or Special Setting Features (Include historic and non-historic features, such as location facing onto parkway, fences, changes to front yard slope, etc.): Concrete walkway flush with sidewalk with 3' chainlink fence.
- 10: Associated existing buildings, features, or objects (Such as accessory structures, garages, etc.), including approximate dates of construction if known: Detached garage

## **RECORDING INFORMATION:**

**11. Date Form Completed**: March 2018 **12. Completed by**: Fairhill & Co.

13. Architect (If known): 14. Builder/Contractor (If	known):	Source (If known):	
<ul><li>15. Original Owner:</li><li>16. Original/Historic Uses</li><li>17: Current Use:</li></ul>	George Sargent :: Residence Residence	Source (If known): 1887 City Directory	
18. Historic Building/Strue	cture Name (Typically first owner/	occupant):	
19. Owner name and add	ress (If different from street addre	ss):	
QUINONEZ,	JUAN and Maria D.	L 15 BLK 18 HUNTS ADD	
20: Historical background (Describe briefly history of property, important occupants, historic events, etc.): The lot was initially owned by Alexander Cameron Hunt (4 <sup>th</sup> Territorial Governor) beginning in the 1860s. No address for this residence was listed in or prior to the 1886 City Directory. Although the City Assessor record indicates a construction date of 1890, in 1887 this became the home of George G. Sargent, who had lived elsewhere on the west side as early as 1883. Mr. Sargent was a showcase cabinet maker for the Edward Hewitt Company.			
In 1891, it became the homeof Jacob C. Shanks, a clerk. In 1924 the house was vacant but from 1928 through at least 1933, it was the homeof Fritz H. & Gertrude Struss. Mr. Struss was a foreman with the Denver & Rio Grande Western railroad. Gertrude Struss worked as a cashier with the FDF Company. Mr. Struss was still the resident here in 1945.			
In 1999, the owner residents were Domitila and Margarito Garcia.			
21. Attachments (Historic photos, newspaper articles, other information that is important to this property's history)? ☐ Yes If yes, please list and describe attachments and sources: 5DV 1573, 1999			
REVIEW BOX - TO BE	COMPLETED BY LANDMARK PR	ESERVATION STAFF – PLEASE DO NOT REMOVE THIS BOX:	
Checked by: Summary of Information	Date: Outpdated on Form:		



**Photo: West elevation** 

## **IDENTIFICATION:**

1. District Name: La Alma Lincoln Park Historic Cultural District

2. Building/Structure Street Address: 1126 Mariposa

3. Date of Construction: 1881 Source (If different from assessor): 1881 City Directory

# **ARCHITECTURAL - PRIMARY:**

4. Architectural Style/Building type (Ex. Victorian/Residence): Front Gable

5. Primary Exterior Wall Material(s): Stucco6: Primary Exterior Roof Material(s): Asphalt

- **7. General Architectural Description:** 1 story, 848 sqft., front gable with overhanging eaves, tall narrow 1/1, double-hung vinyl sash windows set south of the entrance; projecting, Craftsman-inspired full-width gable roofed porch with exposed rafters, stuccoed gable end & square wood pier supports and no balustrade on a concrete pad.
- **8: Construction History (Dates of major additions, alterations, demolitions):** Original masonry stuccoed masking front gable window & decorative trim, entrance transom & hood molds as well as windows' hood molds and stone sills. Porch altered. **Source (If known):** 5DV6120, 1999
- 9: Landscape or Special Setting Features (Include historic and non-historic features, such as location facing onto parkway, fences, changes to front yard slope, etc.): Concrete walkway flush with sidewalk and a 3' chainlink fence surrounds front yard.
- 10: Associated existing buildings, features, or objects (Such as accessory structures, garages, etc.), including approximate dates of construction if known: None

## **RECORDING INFORMATION:**

**11. Date Form Completed**: March 2018 **12. Completed by**: Fairhill & Co.

15. Original Owner: 16. Original/Historic Use 17: Current Use:	John Graham es: Residence Residence	Source (If known): 1881 City Directory	
18. Historic Building/Str	ucture Name (Typically first owner/occupa	<b>nt):</b> Graham	
19. Owner name and ad	dress (If different from street address):		
SCHIELE	IT, GREGORY	L 14 BLK 18 HUNTS ADD	
20: Historical background (Describe briefly history of property, important occupants, historic events, etc.): The lot was initially owned by Alexander Cameron Hunt (4 <sup>th</sup> Territorial Governor) beginning in the 1860s. On May 17, 1880, John Young was grantee on transaction for this lot. In 1881, John Graham, a blacksmith for Denver, South Park & Pacific Railroad, moved into this house. A masonry dwelling appears on the 1887 Robinson Map although the City Assessor record indicates a construction date of 1890. By 1893, John Graham was working with the Union Pacific railway. Also living here then was William Graham, a helper at John Murphy. The Graham family lived here at least through 1900.			
From 1924 to at least 19	33, it was the home of Paul L. and Julia Denh	hart. In 1945, Noah C. and Sue Carter were residing here.	
21. Attachments (Historic photos, newspaper articles, other information that is important to this property's history)?  ☐ Yes If yes, please list and describe attachments and sources: 5DV6120, 1999			
REVIEW BOX - TO BE COMPLETED BY LANDMARK PRESERVATION STAFF – PLEASE DO NOT REMOVE THIS BOX:			
Checked by: Summary of Information	Date: on Updated on Form:		

Source (If known):

Source (If known):

**HISTORICAL:** 

13. Architect (If known):

14. Builder/Contractor (If known):



Photo: West elevation

## **IDENTIFICATION:**

1. District Name: La Alma Lincoln Park Historic Cultural District

2. Building/Structure Street Address: 1128 Mariposa

3. Date of Construction: 1889 Source (If different from assessor):

### **ARCHITECTURAL - PRIMARY:**

4. Architectural Style/Building type (Ex. Victorian/Residence): Terrace

5. Primary Exterior Wall Material(s): Brick6: Primary Exterior Roof Material(s): Asphalt

- **7. General Architectural Description:** 1 story, 841 sqft., rectangular brick home with flat roof. Decorative cornice with brick vertical bands & corbelling. Off-center entrance sheltered by projecting, partial-width porch with hip roof supported by classical columns atop solid brick balastrade with stone trim flanking concrete deck. Two 1/1 double-hung sash windows south of entrance have rock-faced stone sills and a brick sill course and projecting band of brick above each window.
- 7a. Distinctive Features: Decorative cornice and brickwork, string course, porch

8: Construction History (Dates of major additions, alterations, demolitions): Painted masonry

Source (If known): 5DV6121, 1999

- 9: Landscape or Special Setting Features (Include historic and non-historic features, such as location facing onto parkway, fences, changes to front yard slope, etc.): Concrete walkway flush with sidewalk. Yard separated by 3' stone piers interspersed with horizontal metal rails and gate.
- 10: Associated existing buildings, features, or objects (Such as accessory structures, garages, etc.), including approximate dates of construction if known: Detached garage

## **RECORDING INFORMATION:**

**11. Date Form Completed**: March 2018 **12. Completed by**: Fairhill & Co.

HISTORICAL:  13. Architect (If known):  14. Builder/Contractor (If known): W. F. DeCamp	Source (If known): Source (If known): 1889 Building Permit	
15. Original Owner: Miers Fisher 16. Original/Historic Uses: Residence 17: Current Use: Residence	Source (If known): 1889 Building Permit	
18. Historic Building/Structure Name (Typically first owner/	occupant): Fisher	
19. Owner name and address (If different from street addre	ess):	
BULATEWICZ, CHRISTOPHER LEE	L 13 BLK 18 HUNTS ADD	
20: Historical background (Describe briefly history of property, important occupants, historic events, etc.): The lot was initially owned by Alexander Cameron Hunt (4 <sup>th</sup> Territorial Governor) beginning in the 1860s. There was a frame house on this lot in the mid-1880s but in 1889, Miers Fisher received a building permit to construct this one-story brick dwelling at a cost of \$500. The builder was W.F. DeCamp. The City Assessor record indicates a construction date of 1890. By 1893, the residents were John Malcolm, a stonecutter with Geddis & Seerie, and William J. Macdonald, a foreman, also with Geddis & Seerie.		
In 1920, Josephine Wourms acquired the property. In 1939, Anthony A. and Christine M. Nelson acquired the property. In 1944, Frank J. & Mary D. Perry acquired the property and lived here.		
In 1999, Arturo and Sixta Ribota were the resident owners here.		
21. Attachments (Historic photos, newspaper articles, other information that is important to this property's history)?  ☐ Yes  If yes, please list and describe attachments and sources: 5DV6121, 1999		
REVIEW BOX - TO BE COMPLETED BY LANDMARK PRESERVATION STAFF – PLEASE DO NOT REMOVE THIS BOX:		
Checked by:  Summary of Information Updated on Form:		



**Photo: West elevation** 

#### **IDENTIFICATION:**

District Name: La Alma Lincoln Park Historic Cultural District
 Building/Structure Street Address: 1132 Mariposa, A & B

**3. Date of Construction**: 1890 **Source (If different from assessor):** Building Permit

## **ARCHITECTURAL - PRIMARY:**

4. Architectural Style/Building type (Ex. Victorian/Residence): Italianate

5. Primary Exterior Wall Material(s): Brick6: Primary Exterior Roof Material(s): Asphalt

- **7. General Architectural Description:** 2 story, 2280 sqft., rectangular dwelling with flat roof stepped down toward rear with rock-faced stone foundation. Projecting, bracketed cornice elaborated with paneling and modillions. Painted brick walls have piers that project slightly above roof. Projecting two-story porch has slender column supports. 1<sup>st</sup> story columns sit atop brick balustrade with stone caps. Off-center entrance has newer paneled & glazed door and single glaze transom. Large 1/1-light double hung sash parlow window with stone sill sits to south of entrance. Balcony has hipped roof supported by full-height columns & stick balustrade. Balcony entrance is centered on façade with a multi-light door & single glaze transom flanked by tall 1/1-light double hung sash windows with stone sills. Side elevations have segmental arched windows & rock-faced stone sills.
- 7a. Distinctive Features: Bracketed cornice elaborated with paneling and modillions, door transoms, two-story porch, stone
- **8: Construction History:** Masonry painted; transom uncovered. **Source (If known):** 5DV2917, 1999
- 9: Landscape or Special Setting Features (Include historic and non-historic features, such as location facing onto parkway, fences, changes to front yard slope, etc.): Concrete walkway flush with sidewalk separated from yard by 3' wood slate painted fence.
- 10: Associated existing buildings, features, or objects (Such as accessory structures, garages, etc.), including approximate dates of construction if known: Detached garage

## **RECORDING INFORMATION:**

**11. Date Form Completed**: March 2018 **12. Completed by**: Fairhill & Co.

13. Architect (If known): 14. Builder/Contractor (I		Source (If known): Source (If known):
15. Original Owner:	Howard Anderson s: Residence: Boarding House Residence: two-unit condo	Source (If known): Building Permit
18. Historic Building/Stru	ucture Name (Typically first owner/	occupant): Anderson
19. Owner name and address (If different from street address): FLORES, MIGUEL		
1132 N	MARIPOSA ST, A	
HENDRICKS, PET	ΓER E & Liang, Carol	LINCOLN PARK CONDOS U-A
1132	MARIPOSA ST, B	
20: Historical background (Describe briefly history of property, important occupants, historic events, etc.): The lot was initially owned by Alexander Cameron Hunt (4 <sup>th</sup> Territorial Governor) beginning in the 1860s. In 1890, Howard Anderson filed a building permit for this two-story brick dwelling estimated to cost \$3,200. The original use was as a boarding house. Mr. Anderson moved into the residence in 1891. In 1893, the city directory indicates that the following were residents besides Mr. Anderson who was a commercial merchant: Gideon W. Emigh, employed in the mining industry; Mrs. Mary E. Hogan; and William G. Nicholson.		
In 1924, Mr. Anderson's widow Sophie lived here and remained at least through 1940. Mrs. Anderson shared the house with Elmer & Mabel Thompson. By 1945, it was owned by Hugh H. Duke who lived here as well as Mrs. May Kincaid.		
21. Attachments (Historic photos, newspaper articles, other information that is important to this property's history)?  ☐ Yes ☐ No If yes, please list and describe attachments and sources: 5DV2917, 1999		
REVIEW BOX - TO BE COMPLETED BY LANDMARK PRESERVATION STAFF - PLEASE DO NOT REMOVE THIS BOX:		
Checked by: Summary of Informatio	Date: n Updated on Form:	

**HISTORICAL:** 



Photo: West elevation

### **IDENTIFICATION:**

1. District Name: La Alma Lincoln Park Historic Cultural District

2. Building/Structure Street Address: 1136 Mariposa

**3. Date of Construction**: 1883 **Source (If different from assessor):** 1883 City Directory

#### **ARCHITECTURAL - PRIMARY:**

4. Architectural Style/Building type (Ex. Victorian/Residence): Front Gable

5. Primary Exterior Wall Material(s): Brick6: Primary Exterior Roof Material(s): Asphalt

- **7. General Architectural Description:** 1 ½ stories, 1124 sqft., front gable, with two tall narrow 1/1, double-hung wood windows south of off-centered entrance with covered transom; full-width front porch with hip roof & newer square wood porch supports, , low picket wood fencing serves as porch railing, transom over front door with metal screen door.
- 8: Construction History (Dates of major additions, alterations, demolitions): 1-story projection on rear; gable face window opening altered for sliding window with brick sill; gable face stuccoed. 5 Source (If known): 5DV6122, 1999
- 9: Landscape or Special Setting Features (Include historic and non-historic features, such as location facing onto parkway, fences, changes to front yard slope, etc.): Concrete walkway flush with sidewalk separated by 4' chainlink fence. Brick planter box with 2' picket fence atop separates porch from yard.

10: Associated existing buildings, features, or objects (Such as accessory structures, garages, etc.), including approximate dates of construction if known: Shed

# **RECORDING INFORMATION:**

**11. Date Form Completed**: March 2018 **12. Completed by**: Fairhill & Co.

HISTORICAL:		
<ul><li>13. Architect (If known):</li><li>14. Builder/Contractor (If</li></ul>	known).	Source (If known): Source (If known):
14. Builder/Contractor (II	Kilowiij.	Source (ii knowii).
15. Original Owner:	Michael Gleeson	Source (If known): Grantee Records/City Directory
16. Original/Historic Uses		
17: Current Use:	Residence	
18. Historic Building/Stru	cture Name (Typically first ow	/ner/occupant): Gleeson
19. Owner name and add	ress (If different from street a	address):
ORTIZ, ANTO	NIO	LOT 11 BLK 18 HUNTS ADD
20: Historical background (Describe briefly history of property, important occupants, historic events, etc.): The lot was initially owned by Alexander Cameron Hunt (4 <sup>th</sup> Territorial Governor) beginning in the 1860s. Although the Denver Assessor records provide a construction date of 1885, in 1883, the city directory lists Michael Gleeson as residing here. Mr. Gleeson was a clerk for the Denver & Rio Grande Railroad (DxRG). In 1884, George Diehl, a helper for the DxRG, resided here. In 1885, the resident was John Barry, a machinist for the DxRG.		
On April 6, 1886 Michael Gleeson was conveyed this lot and Lot 10 that remained under family ownership for almost 50 years. Until 1887, the address for this property was 325 s 9 <sup>th</sup> now addressed as 1136 Mariposa. The 1893 city directory indicates that several Gleeson family members lived here: Michael, Mrs. Ellen Gleeson and Miss Anna Gleeson.		
In 1924, this was the home of John H. & Lucy F. Mitchell. In 1926, a group of five individuals inherited both lots 10 & 11, including William M. Gleeson. In March and August, 1929, William M. Gleeson purchased both lots (10 & 11) but he sold lot 11 to Ida M. Marugg.		
In 1931, James W. & Luch C. Talley lived here. In 1940, Ellmer & Ellen Carson resided here. Mr. Carson was a laborer. The lot was sold to others in the 1940s. In 1945, Gabino & Eulalia A. Mayoral were the resident owners.		
In 1999, Vanessa Copado-Phillips was the resident owner.		
21. Attachments (Historic photos, newspaper articles, other information that is important to this property's history)? ☐ Yes If yes, please list and describe attachments and sources: 5DV6122, 1999		
REVIEW BOX - TO BE COMPLETED BY LANDMARK PRESERVATION STAFF – PLEASE DO NOT REMOVE THIS BOX:		
Checked by: Date: Summary of Information Updated on Form:		



**Photo: West elevation** 

## **IDENTIFICATION:**

1. District Name: La Alma Lincoln Park Historic Cultural District

2. Building/Structure Street Address: 1140 Mariposa

3. Date of Construction: 1891 Source (If different from assessor): 1891 City Directory

## **ARCHITECTURAL - PRIMARY:**

4. Architectural Style/Building type (Ex. Victorian/Residence): Italianate

5. Primary Exterior Wall Material(s): Brick6: Primary Exterior Roof Material(s): Asphalt

- **7. General Architectural Description:** 2 story, 1620 sqft., rectangular dwelling with flat roof and projected, heavily ornamented cornice with corbelled and molded brick. Foundation is rock-faced stone. Off-center entrance with newer wood paneled & glazed door & blocked transom sits north of two tall, narrow window openings. All 3 openings have lintel courses of molded & segmental brick arches, a decorative lintel course of dogtooth brickwork & rock-faced stone sills. The 2<sup>nd</sup> story has three window openings sited above the 1<sup>st</sup> story door/window openings with the same decorative brickwork at the sill & lintel courses. Original windows have been replaced with shortened metal 1/1-light double hung sash windows with painted wood panels above and below each sash.
- **7a. Distinctive Features:** Ornamented cornice with corbelled brick, segmental brick arches over openings, dog tooth string course
- **8: Construction History (Dates of major additions, alterations, demolitions):** Masonry painted, original entrance door & windows replaced. Front porch removed. **Source (If known):** 5DV6123, 1999
- 9: Landscape or Special Setting Features (Include historic and non-historic features, such as location facing onto parkway, fences, changes to front yard slope, etc.): Concrete walkway ramped to sidewalk. Sandstone slabs across façade as patio.
- 10: Associated existing buildings, features, or objects (Such as accessory structures, garages, etc.), including approximate dates of construction if known: Detached garage

### **RECORDING INFORMATION:**

**11. Date Form Completed**: March 2018 **12. Completed by**: Fairhill & Co.

HISTORICAL: 13. Architect (If known): 14. Builder/Contractor (If know	Source (If known): vn): Source (If known):	
<ul><li>15. Original Owner: Mich</li><li>16. Original/Historic Uses: Resid</li><li>17: Current Use: Resid</li></ul>		
18. Historic Building/Structure	Name (Typically first owner/occupant): Davison/Hall	
19. Owner name and address (	If different from street address):	
MOSELEY, IDA	L 10 BLK 18 HUNTS ADD	
20: Historical background (Describe briefly history of property, important occupants, historic events, etc.): The lot was initially owned by Alexander Cameron Hunt (4 <sup>th</sup> Territorial Governor) beginning in the 1860s. In 1886, Michael Gleeson purchased both this lot and Lot 11, next door (1136 Mariposa), where the Gleeson family lived for many years. Michael Gleeson was a clerk for the Denver & Rio Grande Railroad (DxRG).  Although the Assessor Office record provides a construction date of 1895 for this dwelling, the 1891 city directory lists George P. Davison, a salesman for Weinberger & Alexander having moved to this address. In 1892, Mr. Davison is listed as a bartender for		
this same firm. In 1893, the directory lists Michael Devlin, a machinist and Frank W. Forbes, occupation unknown, living here. In 1920, Michael Gleeson was living here (from next door) with Miss Anna C. Gleeson, a teacher at Garfield School. Mr. Gleeson was still a clerk with the DxRG. In 1926, a group of five individuals inherited both lots 10 & 11, including William M. Gleeson. In 1928, this house and 1136 Mariposa were vacant. In March 1929, William M. Gleeson was granted a warranty deed to this lot. In 1931, it was the home of Emil & Della Deleo. Mr. Deleo was a laborer and by 1940, he and Della had moved to Lowell Boulevard. In 1945, the house was rented to Julian Atencio.		
In June 1946, the property was sold to Ruth E. Archer and Julia Hall who were the resident owners here in 1948 with Julia Hall living here at least through 1999.		
21. Attachments (Historic photos, newspaper articles, other information that is important to this property's history)? ☐ Yes If yes, please list and describe attachments and sources: 5DV6123, 1999		
REVIEW BOX - TO BE COMPLETED BY LANDMARK PRESERVATION STAFF – PLEASE DO NOT REMOVE THIS BOX:		
Checked by: Summary of Information Upda	Date: ated on Form:	



**Photo: West elevation** 

#### **IDENTIFICATION:**

1. District Name: La Alma Lincoln Park Historic Cultural District

2. Building/Structure Street Address: 1146-1148 Mariposa

3. Date of Construction: 1890 Source (If different from assessor):

### **ARCHITECTURAL - PRIMARY:**

4. Architectural Style/Building type (Ex. Victorian/Residence): Italianate Duplex

5. Primary Exterior Wall Material(s): Brick6: Primary Exterior Roof Material(s): Asphalt

- **7. General Architectural Description:** 2 story, 2796 sqft., rectangular duplex with flat roof and projected, corbelled and dentilled cornice with molded brick. Foundation is rock-faced stone. Two entrances with transoms are centered under a projecting partial-width hipped roof porch with dental frieze supported by two slender square columns and two ensconced spindles atop concrete base. A pair of tall, narrow windows sit north and south of entrances. All door/window openings have lintel courses of molded & segmental brick arches, a decorative lintel course brickwork & rock-faced stone sills. The 2<sup>nd</sup> story has six windows each sited above the 1<sup>st</sup> story doors/window openings with the same decorative brickwork at lintel courses & stone sills. Original windows have been replaced with vinyl 1/1-light double hung sash windows.
- 7a. Distinctive Features: Decorative cornice, segmental brick arches over windows, door transoms, and string courses
- **8: Construction History (Dates of major additions, alterations, demolitions):** Painted masonry, two porch columns replaced; windows replaced. **Source (If known):** 5DV2916, 1999
- 9: Landscape or Special Setting Features (Include historic and non-historic features, such as location facing onto parkway, fences, changes to front yard slope, etc.): Concrete walkway flush with sidewalk with 3' wrought iron fence enclosing yard.
- 10: Associated existing buildings, features, or objects (Such as accessory structures, garages, etc.), including approximate dates of construction if known: Detached garage

## **RECORDING INFORMATION:**

**11. Date Form Completed**: March 2018 **12. Completed by**: Fairhill & Co.

HISTORICAL:  13. Architect (If known):  14. Builder/Contractor (If known):	Source (If known): Source (If known):
<ul><li>15. Original Owner:</li><li>16. Original/Historic Uses: Residence - duplex</li><li>17: Current Use: Residence - duplex</li></ul>	Source (If known):
18. Historic Building/Structure Name (Typically first owner/o	occupant): Gruber
19. Owner name and address (If different from street address WILSON, JAMES & KIRSTEN  1532 S SHERMAN ST  DENVER, CO 80210-2622	ss): L9 BLK 18 HUNTS ADD
(no occupation); and William F. Shea (also a granite cutter). E Company, a firm with more than 30 employees, mostly stone	erritorial Governor) beginning in the 1860s. In the 1890 city addressed as 1146 S. 9 <sup>th</sup> (Mariposa). No resident could be a members of the Scott family, James F. (a granite cutter) and Levi Both Shea and James F. Scott worked for the John D. McGilvrary & cutters. Residing in 1148 that year were George Charmann, a
	ramily although others lived in the residence. In 1924, Frances G. in 1928 and 1931. In 1933, Alvira D. Kenney (widow of James G.)
In 1940, John E. Gustafson purchased the property from Nell Richards lived at 1148.	e M. Gruber. In 1945, 1146 Mariposa was vacant but Isaac
In 1999, it was owned by Charles John Gallegos who lived in	the 1148 unit.
21. Attachments (Historic photos, newspaper articles, other ☐ Yes If yes, please list and describe attachments and sources: 5D\	

REVIEW BOX - TO BE COMPLETED BY LANDMARK PRESERVATION STAFF – PLEASE DO NOT REMOVE THIS BOX:	
Checked by: Date: Summary of Information Updated on Form:	



**Photo: West elevation** 

### **IDENTIFICATION:**

1. District Name: La Alma Lincoln Park Historic Cultural District

2. Building/Structure Street Address: 1150 Mariposa

3. Date of Construction: 1889 Source (If different from assessor): Building Permit

### **ARCHITECTURAL - PRIMARY:**

4. Architectural Style/Building type (Ex. Victorian/Residence): Italianate

5. Primary Exterior Wall Material(s): Brick6: Primary Exterior Roof Material(s): Asphalt

- **7. General Architectural Description:** 2 story, 1484 sqft., rectangular dwelling with flat roof & one story rear projection. Ornamental cornice with corbelling and a band of molded brick. Foundation is rock-faced stone. Off-center entrance with transom that has house address lettered on its clear glazing sits north of large arched parlor window opening with vinyl 1/3<sup>rd</sup> 2/3<sup>rd</sup> single hung sash. Door & window openings on both 1<sup>st</sup> and 2<sup>nd</sup> stories have lintel courses of molded & segmental brick arches, a decorative lintel course of dogtooth brickwork & rock-faced stone sills with two rows of brick sill courses. The two 2<sup>nd</sup> story window openings are off set from the 1<sup>st</sup> story door/window openings with vinyl 1/1-light double-hung vinyl sash windows. A partial-width porch with concrete base shelters the entrance with shed roof supported by square wood piers atop solid painted concrete block balustrade. Windows on south façade have segmental arches.
- **7a. Distinctive Features**: Decorative cornice, arched window, segmental brick arches over windows, dog tooth string courses, door transom, and stone sills
- **8: Construction History (Dates of major additions, alterations, demolitions):** Rear addition, masonry painted, porch altered & new windows. **Source (If known):** 5DV4653, 1999
- 9: Landscape or Special Setting Features (Include historic and non-historic features, such as location facing onto parkway, fences, changes to front yard slope, etc.): Concrete walkway flush with sidewalk & 3' chain link fence separating yard.
- 10: Associated existing buildings, features, or objects (Such as accessory structures, garages, etc.), including approximate dates of construction if known: Shed

### **RECORDING INFORMATION:**

**11. Date Form Completed**: March 2018 **12. Completed by**: Fairhill & Co.

15. Original Owner: 16. Original/Historic Use 17: Current Use:	W.H. Kisthard es: Residence Residence	(Kisthardt)	Source (If known):			
18. Historic Building/Stru	ucture Name (Typ	ically first owner	r/occupant): Kisthard			
19. Owner name and add	dress (If different	from street add	ress):			
ROUTMAN, DA	ANIEL B		L 7 BLK 18 HUNTS ADD			
The lot was initially owne city directory lists Willian permit in 1889 for a two-	<b>20:</b> Historical background (Describe briefly history of property, important occupants, historic events, etc.): The lot was initially owned by Alexander Cameron Hunt (4 <sup>th</sup> Territorial Governor) beginning in the 1860s. In 1888 and 1889, the city directory lists William H. Kisthard (Kisthardt), a machinist for Hendey & Meyer living on 9 <sup>th</sup> avenue west. He filed a building permit in 1889 for a two-story brick dwelling costing \$1,650. By 1890, he was now living at 1150 S. 9 <sup>th</sup> (Mariposa). In 1893, also living here with Mr. Kisthard was John R. Smith, a steamfitter and Samuel Smith, a patternmaker for the same employer, Hendey & Meyer.					
This remained the home widow of James.	This remained the home for William H. and Alvena J. Kisthard through 1940. In 1945, the resident owner was Dora Soper, the widow of James.					
21. Attachments (Historic photos, newspaper articles, other information that is important to this property's history)? ☐ Yes If yes, please list and describe attachments and sources: 5DV4653, 1999						
REVIEW BOX - TO BE COMPLETED BY LANDMARK PRESERVATION STAFF – PLEASE DO NOT REMOVE THIS BOX:						
Checked by: Summary of Informatio	n Updated on Fo	Date rm:	:			

Source (If known):

Source (If known): 1889 Building Permit

**HISTORICAL:** 

13. Architect (If known):

14. Builder/Contractor (If known): J.W. Foster



**Photo: West elevation** 

#### **IDENTIFICATION:**

1. District Name: La Alma Lincoln Park Historic Cultural District

2. Building/Structure Street Address: 1152 Mariposa

3. Date of Construction: 1890 Source (If different from assessor):

#### **ARCHITECTURAL - PRIMARY:**

4. Architectural Style/Building type (Ex. Victorian/Residence): Queen Anne Cottage

5. Primary Exterior Wall Material(s): Brick6: Primary Exterior Roof Material(s): Asphalt

- **7. General Architectural Description:** story, 835 sqft., pyramidal hipped roof with projecting front gable with overhanging eaves & gable clad with painted fishscale shingles with small framed window (covered). Projecting off-center shed roof, partial-width front porch with tapered support on concrete base. Large vinyl arched parlor window in multi-light over one with fixed arched transom.
- **8: Construction History:** Front façade altered changing parlor window opening converted to arch form from rectanglular opening; entrance on west façade converted to window and new entrance created on north façade under porch. Façade stuccoed. Windows replaced. Source (If known): 5DV6214, 1999
- 9: Landscape or Special Setting Features: Concrete walkway flush with sidewalk; yard separated by 3' chain link fence
- 10: Associated existing buildings, features, or objects (Such as accessory structures, garages, etc.), including approximate dates of construction if known: Detached garage

#### **RECORDING INFORMATION:**

**11. Date Form Completed**: March 2018 **12. Completed by**: Fairhill & Co.

HISTORICAL:  13. Architect (If known):  14. Builder/Contractor (If known):  15. Original Owner:	Source (If known): Source (If known):		
16. Original/Historic Uses: Residence 17: Current Use: Residence			
18. Historic Building/Structure Name (Typically first owner/	occupant): Youngberg		
19. Owner name and address (If different from street address	ss):		
CAUGHRON, COLIN L GOLLICK, MALLORY M	L 6 BLK 18 HUNTS ADD		
20: Historical background (Describe briefly history of property, important occupants, historic events, etc.): The lot was initially owned by Alexander Cameron Hunt (4 <sup>th</sup> Territorial Governor) beginning in the 1860s. In 1889, George Borstadt was listed in the city directory as a dealer in and repairer of watches, clocks and jewelry located at 1956 Larimer Street while residing at 2034 Lawrence Street. In 1890, he moved here to 1152 S. 9 <sup>th</sup> (Mariposa) along with Frank H. Kinney, a watchmaker. In 1891, Mr. Borstadt moved elsewhere but Mr. Kinney remained a resident here. In 1892, John H. Smythe moved into this home from 711 Santa Fe. He was a boilermaker for the Denver & Rio Grande Railway.			
In March 1909, Mary (Ljoungberg) Youngberg acquired the property and lived here through 1924. In 1928, the resident owners were family members, Theodore(painter) and Cena Youngberg. In 1929, the residence was rented to Robert E. and Ruby Foster. In 1933, the renters were Aug and Maggie L. Larson.			
In 1940, family member, Ruth Youngberg lived here. In 1945, Albina & David Dreith were renters here.			
Charles P. and Mary R. Herrera were the resident owners in 1999.			
21. Attachments (Historic photos, newspaper articles, other information that is important to this property's history)? ☐ Yes If yes, please list and describe attachments and sources: 5DV6214, 1999			
REVIEW BOX - TO BE COMPLETED BY LANDMARK PR	ESERVATION STAFF – PLEASE DO NOT REMOVE THIS BOX:		
Checked by: Date: Summary of Information Updated on Form:			



**Photo: West elevation** 

#### **IDENTIFICATION:**

1. District Name: La Alma Lincoln Park Historic Cultural District
2. Building/Structure Street Address: 1156-1160 Mariposa

3. Date of Construction: 1896 Source (If different from assessor): City Directories

#### **ARCHITECTURAL - PRIMARY:**

4. Architectural Style/Building type (Ex. Victorian/Residence): Terrace Duplex

5. Primary Exterior Wall Material(s): Stuccoed Brick

**6: Primary Exterior Roof Material(s):** Asphalt

- **7. General Architectural Description:** 1 story duplex with inset in center rear creating U-shape. Both units are 744 sqft. each. The front façade has arched parapets divided by projecting piers. Each of the two entrances have transoms and are flanked by 1/1-light double hung vinyl sash windows with stone sills. The glazing in the transom of 1156 remains while 1160's transom is covered. Windows on side elevations are segmental arched.
- 7a. Distinctive Features: Door transom and stucco
- **8: Construction History (Dates of major additions, alterations, demolitions):** Textured stucco added to facades; porches removed; nonhistoric entrance doors, one transom covered; original windows replaced. **Source (If known):** 5DV2915, 1999
- **9: Landscape or Special Setting Features:** Concrete walkway flush with sidewalk; yards separated by 3' painted slate picket fence.
- 10: Associated existing buildings, features, or objects (Such as accessory structures, garages, etc.), including approximate dates of construction if known: Detached garage

#### **RECORDING INFORMATION:**

**11. Date Form Completed**: March 2018 **12. Completed by**: Fairhill & Co.

HISTORICAL:  13. Architect (If known):  14. Builder/Contractor (If known):	Source (If known): Source (If known):			
14. Builder/Contractor (ii known):	Source (ii known):			
<ul><li>15. Original Owner:</li><li>16. Original/Historic Uses: Residence</li><li>17: Current Use: Residence</li></ul>	Source (If known):			
18. Historic Building/Structure Name (Typically first	owner/occupant):			
19. Owner name and address (If different from stre	et address): Roy and Hamilton			
HILDRETH, OWEN J				
JERME, ERIKA S	HUNTS ADD B18 L5 EXC N 3FT			
7115 S ELM ST.	THEREOF			
TEMPE, AZ 85283-4867				
Or 810 W. 18 <sup>th</sup> St., Tempe AZ 85281-6523				
The lot was initially owned by Alexander Cameron H	of property, important occupants, historic events, etc.): unt (4 <sup>th</sup> Territorial Governor) beginning in the 1860s. The Assessor Office r, no listing for this address could be found before 1896. The building does			
The 1896 City Directory listed Joseph C.Roy, stone contractor living at 1156 S. 9 <sup>th</sup> (Mariposa). Residing in 1160 S. 9 <sup>th</sup> (Mariposa) that year was Archibald Hamilton, proprietor of Hamilton & Gillespie. Both men lived elsewhere on the west side before moving here by 1896.				
In 1924, the property was acquired by Frank A. & Jennie E. Sferra who resided there until 1928. In 1928, the renters of 1160 were Henry H. and Sadie Franks. In 1929, Mary O. Cinocco (widow of Michael) rented 1156, neighbor to the Franks at 1160. In 1933, Samuel B. and Mae Miller rented 1156 while 1160 was vacant. In 1940, Steven & Julia Sferra resided here. Mr. Sferra was a bookkepper for the Denver Tomato Company. In 1945, Robert Woodbury was the resident owner of 1156 while James A. & Dorothy E. Tate were the resident owners of 1160.				
In 1999, the non-resident owner was Hilda B. Morris	on.			
21. Attachments (Historic photos, newspaper article ☐ Yes If yes, please list and describe attachments and sou	les, other information that is important to this property's history)? rces: 5DV2915, 1999			
REVIEW BOX - TO BE COMPLETED BY LANDW	IARK PRESERVATION STAFF – PLEASE DO NOT REMOVE THIS BOX:			
Checked by: Summary of Information Updated on Form:	Date:			





West Elevation, 1998

Photo: West elevation, 2017

#### **IDENTIFICATION:**

1. District Name: La Alma Lincoln Park Historic Cultural District

2. Building/Structure Street Address: 1168 Mariposa

3. Date of Construction: 1890 Source (If different from assessor):

#### **ARCHITECTURAL - PRIMARY:**

4. Architectural Style/Building type (Ex. Victorian/Residence): Queen Anne Cottage with additions

5. Primary Exterior Wall Material(s): Stuccoed Brick6: Primary Exterior Roof Material(s): Asphalt

- **7. General Architectural Description:** 1 story, 1029 sqft., pyramidal hipped roof with projecting front gable, overhanging eaves. Projecting partial-width shed roof canopy supported by metal side braces and metal piers with solid brick balustrade with brick caps extends from enclosed porch. Front gable has small rectangular opening, now covered. Stone sill & double row of brickwork visible on front façade. Projection on south with segmental arched, tall, 1/1-light double hung sash windows.
- **8:** Construction History (Dates of major additions, alterations, demolitions): Original open, partial-width porch enclosed with brick has metal slider window & new entrance on west elevation of projecting gable. Overhanging eaves with return & molded facia board removed. Large round arched parlor window with lintel of molded brick & dogtooth brickwork at lintel course & stone sill with decorative brickwork have been masked with stucco along with brick walls. **Source (If known):** 5DV6125, 1999
- 9: Landscape or Special Setting Features (Include historic and non-historic features, such as location facing onto parkway, fences, changes to front yard slope, etc.): Concrete walkway flush with sidewalk; yard separated by 4' chain link fence.
- 10: Associated existing buildings, features, or objects (Such as accessory structures, garages, etc.), including approximate dates of construction if known: Detached garage

#### **RECORDING INFORMATION:**

**11. Date Form Completed**: March 2018 **12. Completed by**: Fairhill & Co.

**CONTRIBUTING STATUS (Check one only):** 

□ NON-CONTRIBUTING
 □ NON-CONTRIBUTING

HISTORICAL: 13. Architect (If known): 14. Builder/Contractor (If I		ource (If known): ource (If known):	
16. Original/Historic Uses:	William A. Beggs Residence Residence	Source (If known):	
18. Historic Building/Struc	ture Name (Typically first owner/o	ccupant): Beggs	
19. Owner name and addr	ess (If different from street address	):	
ESPARZA, MA	RTIN HUNTS	S ADD B18 L3 & N 5FT OF L	.4
The lot was initially owned were given to Isa Hunt Steamas Colorado's 4 <sup>th</sup> Territori from Santa Fe Drive west to in 1862, appointed by Abrawas a political and railroad among others. He had a vesell his property and move In 1890, Williams A. Beggs Tracy, a steam and hot wat 757 S. 9 <sup>th</sup> (Mariposa).	(Describe briefly history of property by Alexander Cameron Hunt (4th Tearns, Alexander Cameron Hunt's dau ial Governor who bought much of the O Quivas Street, beginning in 1859. The land that was one of the incrival to Territorial Governor John Every distinguished career in Colorado away in 1885. The land that was one moved to 1168 S. 9th (Mariposa) from the heating company with more than the property along with lots 1 & 2 in 19 the residence was lived in by Edward to 1981.	rritorial Governor) beginning in the 2 ghter in November 1875, when she e land south of West Colfax Avenue Hunt was the U.S. Marshall for the Corporators of the Denver & Rio Gran ans and William N. Byer, founder of over the 25 years he lived here until ce his homestead became Lincoln Pam 757 S. 9 <sup>th</sup> (Mariposa). Mr. Beggs wone dozen employees. By 1900, he	1860s. Lots 1-4, Block 18 was 16 years old. A.C. Hunt to West 6 <sup>th</sup> Avenue reaching Colorado Territory beginning ande Railroad in 1870. Hunt the Rocky Mountain News, I bankruptcy forced him to ark in 1885.  was the co-owner of Beggs & the had returned to his home at

21. Attachments (Historic photos, newspaper articles, other information that is important to this property's history)?

Joseph G. Romero was the resident owner in 1948. In 1999, Luz Maria Mendoza was the resident owner here.

If yes, please list and describe attachments and sources: 5DV6125, 1999

REVIEW BOX - TO BE COMPLETED BY LANDIN	IARK PRESERVATION STAFF – PLEASE DO NOT REMOVE THIS BOX:
Checked by: Summary of Information Updated on Form:	Date:



**Photo: West elevation** 

#### **IDENTIFICATION:**

1. District Name: La Alma Lincoln Park Historic Cultural District

2. Building/Structure Street Address: 1178 Mariposa See also: 1120 - 1122 West 12<sup>th</sup> Avenue (attached 1-story terrace along

12<sup>th</sup> Ave)

**3. Date of Construction**: 1929 **Source (If different from assessor)**: 1929 City Directory

#### **ARCHITECTURAL - PRIMARY:**

4. Architectural Style/Building type (Ex. Victorian/Residence): Craftsman Bungalow

5. Primary Exterior Wall Material(s): Brick6: Primary Exterior Roof Material(s): Asphalt

- **7. General Architectural Description:** 1 story, 2326 sqft., side gable, brick front porch with front gable that contains a small vent and has exposed projecting beams. Porch and gable ends are stuccoed and have half-timbering with overhanging eaves. Walls are wire-drawn brick in a tan color with a brown brick used for porch piers and foundation. Water table has decorative brickwork. Original 4/1 light wood windows on north façade, others are now vinyl 1/1 double hung sash windows.
- 7a. Bungalow Distinctive Features: Half timbering, over hanging eaves, perlins, in wall chimney,
- **8: Construction History :** Originally constructed as a single family home, in 1954 its use was converted to a community center. New entrances have been constructed at the north (before 1998) and south ends of the building; an extension at the rear was constructed after 1954 to connect 1178 Mariposa with the duplex at 1120-1122 W. 12<sup>th</sup> Avenue. The interior has been renovated so the building could serve as a social/meeting place and medical clinic. **Source (If known):** 5DV6126, 1999
- 9: Landscape or Special Setting Features (Include historic and non-historic features, such as location facing onto parkway, fences, changes to front yard slope, etc.): Structure has raised foundation and its front yard now concrete hardscape.
- 10: Associated existing buildings, features, or objects: Connected to duplex on West 12<sup>th</sup> Avenue

#### **RECORDING INFORMATION:**

**11. Date Form Completed**: March 2018 **12. Completed by**: Fairhill & Co.

HISTORICAL:  13. Architect (If known):  14. Builder/Contractor (If known):	Source (If known): Source (If known):
<ul><li>15. Original Owner: Caroline Santorno</li><li>16. Original/Historic Uses: Residence</li><li>17: Current Use: Industrial/Social Recreation</li></ul>	Source (If known): 1929 City Directory
18. Historic Building/Structure Name (Typically first owner	r/occupant): Santorno/Dursey
19. Owner name and address (If different from street address 1178 MARIPOSA ST LLC PO BOX 11214, Denver CO 80211-0214	ress): HUNTS ADD B18 L1 & 2
were given by Alexander Cameron Hunt to his daughter, Isa Hunt was Colorado's 4 <sup>th</sup> Territorial Governor who bought m reaching from Santa Fe Drive west to Quivas Street, beginni beginning in 1862, appointed by Abraham Lincoln. He was 1870. Hunt was a political and railroad rival to Territorial Gomountain News, among others. He had a very distinguisher forced him to sell his property and move away in 1885. His This was the first building constructed on this lot when it was Assessor Office records give a construction date of 1946. Camero and the self-based of the se	Territorial Governor) beginning in the 1860s. Lots 1-4, Block 18 a Hunt Stearns, in November 1875, when she was 16 years old. A.C. nuch of the land south of West Colfax Avenue to West 6 <sup>th</sup> Avenue ing in 1859. Hunt was the U.S. Marshall for the Colorado Territory one of the incorporators of the Denver & Rio Grande Railroad in overnor John Evans and William N. Byer, founder of the Rocky d career in Colorado over the 25 years he lived here until bankruptcy homestead became Lincoln Park in 1885.  as built in 1929 as the residence for Caroline Santorno, although the faroline Santorno was the widow of Guy M. Santorno who, at one and Clara Dursey were living here. Rocco & Amelia R. Dursey were
21. Attachments (Historic photos, newspaper articles, oth ☐ Yes  If yes, please list and describe attachments and sources: 51	ner information that is important to this property's history)?  DV6126, 1999

REVIEW BOX - TO BE COMPLETED BY LANDMARK PRESERVATION STAFF – PLEASE DO NOT REMOVE THIS BOX:

Date:

Checked by:

**Summary of Information Updated on Form:** 

In 1954, it was purchased by Denver Housing Authority (DHA) for use as the Auraria Community Center near the time the South Lincoln Park Homes were constructed. Programs for parents and children living in the North and South Lincoln Park Homes were offered from this location in addition to the programs at the Lincoln Park Community Center formerly on the 1400 block of Navajo Street. Auraria Community Center offered a variety of educational and recreational programs for residents. There were sewing classes, youth recreational activities, Saturday morning drop-in activities for youth, Mothers' Morning Out program among others. In 1963, the *Community Organizing Project*, was created as part of a 5-year grant from the National Institute of Mental Health. One mission was to develop citizen participation, from this the Community Organizing Project established the *West Side Improvement Association* that served as the local neighborhood organization for a decade.

In 1965, the War on Poverty was initiated and local programs for neighborhood residents began here. This building was also used for meetings by American GI Forum, La Sociedad Proteccion Mutua de Trabajadores Unidos (SPMDTU), and the Mariposa Maternal & Infant Care Center, the forerunner to the Mariposa Health Clinic.

The SPMDTU was founded in Antonito, Colorado in 1900 to protect Hispanic landowners and combat discrimination among Hispanics in Northern New Mexico and Colorado. The organization is a mutual aid society that is the oldest fraternal Hispanic organization in Colorado. Although it is a fraternal organization, with women meeting separately, women's participation has been crucial to the kind and amount of aid provided to needy families.

In 1966 the Auraria Community Center built a new building for its services located immediately north, across W. 12<sup>th</sup> Avenue, at 1212 Mariposa. That site is now occupied by Denver City Inner Parish and the Broadway Assistance Center. In 1967, 1178 Mariposa's facility began to be used as the Mariposa Health Center, a medical clinic serving thousands annually. The clinic outgrew this space and moved in 1973 to a new facility in the 1000 block of W. 11<sup>th</sup> Avenue. In 1999, the property was owned by Salvador & Consuela Delatorre, who were residents of Littleton Colorado at the time.



Photo: 1212 Mariposa, West elevation



Photo: 1212 Mariposa, West and south elevations



Photo: 1212 Mariposa, South Elevation, including a Chicano Mural, Untitled, by by Bob Luna

#### **IDENTIFICATION:**

1. District Name: La Alma Lincoln Park Historic Cultural District

2. Building/Structure Street Address: 1212 Mariposa

3. Date of Construction: 1966 Source (If different from assessor):

#### **ARCHITECTURAL - PRIMARY:**

4. Architectural Style/Building type (Ex. Victorian/Residence): Neo-mansard

5. Primary Exterior Wall Material(s): Brick6: Primary Exterior Roof Material(s): Metal

- **7. General Architectural Description:** 1 story, 10,452 sqft., rectangular structure with metal-clad mansard roof, a series of 5 tall, narrow, full-height, fixed glazed windows sit north of the off-center recessed entry on the west façade. Entry has double, metal-framed, glass doors flanked by fixed, full-height glazed panels. South of the entry is a projecting wing with a centered, projecting squared bay with tri-partite fixed, metal-framed, glazed windows with fixed transoms and hopper-style windows at the base. Square metal piers support cantalevered eave along west façade. South façade has full-width Atzlan-themed mural that sits flush with mansard roof edge.
- **7a. Distinctive Features:** Chicano Mural, Untitled, by by Bob Luna and metal-clad mansard roof, series of 5 tall, narrow, full-height, fixed glazed windows, decorative soldier course
- 8: Construction History (Dates of major additions, alterations, demolitions): No major additions Source (If known):
- **9:** Landscape or Special Setting Features: Concrete walkway flush with sidewalk; concrete stoop divided by steps and concrete ramp with metal railings that proceeds west and then south from entry. Surface parking lot extends along the north façade from sidewalk to alley.
- 10: Associated existing buildings, features, or objects (Such as accessory structures, garages, etc.), including approximate dates of construction if known: None

#### **RECORDING INFORMATION:**

**11. Date Form Completed**: March 2018 **12. Completed by**: Fairhill & Co. **区** CONTRIBUTING ■ NON-CONTRIBUTING CONTRIBUTING STATUS (Check one only): **HISTORICAL**: 13. Architect (If known): Eugene D. Sternberg **Source (If known):** Project Specifications 14. Builder/Contractor (If known): George Brown Source (If known): Project Specifications Source (If known): Project Specifications 15. Original Owner: **Denver Housing Authority** 16. Original/Historic Uses: Industrial/ Misc Recreation 17: Current Use: Industrial/ Misc Recreation 18. Historic Building/Structure Name (Typically first owner/occupant): Auraria Community Center 19. Owner name and address (If different from street address): **Denver HOUSING AUTHORITY** LOTS 13 TO 20 INC BLK 15 HUNTS PO BOX 40305 ADD DENVER, CO 80204-0305 20: Historical background (Describe briefly history of property, important occupants, historic events, etc.): This lot was initially owned by Alexander Cameron Hunt (4th Territorial Governor) beginning in the 1860s. In 1965, the Denver Housing Authority acquired Lots 13 -20 on which had stood a half dozen residences since the 1880s. Denver Housing Authority created the Auraria Community Center in 1954 to provide services to residents at the North and South Lincoln Park Homes, located north and south of Lincoln Park. This facility was dedicated in December 1966 by Mayor Tom Currigan. It has housed a number of community organizations including the West Side Coalition, the West Side Action Center, the Greater Auraria Neighborhood Association (GANAS), Richard T. Castro Family Center (1999), the Broadway Assistance Center and Denver Inner City Parish. Please see Smith's Chapel (910 Galapago St, Denver) individual landmark designation application for detailed information about the Denver Inner City Parish organization and history. 21. Attachments (Historic photos, newspaper articles, other information that is important to this property's history)? □No If yes, please list and describe attachments and sources: REVIEW BOX - TO BE COMPLETED BY LANDMARK PRESERVATION STAFF - PLEASE DO NOT REMOVE THIS BOX: Checked by: Date: **Summary of Information Updated on Form:** 



**Photo: West elevation** 

#### **IDENTIFICATION:**

1. District Name: La Alma Lincoln Park Historic Cultural District

2. Building/Structure Street Address: 1232 Mariposa

**3. Date of Construction**: 1883 **Source (If different from assessor):** 1883 City Directory

#### **ARCHITECTURAL - PRIMARY:**

4. Architectural Style/Building type (Ex. Victorian/Residence): Front Gable

**5. Primary Exterior Wall Material(s):** Wood/ Permastone Veneer & Aluminum Siding

6: Primary Exterior Roof Material(s): Asphalt

- **7. General Architectural Description:** 1 story, 775 sqft., front gable with overhanging eaves. Front gable face clad in aluminum lap siding with small fixed window with architrave moulding. 1<sup>st</sup> story main façade clad in permastone. Two tall narrow 1/1, double-hung vinyl sash windows sited north of off-center entrance with architrave moulding; projecting, Craftsman-inspired full-width gable roofed porch with open trusses & exposed rafters, permastone pier supports and solid balustrade.
- 7a. Distinctive Features: Permastone and front proch
- **8: Construction History (Dates of major additions, alterations, demolitions):** Wood frame claded with permastone & aluminum front gable; original windows replaced. Porch altered to Craftsman-inspired style. Gable face opening altered from arched to architrave moulding. **Source (If known):** 5DV6127, 1999
- 9: Landscape or Special Setting Features (Include historic and non-historic features, such as location facing onto parkway, fences, changes to front yard slope, etc.): Concrete walkway flush with sidewalk; yard separated by 4' chainlink fence.
- 10: Associated existing buildings, features, or objects (Such as accessory structures, garages, etc.), including approximate dates of construction if known: None

#### **RECORDING INFORMATION:**

**11. Date Form Completed**: March 2018 **12. Completed by**: Fairhill & Co.

**HISTORICAL:** 

13. Architect (If known):

Source (If known):

Source (If known):

**15. Original Owner:** George H. Scott Source (If known): 1883 City Directory

16. Original/Historic Uses: Residence17: Current Use: Residence

18. Historic Building/Structure Name (Typically first owner/occupant): Scott/Vantorno

19. Owner name and address (If different from street address):

LEAL, CHRISTINA A
CHAVEZ, CONNIE FRANCES

L 12 BLK 15 HUNTS ADD

#### 20: Historical background (Describe briefly history of property, important occupants, historic events, etc.):

The lot was initially owned by Alexander Cameron Hunt (4<sup>th</sup> Territorial Governor) beginning in the 1860s. From 1883 to 1889, George H. Scott, an engineer for Denver & Rio Grande Railroad lived at "287 S. 9<sup>th</sup>", which became 1232 Mariposa, although the Denver Assessor record indicates a construction date of 1890. A frame dwelling appears on the 1887 Robinson map. In 1893, the City Directory lists Sidney L. Willson, a clerk with the Colorado Ice and Storage Company living here. From 1924 to after 1945, Ralph & Mary Yantorno lived here. Mr. Vantorno was a laborer for the City.

This house has been owned by the Leal Family since at least 1999; Eva C. Leal was the resident owner in 1999.

#### History of Yantorno family who lived in 1232 Mariposa st from the greatgrand daughter, Patti Antonio:

"My great grandparents, Ralph and Mary Yantorno lived in the Lincoln Park house at 1232 Mariposa st. from approximately 1918 to post WWII. By the mid 1950's they had moved to the Valverde neighborhood. They raised five sons in the little corner house. They also had one daughter who died very young. Five of their six children were born while they lived on Mariposa Street. According the census some of their relatives also lived on the same block.

Ralph & Mary Yantorno were Italian immigrants from southern Italy. Their given names were Rafaelle Iantorno and Maria Rosario Calomino. Their names became anglicized in America. He arrived first in America. Like all immigrants he was looking for a better life. He made his way west to work on the railroad. He found work in Denver and lived in the "Bottoms", an area near the Platte River close to the rail yards. He later returned to Italy married and fathered his oldest son, my grandfather. My grandfather was about 4 years old when he and his mother travelled alone to America to join him. An incredible journey for a young women and her small son- neither spoke English. My grandfather became known as Frank Antonio. His given name was Emilio Francesco lantorno, his parents called him Millie. In 1921, my grandfather was living in the Mariposa house with his parents, wife and baby son, my father.

My great grandfather, Ralph, worked for the city of Denver as a street sweeper. My grandfather, Frank, became a Denver Firefighter. My father, Frank Antonio Jr., was a Denver Policeman."

21.	Attachments (Historic photos,	newspaper articles,	other information that	t is important to this	property's history)?
	es es				

If yes, please list and describe attachments and sources: 5DV6127, 1999



Ralph and Mary Yantorno with sons, (circa 1945-1948) Source: Family photo from Patti Antonio



Ralph and Mary Yantorno with Frank Antonio Jr., Patti's father, (circa 1945-1948) Source: Family photo from Patti Antonio

#### REVIEW BOX - TO BE COMPLETED BY LANDMARK PRESERVATION STAFF - PLEASE DO NOT REMOVE THIS BOX:

Checked by: Date:

**Summary of Information Updated on Form:** 



**Photo: West elevation** 

#### **IDENTIFICATION:**

1. District Name: La Alma Lincoln Park Historic Cultural District

2. Building/Structure Street Address: 1238 Mariposa

3. Date of Construction: 1883 Source (If different from assessor): 1883 City Directory

#### **ARCHITECTURAL - PRIMARY:**

4. Architectural Style/Building type (Ex. Victorian/Residence): Front Gable5. Primary Exterior Wall Material(s): Frame clad with vinyl siding

6: Primary Exterior Roof Material(s): Asphalt

- **7. General Architectural Description:** 1.5 stories, 633 sqft., with projecting front gable with small double-hung vinyl window & shutters on gable face; overhanging eaves. Parlor window now a 3-part vinyl in slider style with shutters and north of entrance is small 1/1, double-hung vinyl window. Off-center entrance exits directly onto concrete stoop.
- **8: Construction History (Dates of major additions, alterations, demolitions):** Original partial-width porch enclosed creating new entrance with paneled door with small glazed windowto the north; front façade altered with new window opening; walls clad in aluminum siding; new skylight in west slope of roof **Source (If known):** 5DV6128,1999
- 9: Landscape or Special Setting Features (Include historic and non-historic features, such as location facing onto parkway, fences, changes to front yard slope, etc.): Concrete walkway flush with sidewalk; yard separated by 4' wrought iron fence; portion of yard now hardscape.
- 10: Associated existing buildings, features, or objects (Such as accessory structures, garages, etc.), including approximate dates of construction if known: Detached garage

#### **RECORDING INFORMATION:**

**11. Date Form Completed**: March 2018 **12. Completed by**: Fairhill & Co.

HISTORICAL: 13. Architect (If known): 14. Builder/Contractor (If known):	Source (If known): Source (If known):		
<ul><li>15. Original Owner: Annie Elizabeth Giltner</li><li>16. Original/Historic Uses: Residence</li><li>17: Current Use: Residence</li></ul>	Source (If known): City Directories		
18. Historic Building/Structure Name (Typically first owner	r/occupant): Giltner		
19. Owner name and address (If different from street address	ress):		
SWENSON, CAROLYN J	L 11 BLK 15 HUNTS ADD		
20: Historical background (Describe briefly history of property, important occupants, historic events, etc.): The lot was initially owned by Alexander Cameron Hunt (4 <sup>th</sup> Territorial Governor) beginning in the 1860s. In 1883, a Miss Annie E. Giltner was living at "287 S. 9 <sup>th</sup> ", which became 1238 Mariposa where she remained at least through 1893. Although the Denver Assessor record indicates a construction date of 1888, the frame dwelling is depicted on the 1887 Robinson map as well as the 1905 Baist map. In the 1887 city directory she is listed as a dressmaker. In 1890, Miss Giltner shared the house with Mrs. Miranda G. Warren. In 1893, Fred Warren also lived here as well; he was affiliated with Simmons & Warren, real estate.  In 1911, Annie B. Williams acquired the property who continued to own the parcel until the 1940s. From 1940 1945, Cecil E. and Frances Ball were the resident owners. Mr. Ball was a shopman with the Denver & Rio Grande Railroad.  In 1999, Kate Tenorio was the resident owner.			
21. Attachments (Historic photos, newspaper articles, other information that is important to this property's history)?  ☐ Yes If yes, please list and describe attachments and sources: 5DV6128,1999			
REVIEW BOX - TO BE COMPLETED BY LANDMARK P	PRESERVATION STAFF – PLEASE DO NOT REMOVE THIS BOX:		
Checked by: Date Summary of Information Updated on Form:	:		



**Photo: West elevation** 

#### **IDENTIFICATION:**

1. District Name: La Alma Lincoln Park Historic Cultural District

2. Building/Structure Street Address: 1242 Mariposa

3. Date of Construction: 1883 Source (If different from assessor): 1883 City Directory

#### **ARCHITECTURAL - PRIMARY:**

4. Architectural Style/Building type (Ex. Victorian/Residence): Queen Anne Cottage

5. Primary Exterior Wall Material(s): Brick6: Primary Exterior Roof Material(s): Asphalt

- **7. General Architectural Description**: 1 story, 730 sqft., pyramidal hipped roof with flat top and projecting brick front gable with diamond-shaped ornamental panel & wide barge boards; overhanging eaves. Projecting partial-width front porch with shed roof & pediment with arched cut-out over the off-center entrance, supported by 6 spindle columns supports & brackets on concrete base & solid concrete balustrade. South of the entrance are the original two tall, narrow 1/1, double hung wood windows surrounded by wood incised crowns with Eastlake floral motif hood molds, stone sills & brick lintel and sill courses.
- 7a. Distinctive Features: Front porch, decorative window hoods, string course, window in gable end, stone sills & brick lintel
- **8: Construction History (Dates of major additions, alterations, demolitions):** Masonry painted, entrance door replaced, iron security bars added to window openings, panel in gable face may not be original. **Source (If known):** 5DV6129, 1999
- 9: Landscape or Special Setting Features (Include historic and non-historic features, such as location facing onto parkway, fences, changes to front yard slope, etc.): Concrete walkway flush with sidewalk; yard separated by 4' chainlink fence.
- 10: Associated existing buildings, features, or objects (Such as accessory structures, garages, etc.), including approximate dates of construction if known: Detached garage

#### **RECORDING INFORMATION:**

**11. Date Form Completed**: March 2018 **12. Completed by**: Fairhill & Co.

HISTORICAL: 13. Architect (If known):		Source (If known):	
14. Builder/Contractor (I	f known):	Source (If known):	
15. Original Owner: 16. Original/Historic Use: 17: Current Use:	Frederick W. Greggs s: Residence Residence	Source (If known): 1883 City Directory	
18. Historic Building/Stru	icture Name (Typically first owne	r/occupant): Greggs	
19. Owner name and add	dress (If different from street add	ress):	
PASCAL, JOHN			
1244 MARIPOSA DENVER, CO 8020		LOT 10 BLK 15 HUNTS ADD	
20: Historical background (Describe briefly history of property, important occupants, historic events, etc.):  The lot was initially owned by Alexander Cameron Hunt (4 <sup>th</sup> Territorial Governor) beginning in the 1860s. Frederick W. Greggs, a bricklayer, moved to 283 S. 9 <sup>th</sup> in 1883 that became 1242 Mariposa. Mr. Greggs lived here at least through 1887. This brick dwelling is also depicted on the 1887 Robinson Map although the Denver Assessor records indicate a construction date of 1890. By 1893, this was the home of John J. Krotter, whose occupation was "collector". From 1924 to 1928, John & Josephine Krauss rented here. In 1931, Joseph H. & Daisy L. Kersteins lived here. In 1940, Frank & Helen M. Wright were the residents. Mr. Wright was an employee of the Colorado Sanitary Wiping Cloth Company. In 1945, John F. & Anna Bellendier rented here.  John Pascal has been the property's owner since 1995 and has lived next door at 1244-46 Mariposa for more than 20 years.  21. Attachments (Historic photos, newspaper articles, other information that is important to this property's history)?  □ Yes  If yes, please list and describe attachments and sources: 5DV6129, 1999			
REVIEW BOX - TO BE	COMPLETED BY LANDMARK I	PRESERVATION STAFF – PLEASE DO NOT REMOVE THIS BOX:	
Checked by: Summary of Information	Date n Updated on Form:	<b>:</b> :	





Photo: West elevation

#### **IDENTIFICATION:**

District Name: La Alma Lincoln Park Historic Cultural District
 Building/Structure Street Address: 1244-1246 Mariposa

3. Date of Construction: 1882 Source (If different from assessor): 1882 City Directory

#### **ARCHITECTURAL - PRIMARY:**

4. Architectural Style/Building type (Ex. Victorian/Residence): Queen Anne Cottage with Commercial frontage

5. Primary Exterior Wall Material(s): Brick, Stucco, Wood

6: Primary Exterior Roof Material(s): Asphalt

- **7. General Architectural Description:** 1 story, 909 sqft., pyramidal hipped roof with flat top residence with projecting front gable with wide, etched, Eastlake barge board; overhanging eaves. Attached to & projecting west from dwelling is a 1 story, flat roof commercial structure. West elevation of the store front has ornately ornamented cast iron cornice with paneling, corner brackets, dental & other moldings. A centered inset entrance has double, wood paneled doors & Queen Anne style transom with address lettered in clear rectangular glazing panel surrounded by small rectangles of opaque glass alternating with small squares of colored glass. Entrance has full height iron securty doors & panel. Entrance is flanked by bays with triparte featuring center sections of two wood panels, kickplates of beadboard & clerestory windows in same layout as entrance transom. Walls of commercial portion are stuccoed. Stone foundation.
- 8: Construction History (Dates of major additions, alterations, demolitions): 1892, commercial front constructed by original owner and operated as grocery. Masonry painted Source (If known): 1892 Building permit, 5DV4441, 1999
- 9: Landscape or Special Setting Features (Include historic and non-historic features, such as location facing onto parkway, fences, changes to front yard slope, etc.): Store front has zero set back & sits one-step up from sidewalk. Residence hidden by commercial structure except for roof form.
- 10: Associated existing buildings, features, or objects (Such as accessory structures, garages, etc.), including approximate dates of construction if known: Carriage House and detached garage.

#### **RECORDING INFORMATION:**

**11. Date Form Completed**: March 2018 **12. Completed by**: Fairhill & Co.

13. Architect (If known):	Source (If known):		
14. Builder/Contractor (If known):	Source (If known):		
<ul><li>15. Original Owner: Ferdinand Federlin</li><li>16. Original/Historic Uses: Residence</li><li>17: Current Use: Residence</li></ul>	Source (If known): 1882 City Directory		
18. Historic Building/Structure Name (Typically first owner/	<b>/occupant):</b> Federlin / Pascal		
19. Owner name and address (If different from street address	ess):		
PASCAL, JOHN LOT	9 BLK 15 HUNTS ADD		
years, this property operated as a local grocery. The 1882 Ci became 1246 Mariposa, now addressed as 1244-46 Mariposa date of 1900. The 1884 directory lists him as a carpenter wo was listed as cabinetmaker. In 1892, Mary Federlin's husban operated as a grocery. In 1893, Mrs. Augusta Himmelheber in Denver directories in the early 1890s was Daniel Himmelh In 1924, C.M. and Amelia Daugherty operated a grocery in the	Territorial Governor) beginning in the 1860s. For more than 50 ity Directory lists Ferdinand Federlin living at 281 S. 9 <sup>th,</sup> which a, although the Denver Assessor record indicates a construction orking for the Denver & Rio Grande Railroad. Later his occupation and Fred constructed a commercial front to this property that Mary is listed living at this address. The only other "Himmelheber" listed eber, who filed the building permit for 1226-1228 Lipan.  The building. By 1928, W. J. and Lillian M. Monypeny were the was listed as a grocer at this location. In 1945, the city directory lists d his wife, Felicita as grocers who rented the property.		
21. Attachments (Historic photos, newspaper articles, other information that is important to this property's history)? ☐ Yes If yes, please list and describe attachments and sources: 5DV4441, 1999			
REVIEW BOX - TO BE COMPLETED BY LANDMARK PF	RESERVATION STAFF – PLEASE DO NOT REMOVE THIS BOX:		
Checked by: Date: Summary of Information Updated on Form:			

**HISTORICAL:** 





Photo: West elevation 2017 Undated, ca. 1965

#### **IDENTIFICATION:**

1. District Name: La Alma Lincoln Park Historic Cultural District

2. Building/Structure Street Address: 1254 Mariposa

**3. Date of Construction**: 1883 **Source (If different from assessor):** 1883 City Directory

#### **ARCHITECTURAL - PRIMARY:**

4. Architectural Style/Building type (Ex. Victorian/Residence): Queen Anne Cottage

**5. Primary Exterior Wall Material(s):** Wood frame with aluminum or possibly fiberglass cladding

**6: Primary Exterior Roof Material(s):** Asphalt

- **7. General Architectural Description:** 1 story, 852 sqft., front gable with overhanging eaves, full-width front porch with hip roof & original wood turned porch supports that are fluted & chamfered square columns atop square bases, dentil molding; brackets; cut & sawn frieze with star & floral ornaments & pendants with no railing on concrete base. Gable face has small, 1/1, double-hung vinyl window trimmed in wood with small louvered vent above. Off-center entrance with paneled door sits north of two differently-sized square slider style 8-light vinyl windows trimmed in wood.
- 7a. Distinctive Features: Front porch
- 8: Construction History (Dates of major additions, alterations, demolitions): Front façade window openings altered and tall narrow wood windows replaced by square metal slider style; gable face wood window replaced. Low pedimented lintel over entrance removed. Original wood clapboard siding replaced or cladded with vinyl.

  Source (If known): 5DV2913, 1999
- 9: Landscape or Special Setting Features (Include historic and non-historic features, such as location facing onto parkway, fences, changes to front yard slope, etc.): Sandstone walkway flush with sidewalk; hardscaped yard with round brick planter separated by 4' chainlink fence.
- 10: Associated existing buildings, features, or objects (Such as accessory structures, garages, etc.), including approximate dates of construction if known: Shed

#### **RECORDING INFORMATION:**

**11. Date Form Completed**: March 2018 **12. Completed by**: Fairhill & Co.

HISTORICAL: 13. Architect (If known): 14. Builder/Contractor (If	known):	Source (If known): Source (If known):	
<ul><li>15. Original Owner:</li><li>16. Original/Historic Uses</li><li>17: Current Use:</li></ul>	Livingston S. Lawyer :: Residence Residence	Source (If known): 1882 City Directory	
18. Historic Building/Strue	cture Name (Typically first owner/	<b>/occupant):</b> Lawyer	
PASTRANA, JESI 3505 GRAY ST	ress (If different from street addre US JAVIER L 7 BL CO 80212-7142	ess): _K 15 HUNTS ADD	
The lot was initially owned Directory shows that Livin which became 1254 Marip	d by Alexander Cameron Hunt (4 <sup>th</sup> 1 gston S. Lawyer, a machinist & fore cosa, although the City Assessor rec 893. At this time, he worked as an	erty, important occupants, historic events, etc.): Territorial Governor) beginning in the 1860s. The 1883 City eman for J.W. Jackson, had moved from 321 8 <sup>th</sup> Street to 277 Secord indicates a 1890 construction date. Mr. Lawyer lived at the engineer for the American Water Works Company. The 1887	his
		rabeth Green rented here from 1928 to 1931. In 1940, Alf and . In 1945, Oscar M. and Henrietta Schreffler rented here.	d Mary
	lvira Pastrana became the owner/r rana currently owning the property.	resident and the house remains under Pastrana family owners r. Elvira still lives in this home.	hip,
□Yes	c photos, newspaper articles, othe cribe attachments and sources: 5D	er information that is important to this property's history)?	
REVIEW BOX - TO BE	COMPLETED BY LANDMARK PR	RESERVATION STAFF – PLEASE DO NOT REMOVE THIS BE	OX:
Checked by:	Date:		

Summary of Information Updated on Form:



**Photo: West elevation** 

#### **IDENTIFICATION:**

1. District Name: La Alma Lincoln Park Historic Cultural District

2. Building/Structure Street Address: 1258 Mariposa

3. Date of Construction: 1882 Source (If different from assessor): 1882 City Directory

#### **ARCHITECTURAL - PRIMARY:**

4. Architectural Style/Building type (Ex. Victorian/Residence): Italianate Cottage

**5. Primary Exterior Wall Material(s):** Wood frame/vinyl cladding

**6: Primary Exterior Roof Material(s):** Asphalt

- **7. General Architectural Description:** 1 story, 1049 sqft., front gable with overhanging eaves, tall narrow 1/1, double-hung vinyl windows flanking centered entrance with transom with new metal clad door with upper portion in lattice-light configuration. Full-width front porch with hip roof & center pediment above entrance supported by 6 posts (some square & some turned) and no railing, transom over front door
- 7a. Distinctive Features: Door transom
- **8: Construction History (Dates of major additions, alterations, demolitions):** Possible later rear additions to the home occurred (unknown date); Non-original lap siding; non-original door & windows; porch supports altered. **Source (If known):** 5DV6131, 1999
- **9: Landscape or Special Setting Features:** Concrete walkway flush with sidewalk; hardscape yard separated by 3' chainlink fence.
- 10: Associated existing buildings, features, or objects: Shed

#### RECORDING INFORMATION:

**11. Date Form Completed**: March 2018 **12. Completed by**: Fairhill & Co.

15. Original Owner: 16. Original/Historic Use 17: Current Use:	Kinzer E. Backensto es: Residence Residence	Source (If known): 1882 City Directory	
18. Historic Building/Str	ucture Name (Typically first owne	er/occupant): Backensto/Neujahr	
19. Owner name and ad	dress (If different from street add	dress):	
ZIJI, JOHANNA VAN	I		
17838 E EASTER PL		LOT 6 BLK 15 HUNTS ADD	
FOXFIELD, CO 8001	.6-1691		
The lot was initially owned were two families named Backensto, both clerks for	ed by Alexander Cameron Hunt (4 d Backensto who lived in West De or Denver & Rio Grande railroad ([	perty, important occupants, historic events, etc.):  th Territorial Governor) beginning in the 1860s. In the 1880s, the nver. The 1882 City Directory indicated Kinzer E. & Warren E. DxRG) moved here when it was addressed as 275 S. 9th (1258 o residing here in 1882 was Horace G. Kram, a foreman with the	
for 275 S. 9 <sup>th</sup> (1258 Mari <sub>j</sub> Backensto returning to li continuing to reside here	posa) could be found in the 1883 ( ve here (1258 Mariposa). The 188 e along with William L. Backensto,	riposa) along with Clara Backensto (no occupation given). No list City Directory. In 1884, the City Directory lists Clara, K.E., & Was directory lists Clara, and K.E., still working as a clerk for DxRC a paper hanger. They remained here through 1888 when Erast o's could be found residing in Denver in 1889 or later.	arren E. G
date. In 1893, the city di		ot although the Denver Assessor record indicates an 1890 consist, a stone cutter for John D. McGilvrary & Company, and George's occupants.	
residing here through at became the resident own	least 1937 when Rosa E. Jones ac ners; Mr. Ommerman was a linem	1924, Leo H. & Emilie A. Neujahr were listed as the resident ow quired the property. In 1939, Samuel C. & Nellie M. Ommerma ann for the telephone company. They resided here at least thro 3 or 1974. In 1999, Christine J. Roybal was the owner/resident	in ough
☐ Yes	ric photos, newspaper articles, ot	her information that is important to this property's history)?	
REVIEW BOX - TO BI	E COMPLETED BY LANDMARK	PRESERVATION STAFF – PLEASE DO NOT REMOVE THIS E	вох:
Checked by: Summary of Information	Date on Form:	e:	
La Alma Lincoln Park (125	58 Mariposa)	Prepared by Fairhill & Co.	Page 2

Source (If known):

Source (If known):

**HISTORICAL:** 

13. Architect (If known):

14. Builder/Contractor (If known):



Photo: West elevation

#### **IDENTIFICATION:**

1. District Name: La Alma Lincoln Park Historic Cultural District

2. Building/Structure Street Address: 1262 Mariposa

**3. Date of Construction**: 1883/1889 **Source (If different from assessor):** 1883 City Directory

#### **ARCHITECTURAL - PRIMARY:**

4. Architectural Style/Building type (Ex. Victorian/Residence): Terrace

5. Primary Exterior Wall Material(s): Masonry/Stucco

**6: Primary Exterior Roof Material(s):** Asphalt

- **7. General Architectural Description:** 1 story, 812 sqft., rectangular dwelling with a flat roof and a flat parapet clad in stucco. Permastone clads the west façade below the window sill and surrounding the off-center entrance. Over the entrance is a projecting shed roof partial-width porch with pediment with an arched cut-out supported by 6 spindle columns with delicate brackets and spindle frieze on a concrete base. South of entrance is large plate glass window. Stone "garage" along alley.
- 7a. Distinctive Features: Front porch
- **8: Construction History (Dates of major additions, alterations, demolitions):** Façade altered by addition of thick stucco, partial permastone cladding, and window opening configuration was converted to large rectangular shape.

Source (If known): 5DV2914, 1999

- 9: Landscape or Special Setting Features (Include historic and non-historic features, such as location facing onto parkway, fences, changes to front yard slope, etc.): Sandstone walkway flush with sidewalk; landscaped yard separated by modern 4' wrought iron fence
- 10: Associated existing buildings, features, or objects: Detached stone "garage" sits along alley at the rear of the property.

#### **RECORDING INFORMATION:**

**11. Date Form Completed**: March 2018 **12. Completed by**: Fairhill & Co.

HISTORICAL:  13. Architect (If known):  14. Builder/Contractor (If known):	Source (If known): Source (If known):
<ul><li>15. Original Owner: Warren E. Backensto</li><li>16. Original/Historic Uses: Residence</li><li>17: Current Use: Residence</li></ul>	Source (If known): 1883 City Directory
18. Historic Building/Structure Name (Typically first owner/o	<b>Descripant):</b> Backensto/Showman
19. Owner name and address (If different from street address	ss):
VIGIL, LINDA M. L	5 BLK 15 HUNTS ADD
20: Historical background (Describe briefly history of property, important occupants, historic events, etc.):  The lot was initially owned by Alexander Cameron Hunt (4 <sup>th</sup> Territorial Governor) beginning in the 1860s. In the 1880s, there were two families named Backensto who lived in West Denver. The 1882 City Directory listed Kinzer E. & Warren E. Backensto, both clerks for Denver & Rio Grande (DxRG) railroad as having moved to 275 S. 9 <sup>th</sup> (1258 Mariposa) after not being listed in the 1881 directory. In 1883, both moved next door, to this residence at 273 S. 9 <sup>th</sup> (1262 Mariposa), along with Clara Backensto (no occupation given). In 1884, the City Directory indicates that Clara, K.E., & Warren E. Backensto moved back to 275 S. 9 <sup>th</sup> (1258 Mariposa), and no listing for 1262 Mariposa was found in the 1884 city directory.  In 1885, Warren E. Backensto was listed as living at 434 S. 11 <sup>th</sup> , which is in the 900 block of Kalamath and, at this time he worked as a collector for Denver & Rio Grande railway. In 1886, Warren Backensto returned here, to 273 S. 9 <sup>th</sup> (1262 Mariposa) where he remained through 1888, next door to Clara, Kinzer, and William Backensto at 1258 Mariposa. In 1888, Warren was working as a clerk for The Fair. No Backensto's were found residing in Denver in 1889.	
The 1887 Robinson map depicts a masonry structure on this lot aligned with the frame structure on the lot to its south. This matches the building type of those residences that remain on these lots, #5 and #6 in this block. Yet, building permit records show that H.D. Showman filed a permit in 1889 for a one-story brick dwelling on this lot to cost \$400. Harry D. Showman was listed in the 1888 city directory as living at 2233 Champa; in 1889,he had moved here, to 1262 S. 9 <sup>th</sup> (Mariposa). Mr. Showman worked as a post office clerk.	
In 1924, Samuel & Reline Slee lived here. In 1928, Henry A.& Anna M. Pepin were the home's occupants at least through 1933. In 1940, this was the home of John J. Cryan, Jr. and his wife Emma; Mr. Cryan was a watchman at the Hungarian Flour Mill. In 1945, Adam J. and Emilia Frantz were the resident owners.	
In 1999, the residence was owned by Carlos N. & Loyola L. Sa	lazar who lived elsewhere.
21. Attachments (Historic photos, newspaper articles, other information that is important to this property's history)?  ☐ Yes If yes, please list and describe attachments and sources: 5DV2914, 1999	

Date:

**Summary of Information Updated on Form:** 

Checked by:



**Photo: West elevation** 

#### **IDENTIFICATION:**

1. District Name: La Alma Lincoln Park Historic Cultural District

2. Building/Structure Street Address: 1266 Mariposa

3. Date of Construction: 1883 Source (If different from assessor): 1883 City Directory

#### **ARCHITECTURAL - PRIMARY:**

4. Architectural Style/Building type (Ex. Victorian/Residence): Front Gable

**5. Primary Exterior Wall Material(s):** Stuccoed Wood Frame

**6: Primary Exterior Roof Material(s):** Asphalt

- **7. General Architectural Description:** 1 story, 627 sqft., front gable with overhanging eaves. A full-width projecting front porch with shed roof is enclosed with stuccoed walls and 2 large, multi-light windows. The new off-center entrance on the enclosed porch has paneled door topped by a narrow, 4-light, fixed transom and a decorative security door. Gable face has small fixed multi-light window with original architrave trim.
- **8: Construction History (Dates of major additions, alterations, demolitions):** Front porch enclosed. **Source (If known):** 5DV6132, 1999
- 9: Landscape or Special Setting Features (Include historic and non-historic features, such as location facing onto parkway, fences, changes to front yard slope, etc.): Concrete walkway flush with sidewalk; yard separated by 3' chainlink fence.
- 10: Associated existing buildings, features, or objects (Such as accessory structures, garages, etc.), including approximate dates of construction if known: Detached garage

#### **RECORDING INFORMATION:**

**11. Date Form Completed**: March 2018 **12. Completed by**: Fairhill & Co.

13. Architect (If known):		Source (If known):
14. Builder/Contracto	•	Source (If known):
15. Original Owner:		Source (If known):
16. Original/Historic	<b>Uses:</b> Residence	
17: Current Use:	Residence	
18. Historic Building/Structure Name (Typically first owner/occupant): Smith/ Lee (current resident)		

19. Owner name and address (If different from street address):

LEE, SHERRY LEAL

LOT 4 BLK 15 HUNTS ADD

#### 20: Historical background (Describe briefly history of property, important occupants, historic events, etc.):

The lot was initially owned by Alexander Cameron Hunt (4<sup>th</sup> Territorial Governor) beginning in the 1860s. In the early 1880s, this residence was addressed as 271 S. 9<sup>th</sup>, which became 1264 S. 9<sup>th</sup> in 1887 and in the following year, the address converted to 1266 s 9<sup>th</sup> (Mariposa), confirmed by the property's lot number.

The earliest resident found at this address was in 1883, although the Denver Assessor record indicates a construction date of 1890. The 1887 Robinson map depicts a wood dwelling on this lot, # 4. David H. Leonard, a machinist, resided at 271 s 9<sup>th</sup> for only 1883. The previous year, 1882, he had lived next door at 269 s. 9<sup>th</sup> (1268 Mariposa), in the house owned by John C. Ward.

In 1884, William J. O'Hara moved here and stayed until 1887 when he moved to 1332 S. 11<sup>th</sup> (Kalamath-extant). For one year Edgar F. Ballou, a car repairer, became this house's occupant but moved up the street in 1888 to "1272 S. 9<sup>th</sup>" (demolished) and moved again the following year to 1278 Mariposa (a recently-constructed duplex). In 1888, William Hind resided at 1266 s 9th. He was a cabinet maker for Halleck Lumber Co. In April that year, Mr. Hind purchased the lots and eventually built 1135-1139 Lipan (extant), where he moved in 1889.

The 1893 city directory lists William J. Goetzen, a clerk, as 1266's occupant but by 1894, he too, had moved away.

Ownership of the property was conveyed in May 1902 to The Peniel Trust Association, which was listed as a religious organization by the Colorado Secretary of State. Then, in April 1917, the property was conveyed to Theresa Smith and remained under her ownership throughout the 1940s. In the 1924, this was the rented home of James W. Ownesworth. Fred P. and Josephine L. Condrey rented here between 1928 and 1931. Walter F. Gahan, an employee of Western Elaterite Roofing, rented here with his wife Josephine between 1940 and 1945. No listing was found for 1963 but Elsie Ward resided here in 1974.

Since 1993, Sherry Leal Lee has been the resident owner.

21. Attachments (Historic photos	, newspaper articles, other i	nformation that is importa	nt to this property's history)
□ Yes			

If yes, please list and describe attachments and sources: 5DV6132, 1999

REVIEW BOX - TO BE COMPLETED BY LANDMARK PRESERVATION STAFF – PLEASE DO NOT REMOVE THIS BOX:	
Checked by: Summary of Information Updated on Form:	Date:



**Photo: West elevation** 

#### **IDENTIFICATION:**

1. District Name: La Alma Lincoln Park Historic Cultural District

2. Building/Structure Street Address: 1268 Mariposa

3. Date of Construction: 1880 Source (If different from assessor): 1880 Census

#### **ARCHITECTURAL - PRIMARY:**

4. Architectural Style/Building type (Ex. Victorian/Residence): Front Gable
5. Primary Exterior Wall Material(s): Metal lap siding over masonry

6: Primary Exterior Roof Material(s): Asphalt

- **7. General Architectural Description:** 2 story, 1268 sqft., front gable with overhanging eaves, 2- tall, narrow, 1/1, double-hung vinyl sash windows sit north of off-center entrance with new metal, half-paneled door with 12-light glazing that is sheltered by partial-width front porch with enclosed gable roof porch supported by 4 thin spindle wood columns & 2 square columns on concrete base. Gable face clad in fishscale shingles with one large, 1/1 double-hung vinyl sash window without trim and walls clad in wide lap metal siding.
- **8: Construction History (Dates of major additions, alterations, demolitions):** Opening on gable face enlarged to accommodate double-hung sash window adding half-story to original floor plan. Shed roof dormer added to south slope of roof; gabled projection on rear with door on north wall. Porch altered; new door & windows on 1<sup>st</sup> story. **Source (If known):** 5DV6133, 1999
- 9: Landscape or Special Setting Features: Concrete walkway flush with sidewalk; yard surrounded by 3' composite slat fence.
- 10: Associated existing buildings, features, or objects (Such as accessory structures, garages, etc.), including approximate dates of construction if known: Detached brick garage

#### **RECORDING INFORMATION:**

**11. Date Form Completed**: March 2018 **12. Completed by**: Fairhill & Co.

14. Builder/Contractor (I	f known):	Source (If known):
15. Original Owner: 16. Original/Historic Use: 17: Current Use:	John C. Ward s: Residence Residence	Source (If known): 1880 Census
18. Historic Building/Stru	cture Name (Typically fir	st owner/occupant): Ward
19. Owner name and add VAN ZIJL, LUCAS VAN ZUL, JOHANN	W	reet address):  L 3 BLK 15 HUNTS ADD
The lot was initially owne oldest residences in the n Census lists J.C. Ward living	d by Alexander Cameron eighborhood although th ng on S. Ninth with his wit	For of property, important occupants, historic events, etc.): Hunt (4 <sup>th</sup> Territorial Governor) beginning in the 1860s. This is one of the e Denver Assessor record indicates a construction date of 1890. The 1880 fe Alice, and his son Frank. In 1881, John C. Ward's address is listed as 269 S. as a machinest for the Colorado Iron Works.
In 1882, the city directory indicates that Ward was residing at "226 34 <sup>th</sup> " while David H. Leonard was the resident here, at "269 S. 9 <sup>th</sup> " (now 1268 Mariposa). The following year Mr. Leonard moved next door to 1266 Mariposa and John Ward returned to this residence where he and his family continued to live at least through 1893. A masonry house is depicted on the 1887 Robinson map on this lot.		
The city directories for 1924 through 1940 list William & Mary Somerville as the resident owners. In 1945, Edward J. and Sally C. Valdez rented this home.		
Alphonso J. Roybal was t	he owner/resident in 199	9.
21. Attachments (Historic photos, newspaper articles, other information that is important to this property's history)?  ☐ Yes If yes, please list and describe attachments and sources: 5DV6133, 1999		
REVIEW BOX - TO BE	COMPLETED BY LAND	MARK PRESERVATION STAFF – PLEASE DO NOT REMOVE THIS BOX:
Checked by: Summary of Information	n Updated on Form:	Date:

Source (If known):

**HISTORICAL:** 

13. Architect (If known):



**Photo: West elevation** 

#### **IDENTIFICATION:**

District Name: La Alma Lincoln Park Historic Cultural District
 Building/Structure Street Address: 1278-1288 Mariposa

**3. Date of Construction**: 2002 **Source (If different from assessor):** 

9-

#### **ARCHITECTURAL - PRIMARY:**

4. Architectural Style/Building type (Ex. Victorian/Residence): New construction (no style)

**5. Primary Exterior Wall Material(s):** Wood frame/vinyl siding

6: Primary Exterior Roof Material(s): Asphalt

- **7. General Architectural Description:** 2 stories, 1460 sqft., each side of duplex with centered hip roof flanked by two 2-story projecting gables with painted fishscale shingles on gable face; partial-width balconies centered on each side of duplex with 40" high picket railings over a flat roofed front porch supported by turned columns; overhanging eaves. Each duplex half has off-centered entrance and two tall, rectangular, double-hung vinyl sash windows with wood trim. Each balcony accessed by painted half- paneled door with 9-light glazing in upper portion with 2" wood trim and a single small, rectangular, double-hung vinyl sash window with 2" wood trim. Off-set from each balcony is a fixed, octagonal window with wood trim.
- 8: Construction History (Dates of major additions, alterations, demolitions): No major additions Source (If known):
- 9: Landscape or Special Setting Features (Include historic and non-historic features, such as location facing onto parkway, fences, changes to front yard slope, etc.): Concrete walkway flush with concrete sidewalk; yard separated by 3' wood picket fencing
- 10: Associated existing buildings, features, or objects (Such as accessory structures, garages, etc.), including approximate dates of construction if known: Two detached garages

#### **RECORDING INFORMATION:**

**11. Date Form Completed**: March 2018 **12. Completed by**: Fairhill & Co.

HISTORICAL:		
13. Architect (If known):	Source (If known):	
14. Builder/Contractor (If known):	Source (If known):	
<ul><li>15. Original Owner:</li><li>16. Original/Historic Uses: Two single-family residences</li><li>17: Current Use: Duplex</li></ul>	Source (If known):	
18. Historic Building/Structure Name (Typically first owner/	occupant):	
19. Owner name and address (If different from street addre	ess):	
1278 Mariposa (Hunt's Add B15 L2 exc N 0.20ft)	1288 Mariposa (Hunt's Add B15 L1& N 0.20 ft of L2)	
Kelsey, Thomas	Clifton, Beverly	
128 W 4 <sup>th</sup> Ave	1901 E. 13 <sup>th</sup> Ave, 6E	
Denver CO 80223-1113	Denver CO 80206-2041	
The lot was initially owned by Alexander Cameron Hunt (4 <sup>th</sup> Territorial Governor) beginning in the 1860s. In the 1880s, the site of the current unit, 1278 Mariposa, was addressed as 267 S. 9 <sup>th</sup> and became 1272 S. 9 <sup>th</sup> in 1886, later Mariposa. In 1894, lots 1 & 2 were conveyed to Isabel B. Muller. As late as 1945, the residence was still addressed as "1272 Mariposa" and was rented to Edgar & Rebecca Leyba.  In the 1880s, the site of the current unit, 1288 Mariposa, was addressed as 265 S. 9 <sup>th</sup> and became 1278 S. 9 <sup>th</sup> in 1886, later Mariposa. As late as 1945, the residence was still addressed as "1278 Mariposa" and the home was rented to Max & Elizabeth Negretti.		
21. Attachments (Historic photos, newspaper articles, othe ☐No If yes, please list and describe attachments and sources:	r information that is important to this property's history)?	
REVIEW BOX - TO BE COMPLETED BY LANDMARK PR	RESERVATION STAFF – PLEASE DO NOT REMOVE THIS BOX:	

Date:

**Summary of Information Updated on Form:** 

Checked by:







Address: 1006 & 1016 N MARIPOSA ST	Contributing: □Yes ⊠No
Name (if known):	Style/Type: parking lot
Construction Date: 0	Accessory structures: na

Additional Information: Owner: HOUSING AUTHORITY OF THE CITY & COUNTY OF DENVER.

Building use: VCNT LAND R-X ZONE

This parking lot consists of the following addresses: 1006 & 1016 N Mariposa St, and 1125 & 1129 W 10<sup>th</sup> Ave.





Address: 1038 N MARIPOSA ST	Contributing: ⊠Yes □No
Name (if known):	Style/Type: Front Gable
Construction Date: 1890	Accessory structures: yes (noncontributing)
	5

Additional Information: Building Material: stucco. Building use: SINGLE FAMILY





Additional Information: Building Material: brick. Building use: SINGLE FAMILY

Distinctive Features: Craftsman porch, exposed roof rafters, wood paneling under roof overhang





Additional Information: Building Material: brick. Building use: SINGLE FAMILY

Distinctive Features: Dentils, kicked eaves, stone headers and sills, classical detailed porch

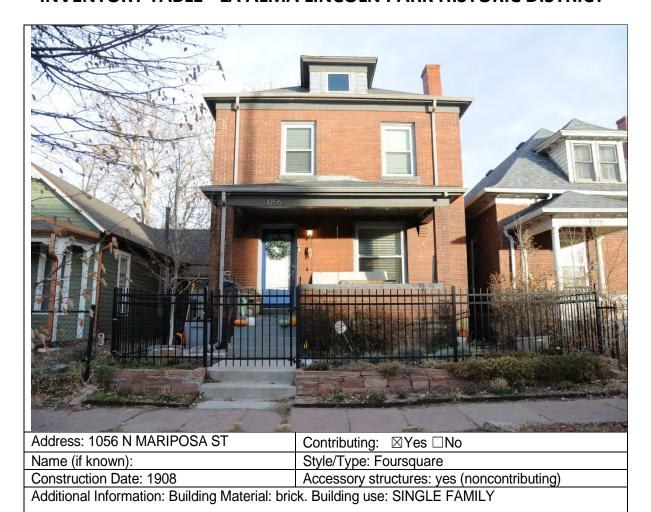





Additional Information: Building Material: brick. Building use: SINGLE FAMILY

Distinctive Features: Kicked eaves, stone headers and sills, arched door opening, classical detailed porch, decorative eave brackets









Style/Type: Italianate with Craftsman details Accessory structures: yes (noncontributing) Construction Date: 1899

Additional Information: Building Material: brick. Building use: SINGLE FAMILY