Community Planning and Development

Planning Services



201 W. Colfax Ave., Dept. 205 Denver, CO 80202 p: 720.865.2915 f: 720.865.3052 www.denvergov.org/CPD

TO: Denver City Council

FROM: Jason Morrison, Senior City Planner

DATE: August 26th, 2021

RE: Official Zoning Map Amendment Application #2021I-00023

Staff Report and Recommendation

Based on the criteria for review in the Denver Zoning Code, Staff recommends approval of Application #2021I-00023 by Denver City Council.

Request for Rezoning

Address: 2569 S. Federal Boulevard

Neighborhood/Council District: Harvey Park Neighborhood / Council District 2

RNOs: College View Neighborhood Association; South Mar

Lee/Brentwood/Sharon Park Neighbors; Southwest Denver

Unidos; Inter-Neighborhood Cooperation (INC)

Area of Property: 40,393 square feet or .95 acres

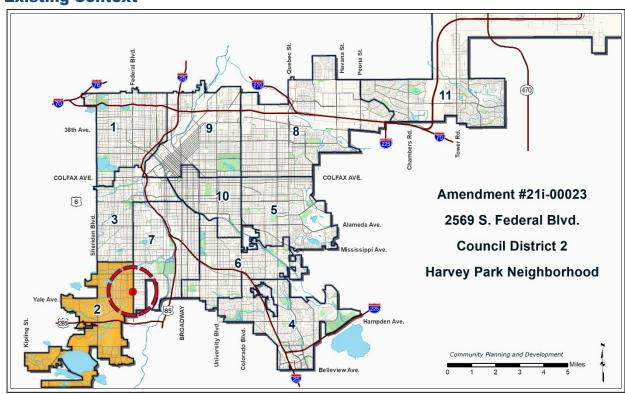
Current Zoning: S-SU-D Proposed Zoning: S-MU-5

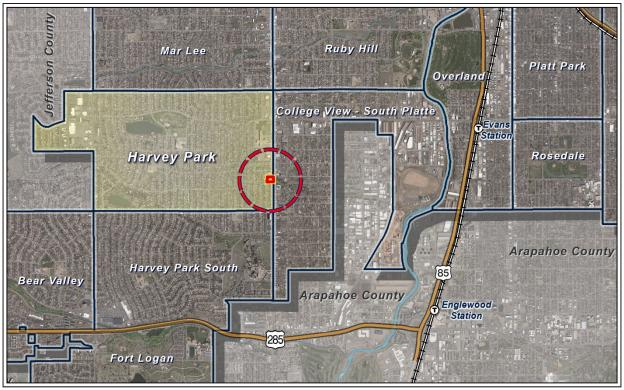
Property Owner(s): Archdiocese of Denver
Owner Representative: Nora Bland – Cushing Terrell

Summary of Rezoning Request

- The subject site is in the Harvey Park neighborhood on the southwest corner of S. Federal Boulevard and W. Vassar Avenue.
- In 2021, the existing church property went through a zone lot amendment and a parcel reconfiguration to create a new, vacant parcel.
- The Church of All Saints remains and is directly adjacent to the vacant parcel.
- The applicant is requesting this rezoning to have flexibility to construct 100% deed-restricted low-income senior housing financed with Low-Income Housing Tax Credits (LIHTC). Archdiocesan Housing will serve as developer as well as the owner/operator.
- The proposed zone district, S-MU-5 (<u>S</u>uburban <u>M</u>ulti-<u>U</u>nit <u>5</u> stories), allows for residential uses in the suburban house, duplex, row house, and apartment building forms up to a maximum height of five stories. Further details of the proposed zone district can be found in Article 3 of the Denver Zoning Code (DZC).
- The site is currently zoned S-SU-D (suburban context, single unit) which is a single-unit district allowing suburban houses with a minimum zone lot area of 6,000 square feet. Further details of the existing zone district can be found in Article 3 of the Denver Zoning Code (DZC).

Existing Context







The subject site is located in the Harvey Park neighborhood at the southwest corner of W. Vassar Avenue and S. Federal Boulevard. The area is predominately composed of single-unit residential buildings; however, the site sits immediately adjacent to S. Federal Boulevard which contains several commercial and multi-unit uses. The College View Community Center and College View Park are located across S. Federal Boulevard to the east. Gust Elementary School and College View Elementary School are located less than ¼ mile from the subject site to the southwest and southeast, respectively. The RTD 30 and 36 bus lines provide frequent transit along Federal Boulevard, with a bus stop located on the subject site.

The following table summarizes the existing context proximate to the subject site:

	Existing Zoning	Existing Land Use	Existing Building Form/Scale	Existing Block, Lot, Street Pattern
Site	S-SU-D	Public/Quasi-public	Vacant	Generally regular grid of streets interrupted by the
North	S-SU-D	Public/Quasi-public	2-story church	Church of All Saints
South	S-SU-D	Single-unit residential	Single-unit residential building, 1-2 stories with moderate setback with curb cuts and vehicle access from the front	Block sizes and shapes are consistent and rectangular to the north, west, and south becoming irregular to the east

	Existing Zoning	Existing Land Use	Existing Building Form/Scale	Existing Block, Lot, Street Pattern
East	OS-A	Park/Open Space	N/A	Vehicle parking generally to
West	S-SU-D	Public/Quasi-public	2-story church structure	the side or front of buildings (no alley access).

1. Existing Zoning



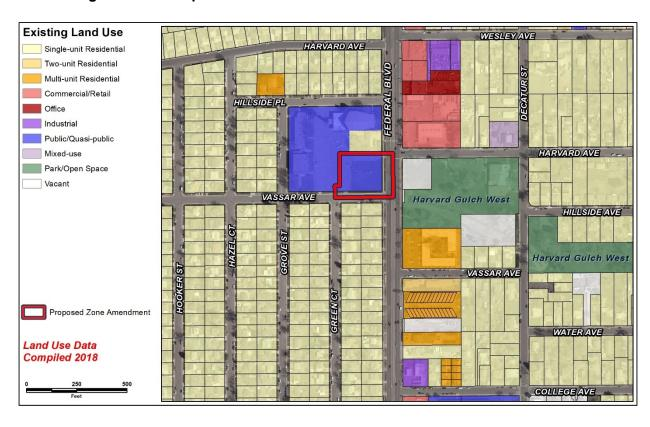
The existing zoning on the subject site is S-SU-D, which is a single-unit district in the Suburban Neighborhood context. It allows only the Suburban House building form with a minimum zone lot area of 6,000 square feet. Lots are typically 50 feet wide. Allowed accessory building forms are the detached garage and other detached accessory structures. The maximum allowed building height for primary structures is 30 to 35 feet (depending on lot width), and setback requirements are 5 feet for the sides and 12 to 20 feet for the rear. Primary street setbacks are block sensitive, depending on the setbacks of nearby structures. There is no minimum parking requirement for single-unit residential uses. For additional details of the zone district, see DZC Article 3.

2. View Plane

The *Ruby Hill Park View Plane* is applicable to the subject site and the intent of this view plane is to preserve the view of the Rocky Mountains (west of the subject site) from Ruby Hill Park (northeast of the site) and "no part of any structure within the view plane may exceed an elevation of 5,354 feet above mean sea level plus on and seven-tenths feet for each 100 feet that said part of structure is horizontally distant from the reference point" (DRMC Sec. 10-60.b). As a result, the site is subject to maximum height restriction of approximately 100 feet.

The proposed S-MU-5 zone district has a maximum allowable building height of 65 feet (depending on building form) and, therefore, the site is not impacted by the *Ruby Hill Park View Plane*.

3. Existing Land Use Map



4. Existing Building Form and Scale

All images are from Google Street View.



Subject site facing west from S. Federal Boulevard



College View Community Center east of the subject site, facing east from S. Federal Boulevard



Single-unit residential south of the subject site, facing west from S. Federal Boulevard



Two-story church use west of the subject site, facing east from S. Grove Street



All Saints Church north of the subject site, facing west from S. Federal Boulevard.

Proposed Zoning

The requested zoning on the subject site is S-MU-5 (<u>S</u>uburban, <u>M</u>ulti-<u>u</u>nit, <u>5</u>-story), which is a multi-unit zone district in the suburban neighborhood context. In the S-MU-5 zone district the Suburban House, Duplex, Row House, and Apartment building forms are allowed primary building forms. Maximum building height allowed is five stories or 65 feet depending on building form. For additional details of the requested zone district, see Article 3 of the DZC.

The primary building forms allowed in the existing zone district and the proposed zone district are summarized here:

Design Standards	Existing S-SU-D	Proposed S-MU-5
Primary Building Forms	Suburban House	Suburban House, Duplex, Row House,
Allowed		and Apartment
Height in Stories / Feet (max)	2.5 stories / 30'-35'*	5/65'*
Primary Street Build-To	N/A	Row House, Apartment: 50%
Percentages (min)		Other forms: no build-to
Primary Street Build-To	N/A	Row House, Apartment: 0' to 80'
Ranges		Other forms: no build-to
Minimum Zone Lot	6,000sf / 50'	Suburban house: 6,000sf/50'
Size/Width		Duplex: 4,500sf/37.5'
		Row House, Apartment: 6,000sf/50'
Primary Street Setbacks (min)	15'-20'*	Suburban House, Duplex: Block sensitive
		or 15'-20'**
		Row House, Apartment: Block sensitive
		or 10'
Building Coverages (max)	50%	Suburban House, Duplex: 50%
		Other forms: no max building coverage

^{*}Standards varies between building forms

Summary of City Agency Referral Comments

As part of the Denver Zoning Code review process, the rezoning application is referred to potentially affected city agencies and departments for comment. A summary of agency referral responses follows:

Assessor: Approved – No Response

Asset Management: Approved – No Comments

Denver Public Schools: Approved – No Response

Department of Public Health and Environment: Approved – No Comments

Denver Parks and Recreation: Approved – No Comments

^{**}Standards vary based on building form and zone lot width

Public Works – R.O.W.- City Surveyor: Approved – No Comments

Development Services – Project Coordination: Approved – See Comments Below

- 1. Approve Rezoning Only Will require additional information at Site Plan Review
- 2. 2021PM0000069 Concept Plan previously reviewed which will require plan re-submittal.
- 3. After this Concept Plan was reviewed, the City passed the Group Living Ordinance which redefined Residential Care and Use Classifications. Depending on type of Residential Care Facility (if not Multi-Family) not all Res Care are permitted in S-MU-5 Zone Districts. With Development Services current re-mapping of review areas, it is likely that, once formally submitted, this Concept Plan will be assigned to Tanner Axt to lead the coordination and review.

Development Services - Fire Protection: Approved – No Response

Development Services – Transportation: Approved – No Response

Development Services- Wastewater: Approved – No Response

Public Review Process

Date

CPD informational notice of receipt of the rezoning application to all affected members of City Council, registered neighborhood organizations, and property owners:	5/26/2021
Property legally posted for a period of 15 days and CPD written notice of the Planning Board Public Hearing sent to all affected members of City Council, registered neighborhood organizations, and property owners:	7/6/2021
Unanimous recommendation of approval by Planning Board:	7/21/2021
CPD written notice of the Land Use, Transportation and Infrastructure Committee meeting sent to all affected members of City Council and registered neighborhood organizations, at least ten working days before the meeting:	7/12/2021
Land Use, Transportation, and Infrastructure Committee of the Denver City Council moved the bill forward:	7/27/2021
Property legally posted for a period of 21 days and CPD notice of the City Council Public Hearing sent to all affected members of City Council and registered neighborhood organizations:	8/9/2021
City Council Public Hearing:	8/30/2021

- Registered Neighborhood Organizations (RNOs): To date, staff has received two comment letters in support from the College View Neighborhood Association and the South Mar Lee/Brentwood/Sharon Park Neighborhood Association.
- Other Public Comment: To date, staff has received one comment letter in support from the Church of All Saints Council and one individual letter of opposition.

Criteria for Review / Staff Evaluation

The criteria for review of this rezoning application are found in DZC, Sections 12.4.10.7 and 12.4.10.8, as follows:

DZC Section 12.4.10.7

- 1. Consistency with Adopted Plans
- 2. Uniformity of District Regulations and Restrictions
- 3. Public Health, Safety and General Welfare

DZC Section 12.4.10.8

- 1. Justifying Circumstances
- 2. Consistency with Neighborhood Context Description, Zone District Purpose, and Intent Statements

1. Consistency with Adopted Plans

The following adopted plans currently apply to this property:

- Denver Comprehensive Plan 2040 (2019)
- Blueprint Denver (2019)

Denver Comprehensive Plan 2040

The proposed rezoning is consistent with many of the adopted *Denver Comprehensive Plan 2040* strategies, which are organized by vision element.

The proposed rezoning will allow for improved access to amenities within an established neighborhood by allowing a broader range of residential uses, while also enabling affordable housing units close to transit, services and other amenities. In addition, the application notes that the design standards in the proposed district will promote greater walkability and accessibility along Federal Boulevard. The rezoning is, therefore, consistent with the following strategies in the Equitable, Affordable, and Inclusive vision element:

- Equitable, Affordable and Inclusive Goal 1, Strategy A *Increase development of housing units close to transit and mixed-use developments* (p. 28).
- Equitable, Affordable and Inclusive Goal 1, Strategy C Improve equitable access to resources that improve quality of life, including cultural and natural amenities, health care, education, parks, recreation, nutritious food, and the arts. (p. 28).
- Equitable, Affordable and Inclusive Goal 2, Strategy A Create a greater mix of housing options in every neighborhood for all individuals and families (p. 28).

• Equitable, Affordable and Inclusive Goal 3, Strategy B – Use land use regulations to enable and encourage the private development of affordable, missing middle and mixed-income housing, especially where close to transit (p. 29).

The proposed S-MU-5 zone district would allow for development that would increase the diversity and supply of housing in the area and increase the development of housing units close to existing high-capacity transit lines along S. Federal Boulevard served by the Regional Transportation District. In addition to adding to the diversity of housing types, the proposed map amendment would allow additional building forms compatible with the existing neighborhood, specifically the multi-unit uses along S. Federal Boulevard to the north and the south. The request is therefore consistent with the following strategies from the Strong and Authentic Neighborhoods vision element:

- Strong and Authentic Neighborhoods Goal 1, Strategy A Build a network of well connected, vibrant mixed-use centers and corridors (p. 34).
- Strong and Authentic Neighborhoods Goal 1, Strategy B Ensure neighborhoods offer a mix of housing types and services for a diverse population (p. 34).
- Strong and Authentic Neighborhoods Goal 1, Strategy D Encourage quality infill development that is consistent with the surrounding neighborhoods and offers opportunities for increased amenities (p. 34).

Finally, the proposed zone district will apply current zoning code standards, ensuring quality development that is appropriate for the neighborhood and adjacent to transit services. The proposed map amendment is in an area where services and infrastructure are already in place. The request is therefore consistent with the following strategies from the Environmentally Resilient vision element:

- Environmentally Resilient Goal 8, Strategy A Promote infill development where infrastructure and services are already in place (p. 54).
- Environmentally Resilient Goal 8, Strategy C Focus growth by transit stations and along highand medium-capacity transit corridors (p. 54).

The proposed S-MU-5 zone district allows for a variety of residential building forms and includes form standards that ensure development is consistent with the surrounding neighborhood. The rezoning is consistent with *Denver Comprehensive Plan 2040*.

Blueprint Denver

Blueprint Denver was adopted in 2019 as a supplement to Comprehensive Plan 2040 and establishes an integrated framework for the city's land use and transportation decisions. Blueprint Denver identifies the subject site as part of a "Community Corridor" area within the Suburban Neighborhood Context and provides guidance from the future growth strategy for the city.

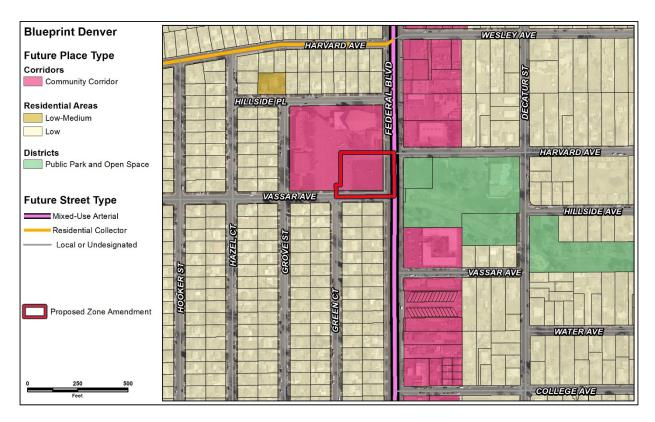


Blueprint Denver Future Neighborhood Context

In *Blueprint Denver*, future neighborhood contexts are used to help understand differences in things like land use and built form and mobility options at a higher scale and between neighborhoods. The requested rezoning is shown on the context map above as Suburban neighborhood context. "The suburban context represents the most varied development in Denver's neighborhoods. Homes in this context are largely single-unit but can also include higher intensity residential. Commercial development is focused along main corridors and centers bordering residential areas. Although this context is more auto-oriented than others, there should still be quality multimodal connectivity" (p. 185).

The proposed S-MU-5 zone district is part of the Suburban context in the DZC. These residential zone districts are intended to "promote and protect residential neighborhoods within the character of the Suburban Neighborhood Context" and "regulations allow for some multi-unit districts, but not to such an extent as to detract from the overall image and character of the residential neighborhood" (DZC 3.2.2.1). Further, "standards of the row house and multi-unit districts promote existing and future patterns of multiple buildings on a single zone lot" (DZC 3.2.2.1). The proposed S-MU-5 district is a multi-unit district that allows a mix of residential building forms, consistent with the surrounding Suburban character. The proposed rezoning is consistent with Blueprint Denver's context guidance.

Blueprint Denver Future Places



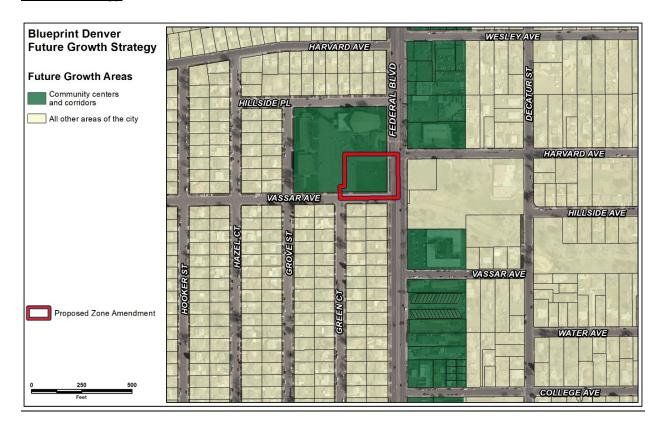
The Future Places map designates the subject property as a Community Corridor future place type. *Blueprint Denver* describes the aspirational characteristics of Community Corridor in the Suburban context as "typically provid{ing} some mix of office, commercial and residential uses" (p. 228). These areas often have a linear orientation along the street and height are typically up to 5 stories. Consistent with this guidance, the proposed S-MU-5 zone district allows a mix of building forms, including suburban house, duplex, row house, and apartment. The 5-story district height is consistent with the existing and surrounding context and appropriate for the Community Corridor designation in this location.

Street Types

The subject property is located between at the southwest corner of W. Vassar Avenue and S. Federal Boulevard. *Blueprint Denver* classifies W. Vassar Avenue as a Local Street. These streets are designed for the highest degree of property access and the lowest amount of through movement" (p. 154). Land uses along local streets vary, but they are most often characterized by residential uses (p. 161). S. Federal Boulevard is classified as a Mixed-Use Arterial, which "are designed for the highest amount of through movement and the lowest degree of property access" (p. 154). These streets include retail, office, residential, and restaurants with buildings that are pedestrian-oriented with shallow setbacks and high building coverage.

The proposed S-MU-5 zone district allows for a variety of residential building forms and is consistent with this plan direction for this location and is appropriate along the existing Local and Mixed-use Arterial streets that serve the property.

Growth Strategy



Blueprint Denver's growth strategy map is a version of the future places map, showing the aspiration for distributing future growth in Denver (p. 51). The subject property is located within the Community Centers and Corridors growth area. These areas are expected to see 20% of new employment growth and 25% of new housing growth by 2040 (p. 51). The proposed map amendment to S-MU-5 will allow for multi-unit housing consistent with the existing context of the site and neighborhood. Therefore, the proposed rezoning is consistent with the Blueprint Denver growth strategy.

2. Uniformity of District Regulations and Restrictions

The proposed rezoning to S-MU-5 will result in the uniform application of zone district building form, use and design regulations.

3. Public Health, Safety and General Welfare

The proposed official map amendment furthers the public health, safety, and general welfare of the city, primarily through implementation of the city's adopted land use plans as detailed above. The proposal will maintain compatible scale and intensity in terms of the allowed mix of residential uses and allowed building scale. Additionally, the application notes that the proposed zone district contains design standards that reinforce the desired character of the area and encourage better built form outcomes fostering a more pedestrian-oriented environment. As such, a broadened mix of uses and mobility improvements can provide better health outcomes through increased physical activity and lessen the need for driving as services and amenities can be accessed within walkable and bikeable distances. Finally, as previously mentioned the applicant is requesting this rezoning to have flexibility to construct 100% deed-restricted low-income senior housing which will provide greatly needed affordable housing options to this at-risk population.

4. Justifying Circumstance

The application identifies several changed or changing conditions as the Justifying Circumstance under DZC Section 12.4.10.8.A.4, "Since the date of the approval of the existing Zone District, there has been a change to such a degree that the proposed rezoning is in the public interest. Such change may include changes or changing conditions in a particular area, or in the city generally." Specifically, the steady population growth in the City has created a need "in the city generally" for additional density and a variety of housing types. The application notes that in addition to the recently adopted guidance for this area in *Blueprint Denver*, the increase in housing prices and aging population have created an unprecedented demand for affordable senior housing.

Consistency with Neighborhood Context Description, Zone District Purpose, and Intent Statements

The requested S-MU-5 zone district is within the Suburban Neighborhood Context. This district is characterized by single-unit and multi-unit residential, commercial strips and centers, and office parks. Multi-unit building forms are typically separated from single-unit residential and consist of Row House and occasional mid- and high-rise Apartment building forms. The proposed rezoning of this property to S-MU-5 is consistent with the neighborhood context description, and the existing improvements to the property generally conform to the expectation of mid-rise apartment forms.

The requested rezoning is consistent with the General Purpose of Residential Districts because the zone district will promote and protect residential neighborhoods within the Suburban Neighborhood Context. The zone district will provide predictable building forms, allow for reinvestment in this existing

development, and accommodate possible future redevelopment that furthers the district's goals (DZC 3.2.2.1). The Specific Intent of the S-MU-5 is defined by DZC Section 3.2.2.2.1 as follows: "S-MU- is a multi-unit district and allows suburban house, duplex, town house, garden court and apartment building forms up to 3, 5, 8, 12, 20 stories in height." The requested rezoning is consistent with the Specific Intent of the S-MU-5 zone district because much of the immediate context along S. Federal Boulevard are characterized by multi-unit uses.

Attachments

- 1. Application
- 2. Comment Letters



Rezoning Application Page 1 of 4

Zone Map Amendment (Rezoning) - Application

PROPERTY OWNER INFORMATION*		PROPERTY OWNER(S) REPRESENTATIVE**	
☐ CHECK IF POINT OF CONTACT FOR APPLICATION		☐ CHECK IF POINT O	F CONTACT FOR APPLICATION
Property Owner Name	F	Representative Name	
Address		Address	
City, State, Zip		City, State, Zip	
Telephone		Telephone	
Email	E	Email	
*All standard zone map amendment applications must be by owners (or authorized representatives) of at least 51% o area of the zone lots subject to the rezoning. See page 4.	: IIIIIIIateu	**Property owner shall p sentative to act on his/h	orovide a written letter authorizing the repre- er behalf.
SUBJECT PROPERTY INFORMATION			
Location (address):			
Assessor's Parcel Numbers:			
Area in Acres or Square Feet:			
Current Zone District(s):			
PROPOSAL			
Proposed Zone District:			
PRE-APPLICATION INFORMATION			
In addition to the required pre-application meeting with Planning Services, did you have a concept or a pre-application meeting with Development Services?		e the contact name & r cribe why not (in outre	meeting date ach attachment, see bottom of p. 3)
Did you contact the City Council District Office regarding this application ?		es, state date and meth , describe why not (in	od outreach attachment, see bottom of p. 3)

Return completed form and attachments to rezoning@denvergov.org

Last updated: October 6, 2020

201 W. Colfax Ave., Dept. 205

Denver, CO 80202
720-865-2974 • rezoning@denvergov.org



Rezoning Application Page 2 of 4

REZONING REVIEW	CRITERIA (ACKNOWLEDGE EACH SECTION)
	Consistency with Adopted Plans: The proposed official map amendment is consistent with the City's adopted plans, or the proposed rezoning is necessary to provide land for a community need that was not anticipated at the time of adoption of the City's Plan.
	Please provide a review criteria narrative attachment describing how the requested zone district is consistent with the policies and recommendations found in each of the adopted plans below. Each plan should have its' own subsection.
General Review Criteria DZC Sec. 12.4.10.7.A	1. Denver Comprehensive Plan 2040
Check box to affirm and include sections in the review criteria narrative	In this section of the attachment, describe how the proposed map amendment is consistent with <i>Denver Comprehensive Plan 2040's</i> a) equity goals, b) climate goals, and c) any other applicable goals/strategies.
attachment	2. Blueprint Denver In this section of the attachment, describe how the proposed map amendment is consistent with: a) the neighborhood context, b) the future place type, c) the growth strategy, d) adjacent street types, e) plan policies and strategies, and f) equity concepts contained in Blueprint Denver.
	3. Neighborhood/ Small Area Plan and Other Plans (List all from pre-application meeting, if applicable):
General Review Criteria: DZC Sec. 12.4.10.7. B & C Check boxes to the right to affirm and include	Uniformity of District Regulations and Restrictions: The proposed official map amendment results in regulations and restrictions that are uniform for each kind of building throughout each district having the same classification and bearing the same symbol or designation on the official map, but the regulations in one district may differ from those in other districts.
a section in the review criteria for Public Health,	Public Health, Safety and General Welfare: The proposed official map amendment furthers the public health, safety, and general welfare of the City.
Safety and General Welfare narrative attach- ment.	In the review criteria narrative attachment, please provide an additional section describing how the requested rezoning furthers the public health, safety and general welfare of the City.
	Justifying Circumstances - One of the following circumstances exists:
Review Criteria for Non- Legislative Rezonings: DZC Sec. 12.4.10.8	 □ The existing zoning of the land was the result of an error; □ The existing zoning of the land was based on a mistake of fact; □ The existing zoning of the land failed to take into account the constraints of development created by the natural characteristics of the land, including, but not limited to , steep slopes, floodplain, unstable soils, and inadequate drainage; □ Since the date of the approval of the existing Zone District, there has been a change to such a degree that the proposed rezoning is in the public interest. Such change may include: a. Changed or changing conditions in a particular area, or in the city generally; or,
For Justifying Circum- stances, check box and	b. A City adopted plan; or
include a section in the review criteria narrative	c. That the City adopted the Denver Zoning Code and the property retained Former Chapter 59 zoning.
attachment. For Neighborhood	It is in the public interest to encourage a departure from the existing zoning through application of supplemental zoning regulations that are consistent with the intent and purpose of, and meet the specific criteria stated in, Article 9, Division 9.4 (overlay Zone Districts) of this Code.
Context, Purpose and Intent, check box and include a section in the review criteria narrative	In the review criteria narrative attachment, please provide an additional section describing the selected justifying circumstance. If the changing conditions circumstance is selected, describe changes since the site was last zoned. Contact your pre-application case manager if you have questions.
attachment.	The proposed official map amendment is consistent with the description of the applicable neighborhood context, and with the stated purpose and intent of the proposed Zone District.
	In the review criteria narrative attachment, please provide a separate section describing how the rezoning aligns with a) the proposed district neighborhood context description, b) the general purpose statement, and c) the specific intent statement found in the Denver Zoning Code.

Last updated: October 6, 2020

Return completed form and attachments to rezoning@denvergov.org

201 W. Colfax Ave., Dept. 205



Rezoning Application Page 3 of 4

RE(QUIRED ATTACHMENTS
Plea	se check boxes below to affirm the following required attachments are submitted with this rezoning application:
	Legal Description of subject property(s). Submit as a separate Microsoft Word document. View guidelines at: https://www.denvergov.org/content/denvergov/en/transportation-infrastructure/programs-services/right-of-way-survey/guidelines-for-land-descriptions.html
	Proof of ownership document for each property owner signing the application, such as (a) Assessor's Record, (b) Warranty deed, or (c) Title policy or commitment dated no earlier than 60 days prior to application date. If the owner is a corporate entity, proof of authorization for an individual to sign on behalf of the organization is required. This can include board resolutions authorizing the signer, bylaws, a Statement of Authority, or other legal documents as approved by the City Attorney's Office.
	Review Criteria Narratives. See page 2 for details.
AD	DITIONAL ATTACHMENTS (IF APPLICABLE)
	itional information may be needed and/or required. Please check boxes below identifying additional attachments provided with this apation.
	Written narrative explaining reason for the request (optional)
	Outreach documentation attachment(s) . Please describe any community outreach to City Council district office(s), Registered Neighborhood Organizations (RNOs) and surrounding neighbors. If outreach was via email- please include email chain. If the outreach was conducted by telephone or meeting, please include contact date(s), names and a description of feedback received. If you have not reached out to the City Council district office, please explain why not. (optional - encouraged)
	Letters of Support. If surrounding neighbors or community members have provided letters in support of the rezoning request, please include them with the application as an attachment (optional).
	Written Authorization to Represent Property Owner(s) (if applicable)
	Individual Authorization to Sign on Behalf of a Corporate Entity (e.g. if the deed of the subject property lists a corporate entity such as an LLC as the owner, this is document is required.)
	Other Attachments. Please describe below.

Return completed form and attachments to rezoning@denvergov.org

Last updated: October 6, 2020



Rezoning Application Page 4 of 4

PROPERTY OWNER OR PROPERTY OWNER'S REPRESENTATIVE GERATIFICATION

We, the undersigned represent that we are the owner(s) of the property described opposite our names, or have the authorization to sign on behalf of the owner as evidenced by a Power of Attorney or other authorization attached, and that we do hereby request initiation of this application. I hereby certify that, to the best of my knowledge and belief, all information supplied with this application is true and accurate. I understand that without such owner consent, the requested official map amendment action cannot lawfully be accomplished.

Property Owner Name(s) (please type or print legibly)	Property Address City, State, Zip Phone Email	Property Owner In- terest % of the Area of the Zone Lots to Be Rezoned	Please sign below as an indication of your consent to the above certification state- ment	Date	Indicate the type of owner-ship documentation provided: (A) Assessor's record, (B) warranty deed, (C) title policy or commitment, or (D) other as approved	Has the owner autho- rized a represen- tative in writing? (YES/NO)
EXAMPLE John Alan Smith and Josie Q. Smith	123 Sesame Street Denver, CO 80202 (303) 555-5555 sample@sample.gov	100%	John Alan Smith Jasie O. Smith	01/12/20	(A)	YES
Keith Parsons, COO of the Archdiocese of Denver	2569 S. Federal Blvd Denver, CO 80219 303 715 3254 Jarrett.Laraway@archden.org	100%	advalor	1-26-2021	(A)	YES
						YES
						YES
						YES

Last updated: October 5, 2010

Return completed form and attachments to rezoning@denvergov.org

201 W. Colfax Ave., Dept. 205

Denver, CO 80202

720-865-2974 • rezoning @denvergov.org

2569 S. Federal Blvd Rezoning Application Attachments

Table of Contents

Project Narrativep. 2
Proof of Ownershipp. 9
Letter of Authorizationp. 10
Property Deedp. 11
Deed of Property Transferp. 12
Power of Attorney (Keith Parsons)p. 13
College View RNO Letter of Supportp. 16
South Mar Lee/Brentwood RNO Letter of Supportp. 17
Letter of Support from Parishonersp. 18
Proof of Zone Lot Amendment Approvalp. 31
Proof of Lot Reconfigurationp. 32

Date: May 10, 2021

Community Planning & Development

City and County of Denver

Attn: Attn: Jason Morrison, AICP, Senior City Planner

201 W. Colfax Avenue, Dept. 205

Denver, CO 80202

Nora Bland

From: 303 E 17th Avenue, #105

Denver, CO 80203

Zone Map Amendment (Rezoning) Application

2569 S. Federal Boulevard

Dear Mr. Morrison,

RE:

This project narrative is provided to serve as supporting documentation for the attached Zone Map Amendment (Rezoning) Application filed by Cushing Terrell as an authorized representative of the Archdiocese of Denver, for property located at 2569 S. Federal Boulevard (the "Property"). Cushing Terrell intends to seek approval of a rezone from the current Suburban Single Unit D (S-SU-D) to Suburban Multi Unit, 5 stories (S-MU-5) and concurrent Site Development Plan approval to construct 75 units of multifamily affordable housing for seniors.

Request for Rezoning Summary

Address: 2569 S Federal Boulevard

RNOs: College View Neighborhood Association, South Mar Lee/Brentwood/Sharon Park Neighbors, Inter-

Neighborhood Cooperation

Site Area: 0.927 acres

Current Zoning: S-SU-D

Proposed Zoning: S-MU-5

Property Owner: Archdiocese of Denver

Owner Representative/Applicant: Cushing Terrell

Council District: No. 2 (Kevin Flynn)

Neighborhood: College View, Harvey Park

Site Description

The Church of All Saints parish has had a presence at the site, bordered by South Federal Blvd to the east, S. Grove Street to the west, W Hillside Place and W Vassar Ave to the north and south, since 1951. The site was once part of a larger parcel that consists of the church sanctuary, rectory, two classroom/community room buildings, a barn, a prayer garden, a garage and parking lot. After the Zone Lot Amendment, the block is now made up of three parcels, one at 3.538 acres containing the school buildings, storage barn, the Church of All Saints Sanctuary, and on-site parking. The second parcel at 0.397 acres contains the rectory, a garage and the prayer garden. The third parcel, in application for rezoning, is 0.927 acres, currently vacant.

Consistency with Adopted Plans

Comprehensive Plan 2040

- Supporting the Equitable, Affordable and Inclusive Goal 1, Strategy A of increasing development of housing units close to transit and mixed-use developments.
 - The proposed rezone would allow for the development of new housing units on a transit corridor near mixed-use developments.
- Supporting the Equitable, Affordable and Inclusive Goal 2, Strategy A of creating a greater mix of housing options in the neighborhood for all individuals and families.
- Supporting the Equitable, Affordable and Inclusive Goal 2, Strategy C of fostering communities of
 opportunity by aligning housing strategies and investments to improve economic mobility and
 access to transit and services.
- Supporting the Equitable, Affordable and Inclusive Goal 2, Strategy D of increasing the development of senior-friendly and family-friendly housing.
 - The proposed rezone would allow for the increase of senior housing units, which do not currently exist in the area.
- Supporting the Equitable, Affordable and Inclusive Goal 3, Strategy B of using land use regulations to
 enable and encourage the private development of affordable, missing middle and mixed-income
 housing, especially where close to transit.
 - The proposed rezone would enable the private development of affordable housing for seniors on a transit corridor.
- Supporting Connected, Safe and Accessible Places Goal 8, Strategy B of promoting transit-oriented development, including affordable housing, near transit to support ridership.

- The proposed rezone would provide affordable housing on a transit corridor.
- Supporting Environmentally Resilient Goal 9, Strategy B of improving Denver's air by reducing the use of single-occupancy vehicles...supporting mixed-use, walkable neighborhoods.
 - The proposed rezoning would contribute to the mixed-use development of Federal Boulevard and provide residents with amenities within walking distance.
- Supporting Strong and Authentic Neighborhoods, Goal 1, Strategy B of ensuring neighborhoods offer a mix of housing types and services for a diverse population
 - The proposed rezoning would provide housing for low-income seniors, which is currently not supplied in the neighborhood.
- Supporting Strong and Authentic Neighborhoods, Goal 1, Strategy D of encouraging quality infill
 development that is consistent with the surrounding neighborhood and offers opportunities for
 increased amenities.
 - The proposed rezoning offers quality infill development that will give residents opportunities for increased amenities.

Blueprint Denver 2019

- Future Neighborhood Context: Suburban (5.1.1)
 - "Homes in this context are largely single-unit, but can also include higher intensity residential...residents of this context should be able to walk and bike to neighborhood destinations safely"
 - The proposed zone district is consistent with the suburban context because the surrounding area is primarily single-unit with commercial uses and higher intensity residential along the main corridor (Federal Boulevard).
 - "Many suburban context areas are single-unit residential, but multi-unit also occurs. Commercial development is focused along main corridors and centers bordering residential areas. Although this context is more auto-oriented than others, there should still be quality multimodal connectivity."
 - In this case, the parcel in question is located on a corridor, where higher densities already exist.
- Future Places Concept Community Corridor (5.1.4)
 - The parcel in question is labeled as "Community Corridor" in the Future Places section of the plan which describes the various scales and type of development envisioned for the future. According to the Plan, Community Corridors "typically provide some mix of office, commercial and residential....buildings have a distinctly linear orientation...heights are generally up to 5 stories."
 - The proposed rezoning would aid in providing the residential part of the "mix" described. If not rezoned, the property would only be able to contribute one housing unit under its current zoning. The rezoning would allow a higher intensity use to help satisfy this vision and enable the development to contribute to the desired built form.
 - Community Corridors are "accessible to a larger area of surrounding neighborhood users by a variety of transportation options. The corridor is part of the transit priority street network."

- The proposed rezoning would allow for housing to be located near high-capacity transit along Federal Boulevard.
- Growth Areas Strategy Community Corridor
 - The parcel in question is labeled as "Community Corridor" in the Growth Areas section of the Plan which describes where new growth should be focused. According to the Plan, "most growth is guided to regional centers, community centers and corridors, select districts and higher intensity residential areas."
 - The proposed rezoning would allow for growth in an area where growth is envisioned, along a high-capacity transit corridor (Federal Boulevard) that already has a mix of uses. Multiple mobility options will serve the increased intensity that will result from the proposed use.
- Street Types Mixed Use Arterial
 - The parcel in question sits on Federal Boulevard, which is labeled as a mixed-use arterial street in the Plan. According to the Plan, arterial streets are envisioned to have "a varied mix of uses including retail, office, residential and restaurants. Buildings are pedestrian-oriented, typically multi-story, usually with high building coverage with a shallow setback."
 - The proposed rezoning would provide housing units on a high capacity transit street, and a building that is pedestrian-oriented.
 - W Vassar Avenue and S Grove Street to the south and west respectively are designated in the Plan as local streets which, "can vary in their land uses, however most are often characterized by residential uses."
 - The proposed rezoning satisfies this criteria as the south side of W Vassar is residential in use while the remainder of the Church of All Saints parcel is used for the church and community buildings. Grove avenue is residential in use on the west, with the school buildings used for church functions and community meetings on the east.

Recommendations

- Land Use & Build Form: Housing
 - Policy 6, strategy A, "Incentivize affordable housing through zoning, especially in regional centers, community centers and community corridors adjacent to transit."
 - The proposed rezoning would incentivize the development of affordable housing on a community corridor.

Public Safety, Health and Welfare

The proposed official map amendment furthers the public health, safety and general welfare of the city.

In line with Denver's Comprehensive Plan 2040 and Blueprint Denver, this rezone would provide much-needed affordable housing for Denver's growing senior population. It would provide seniors with not only affordable homes, but also easy access to public transportation as well as services on-campus that the Church of All Saints intends to provide. This rezoning will also help implement many of the recommendations and vision outlined in Denver's adopted plans (Comp Plan and Blueprint Denver). This application may additionally meet adopted plans by providing housing along a corridor where people can

walk to a variety of goods and services which in turn increases overall health and reduces reliance on single-occupant vehicles.

Justifying Circumstances

- 1. Changed or changing conditions in a particular area, or in the city generally:
 - a. Since the approval of the existing S-SU-D Zone District, Denver has seen an influx of new residents from in and out of state. While the pace of new construction has been staggering, it has not kept pace with the number of new residents. Housing prices have continually risen in Denver in the past 10 years, to the point where we are in a unique housing crisis. Meanwhile, our population is aging, and the demand for senior housing is particularly high. Multifamily housing with easy access to public transportation options provides density to existing transit corridors without significantly changing the character.
 - b. Federal Boulevard has experienced growth in higher density development in the past several years. A notable effort recently approved, Loretto Heights, will bring high density apartments to Federal just 0.5 miles south of the parcel in question. Many other multifamily developments exist within a half-mile radius of the site, so the proposed rezoning would be in character.
- 2. A City adopted plan
 - a. See above discussion "Consistency with Adopted Plans."

Consistency with Neighborhood Context, Zone District Purpose and Intent

The property meets the required criteria and is consistent with the neighborhood context and zone district purpose and intent as outlined below.

3.3.1 – Suburban Neighborhood Context General Character

- "The Suburban Neighborhood Context is characterized by single-unit and multi-unit residential, commercial strips and centers, and office parks. Single-unit residential consists typically of the suburban house building form with street-facing garages. Multi-unit building forms are typically separated from single-unit residential and consist of row house and occasional mid—and high-rise apartment building forms. Single-unit residential uses are primarily located away from residential and commercial arterial streets. Multi-unit residential and commercial uses are primarily located along arterial and collector streets."
 - The proposed rezoning from a single-unit use to a multi-unit use is an example of what might generally be found in this context and along a mixed-use arterial corridor.

3.2.2.1 – Residential Districts (S-SU-D, S-MU-5) General Purpose

 "The intent of the residential districts is to promote and protect residential neighborhoods within the character of the suburban neighborhood context. These regulations allow for some multi-unit districts, but not to such an extent as to detract from the overall image and character of the residential neighborhood." The proposed rezoning would provide multi-unit diversity to the mostly single-unit neighborhood, while not detracting from the overall image and character by focusing density towards Federal Boulevard (transit corridor) and providing parking between the building and adjacent residential area.

3.2.2.2 – Specific Intent

- Multi Unit 3, 5, 8, 12, 20 (S-MU-3, 5, 8, 12, 20)
 - o "S-MU is a multi unit district and allows suburban house, duplex, row house, and apartment building forms of up to 3, 5, 8, 12, 20 stories in height."
 - The proposed rezoning would meet this criteria as the development is intended to be a 4-story apartment building.

Narrative Describing Outreach

Outreach was conducted with the following parties, notating the dates and method of communication.

Group	Contact	Date of Outreach	Method of Communication
District 2 Councilmember Kevin Flynn	Dana Montano (City Council Aide) & Kevin Flynn	January 11, 2021	Virtual meeting
South Mar Lee/Brentwood/Sharon Park RNO	Tara Durham (President)	January 14, 2021 January 21, 2021	Virtual meeting RNO Monthly Meeting
College View RNO	Elin Franzen (President)	January 12, 2021	RNO Monthly Meeting
Neighboring property owners (last name + address)	Gao (3000 W Vassar Ave); Trujillo (2600 S Green Ct); Mcneely (2601 S Green Ct); Espita (2600 Grove St); Cruz (2601 S Grove St); Rael (2595 S Grove St); Van Huynh (2591 S Grove St); Goodspeed (2585 S Grove St); Crespin (2581 S Grove St)	January 13, 2020	Flyer posted on doors (see letter attached)

Narrative summarizing meetings

College View RNO Meeting, January 12, 2021

The project team presented the proposal showing a site plan and building elevations and explaining the purpose of the rezone. There were only a few comments, and most were positive and in support of the project.

Comments included:

- This parcel is ripe for development, as it is currently vacant and unkempt (an eyesore).
- This seems like a really good fit for senior housing (being on Federal Blvd, next to the Church)
- Interested in potentially seeing greater setbacks, but otherwise like the design

Questions included:

- Q: What is the unit mix? Will all units be handicap accessible?
 - A: At this time, we have not worked out the unit mix and what individual units will look like –
 those details will be worked out later in the process (probably closer to April or May)
- Q: Who will manage the property?
 - A: AD Housing will manage it and has a great track record with managing properties so you can be assured it will be managed well.
- Q: Will the units be restricted to seniors only?
 - A: Yes, it will be deed-restricted for seniors 62 and over that are low-income (below 80% AMI)

One resident in particular who has been involved in the Loretto Heights project was interested in staying involved and giving input once we begin to determine unit design and mix. We have her email and she is planning to speak with the Neighborhood Association's Board to write a letter of support for the project.

South Mar Lee/Brentwood/Sharon Park RNO Meeting, January 21, 2021

The project team presented the proposal showing a site plan and building elevations and explaining the purpose of the rezone. There were a few questions, but mostly the attendees stated their support for the project. Questions included:

- Q: Will this open a can of worms and apartment buildings will start eating up all the single family units on Federal?
 - A: Single family zoning is in place to prevent that from happening. This building will not be removing an existing home as it will be built on vacant land. Growth is likely to continue on Federal Blvd but we can protect the single family homes off of Federal Blvd with the existing single family zoning.
- Q: How will the residents be chosen to live in the apartments?
 - A: It will be on a first come, first serve basis for when applications are received per Fair Housing legislation. We can, however, promote the apartments with the RNO so that residents in the neighborhood know about it and can apply for units.

2569 S FEDERAL BLVD – Assessor's Record (proof of ownership)

https://www.denvergov.org/property/realproperty/summary/0529300038000/

Owner	Schedule	Legal Description	Property Type	Tax District
	Number			
ARCHDIOCESE	05293-00-	PT SW1/4 29 4 68 BEG AT PT OF INT	INDUSTRIAL -	DENVER
OF DENVER	038-000	W LN S FEDERAL BLVD &N LN W	CHURCH	
1300 S STEELE		VASSAR AVE TH W 234. 12FT N		
ST		28FT E 23.77FT N 161.92FT E		
DENVER, CO		210.52FT S 187.42FT TPOB		
80210-2526				

Property Description

Style: Other	Building Sqr. Foot: 0
Bedrooms:	Baths Full/Half: 0/0
Effective Year Built: 0000	Basement/Finish: 0/0
Lot Size: 0	Zoned As: S-SU-D
Mill Levy: 74.195	Document Type: PS

Assessed Values

Current Year				
	Actual	Assessed	Exempt	
Land	\$0	\$0	\$0	
Improvements	\$0	\$0		
Total	\$0	\$0		
Prior Year	·	·	•	
Land	\$0	\$0	\$0	
Improvements	\$0	\$0		
Total	\$0	\$0		

<u>Taxes</u>

Additional Assessment: N	Prior Year Delinquency: N	
Additional Owners: N	Scheduled to be Paid by Mortgage Company: N	
Adjustments: N	Sewer/Storm Drainage Liens: N	
Local Improvement Assessment: N	Tax Lien Sale: N	
Maintenance District: N	Treasurer's Deed: N	
Pending Local Improvement: N		



To whom it may concern,

I, Keith Parsons, COO of the Archdiocese of Denver, hereby authorize the representative Nora Bland of Cushing Terrell, to act on my behalf regarding the rezoning of parcel number 05293-00-038-000 at 2569 South Federal Boulevard, Denver Colorado 80219.

Thank you,

Keith A. Parsons, COO

May 10, 2021

THIS DEED,

Made this Fifth

day of December

in the year of our Lord

one thousand nine hundred and fifty between FRANKLIN L. BURNS, DANIEL FOSTER BURNS, T. MITCHELL BURNS and JOAN BURNS LE FANT of the City and County of Denver and State of Colorado, of the first part, and

URBAN J. VEHR, Archbishop of Denver

of the C

City and

County of

Denver

and State of Colorado, of the second part:

WITNESSETH, That the said parties of the first part, for and in consideration of the sum of Ten Dollars & other valuable considerations - - - - - - - - - - DOLLAMES, to the said parties of the first part in hand paid by the said part y of the second part, the receipt whereof is hereby confessed and acknowledged, have granted, bargained, sold and conveyed, and by these presents do grant, bargain, sell, convey and confirm, unto the said part y of the second part, his heirs and assigns forever, all the following described lot s or parcel s of land, situate, lying and being in the City and County of Denver and State of Colorado, to-wit:

A parcel of land in the Southwest one-quarter (SW_4^{\perp}) of Section 29, T. 4 S., R. 68 W., more particularly described as follows: Beginning at the point of intersection of the West line of South Federal Boulevard and the North line of West Vassar Ave. extended Easterly from Burns Brentwood Subdivision Filing No. 6, which point of intersection is 507West and 1289.96 feet North of the Southeast corner of the Southwest one-quarter of Section 29, T. 4 S., R. 68 W.; thence West and parallel with the South line of said SW_4^{\perp} a distance of 463.66 feet more or less to a point 260 feet East of the East line of Burns Brentwood Subdivision Filing No. 6; thence North and parallel with the East line of Burns Brentwood Subdivision Filing No. 6, a distance of 420 feet; thence East and parallel with the South line of said SW_4^{\perp} , a distance of 462.71 feet more or less to the West line of South Federal Boulevard; thence South along the West line of S. Federal Blvd. a distance of 419.99 feet more or less to the point of beginning.

TOGETHER with all and singular the hereditaments and appurtenances thereto belonging, or in anywise appertaining, and the reversion and reversions, remainder and remainders, rents, issues and profits thereof; and all the estate, right, title, interest, claim and demand whatsoever of the said part jes of the first part, either in law or equity, of, in and to the above bargained premises, with the hereditaments and appurtenances.

TO HAVE AND TO HOLD the said premises above bargained and described, with the appurtenances, unto the of the second part, his heirs and assigns forever. And the said parties of the first part, said part y covenant, grant, bargain. heirs, executors, and administrators, do for them selves their of the second part, his heirs and assigns, that at the time of the and agree to and with the said part y ensealing and delivery of these presents, are well seized of the premises above conveyed, as of good, sure, perfect, absolute and indefeasible estate of inheritance, in law, in fee simple, and have and lawful authority to grant, bargain, sell and convey the same in manner and form as aforesaid, and that the same are free and clear from all former and other grants, bargains, sales, liens, taxes, assessments and encumbrances of whatever kind or nature soever, except lien created by reason of construction of the Moffat Tunnel, the 1950 General and Moffat Tunnel taxes and future instalments of the Moffat Tunnel tax,

and the above bargained premises in the quiet and peaceable possession of the said party of the second part,

his heirs and assigns against all and every person or persons lawfully claiming or to claim the whole
or any part thereof, the said part ies of the first part shall and will WARRANT AND FOREVER DEFEND.

IN WITNESS WHEREOF, the said part ies of the first part have and seal the day and year first above written.

hereunto settheir hand s

The Bum

Tmitchell Burns

Her attornev

.....(SEAL)

STATE OF COLORADO

City & County of Denver

1

The foregoing instrument was acknowledged before me this Fifth day of December

A.D. 1950, by Franklin L. Burns, Daniel Foster Burns, T. Mitchell Burns and Franklin

My commission expires L. Burns as attorney in fact for Joanwitness my hand and official seal.

My commission expires November 19, 1951.

Betty My Ely Notary Public.

THIS DEED, Made this 13th day of September in the year of our Lord One Thousand Nine Hundred and Sixty-Seven between Urban J. Vehr, formerly Archbishop of Denver, formerly Bishop of Denver, City and County of Denver, State of Colorado, of the first part, and

STATE OF COMMAN CHTY & COUNTY OF BENYER FILES IN MY OFFICE ON

SEP 15 10 01 AM '67

RECORDED IN

F. J. SERAFINE 152 CLERK AND RECORDER

a corporation sole, organized and existing under and by virtue of the laws of the State of Colorado, of the second part:

THE ARCHDIOCESE OF DENVER

WITNESSETH, That the said party of the first part, for and in consideration of the sum of Ten Dollars and other good and valuable consideration to the said party of the first part in hand paid by the said party of the second part, the receipt whereof is hereby confessed and acknowledged, has granted, bargained, sold and conveyed, and by these presents does grant, bargain, sell, convey and confirm, unto the said party of the second part, its successors and assigns forever, all of the following described realty:

All real estate in <u>County of Denver</u> Grank, State of Colorado standing in the name of Urban J. Vehr, or Urban J. Vehr, Bishop of Denver, or Urban J. Vehr, Archbishop of Denver, or Urban J. Vehr, trustee for the Roman Catholics of the State of Colorado, or Urban J. Vehr under any fiduciary designation or any other designation whatsoever,

TOGETHER with all and singular the hereditaments and appurtenances thereunto belonging or in anywise appertaining, and the reversion and reversions, remainder and remainders, rents, issues and profits thereof; and all the estate, right, title, interest, claim and demand whatsoever of the said party of the first part, either in law or equity, of, in and to the above bargained premises, with the hereditaments and appurtenances.

TO HAVE AND TO HOLD the said premises above bargained and described, with the appurtenances, unto the said party of the second part, its successors and assigns forever. And the said party of the first part, for himself, his heirs, executors, and administrators, does covenant, grant, bargain and agree to and with the said party of the second part, its successors and assigns, that at the time of the ensealing and delivery of these presents, he is well seized of the premises above conveyed, as of good, sure, perfect, absolute and indefeasible estate of inheritance, in law, in fee simple, and has good right, full power and lawful authority to grant, bargain, sell and convey the same in manner and form as aforesaid, and that the same are free and clear from all former and other grants, bargains, sales, liens, taxes, assessments and incumbrances of whatever kind or nature soever, except easements, restrictions, reservations, and encumbrances of record and except for the lien of general property taxes for 1967, and the lien of any special assessments, and the above bargained premises in the quiet and peaceful possession of the said party of the second part, its successors and assigns, against all and every person or persons lawfully claiming or to claim the whole or any part thereof, the said party of the first part shall and will WARRANT AND FOREVER DEFEND.

(Consideration less than One Hundred Dollar	s. No revenue required.)
IN WITNESS WHEREOF, The said party of the first	part has hereunto set his hand and seal
the day and year first above writte	en.
	Mohan Why (SEAL)
	(SEAL)
	——————————————————————————————————————
*	(SEAL)
STATE OF COLORADO)	
) ss.	
County of Denver)	0141
The foregoing instrument was acknowledged befor	e me this 3 day of solumbly
1967, by Urban J. Vehr, formerly Archbishop of	Denver, formerly Bishop of Denver.
WITNESS by hand and official seal.	
My commission expires 122,1970	
0 0,000	angele
	Notary Public

Notary Public



09/10/2019 04:15 PM City & County of Denver Electronically Recorded R \$23.00

2019122610 Page: 1 of 3

D \$0.00 POA

Recording Data:

POWER OF ATTORNEY

THE ARCHDIOCESE OF DENVER, a Corporation Sole, organized and existing under the laws of the State of Colorado, and having its principal office at 1300 South Steele Street, in the City and County of Denver and the State of Colorado, hereinafter referred to as the "Corporation":

DOES HEREBY CONSTITUTE AND APPOINT KEITH A. PARSONS, individually, of the City and County of Denver and State of Colorado, its true and lawful Attorney-In-Fact with the power and authority to act for it, in its name, and as its act, to execute and deliver any and all contracts and execute and guarantee bonds and undertakings required or permitted in all actions or proceedings.

It further authorizes such person as its Attorney-In-Fact, to ask, demand, sue for, recover, collect and receive all such sums of money, debts, dues, accounts, legacies, bequests, interest, dividends, annuities, and demands whatsoever, as are now or shall hereafter become due, owing, payable or belonging to the Corporation; and have, use and take all lawful ways or means in the Corporate name, or otherwise, for the recovery thereof, by legal process, and to compromise and agree for the same, and grant acquittance or other sufficient discharges for the same for the Corporation and in the Corporate name, to make, seal, deliver, to bargain contract, agree for, purchase, receive and take lands, tenements, hereditaments, and accept the seizing and possession of all lands, and all deed and other assurances in the law thereof; and to lease, let, demise, bargain, sell, remise, release, convey, mortgage and hypothecate lands, tenements, hereditaments, upon such terms and conditions and under such covenants as he shall think fit. Also, to bargain and agree for, buy, sell, mortgage, hypothecate, and in any and every way and manner deal in and with goods, wares and merchandise, chose in action and other property in possession or in action; and to make, do and transactions all and every kind of business of what nature and kind whatsoever; and also, for the Corporation and in the corporate name, and as the Corporate name, and as the Corporate act and deed, to sign, seal, execute, deliver and acknowledge such deeds, covenants, indentures, agreements, securities, mortgages, hypothecations, bills of lading, bill, bonds, notes, receipts, evidence of debt, releases and satisfactions of mortgages, judgments and other debts, and such other instruments in writing or whatever kind and nature, as may be necessary and proper in the premises.

GIVING AND GRANTING unto said Attorney-In-Fact full power and authority to do and perform all and every act and thing whatsoever requisite and necessary to be done in and about the premises, as full to all intents and purposes as I might or could do, hereby ratifying and confirming all that said Attorney, **Keith A. Parsons**, individually, of the City and County of Denver, shall lawfully do and cause to be done by virtue of these presents.

IN WITNESS WHEREOF, THE ARCHDIOCESE OF DENVER, a Colorado corporation sole, has caused this Power of Attorney to be executed this 29th day of August, 2019, to become effective as of the 30th day of August, A.D., 2019.

The Archdiocese of Denver, a Colorado corporation sole

By:

Most Rev. Samuel J. Aquila, S.T.L.,

Archbishop of Denver

STATE OF COLORADO

} SS.

CITY & COUNTY OF DENVER }

The foregoing Power of Attorney was acknowledged before me, a Notary Public, this <u>29</u>th day of <u>August</u>, 2019, by Most Reverend Samuel J. Aquila, S.T.L., Archbishop of Denver.

Witness my hand and official seal.

NICKI A. SCHEURWATER
Notary Public
State of Colorado
Notary ID # 19874179043
My Commission Expires 06-14-2021

Notory Dublic

ACCEPTANCE OF POWER OF ATTORNEY

I, KEITH A. PARSONS, having read and approved of the foregoing Power of Attorney effective as of August 30, 2019, hereby accept the appointment made therein.

By:

STATE OF COLORADO

CITY AND COUNTY OF DENVER

The foregoing instrument was acknowledged before me, a Notary Public, on the 29^{-1} day of

_, 2019, by Keith A. Parsons.

Witness my hand and official seal.

NICKI A. SCHEURWATER Notary Public State of Colorado Notary ID # 19874179043 My Commission Expires 06-14-2021

From: <u>Hertzberg, Meira N. - CPD City Planner Associate</u>

To: Nora Bland
Subject: you are approved!

Date: Tuesday, April 13, 2021 10:44:02 AM

Attachments: image001.png

this email is from an external source

 $\hbox{-} \textit{CushingTerrell Helpdesk}$

Nora,

I will get the ZLAM recorded tomorrow and finalize the permit on our end.

Let me know if you have any questions.

Best,



Meira N Hertzberg | Associate City Planner Department or Agency | City and County of Denver Pronouns | She/Her/Hers phone: (720) 865-2647

311 | pocketgov.com | denvergov.org | Denver 8 TV | Facebook | Twitter | Instagram

PARID: 0529300038000

NBHD: 0540 ARCHDIOCESE OF DENVER

JUR: 016 ROLL: 2569 S FEDERAL BLVD

Parcel

STATUS ACTIVE
Alt ID 4378982

TCA Agent Code Total Millage

Total Millage 74.195

Address 2569 S FEDERAL BLVD

Unit

Neighborhood 0540

Class C - COMMERCIAL

Land Use Code 333 - INDUSTRIAL-CHURCH

Living Units

 SQFT
 194,300

 Zoning
 SSU

 Zone 10
 S-SU-D

 Location
 7

Tax District DENV - DENV

Section

Model #

Legal

Legal Description PT SW1/4 29 4 68 DAF BEG AT PT OF INT W LN S FEDERAL BLVD & N LN

W VASSAR AVE TH W 234.12FT N 28FT E 23.77FT N 161.92FT E

210.52FT S 187.42FT TPOB

Owners

Tax YearPct OwnOwner2021100ARCHDIOCESE OF DENVER

Owner Details

DBA Care Of

Mailing Address 1300 S STEELE ST

Address Address

Cityname DENVER
State CO
Zip 80210-2526

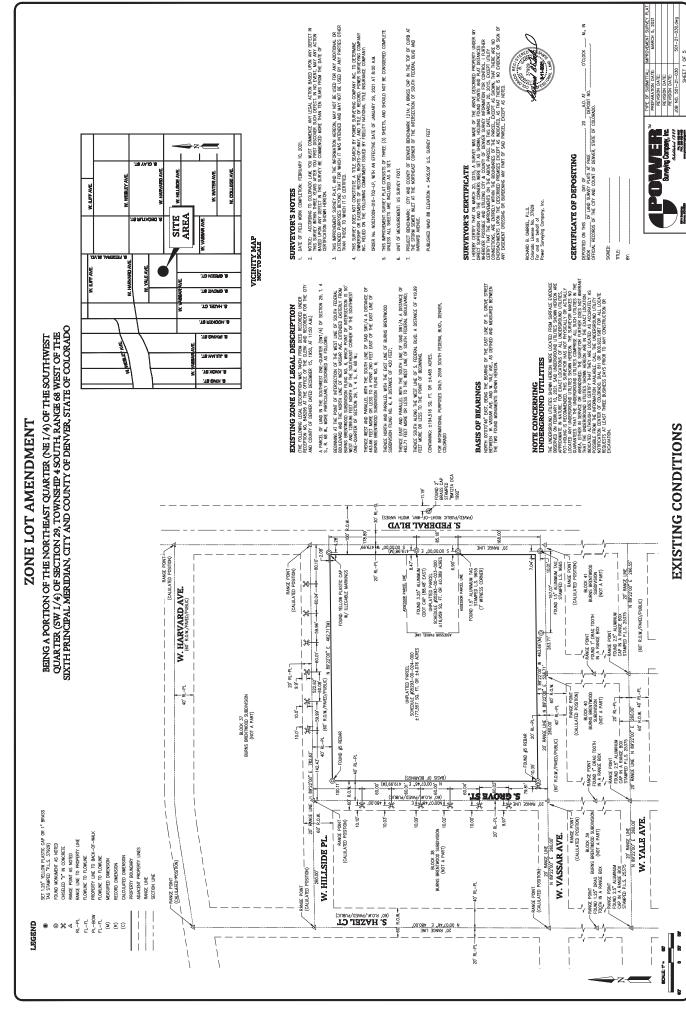
Senior / Vet Exemption -


Reason


SR/VET Amount

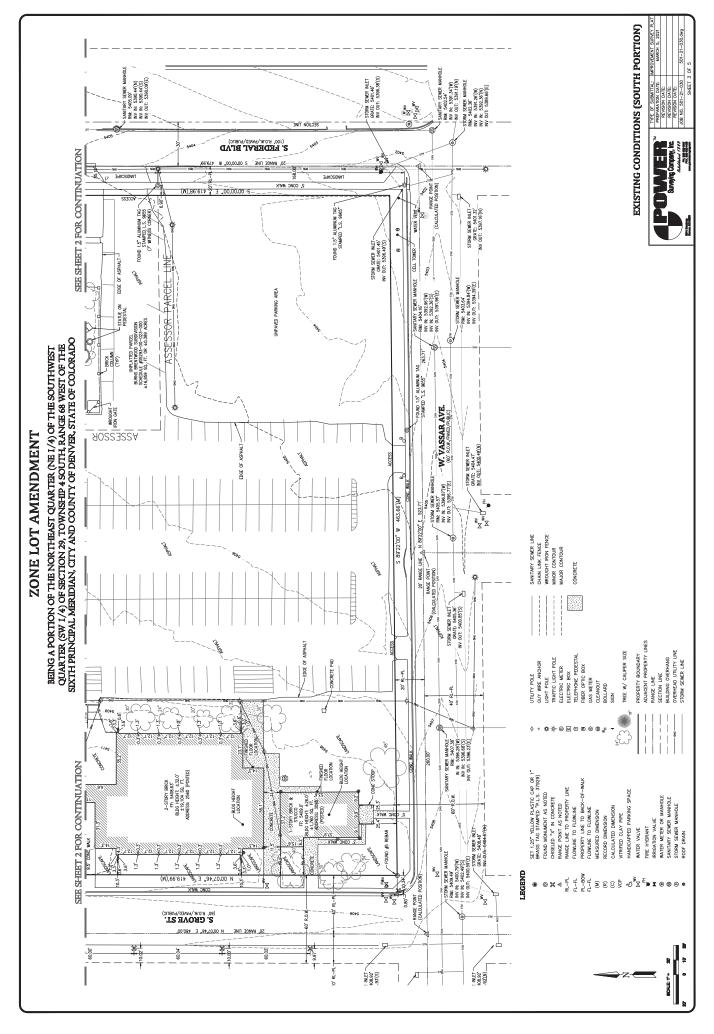
EXEMPT VALCLASS - LAND - EXEMPT VALCLASS - IMPR -

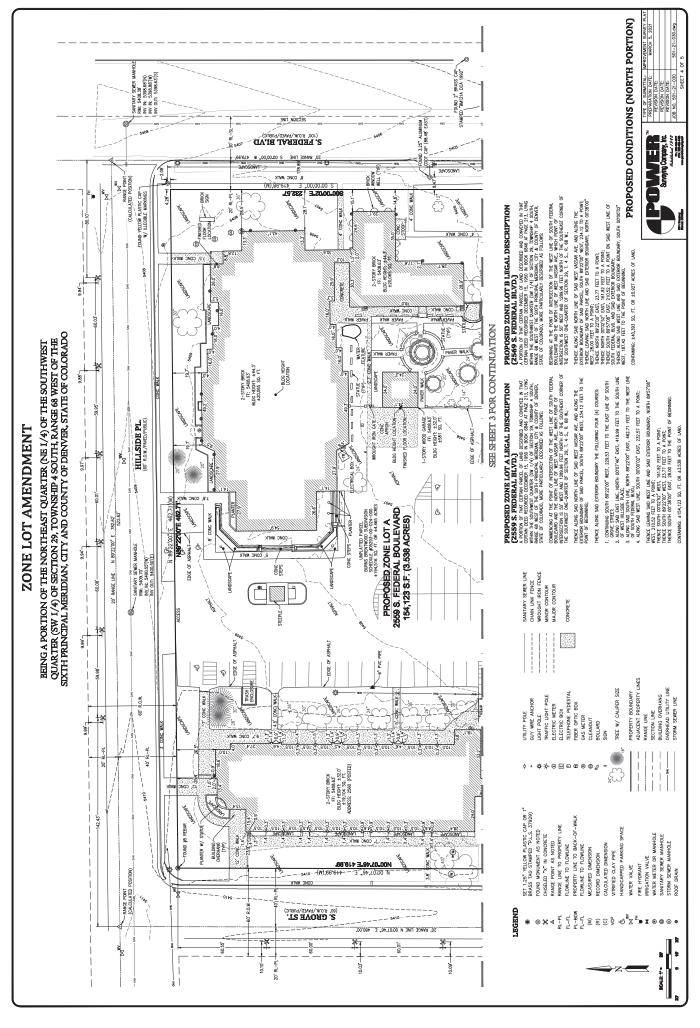
EXEMPT TOTAL














Date: January 21, 2021

Attn: Denver Planning Department

South Mar Lee/Brentwood/Sharon Park Neighborhood Association

Letter of Support for Rezoning (a portion of) 2559 S Federal Blvd

To whom it may concern,

The Registered Neighborhood Organization of South Mar Lee/Brentwood/Sharon Park is in support of rezoning the southeast corner of the parcel at 2559 South Federal Boulevard to S-MU-5. The project team presented their plans to build up to 75 units of affordable housing on the vacant parcel at our monthly neighborhood meeting on January 21, 2021. We believe that this vacant parcel is ripe for development and a great location for housing for seniors. We hope you will consider approving this rezoning.

Thank you,

Tara Durham President of South Mar Lee, Brentwood and Sharon Park Registered Organization

Glenn Durham

Pat Conroy

Sister Mary Nele Gage

Debbie Neyes

Jaince Jensen

Debroah Burgess

Chris Brother

Kathryn Gray

Jim & Ginger Schlote

Charles & Guadalupe Loyd





January 21, 2021

College View Neighborhood Association supports the idea of creating more affordable housing for seniors. We support with reservation, the corner property located at 2559 S Federal Blvd provides a likely location for such a development.

Applicable to all new construction on Federal in College View, our reservation with the design is the building sitting directly on Federal. We would prefer if it sat back off of the Boulevard.

If changes can not be made, we are willing to forego our reservation on this particular project to support senior affordable housing.

Thank you for your consideration.

Sincerely,

David E Pailet CVNA President

cvnadenver@gmail.com davidpcvn@gmail.com Dear City of Denver Planning Department,

We, the members of the Church of All Saints Parish Council, would like to state our support for the rezoning of a portion of 2559 S. Federal Boulevard to Suburban Multi-Unit, 5 stories (S-MU-5). We are aware of the rising housing costs in Denver and in our neighborhood, and have seen how increasingly difficult it is for our neighbors and community members to afford to live here. The senior population is especially burdened with fixed incomes and transportation/mobility concerns. We are excited to partner with Archdiocesan Housing to provide 75 affordable homes for Denver's growing senior population, as well as the opportunity to provide programming and services for future residents on our campus.

Thank you for your consideration.

Sincerely,

The Church of All Saints Parish Council

Name	Signature	Date
Diedre A. Verslois	Diedu to Versling	112012421
Retsy Schults	A Jule	1/21/2021
Nancy Ristuccia	Harry Districe	1/21/2021
Denise Salazar	To Have - Roil	1122/2021
Laura Salaran	Lava Dalas	1/22/2021
	8	
		100 mm
	*	

Name	Address	Signature	Date
Thuy Vy	2690W BatesAK) Visiona	Fan-10-21
Barbara Me	40 430 So Sheridene	Britang Dogo	1-10.21
$M \cup J \cup C \cap C$	20 2288 S. Laredo St	Julie Bateman	1410-2021
EETE WALST	1 311-17	Oste Walsel	1/10/2021
DAVID CASSID	Tot Govern	Coord Casses	1/10/21
	4 4550WILIFF AM	long (Restini	1-10-21
Tireph Stayo	9431 W. Mexico AVB	Mysky XVan	1-10-21
Chrishewa	16-5253 W. IJIO	Makeurand	1-11-4
Muso Mylen	4777 S. Webster	Littleton.	1-13-21
Vince Hong	4777 S Webster	Littleton	1-13-21
JACKY 16-TRA	701 Englewood Kruy	Engleutod	1-16-21
7=35+JUPY	1398 W. HOYE PL	DENVER CO	7-16-21
MANCYWH/S	1894/WLAHONEVE	1 paney Wolsh	1-16-21
Dit SANTA	2005, BRANCE	LARE WILLIAM	1-15/2010
The A	SYSV WILL SIGN	N MARIEN	1/16/21
GERLI LOVEZ	- 5155W 68 HAW WESTM	INSTA VIEN	1-16-21
Dan Dana	8983 W Souell Ave	Dan Dan	1-17-21
Nammy Tenesus	3504 V. HAMILTON PL	Man and a second	1-17-21
ANDY TRAN		CI I/O	01-16-21
NGA VO	3665W. Hamiltona	WITT AND	01-16/21
CHUC NOUVEN	27555 Piercest	W Jone	01/16/21
THE WALLEN	TAR BLUF TAY DR	En Novien	01/1/11
phine Many	9417-WIOAAVE	Fands	11/16/21
Dunk Phan	3844W. Hamilton AVE	-ly	1/16/20
KIM PHAN		teh	1116121
TRANG TRAN	1094 S. Garnson St.	Johnson	116/21
Diedre Versluis	11145 & Alamedaha Hror	Dude & Verdun	1/17/21
VGHIA D. PHAN	DENVER, CO. 80219	anue	1/17-121
2		7	/ /
LIKA BULL	PENVENCO 8020	hm	61/17/2
se And 3903	PCIVICA CO 8020	70	, , ,

20211-00023

Name	Address	Signature	Date
Mariala Carrillo	holl S. Knox et Danver Co	Wint L	1-10-2021
Kothy Clark	5058 S. Nelson C.	Pathy Clark	1-10-2021
DaleClark	" " Hth	Lake Clark	1-10-2021
Susu Backer	15220 Show is St Little Soil	7 Super Pucher	1/10/21
Chungahul	0 2759 S. Quitin	on & aughling	1/12/21
LAM NEWYER	2 11 11 11	Ampyon	1/10/21
Cic Phaym	2125 S. NEW TOOST	Justown	1/100/21
Tind Cac	1212 S Federel	link	1114-121
Marganeth Vine	Glode SNeulandin	- July	1/14/2/
Wayner MVy	477 Leton Co 80/23	W.C.	1/4/21
Nguyên Thy Viên	1660 S Allisan St 8032	Tuuu	1 114/21
PAN CAI	1212 S. Federal 802/9		11/15-12/
Rag m Padila	30/1 S. Wites 8+80050	083	116021
MANUEL SAIS	7064) GARRISP ST.	Menton	1-16-21
Charles Parker	3193 5. Key Wax 7792 W FLORIDA DE	Marrel San	1-16-21
Ilmin NOVINE	1077 C Lovell blod	Il son hours	1/17/-
Teles of the	2 (36 TAY TI	Woon hours	11121
Vanena de en	1212 S. Falla. 1	Vou exactem	14 20
Dien Shaw	2778 S Heade St	Alom/	1/16/20
Khienivan	(;	Khaeu/	(1)1/120
^	3005 Steele Denver	Down 2	2/26/20
Can Nayer	aria Deriber C	I lan	1/18/20
An Rome	Denlew	· _ 4n_	1/18/2021
Tam Wyuyen	598. Blue Jay Dr	Tunhayer	1/18/2021
	Golden Cd 80401		/
NGOC NGLYER	V 18403 Date CIT	TAIL	1/16/202
TIEN DYON	16 1840 S Date CT	hen	416/202
Nam Iran	3844 W. Hamilton Are	In	1116/2011
My Naugen	7355 Elich St /80219	min -	11165051
Louis Iran	7094 S. Garnin St. Lilleto	A TOOL	1/16/2021

Name	Address	Signature		Date/]
Edua Ed E ROMO	10) 8942 W. TEMPIS P.	700	NO	1/11/21	
Este Romer	4385 S. Bloamst	esta.	Bones	1-11-21	
advance melin	3660 le Linvale pl	Mari	p (1/11/21	
The Spiz	2779 V/4.115,de	10hrx	and _	1-11-21	
Frank Rocher	1122 S. Juhian	Spind	a Riche	1-11-21	
BENNY CHRITLIO	1611 South Knox Capt =	toll)	1-11-21	
Berlan & alcorn	10467 w. Hamplin II 10 ((Mitara)	llearn	1-10-21	
Molloword	4071 W Katyon 8	Medicale	Pervoll	1-10-21	
Sind Sulie	6280 D Chrysy Ave	Just 1	refige	1-10-21	
The Huber	1280 Caryon Air 80128	Stoppen -	Aber	1-10-21	
Margy Staroyum	9430 W. Mehres	111 716 0 3	in Stans	1-10-21	
White hory lya	2759 S. Quetmaist	Muht	will have	1-10-21	
Thao Naugen	27595. Outwert	That!	aren	1-10-21	
PHILL ADDRESS	29445 PotonicT	The Montol	troje)	1.11.21	
Philep adargo	2850 S. yatessi.	Milip ad		1.12.21	
LUCY MARY, A	2525 W. WATEL A.	2 b)	1/12/21	
ThaoN. Yu	1595 S. Harlan ST	The		1/14/21.	
Van Vu	1595. S. Harlan ST	Van		1114121	0
John Moody	235, 5 Ovit manst	1	##/	1-16-21	N
1	it 89101 w layton Ave	Separation of	Als	1-16-21	
DAN ARBUCILLE	8961 W. HAYTON AVE	The Cir	hly	1-16-21	
Kobo at Vieto	2336 WBURS 1)	1 glant	Visto	1:16.21	
Keaina Carrieta	Hay WEldowho PI	Kopla	1	1.16.21	
Videy ingues	9808 W Vandeventor Dr.	In		1/16/2/	
TIEMGUYEN.	4545 colorado.	Tre	ŢŞ.	1.16.21	
GAAN NGWY	7183Wlacfuce	/ /	<i>u</i>	1/16/202	· f
Aih Phan	7492 W Cay ton ma	4 MB		4/16/8	04
TrienVa	46aN. Front St	- Ju		1/16/20	21
	3901 W Kenyon Ala Denven		arp.	1/6/202	1
Jane Tran	3901W KENYON ALE DEVI	phco p	andru	1/6/202	l
Meries (mg)	31015 Jezes Q Blan	mel"		1605/71/BB/	
198		() -	N	

	Name	Address	Signature	Date
	Igang khong	2940 Stederd Bh		1/18/2021
c	1 Ge Allow	333306 Apt 204	De Ask	1-17-2021
	Janus,	5901 W. Lehrory me	Cometo.	1/16/2621
	Michelle Harc	21055 S. Pattonet	1 Justille HOUN	1/14/2021
	Jon Maric Belle	3043 So Vrainst	Southoursbelle	1-14-212)
	Rober archines	15 Welze Way	Rolf Orchille	1/17 /2021
	Eddie Mende	1714 S. Bryant 4	Edward Man	1/17/2021
	Scott Poper	125 SO. Hof St.	Set The series	1/17/2021
	Dances P. Bion	3295W Avende	James P. Bies	1,17,21
1	novelle land	ZGIIS Real St 1	Marelly land	1-17-21
ŀ	CANOSTORNEN	3320 W. Agusden	fresher U John	1-17-24
-	PAVI Chat		601	1-17-20
-	Barbara as Ho		Bi Bohrara Josevan	01-17-71
¢	Seral Sel	Weg S. Zueren	de la companya della companya della companya de la companya della	1-12-21
4		3952W Greenwood PT,	Will Wantage	1-17-21
	Tiffang Mowty			7-17-21
	milita 1	3952 W. Green wood 91	Christopher Montoyn	1-17-21
4	Sugar Spacer 3	23705 Myng St	The sent of Day De 2	1-19-21
4	Leith Sparkyay	1590 Sherce St	Ki Soul	19/San 2020
4	La A	3504 w Haviller of	John 1	19-2021
Ī	SANZ Hopota	1070 W. 90 41	Sare Horney	1-19-2021
	Quisen Narinen	2048W. Wesley	Cruin	1-19-2021
		G1045 Kalipell St	Latu	1-19-2021
	Anh - Hong	λ κ	Inh	1-19-2021
L	Wien Do	21218. Gray	Sugar	119/21
	the Iran	18801E DICKERSON	Baula	1/19/9/
L	NTUNG Nguy	7681 W DUMBARD	vaturth	1-19-20
i	HEN Nguyen	204314 Washey	-) (u//	1119120 .
1	VAN THU NEWY	4 2048 it was they	-9	1/19/20
1	an Nguyên L	2018 W Washy Ave	Jm !	1/19/11
	but the	- O	. 15	
	11 11 11 11	ician 3504 Wh	cenitonit -	
	to the Kin	Call Dort MV	Cur Ci	
	2021I-00023	/		. 2021 \$1000 fee pd CC

Name	Address	Signature	Date
PHLIC NG41EN	2999WCHENHGO AVE	910	1-17-21
	3830 W. Union the -	Jours	1/17/21
Jurginia Mejia	2708W College are	- The quie Den-	V17/21
Imeldy Mia	29935 Julentum	TORULO WI	1/1/2/24
January L. Sakly	2 BFFO 13D50 Chy	hong I Sand	1/17/21
	6201 X! NEVADA PL. #101	Thurk	01117/2021
	1580 So Teis	1 Hill yours Sau	1-1>-2
Mike Bu	6574 W. lawa 88	a variage	1-17.21
Church Huy Bui	(574 W. Isva Pl	ATT VIO	117-61
LINH PHAM	231601D. Floresteldo 11445 W. ATLANTIC	HARIA Sana	1/14/21
THOA PHAM	11445 W. ATLANTIC	700	[/17/24
Thi T. Phan	1030 Highland Bluff	(brow) no	1/17/20
Grang Nauger	4111 W Kengon Ave	Mar -	1/17/91
Namuer Lo	6705 S Field St # 821	-legale	1/17/21
Ken MACSTAS	11101 W.15-15 P/#201	Amosto-	1/17/21
Kaity Tran	60565 Biscay St	Km Tuget	1/14/21
Nhi Noxyen	8983 W Sewelle	4	11/7/21
Many Tuo	202, 8 SN. Wesley Ave	71/2	1/19/21
Oarh loguyen	2548 W. Wesley Ave	Janl	1/19/21
Nuh Norm	9202 W. Dice Ave	- unde ayriga	1/19/21
Think Nougen	2048 W Wesley Ave	Jul 1	1/19/21
Anh Nouren	2048 W 1X/25ky AV2	(John)	1/13/21
PSIGN	100000011011	12/. /	1/-2/01
Mora Cuocis - Die	D 12225 Federal Bud	B	1/19/21
Mangen the Fran	1222 Stederal Blue	A) TO THE	11/21
An Anna	5590 W. Princeto	N Mari	111/2
Khank Calerina	770 999 7976W MA	Lange	1/17/21
Hunwanuen	7876 Willexia leko	NOW	1 110
NGUNT NGUNDI	5380W Plakido	nacul	1/17/2
Total Estock	2752 5. Inny St.	John Estock	1-18-21
		1980 WEST	

Hoanofton Ngyen 4785 S. Upham Ct. Littleton Man 1/17/21
Hung Tohn 4785 S. 424m Ct. Littleton Mai 1/1/21
Mai VU 3965 W Dartmouth co Denver Mai 1/17/21

Name	Address	Signature	Date
Tuan Lieu	26745 Paleigh ST	Htur	1/8/21
Julile	14273 W Baltick	us at	1/8/21
Tujot lieu	26748 RHIEIGH et	- cuellaitee	
Hung Vu	5236 Lilac La	Han	
Nguyet Lileng	Denver co 80221	Awer	
Huynth N. LE	2487W EVans9	11 Med CC	1/9/21
V 1 11 11	Jen Co 80219		,,,,,
setsy Sthu HE	20145 Corona 402		19/21
10 4	1306 S Besten Ct Perser Coll	17 frage	1/9/21
Mexic Charges	10403 Bluffmont Dr.		1/9/21
James Aguyer		and the	19/21
AdiChael Myer	2949 S. PAHONCH	JAM ///pp	1-9-21
Amy lehon	1200 1 Boan Tripal	Ame	1-9/21
JMO HAMBLIO	7009 W Jonell 3497 5 0 tis 9	Jan Jan J	12/9/71
L 0		Carrest Saly	1/9/-1
	2 320 WFFryddia	Light World	1/9/24
Kebelea-fastup	31X05 hours	Kebacatlasting	1/9/2021
Mich Cozizawick	1639 Skeleighot	Howes	1/9/2021
Elizabeth Gaza Wicken	16395 Kaleigh 7	91	1/9/2021
	8932 W Stan Son DAV	A Toma	19/2021
	8932 W Stanford	Chu Relbover	1/09/2021
Tonald Cooper	7175 V. Arkonsus Au	Hald Corps	01/09/2021
Un-line Hiscory	19645 4tich ST	HACE STORM	21/09/2021
	2040 CD H CH	281 11 110	
2	2949 S. Patton Ct		19/2021
Denise Salar	3497 S. Otis (+	Venise Sali	11912021
Jana Little July	3497 So Otio, G.	Dlange Asle	1-9-2021
leresa Hayi	10629 W. Experition Dr.	the year	1-10-2021
MIKE IURUOCK	1505 E GALE AVE	My Cunyal	1 / /
EXIZONOETH VERETILITE	26605. Klike Cit	Trabathere hierely	1/10/21
- Hurl	COO 60, Come CII	The last	1/10/21

Name	Address	Signature	Date
Mugnita	hall 7008 W. Jeh	ch/ Dr. Munul	Armbel 1/9/20
leather h	1mp 2772 SWal	O Salatha Y	m 119/20
livian Card	mas 47400) Stant	and Aw Juran a Case	cenas 1/9/21
GreyHast	3-1-		1/9/21
MINH NGO	YEN 1550 S FEWTON CO.	2 5 C	1/9/21
L. Cardeno			1-4-21
RONALO SAR	RICCHIO 5775 W. DARMOUT	4, DEN. Co. Iguell J San	1-9-2;
Phyllis San		uch Are Phyllis Some	Shú 1-9-20)
	per 7175 WARken		n 1-9-20:
maria Caro		LOUIL GUE /MAKIA JAK	(1)
My abuly 176	1 3. Mas	J. Charles A. J. March	Wa 1-9-202
Lillian Rotell		Jellan Kotulo	1-9-2021
74) Martin	i .		= 1-10-21
0101	7 (1)	ntunit On	1-10-2
100 150 11 1	Jahreny 6021W	Denvisona Dinust	1-11-d
DENN'S VECCI	O presentation of		02. 1-10-21
An Sinh	1311) S. Clas 1	T. Jan Marches	1-10-01
JT . 19	Vd 27835. Vining	St. 8028 Boud	1/10/2021
Rey Mireles	2045 S. Hazel C	t. RemMinoles Ch	1-10-21
LOC MAUYEN	1225 S. F. ATO N C	I Samall	1-101-21
Julie Min			ic 1-10-21
Don Rongal			1-10-21
Mani 1/1	/ //		1-11-21
Rausella Glath	1905 S Tejon St	Wielelly Clbrun	1-10-21
Mather Za	mox 1905 S. Tejon	st. Mathe 1.30	non 1-10-21
Inda Aretty	o 300 w- Limale 1	21 Soul	g. 1-10-21
Sandras	DUZ 2774W. HILBIA	SE HUE JANAJA L	0/ 1-10-21
Runan Glas		re Col	1/10/21
Done Ville		L18 51 /	1/10 21
- grafit	: hell Skrige !	It some	1/10/2
~ 0		() (1 .
		\sim	

Name	Address	Signature	Date
THANG NGUYEN	2306 S. BENTON CT LAKEWADD CD 80227	Janger Mus	1-10-21
Patricic D Casics	2772 S. Webskr Dens	100	1-16-21
Dayen Vy	3442 W. Dartmouth	Singlw Vy	1-10-21
CONG V THAN	3442 W. Dart Mouth	Cong Van Lahan	1-10-2021
NGA HUYNY	1550 S FENTON ST	- Ana	1-10-2021.
Brock Wast	6500 W. Marsh W. Au	LUBWENT	1-10-2021
	Done CO 8023	- P (0) / A	
Helen West	11 11 11	Helmquest	1-10-2021
John Altman	2565 S. Meode St.	John Collins	1-10-2021
lesse (alderon	1765 So, UMGTILA	Vous Coldyon	1-10-2021
Juliane Californ	1105SOUmatillest	Juliane Califor	1-10-20
Verega Duncan	28545. Zurich Ct.	Ilresa Duncan	01-10-2021
HOSAT DECEN	2854 SZUCICHOT	Joan Kean	1-102611
relipe GARCIA	1814 & Wolff st	Droleps Lances	1-10-21
Lynn Fresquez	27745. Kaleigh	THE THE	1/10/2/
Huy LE	4473 S. DOVER CY.	F 191	1/10/21
Claire (E	4423. S DOUER CH	1700	1/10/71
Cionia Valenzuela	1,100,00 30309	tous done int	1/10/21
Lenn Kidriquez	3600 50. Delaware st.	Dena Calphones	1/10/21
Barbara Mompson	2510 S. Oscada St	Rung Monton	1/10/21
Jeacon Tubboulle	269 Alexadera	Tanen I to blockleye	110/21
Memor Stratol	2620 So Sharidan	Norman & Alexa	1/18/21
MICHAELVITCO	2785 S, RALEIGH ST.	L'ACT	1/10/201
1 . 1	4550 W. II. FF AVEL	present sprise	1/10/2031
HUNG THAN	6034 W. IDA DE		1/10/21
Mysia han	6034 WIDO 5	Fred In	1/10/21
Toppy loke or	4525 Wale Ave	There	7/0/01
TOPINI Claser		Dade a	1000
Colloed Carroll	4071 W Rutgers pl 80	A	170-2
	8040 Meade St. 800 2309 S. Zurich of 80219	31 Marasky Herres	1-10-21
Cryst bet Macra	Joi - LWICh et. Soul 7	Challer	1-10-21

Name	Address	Signature	Date
Denise Smith	1910W. Baltic Pl.	Dones Smith	1152
Ulfons Pacher	21 0 6	alfonso M. Packecer	1-19-21
Jennia Pachero	3420 W horisians are	Jenny Pacheso	1-19-21
Mhan D. Ngo	69254 Pierces		1/19/2
July Maryer	xxet co (002)	a din	1/19/21
andy Stau	ia 14754 E. Bellewood	Jace Clanistacia	1/21/21
John John	mez 2075 S. Irving	Ir. // Viarrey Morte	w. 1-24-
	2152 So. HARLANS	Dor Vory ana	1-74-21
GLORIA Dubia,	2132 30. MARCHINS	Glirea Dubia	125 /26
-			
	<u> </u>		
		-	
	2 4 10		
			8
			3

Name	Address	Signature	Date	
Rosalie Chavez	4971 W. Colo. Ave	Rosalie & Chave	01-23-21	
Lol	. M			
Lh-e				
Linh Nguyen	3830 W. Unjon Av6	Lunhnerrejen	01-24-21	
0 /	Denver, Co 80236			
Troing Vu	9466 MARKET LANE			
	PARKER, CO 80134	mangum	01-24-21	
JORDAN TIM	11495 Dah 1691	the	1/1/41	
Jun letter	6090 5-QUARWAY	A The state of the	1/24/20	
Hatteny Sonis	3080 W Th. f. f. /se	137	11-21	
Nam variger	1510 Meade St	-cen	124/2021	.1.
	nher 7865 WMan		Deplanner	1/20
Don & Sisnero	3160 W FLORITA Au	Vac de la	1/24/21	
mahr	2658 3. Klimite	Clr	1/24/21	
		The state of the s		
		A		
	5			

Name	Address	Signature	Date	
DAMIEN JOSEPH	3320 W. WARREN AVE.	Hamien M. Joseph	1/23/21	
Elizabeth Schaele	2733 5.04's St	Elegabeth Scharfer	01/23/21	
War Vsil	28115 Harkin Way	Taltill Vigil	1/23/2021	
Angela Hernaniez	1516 Meach St unter	1 Hum (00 50) of 0	1/24/2021	
Constance (issuit	10-02 344 W. Canyon	my Constance a age	illand 1/2	4/21
Kosanne HARRIS	1217.S. Newland Ct	Libara Havis	1/24/21	
SEAN HERMON	3008 So Petton Ct	Souther	1/24/21	
LARUNE HERDON	3008 So Patton Ct	Veal Ham	1-24-27	
				ė
	¥			

Planning Board Comments



Submission date: 21 July 2021, 12:53PM

Receipt number: 33
Related form version: 2

Your information

Name	John Smolski
Address or neighborhood	2605 S Green Court
ZIP code	80219
Email	coloradogemco@comcast.net

Agenda item you are commenting on

Rezon	una
Nezui	III IU

Rezoning

Address of rezoning 2569 S Federal Blvd.

Case number: 2021I-00023

Draft plan

Plan area or neighborhood

Proposed text amendment

Project name

Historic district application

Name of proposed historic district

Comprehensive Sign Plan

Address of comprehensive sign plan

Case number

DURA Renewal Plan

Address of renewal project

Name of project

Other

Name of project your would like to comment on

Submit your comments

Would you like to express support or opposition to the project?

Your comment:

Strong opposition

My name is John Smolski and I am a 64 year old disabled man living just across from the area of the proposed zoning change. Before COVID changed all of our lives the vacant lot in question was used as overflow parking for when the main parking lot would fill up. This was a very common occurrence especially around holidays. Most holiday church services would fill up both the main parking lot and the overflow causing church attendees to start parking on the streets in the surrounding neighborhood. Our street of 2600 S Green Court was a favorite place for church attendees to park. A very common problem was people parking in front of our driveways causing myself and other neighbors to be blocked from using their driveway. If this proposed change takes away the overflow parking lot by allowing the building of a five story apartment building where are the church attendees going to park??!! I don't think the Archdioceses of Denver is being honest about the parking issue this is going to cause. They based their parking statistics on the past year with COVID was in full swing and few people were coming to Mass. On Sunday July, 11th the number of church attendees almost filled the entire paved parking lot. This

was not a church holiday and I believe represents the true number of church attendees on an average summer mass. I feel that a five story apartment building is way to tall and the residents of this new apartment building, who are to live there and have a car, will have to park in the churches paved parking lot. This will cause major problems on Sunday services and a even bigger problem on Church holidays when attendance is much greater. The impact on the surrounding neighborhood will be unfair to the home owners and a safety risk when church will be forced to park on the entire block of 2600 South Green Court, furthering the likelihood that church attendees will block the driveways of tax paying and Voting residents. I took photos of the filled parking lot on the recent Sunday mass on July 11th. Unfortunately I haven't been able to download them onto this website. I will be happy to send copies of anyone who wishes to see them to prove how full the parking lot is on a more normal (Non-COVID) Sunday. Lastly, since I am disabled from a workman's comp accident I spend most days at home. I am very worried about the noise of building such a large apartment building and how that is going affect my health. Also, the taller the building the longer the building process will be. If there is to be an apartment building on this small lot I suggest a three story building would fit in with neighborhood. I drove up and down Federal starting at Evans Ave. south to the Denver Cities property line and I found there was an approximate average of all the Apartment buildings to be a little over 3 stories high. If a zoning change is given to the Archdiocese of Denver I ask that you only allow a maximum of three stories.

Thank you for your consideration in this issue.

Sincerely,

John Smolski

If you have an additional document or image that you would like to add to your comment, you may upload it below. Files may not be larger than 5MB.